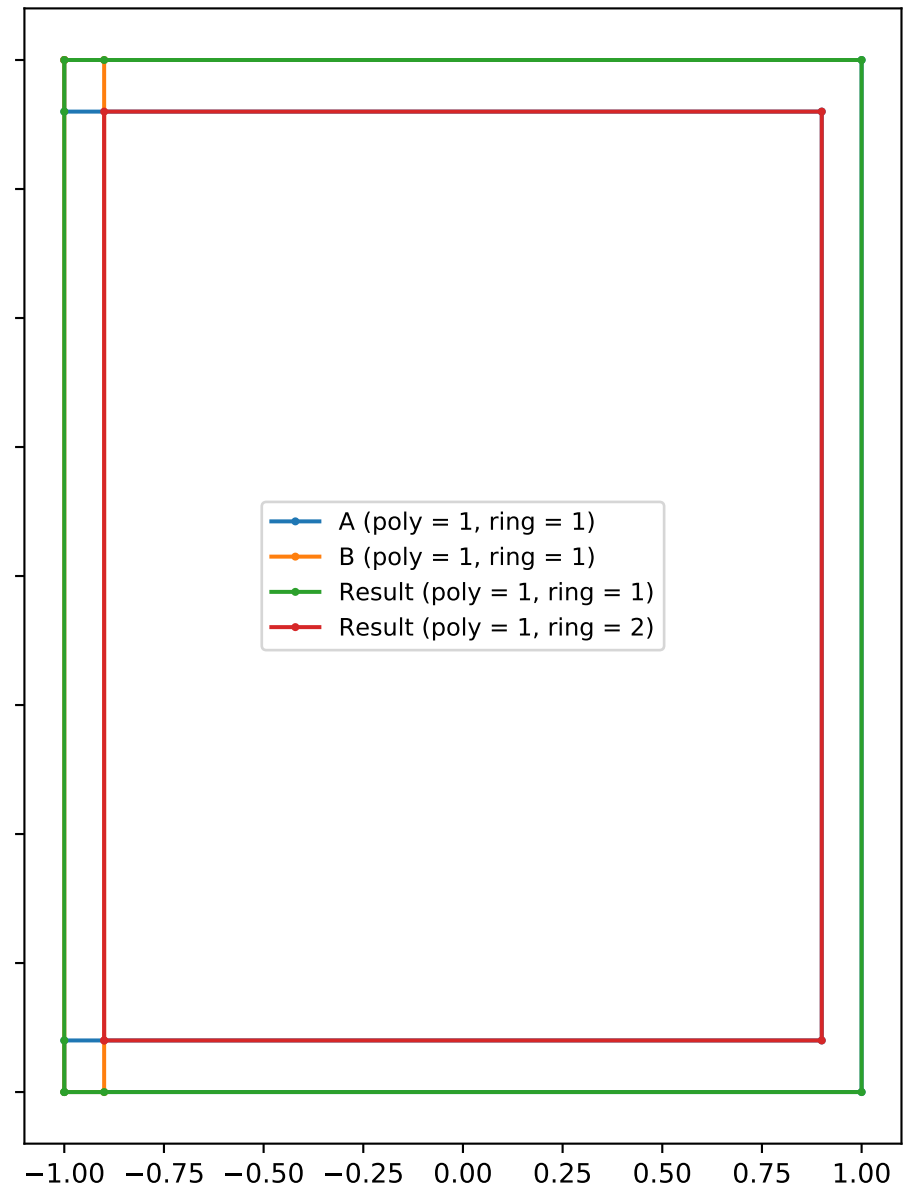
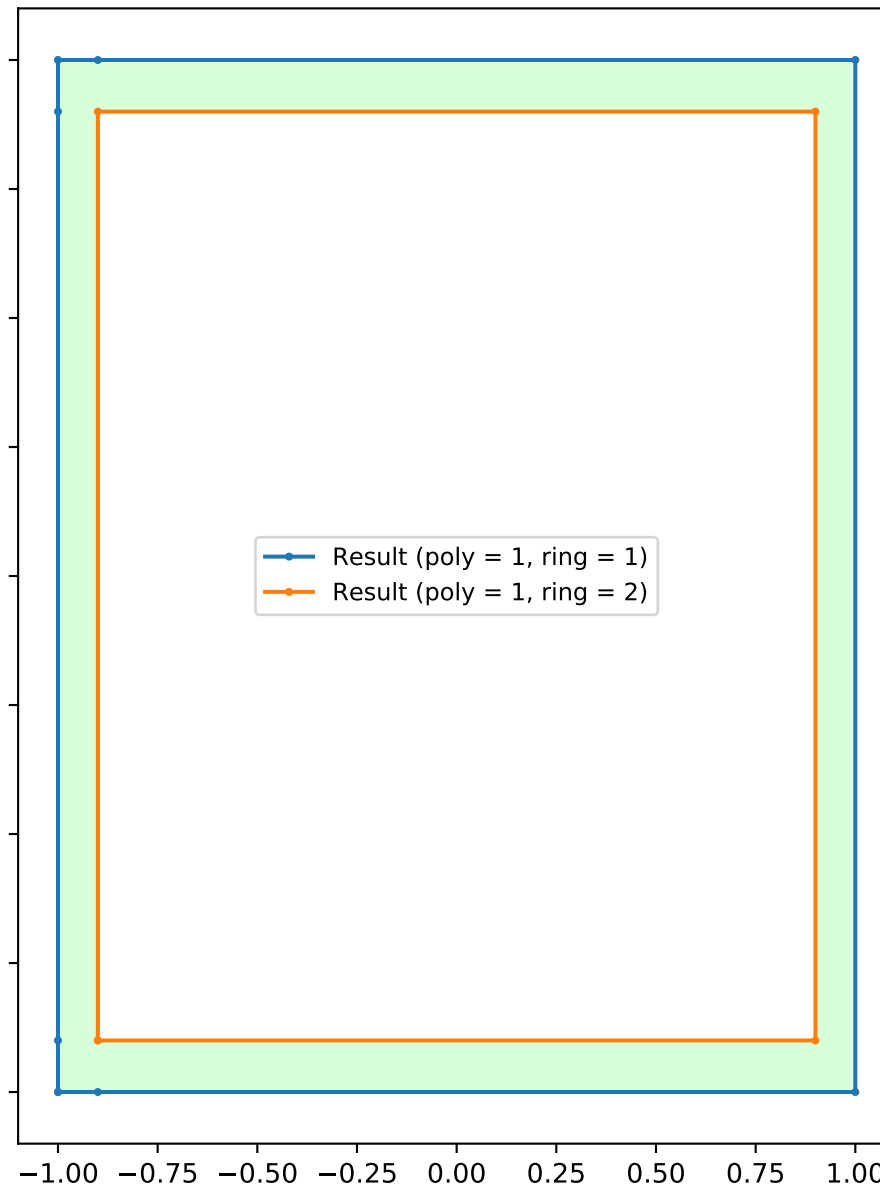
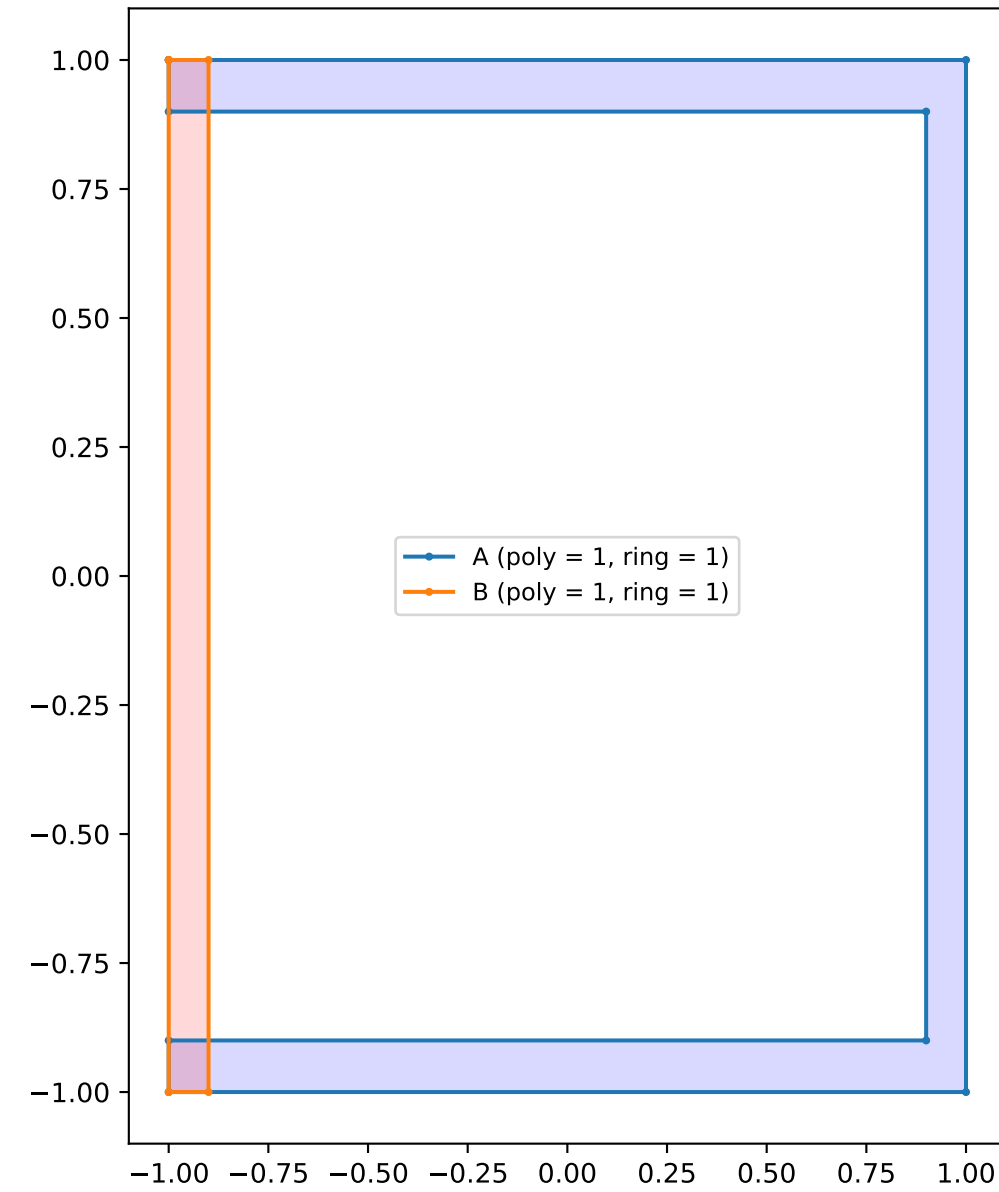
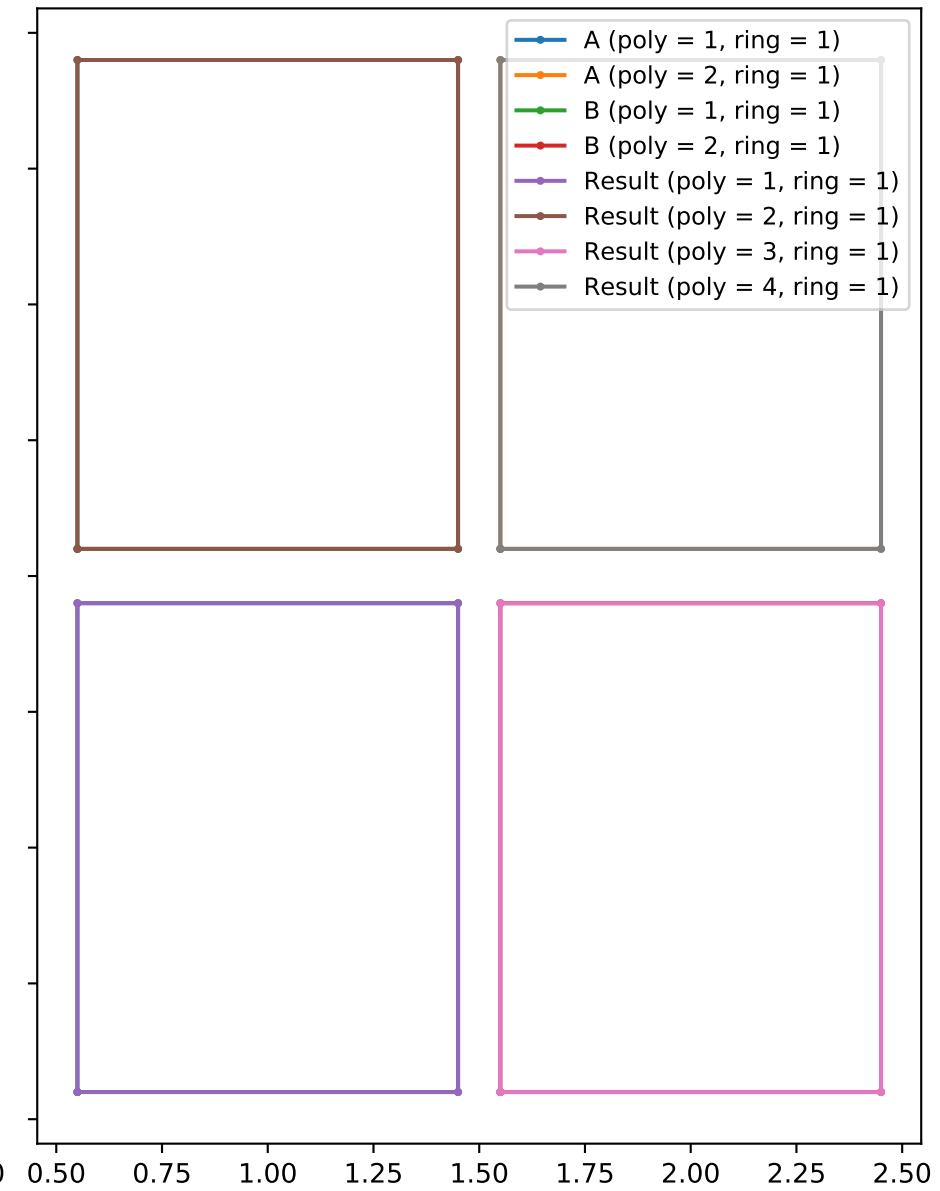

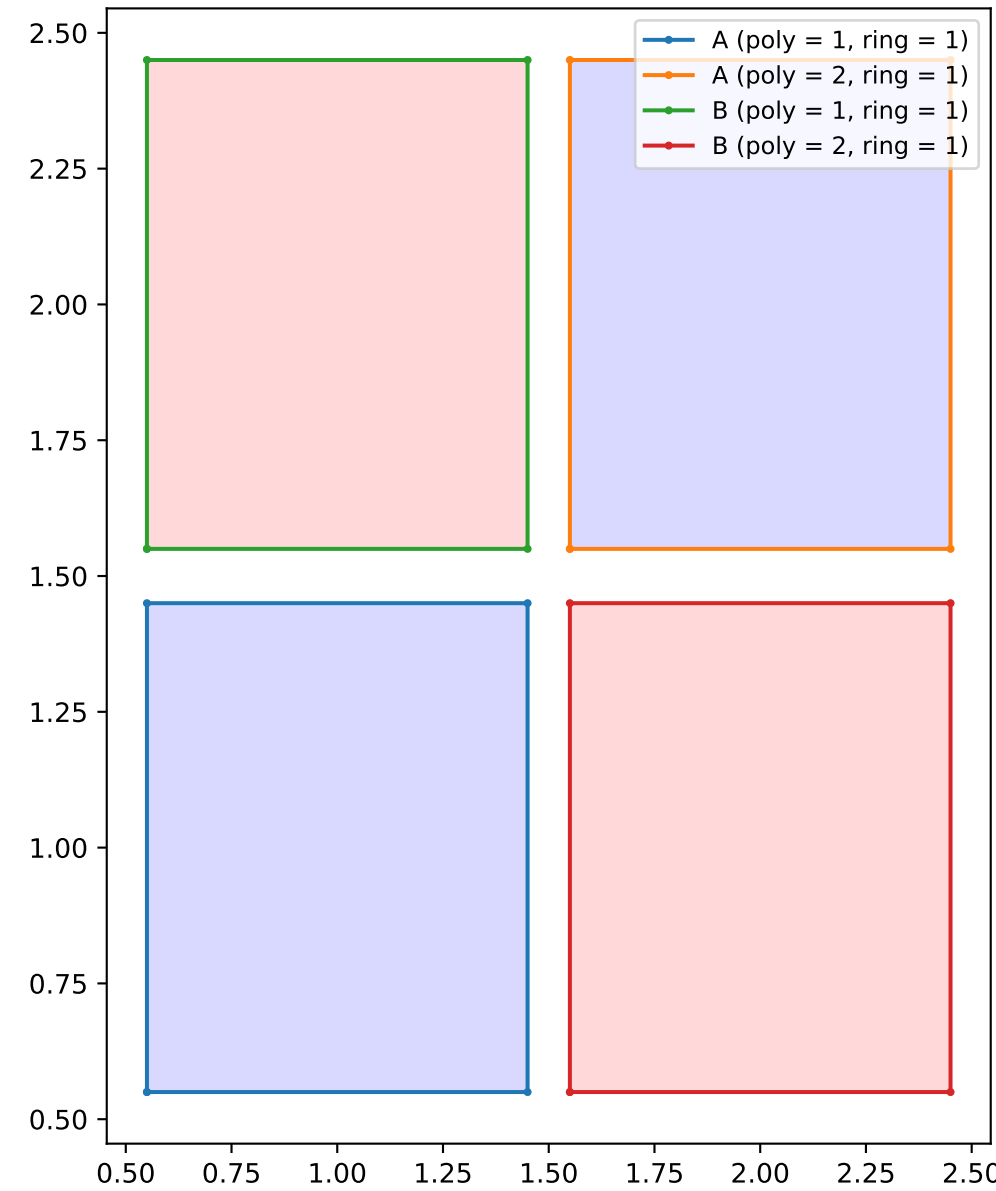


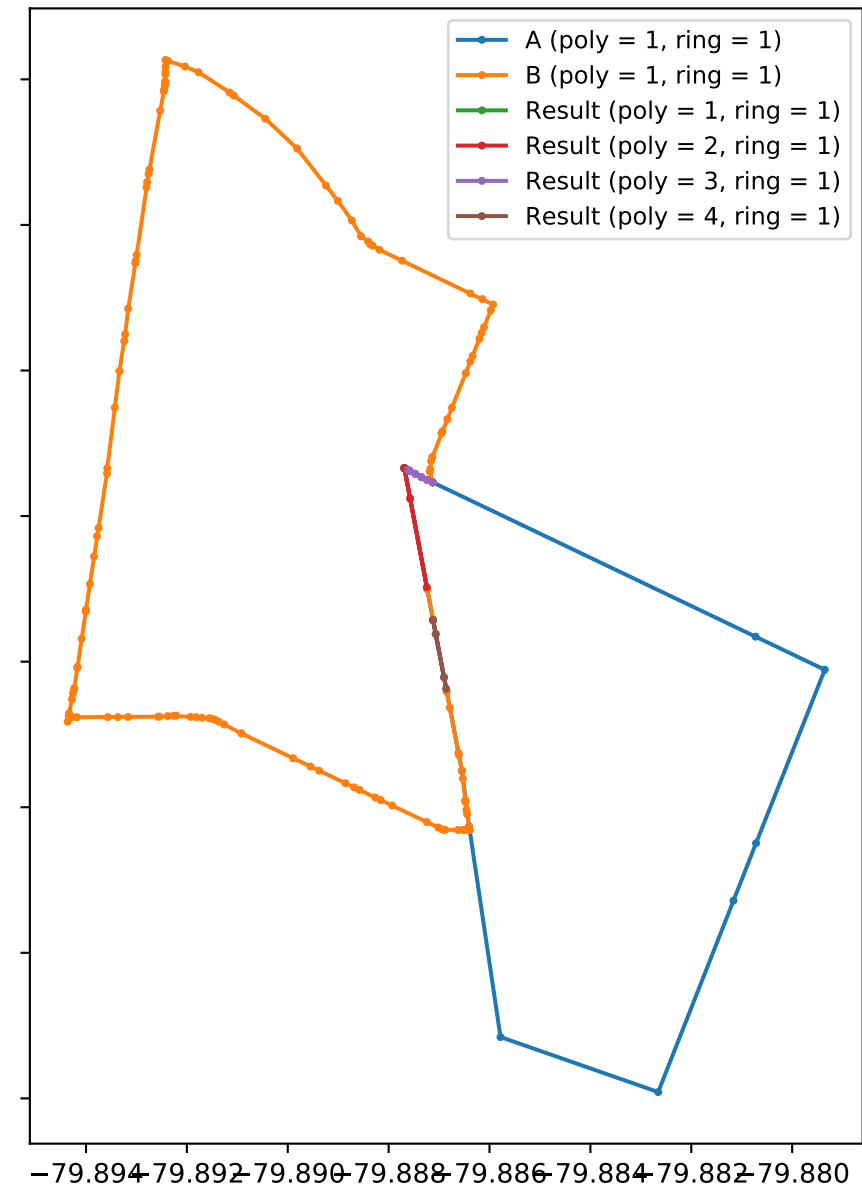
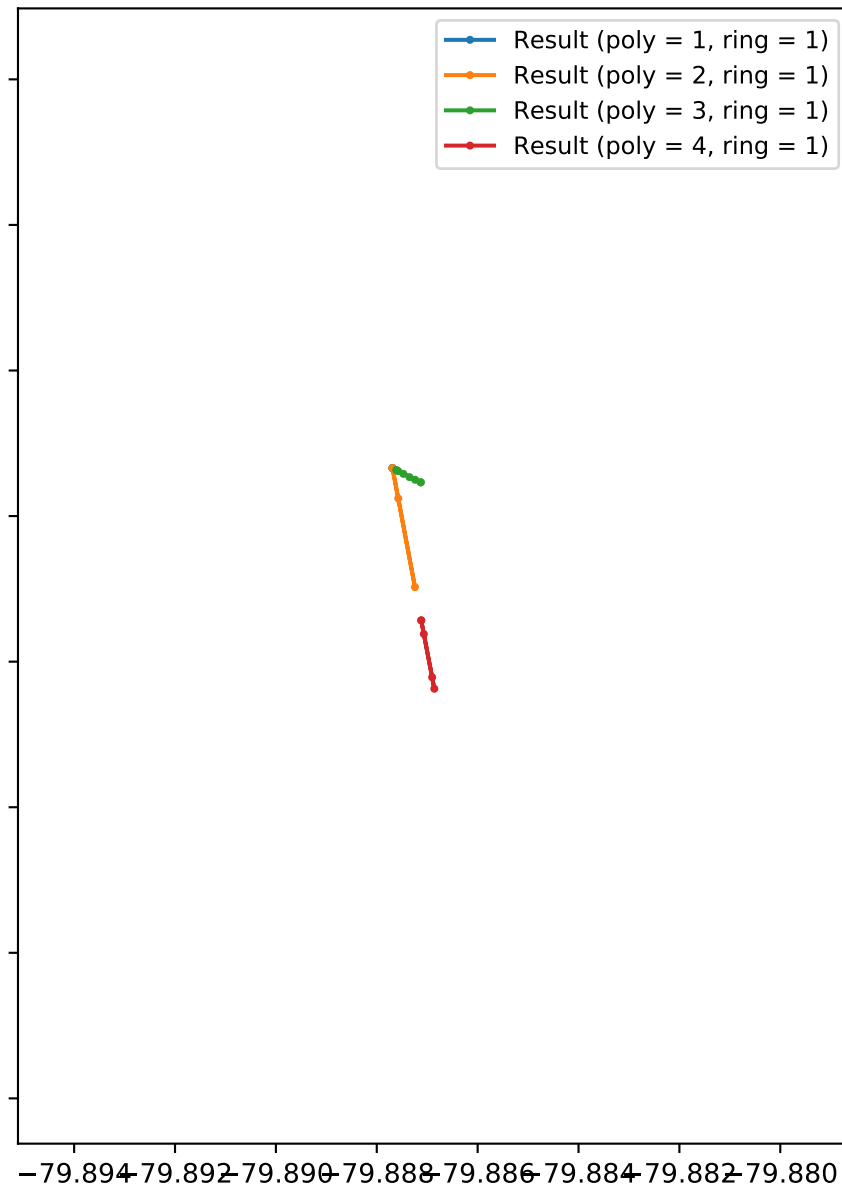
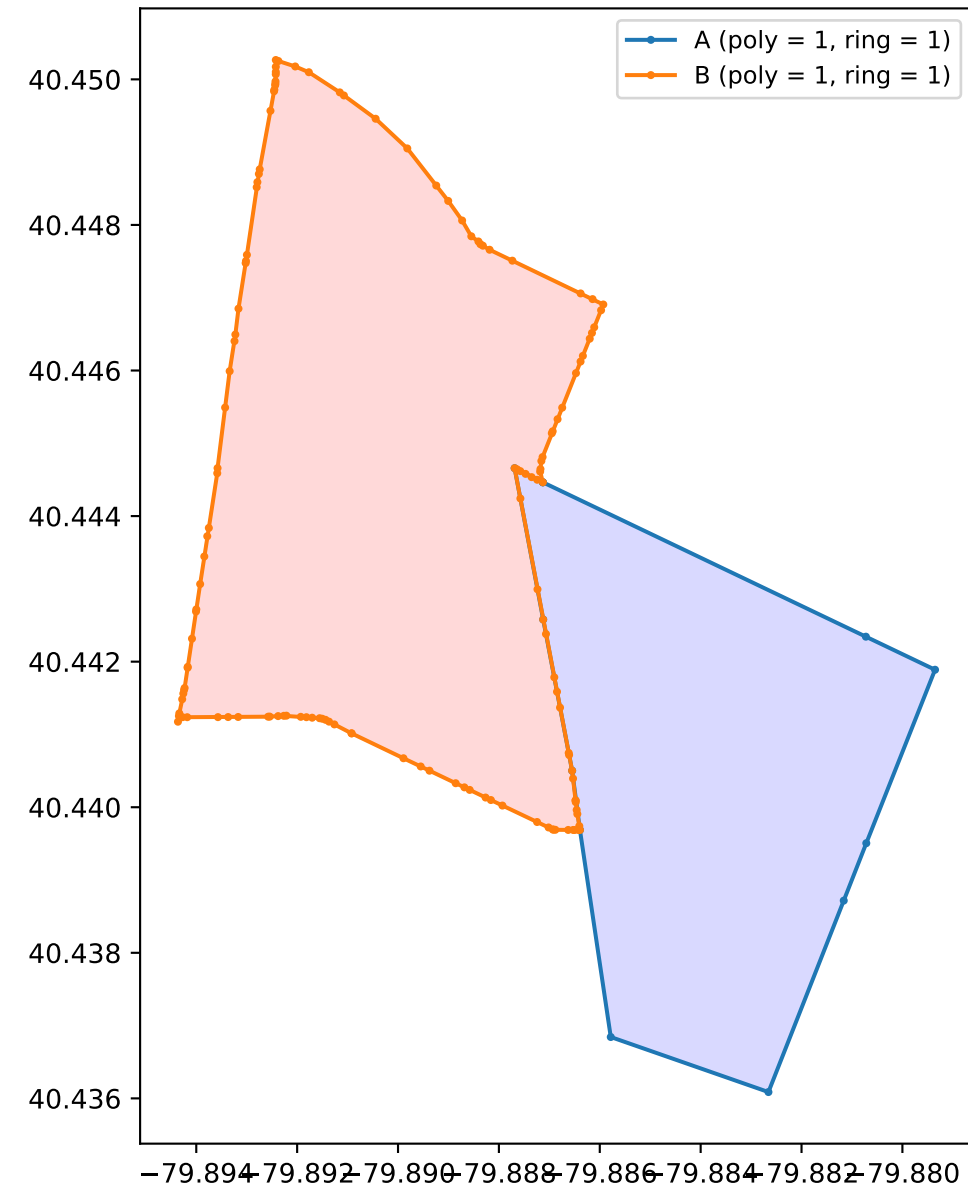
closed_loop1.geojson / union



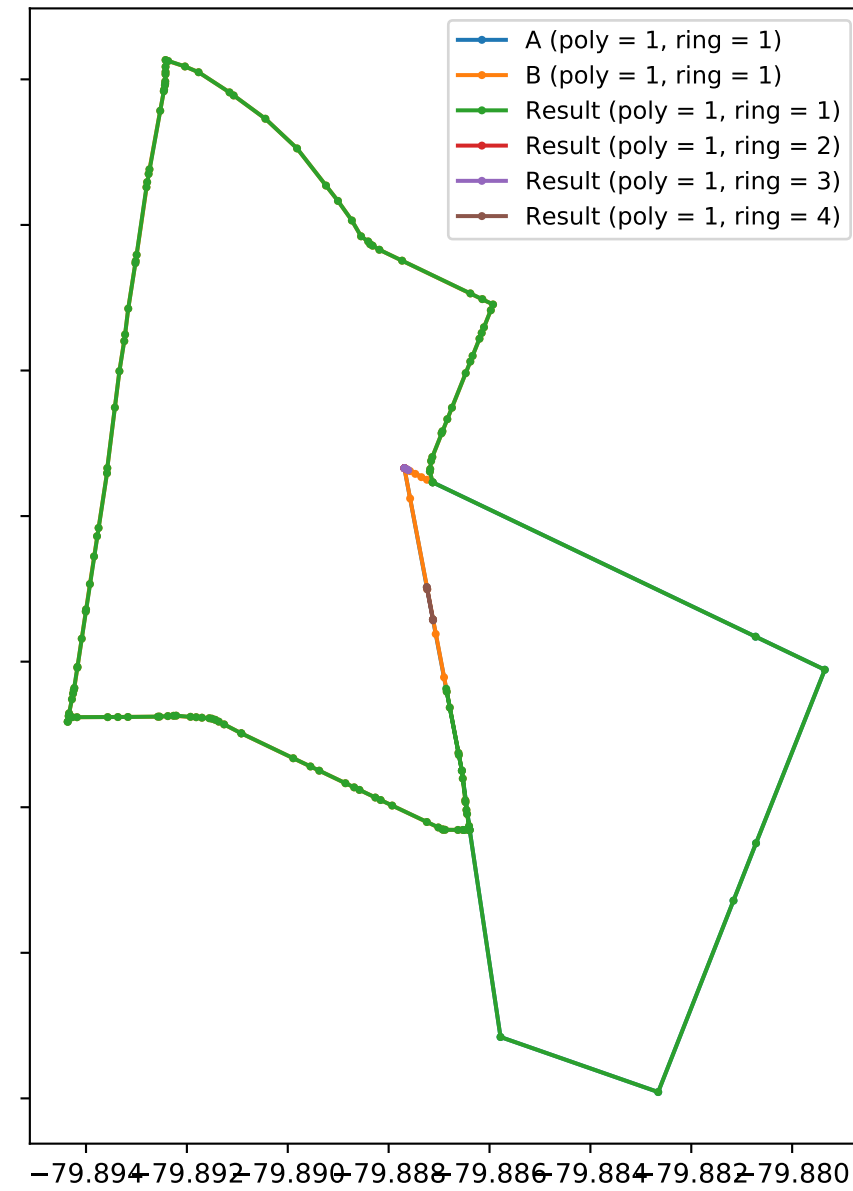
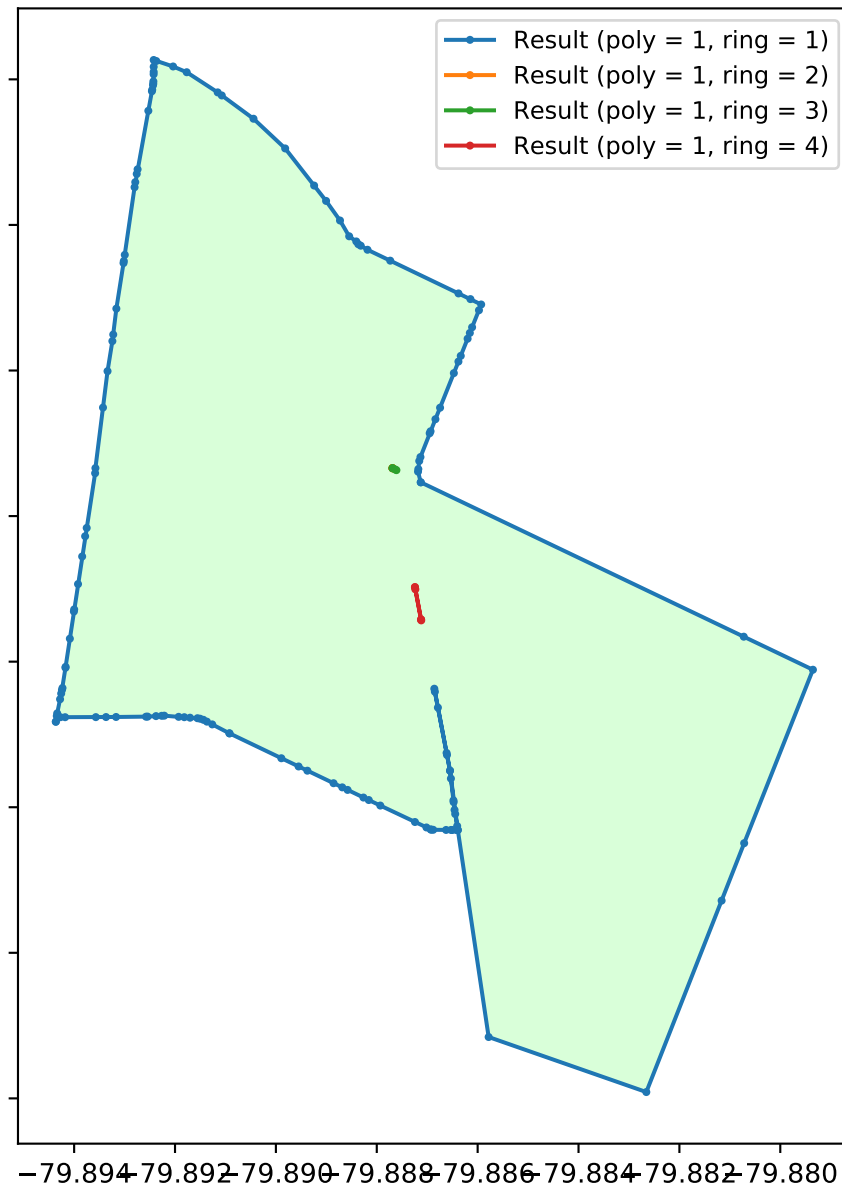
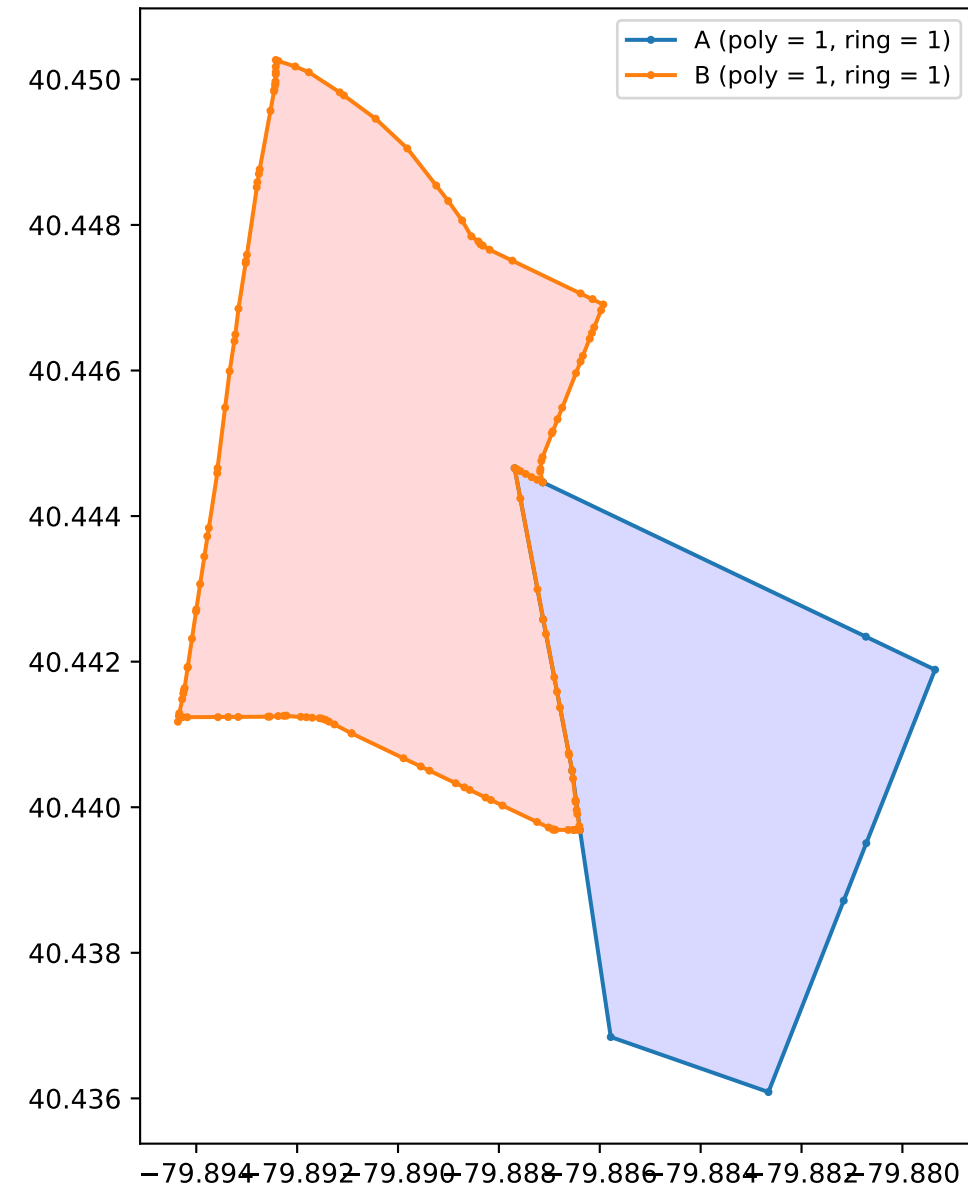
disjoint_boxes.geojson / union



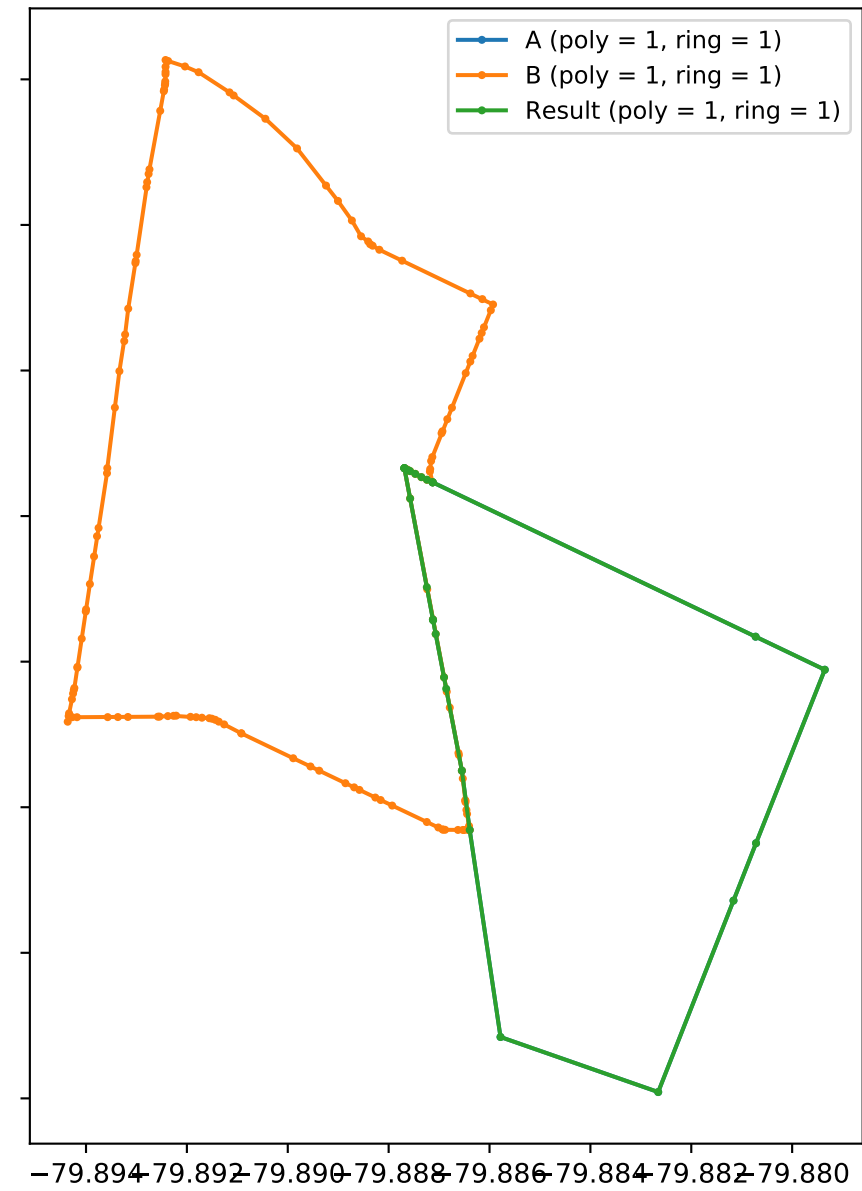
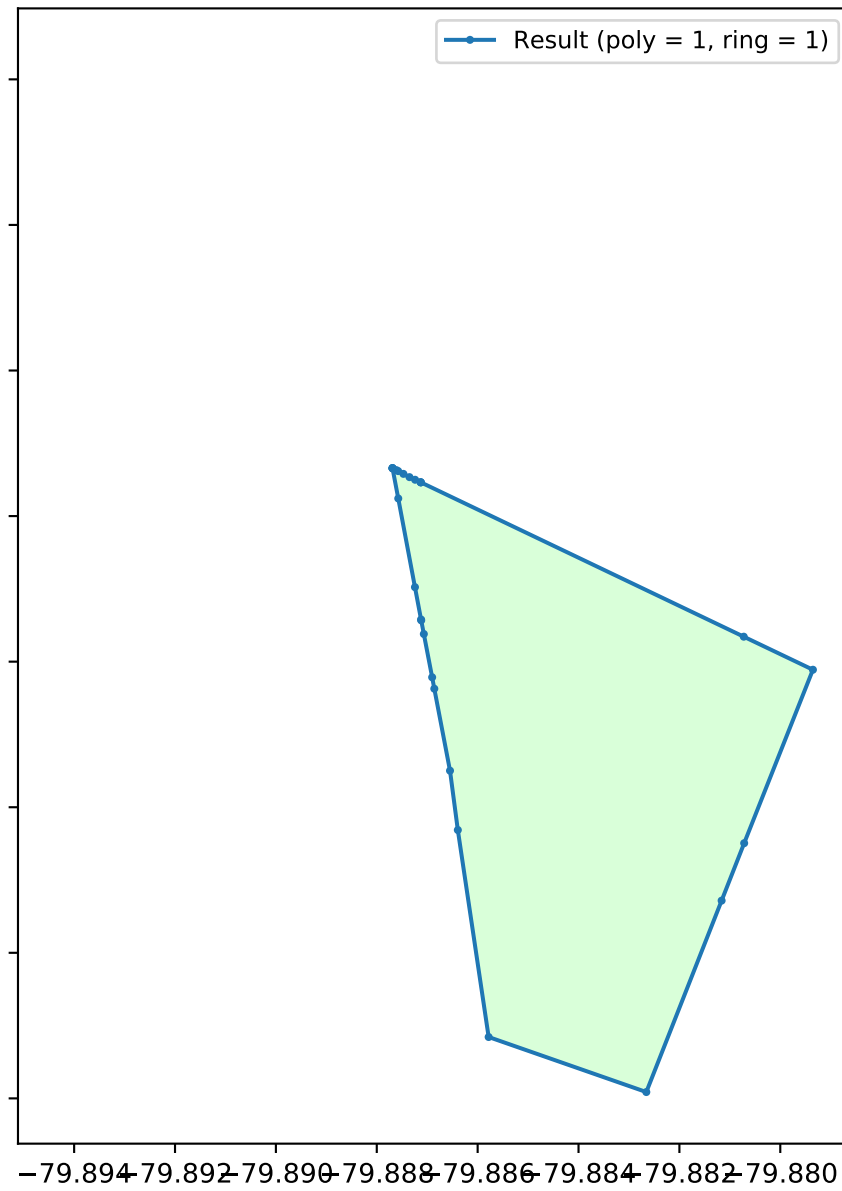
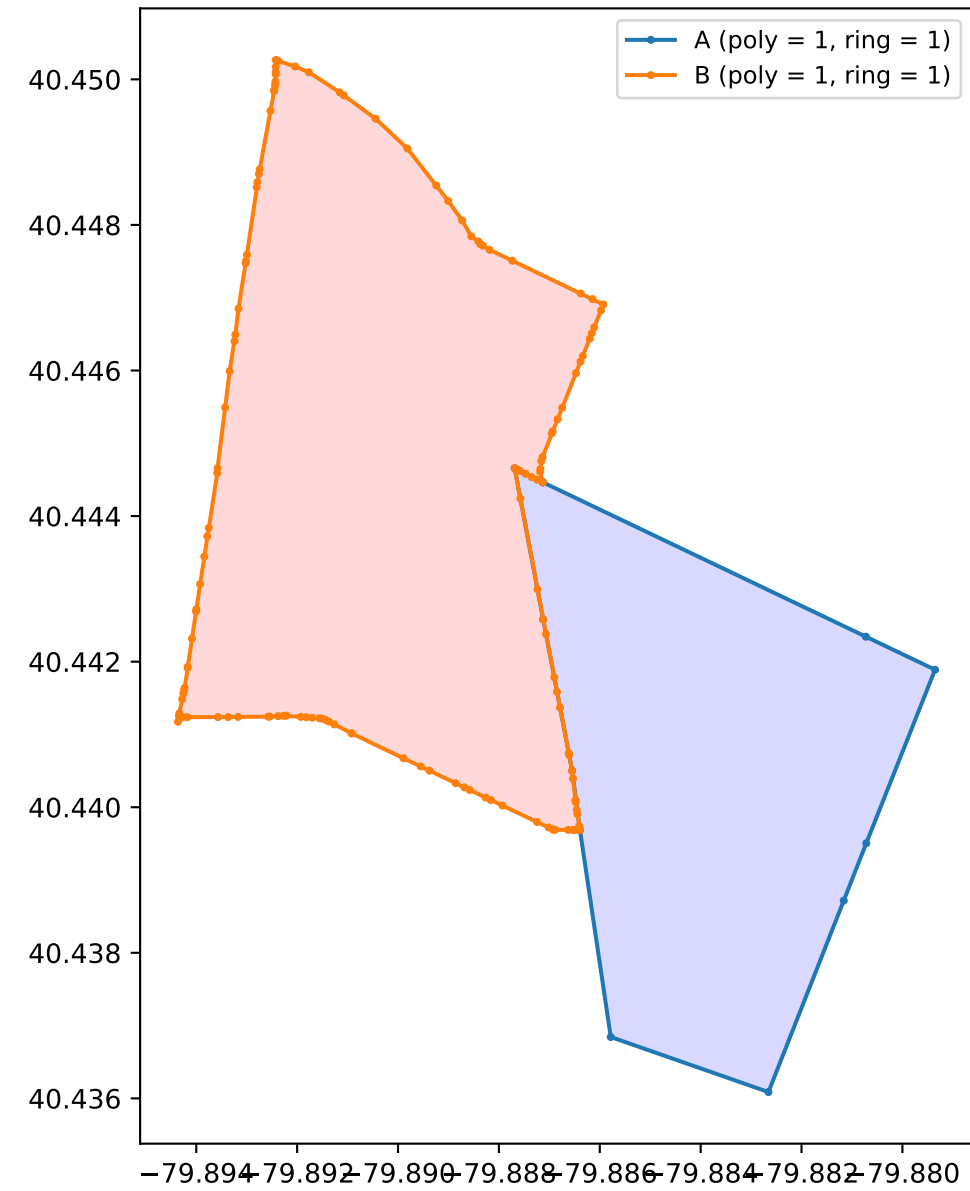
fatal2.geojson / intersection

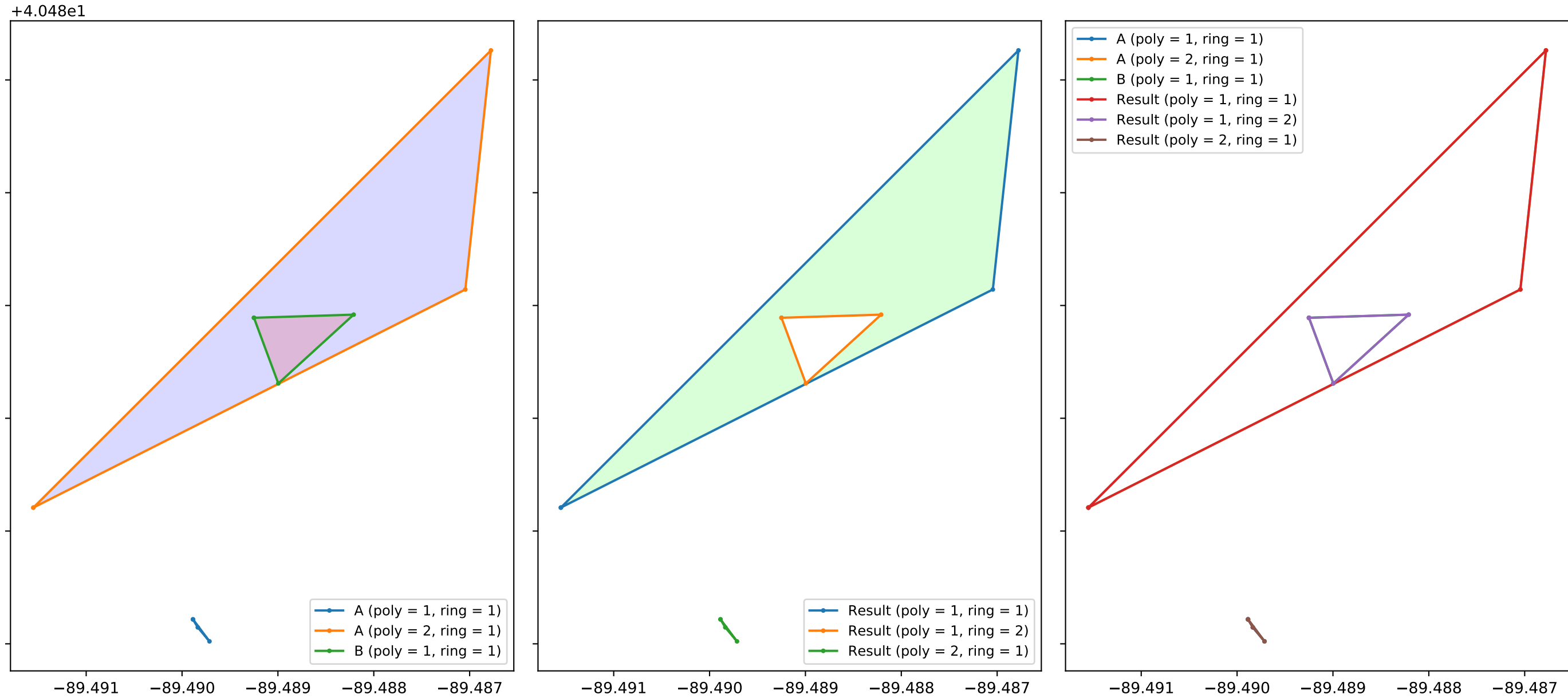


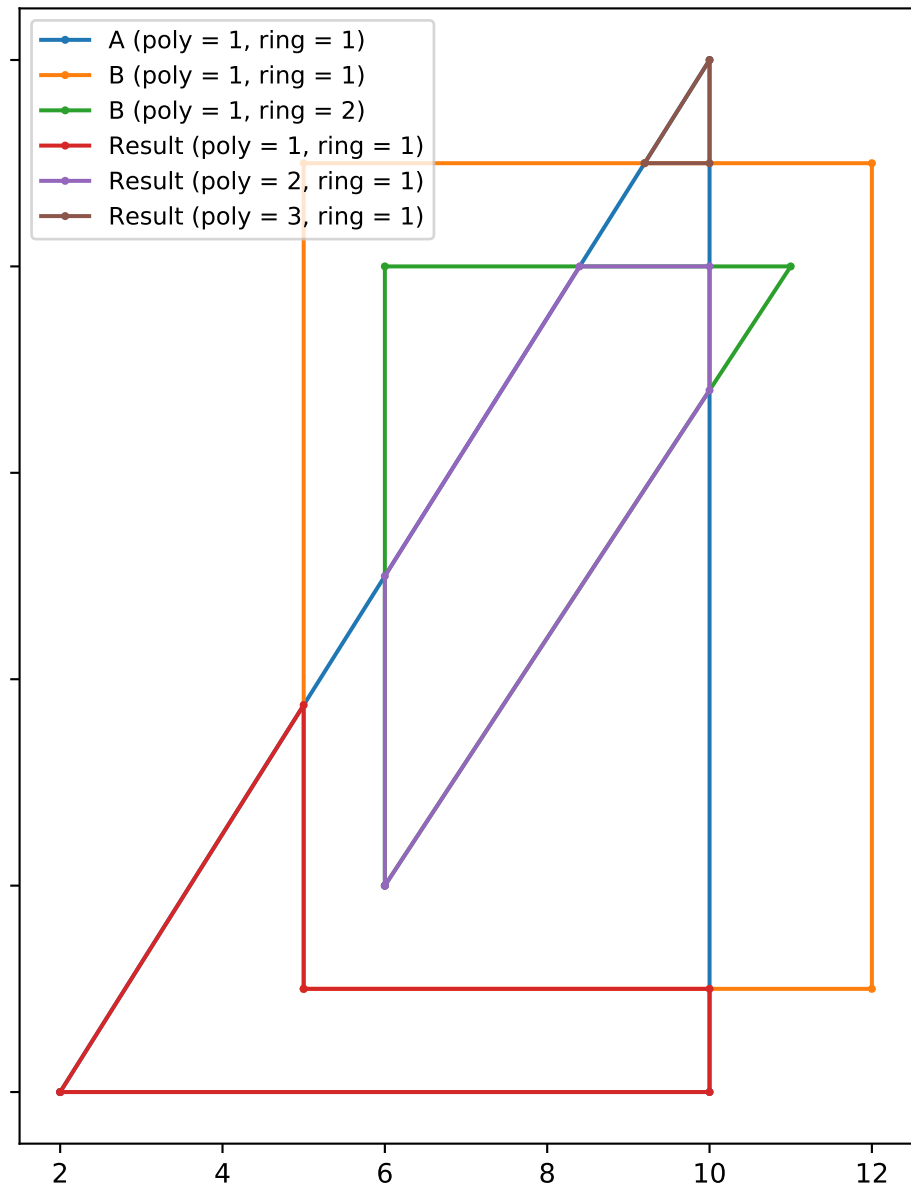

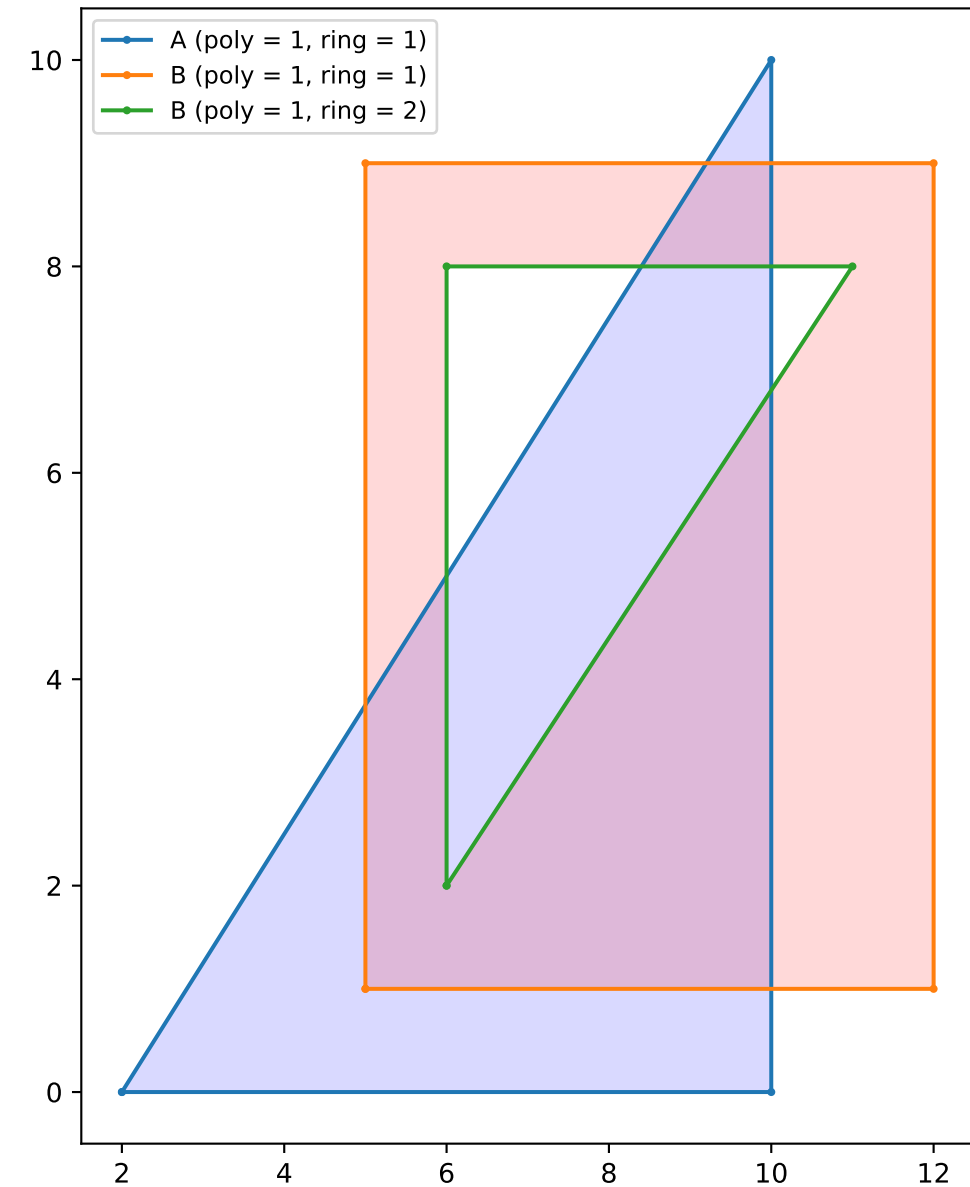
fatal2.geojson / union



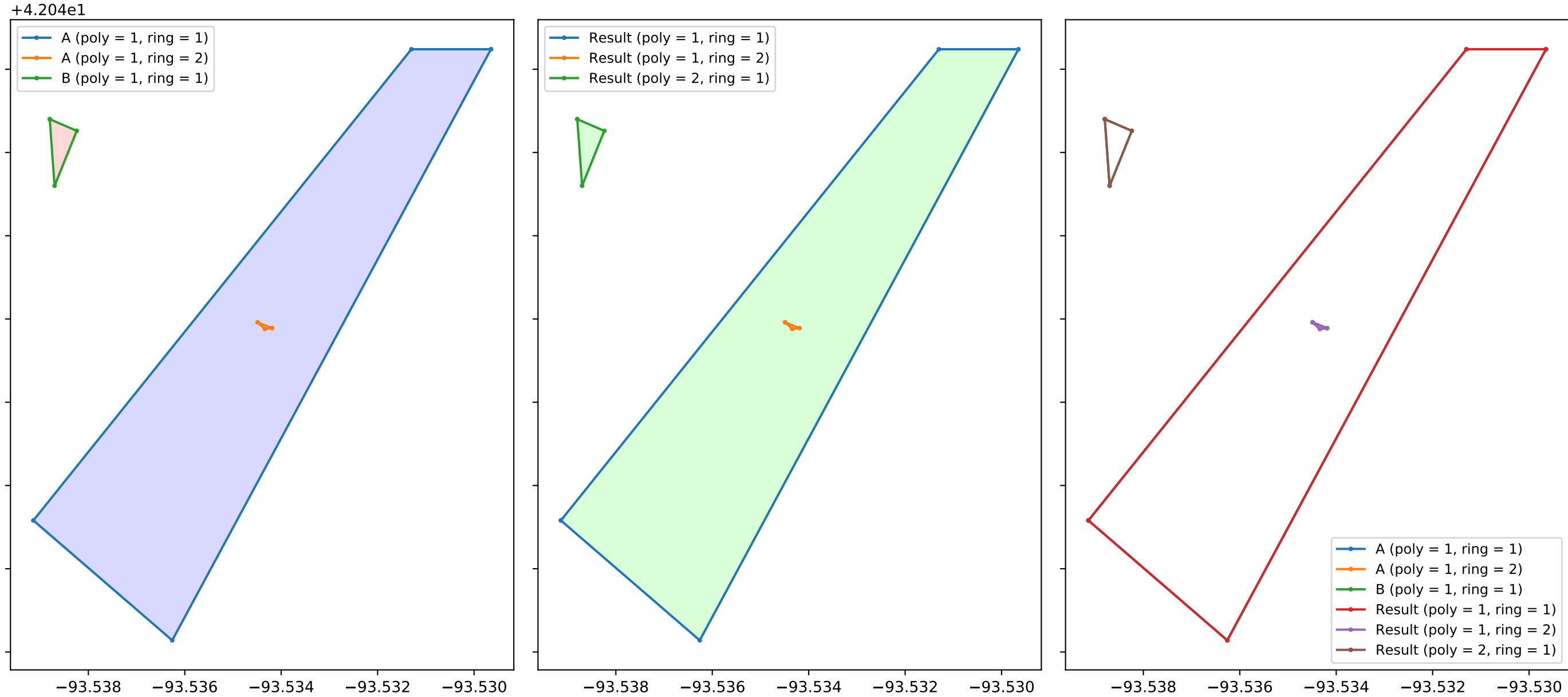
fatal2.geojson / diff



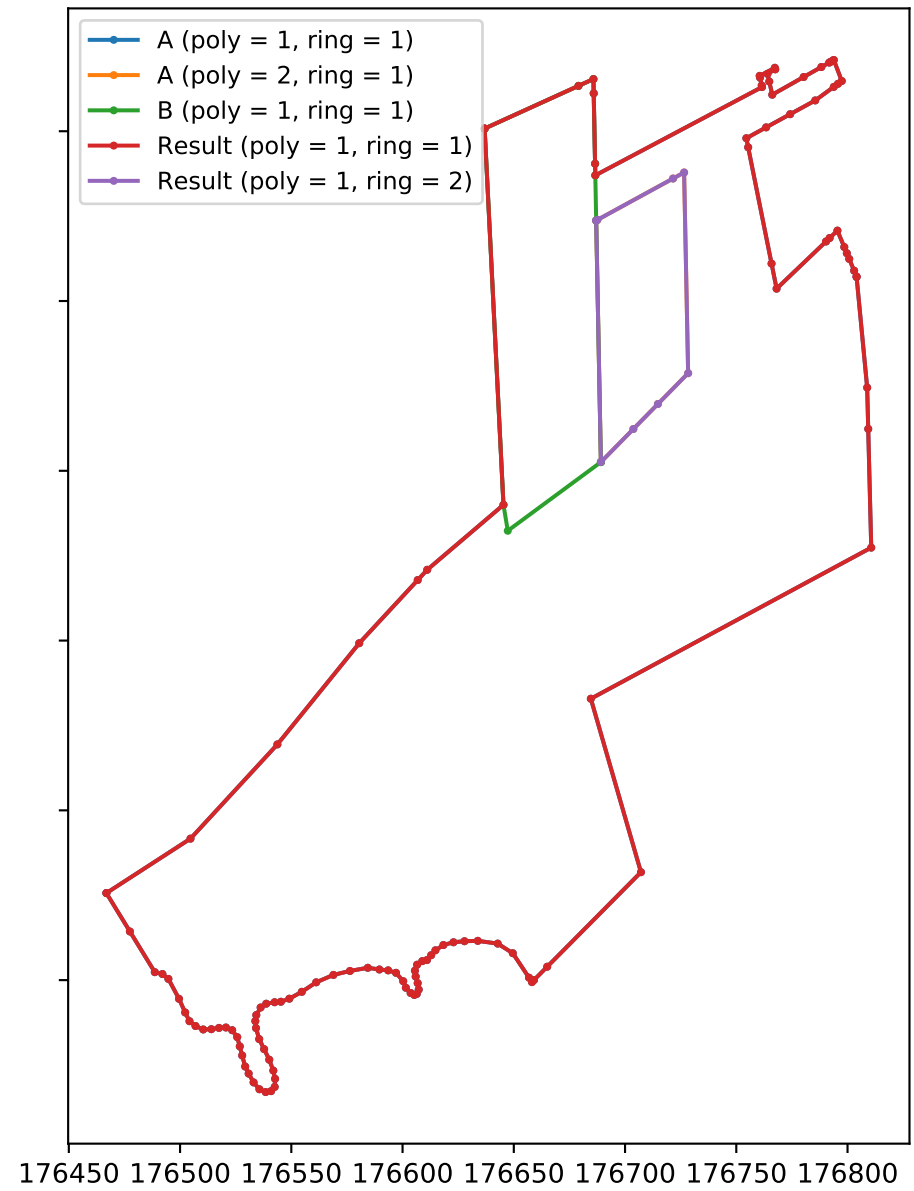
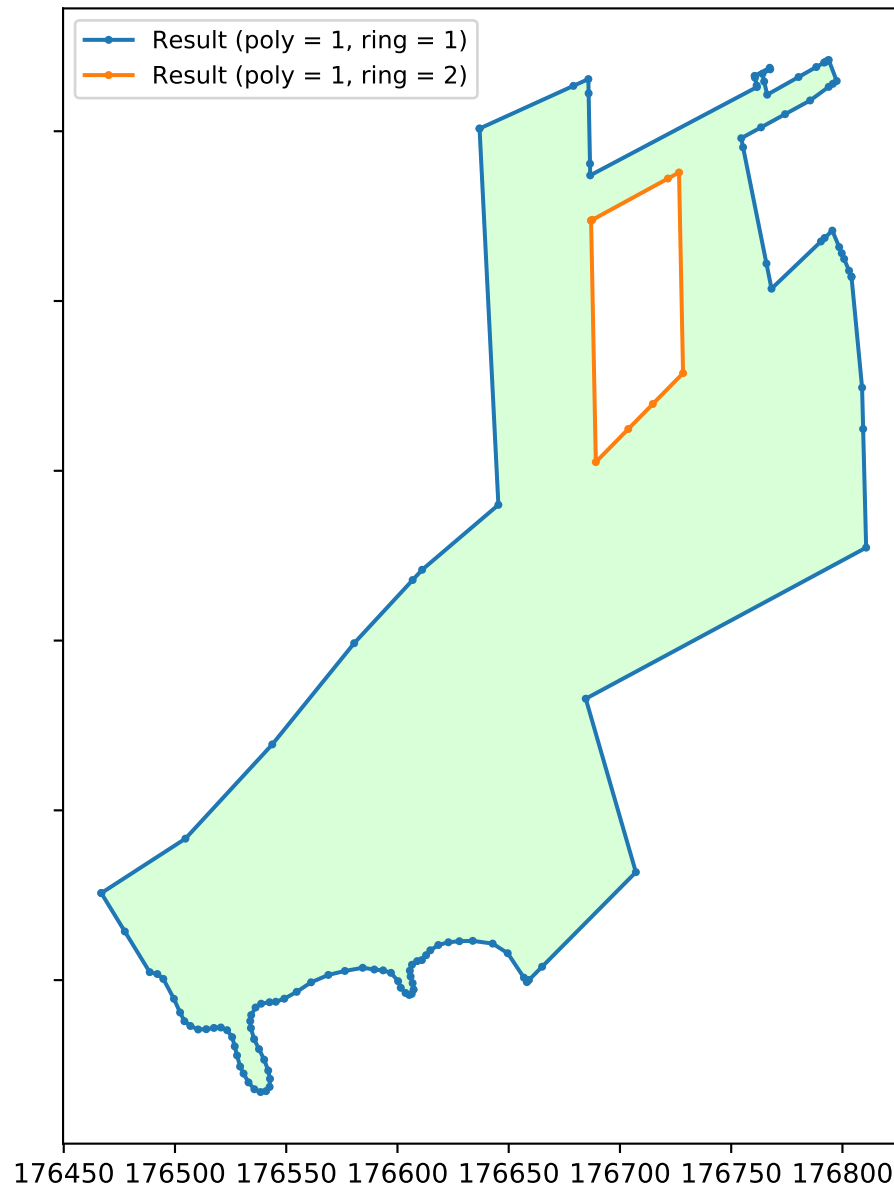
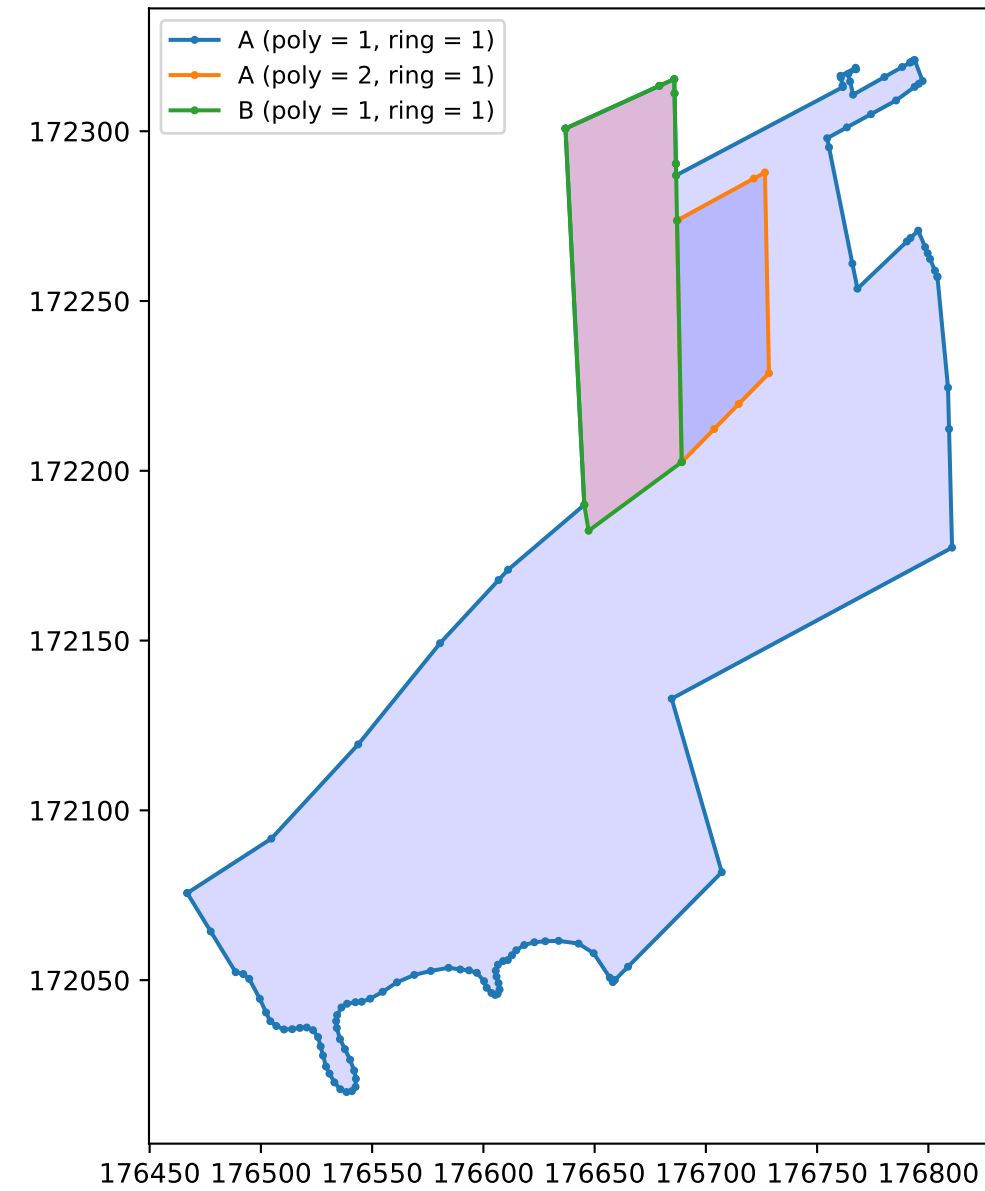




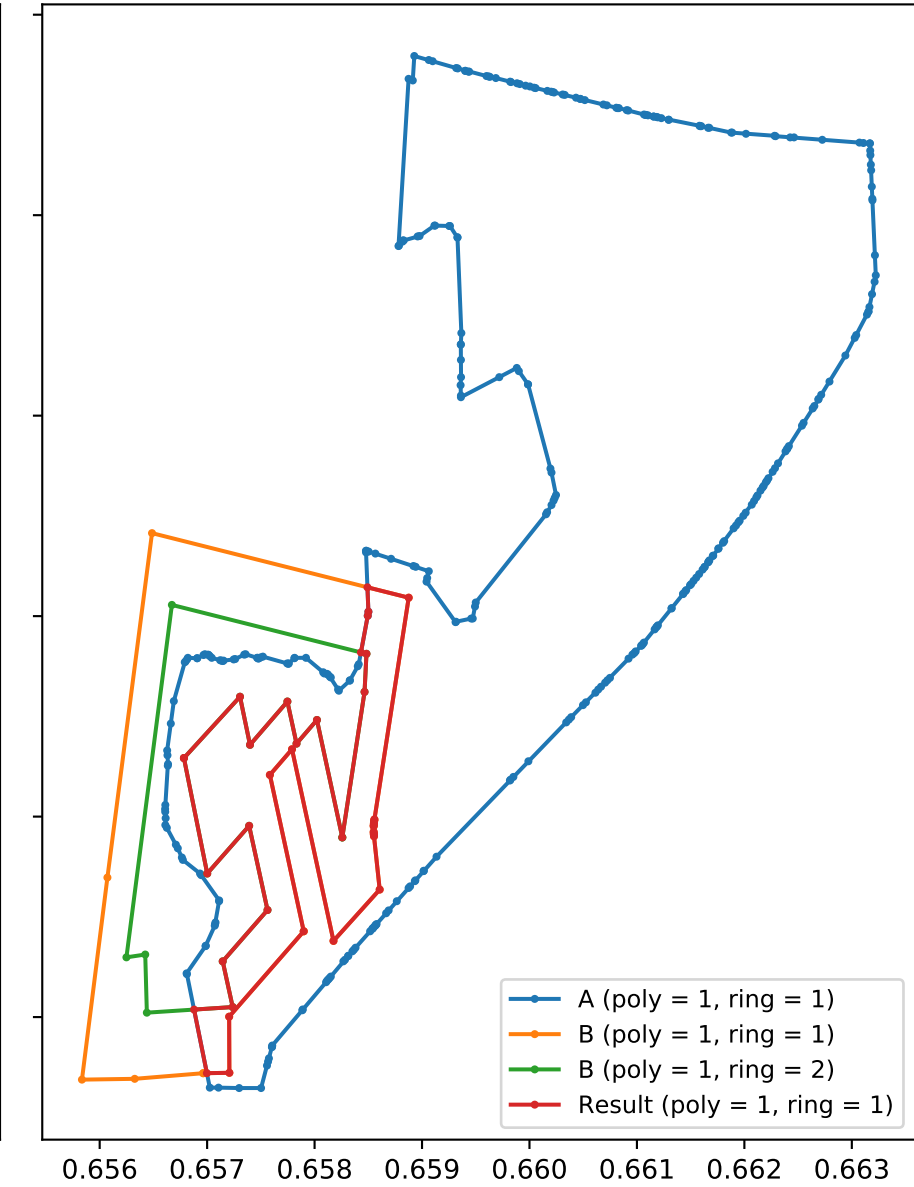
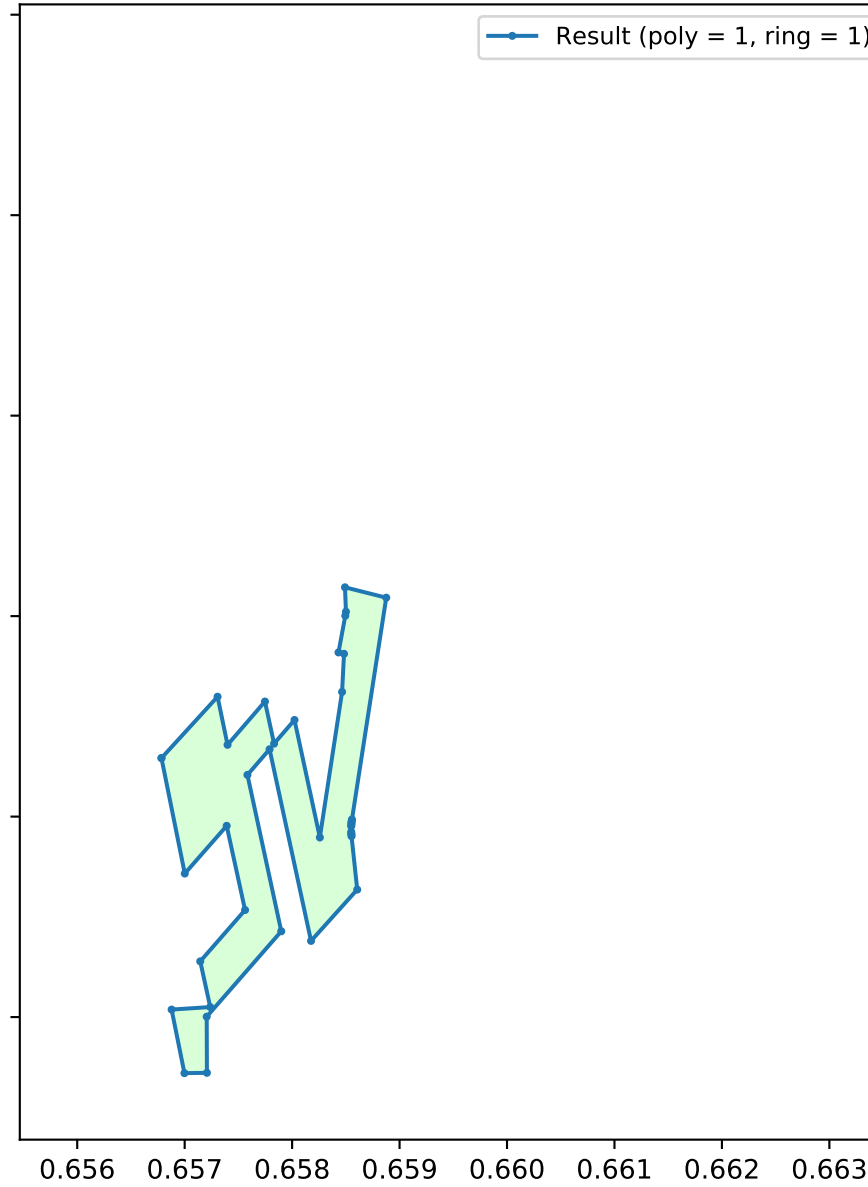
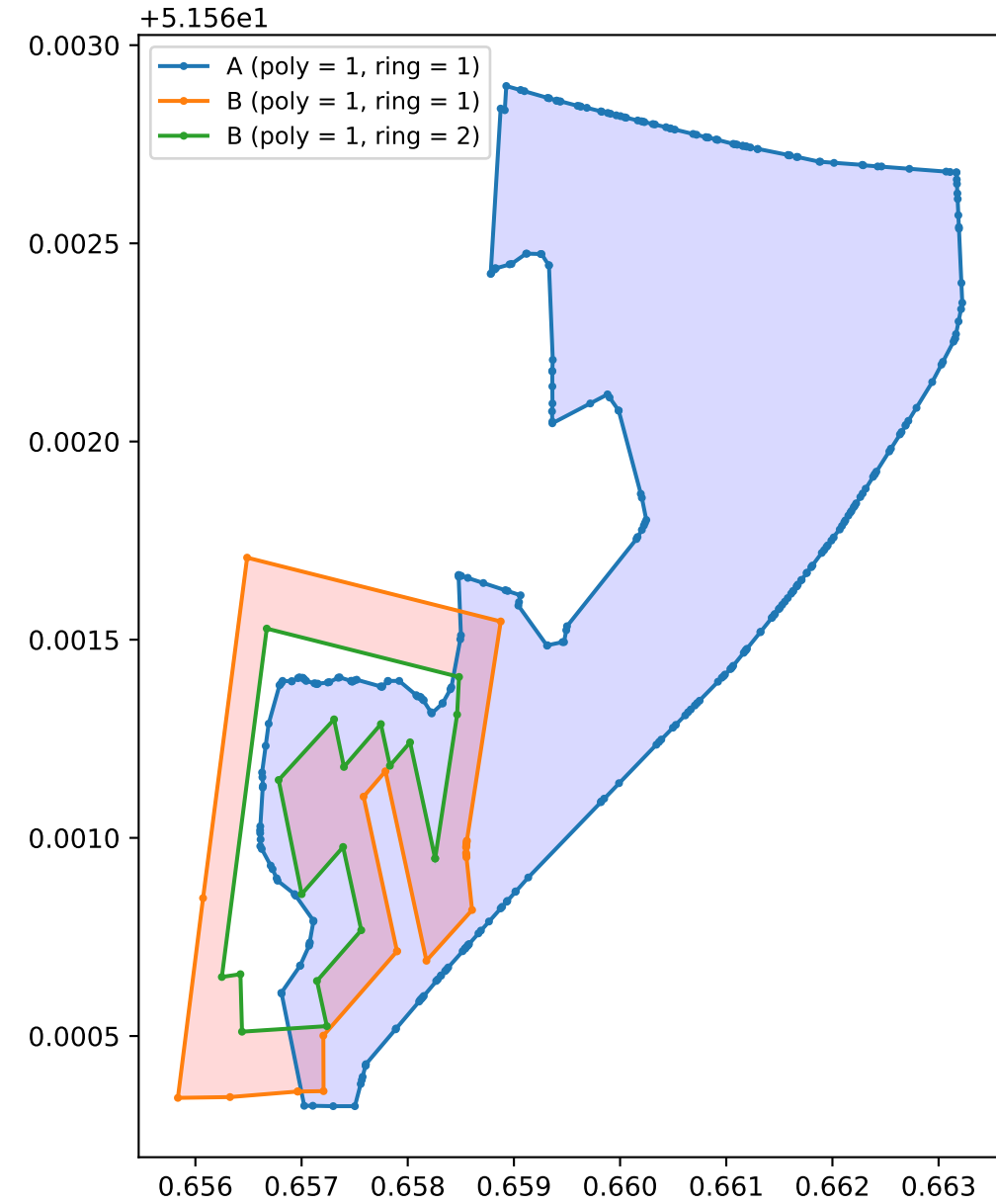
issue69_sub1.geojson / union



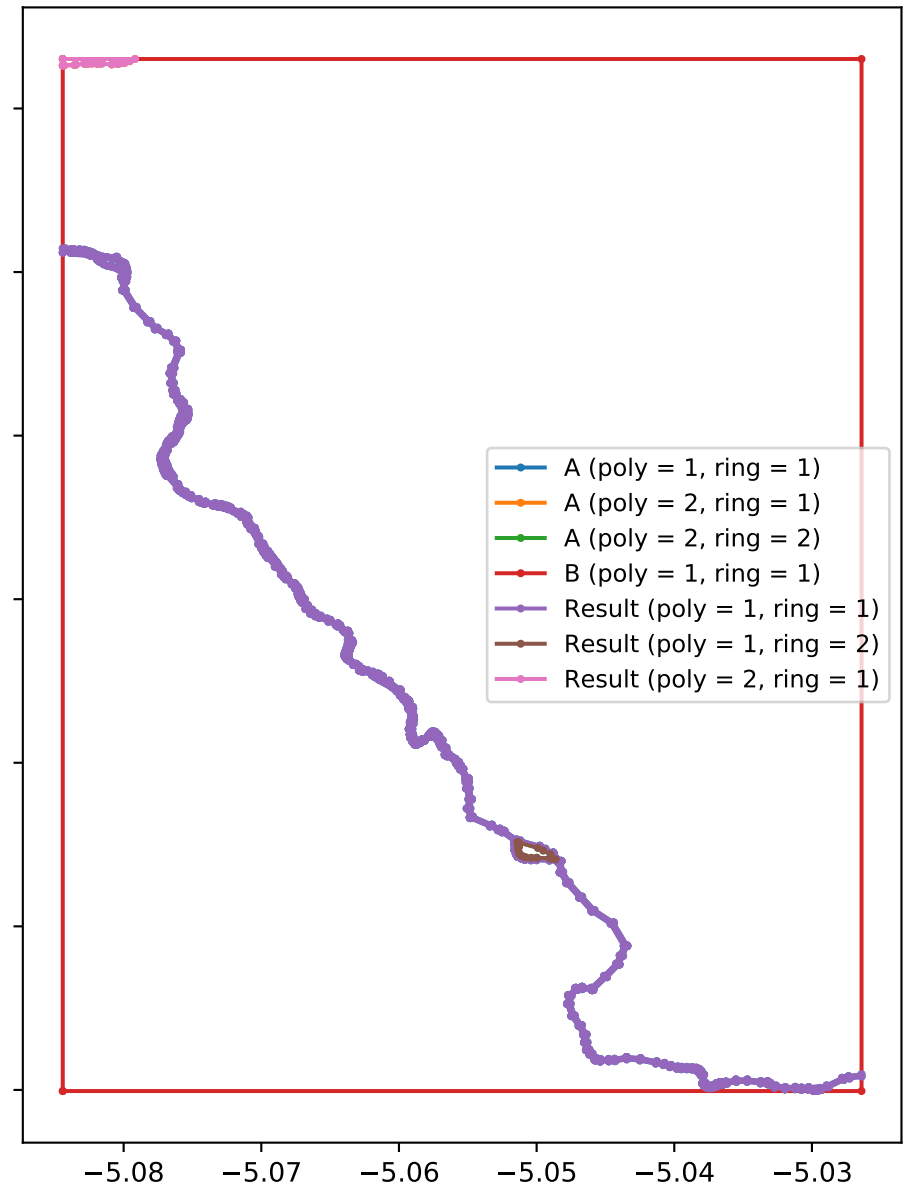
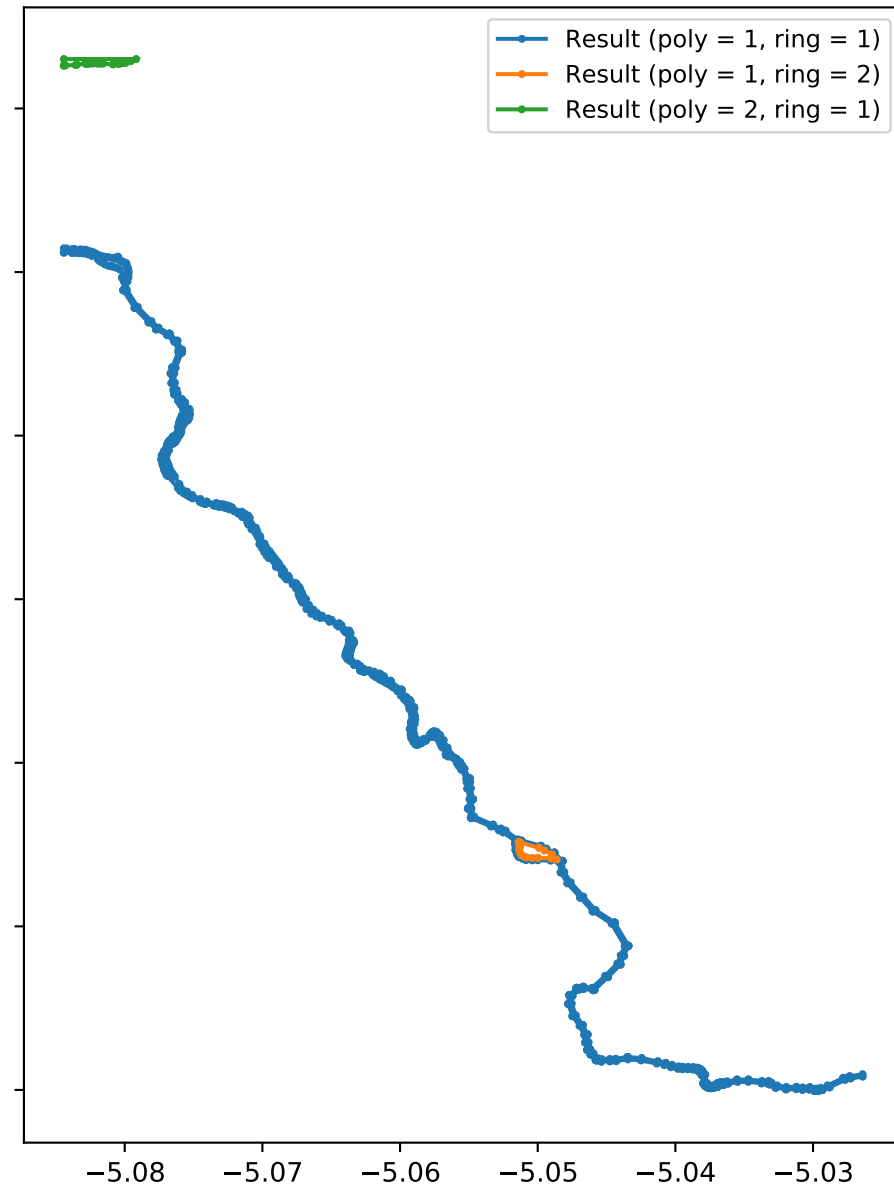
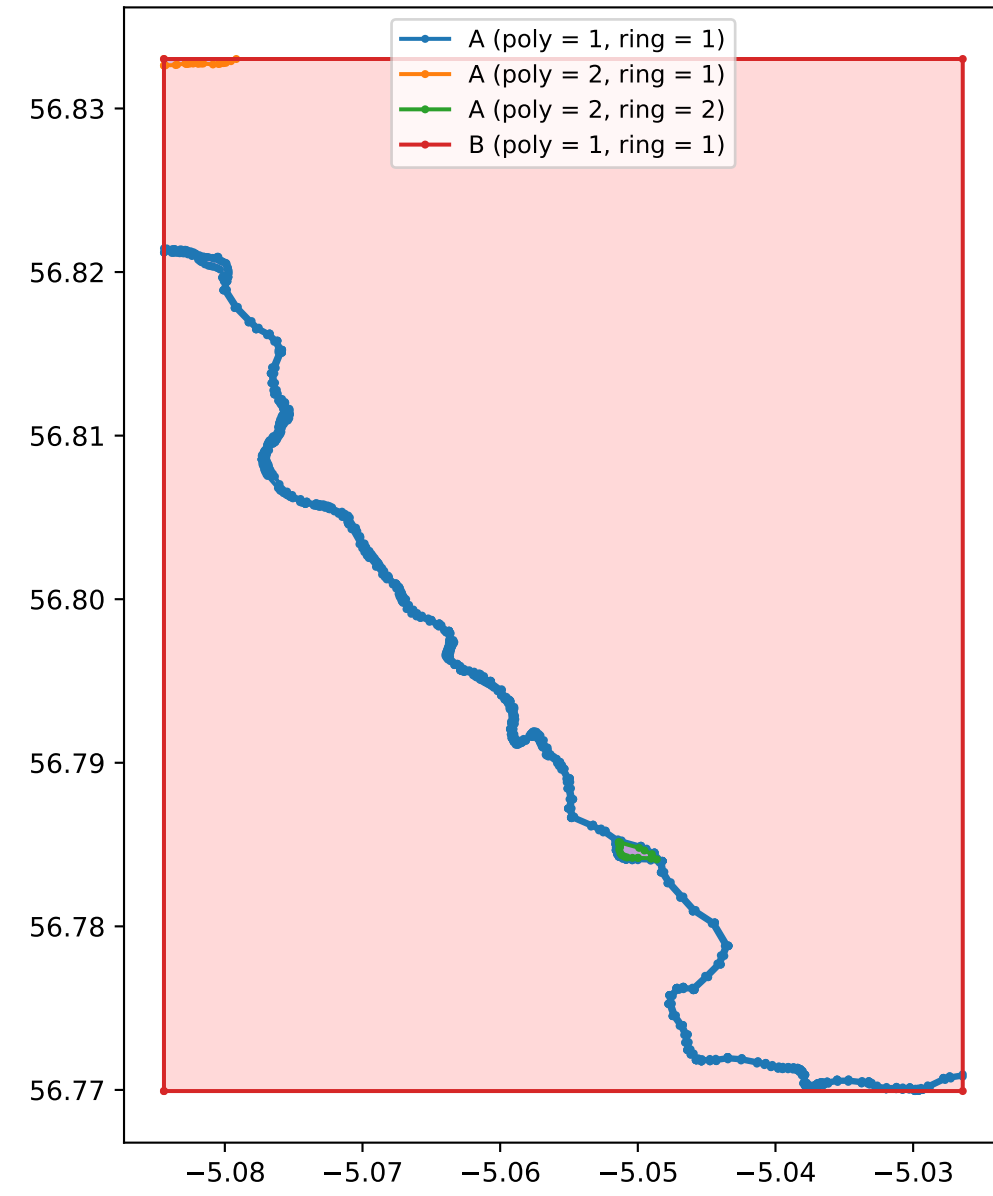
issue71.geojson / union



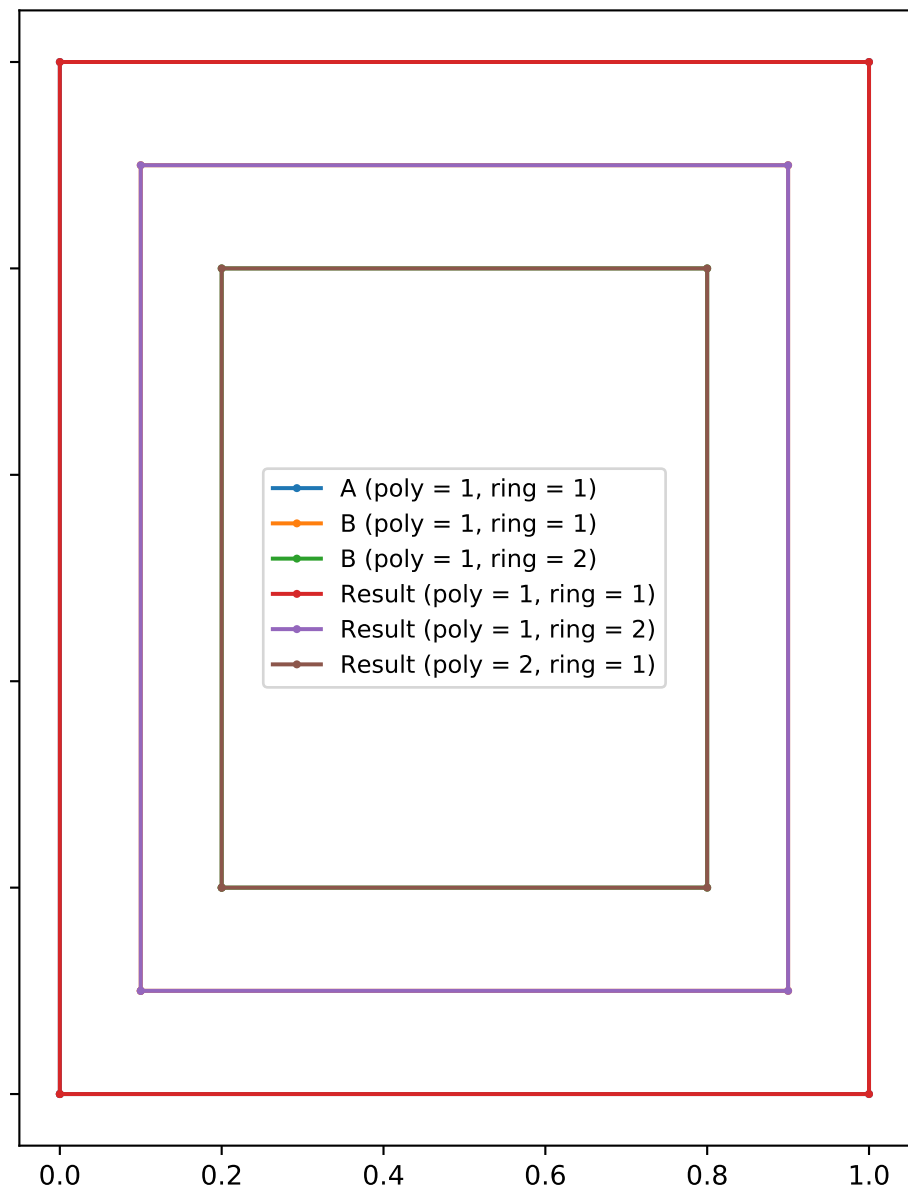

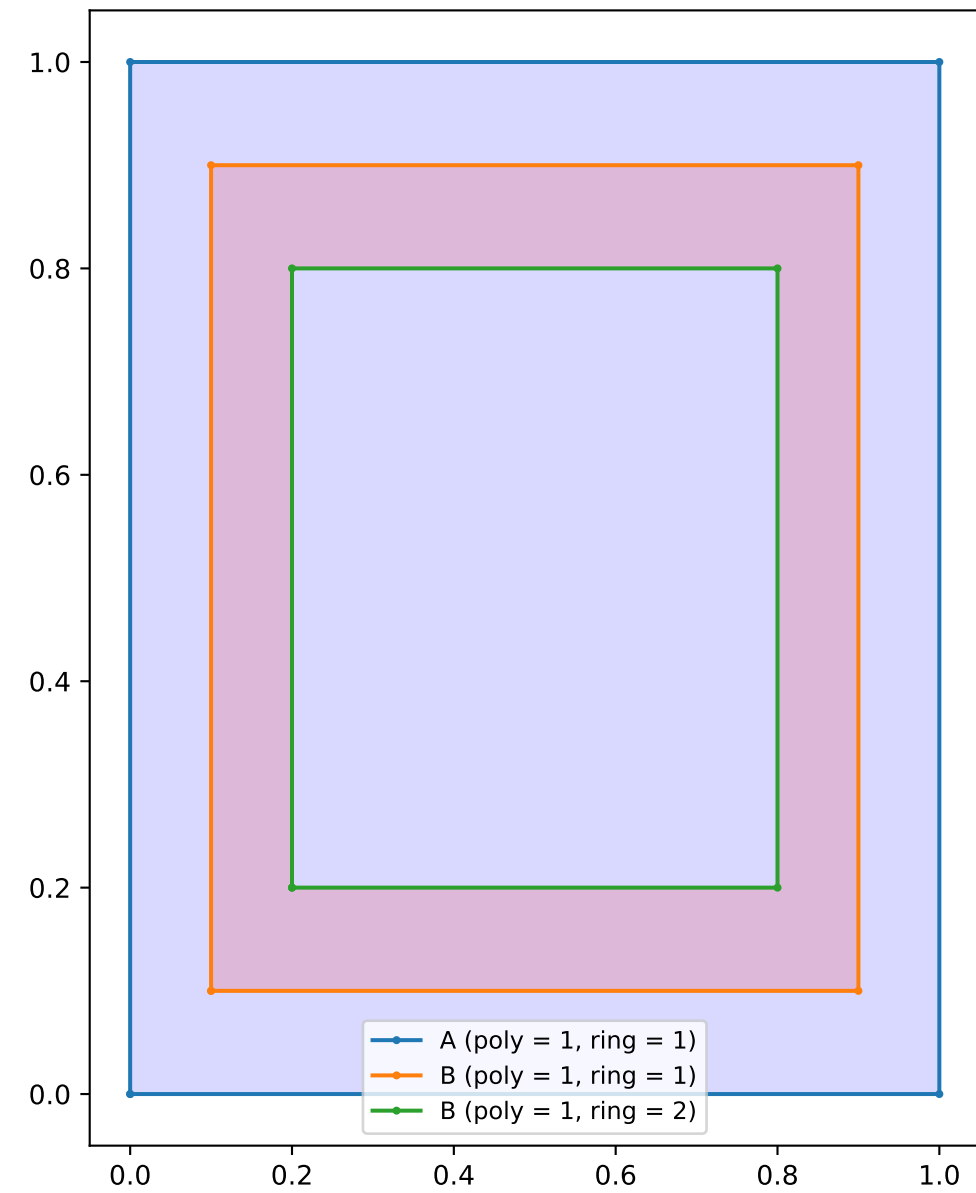
issue93.geojson / intersection



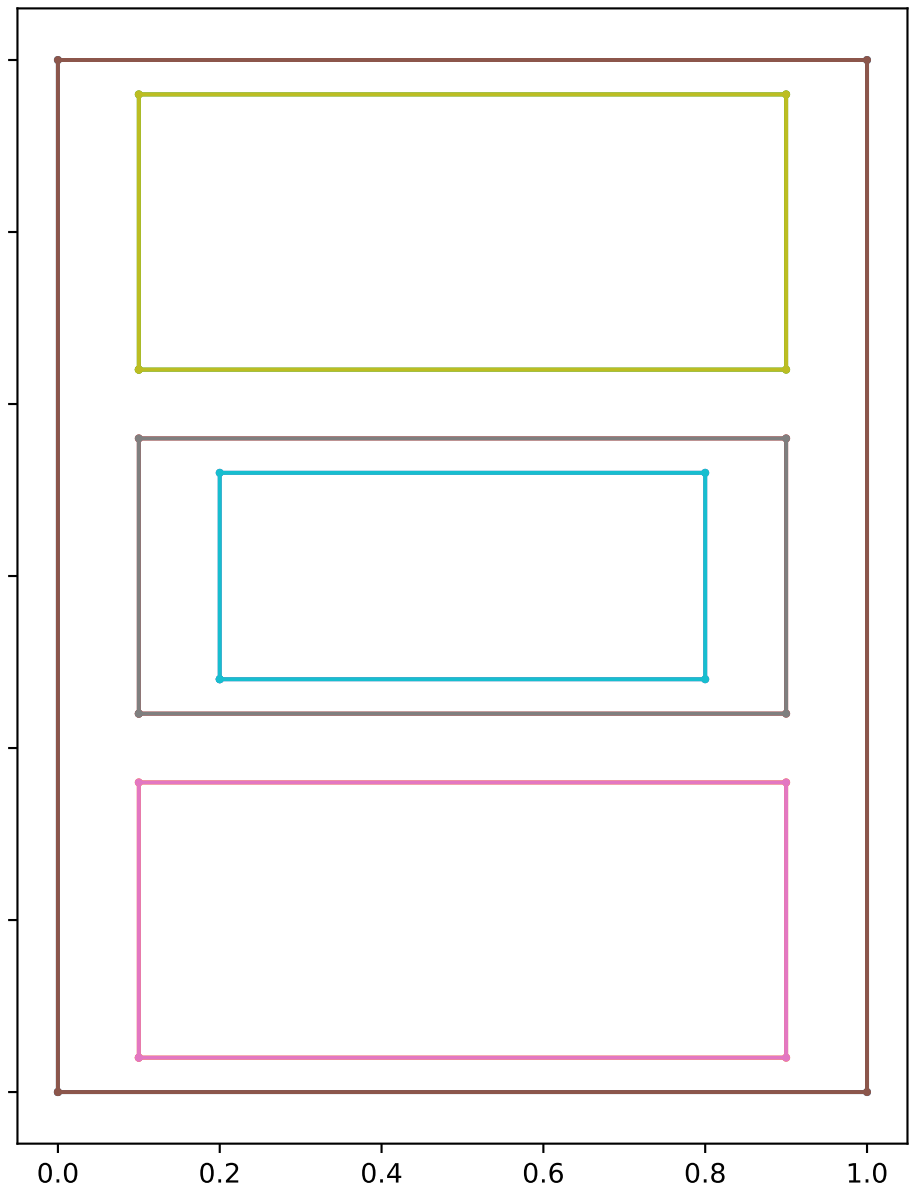
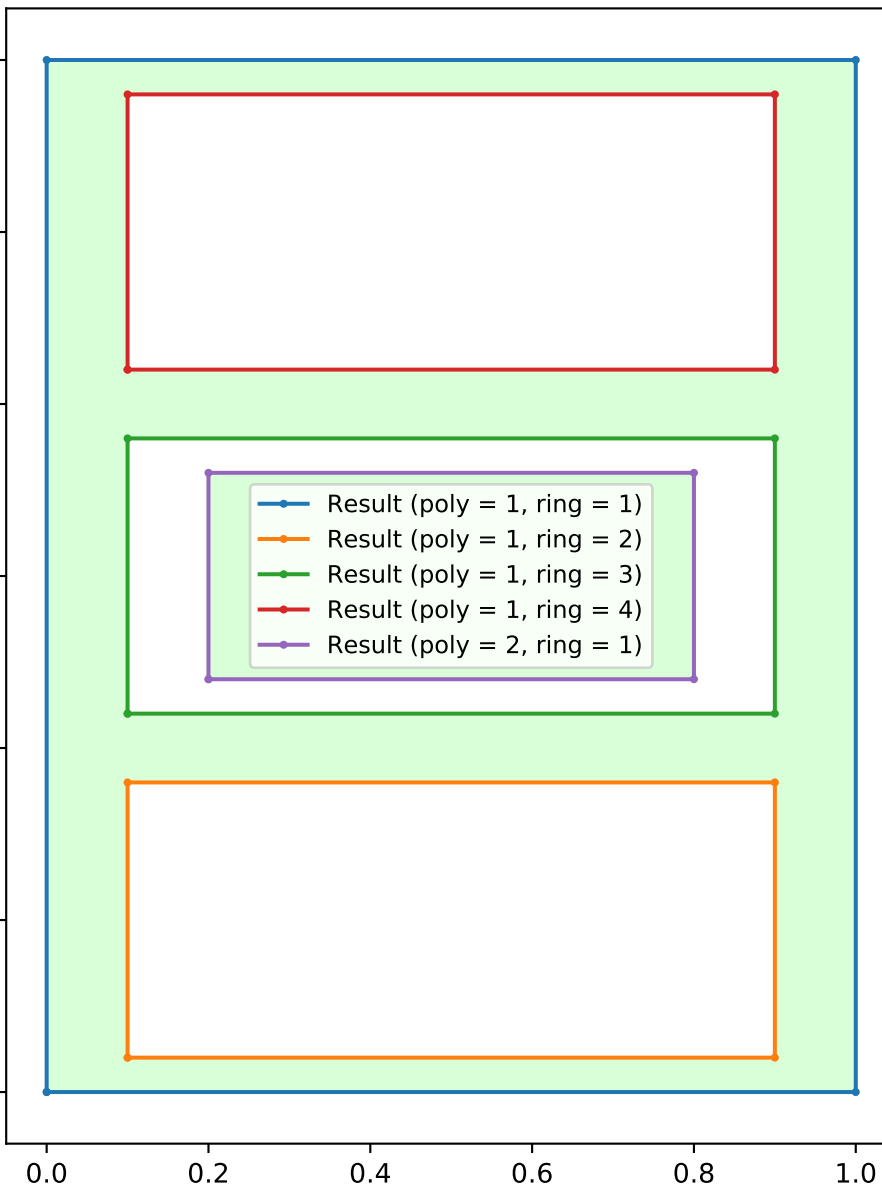
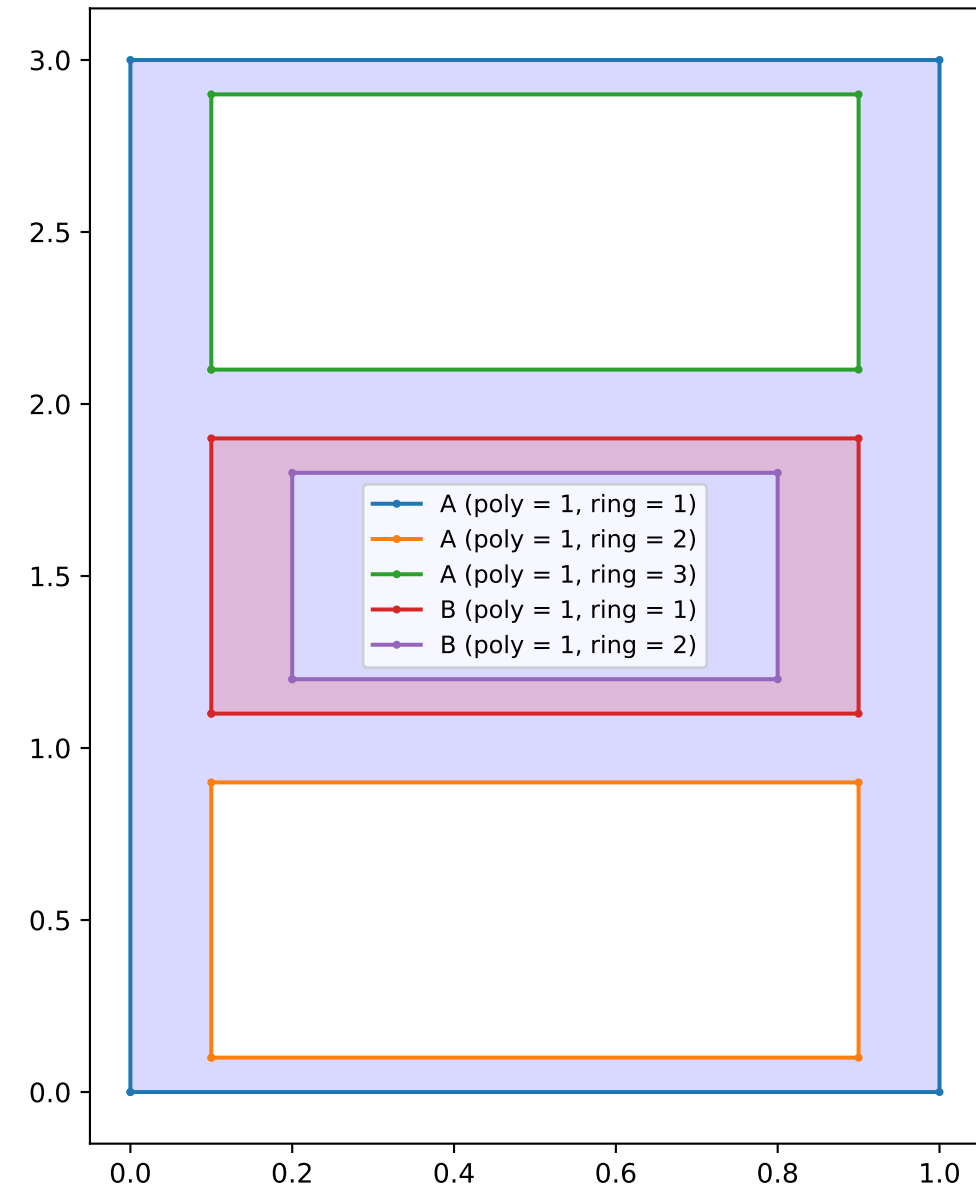
issue96.geojson / intersection



nested_polys1.geojson / diff



nested_polys2.geojson / diff



nested_polys3.geojson / union

