
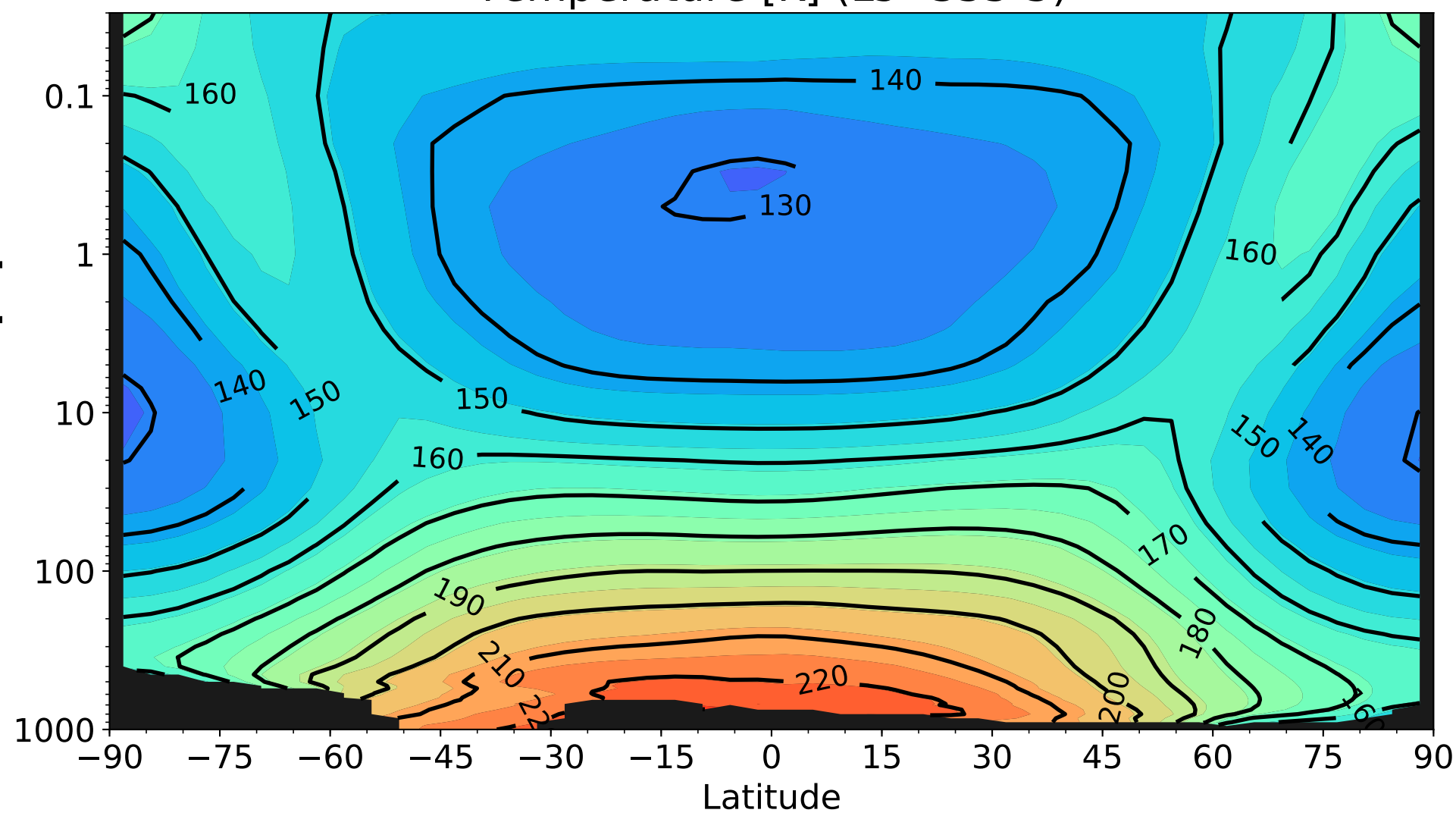
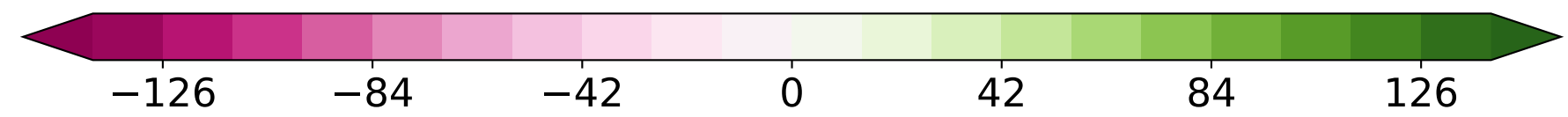
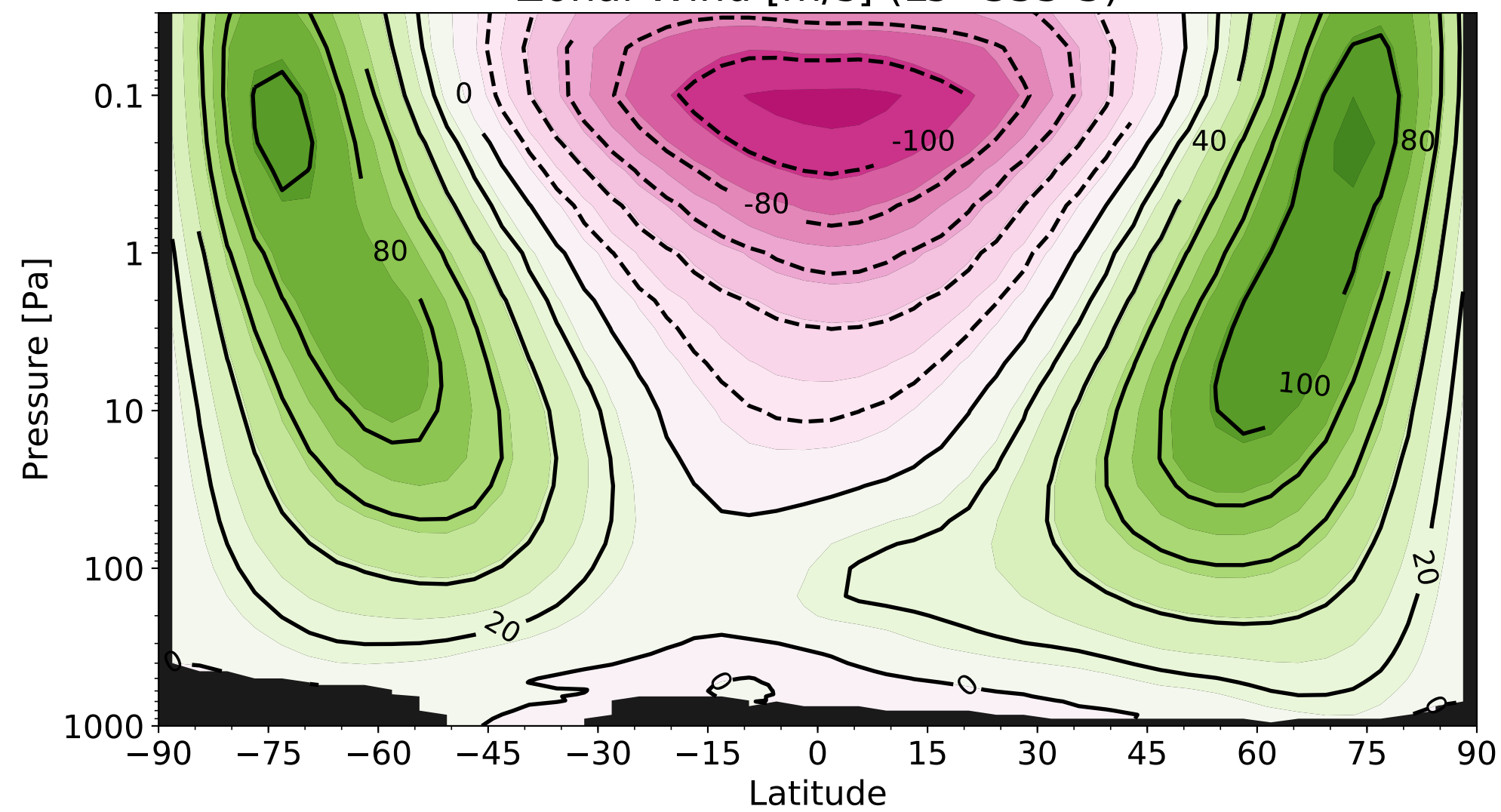


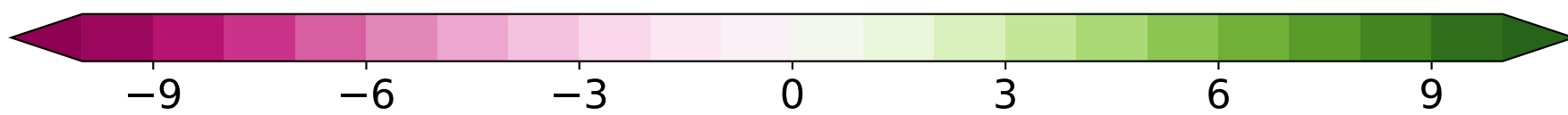
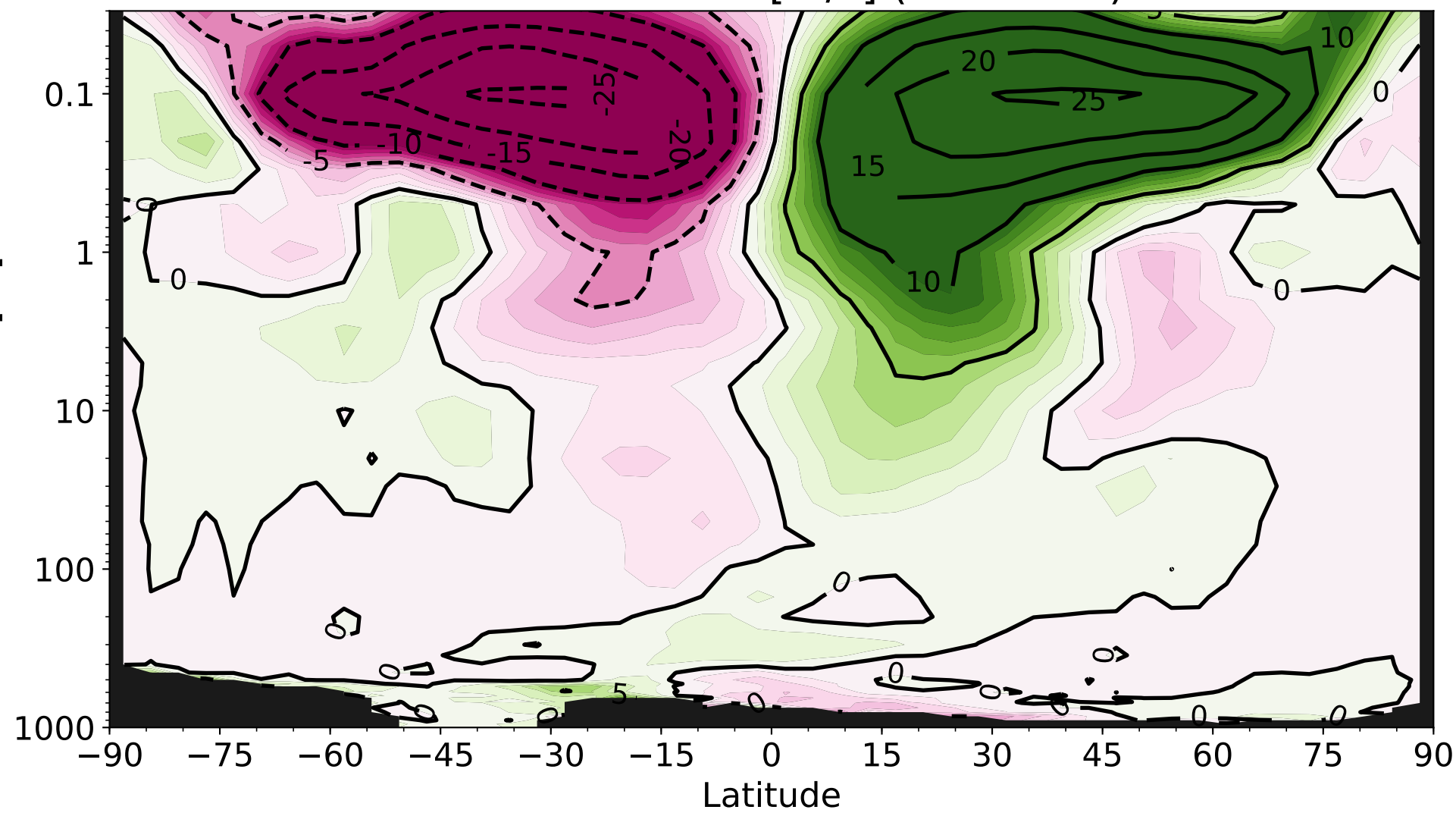
Temperature [K] (Ls=355-5)



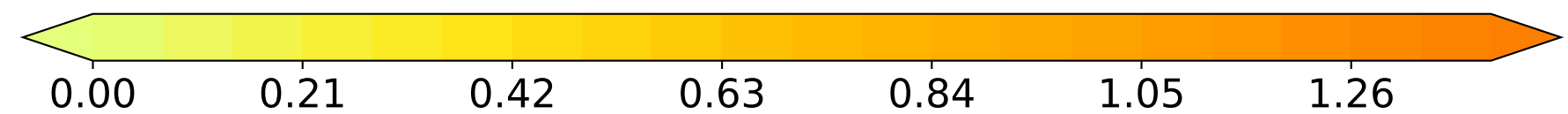
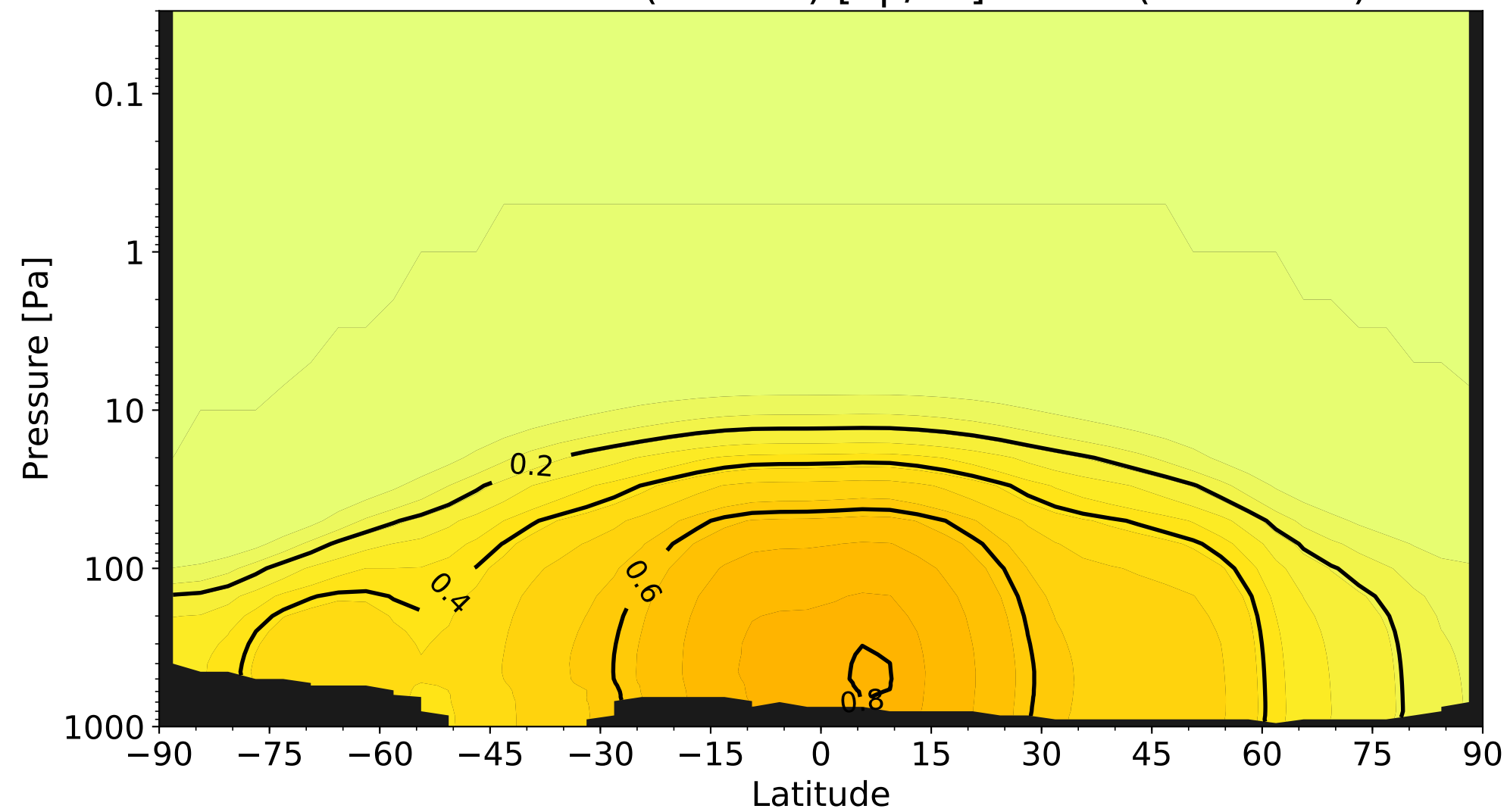
Zonal Wind [m/s] (Ls=355-5)



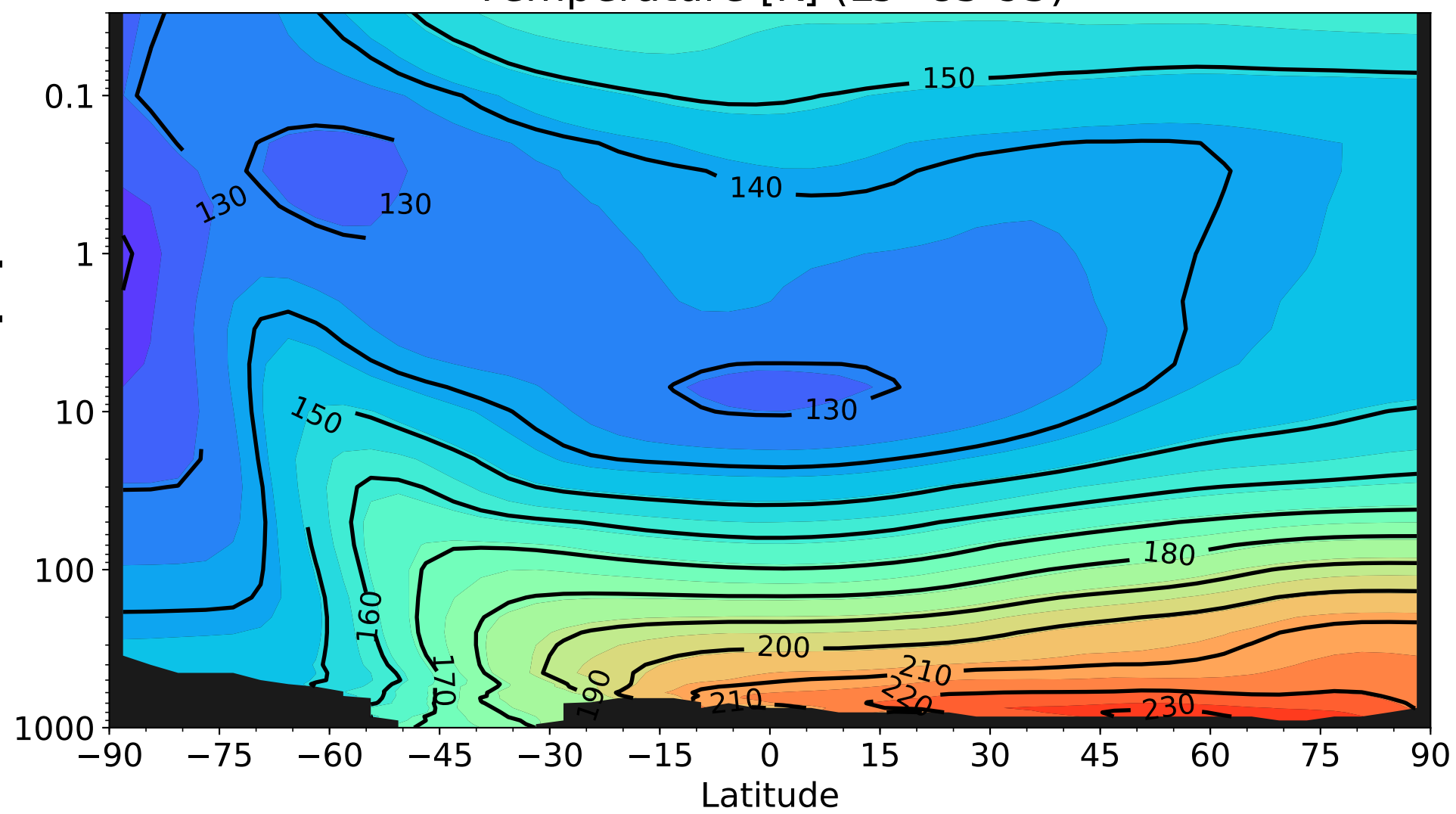
Meridional Wind [m/s] (Ls=355-5)



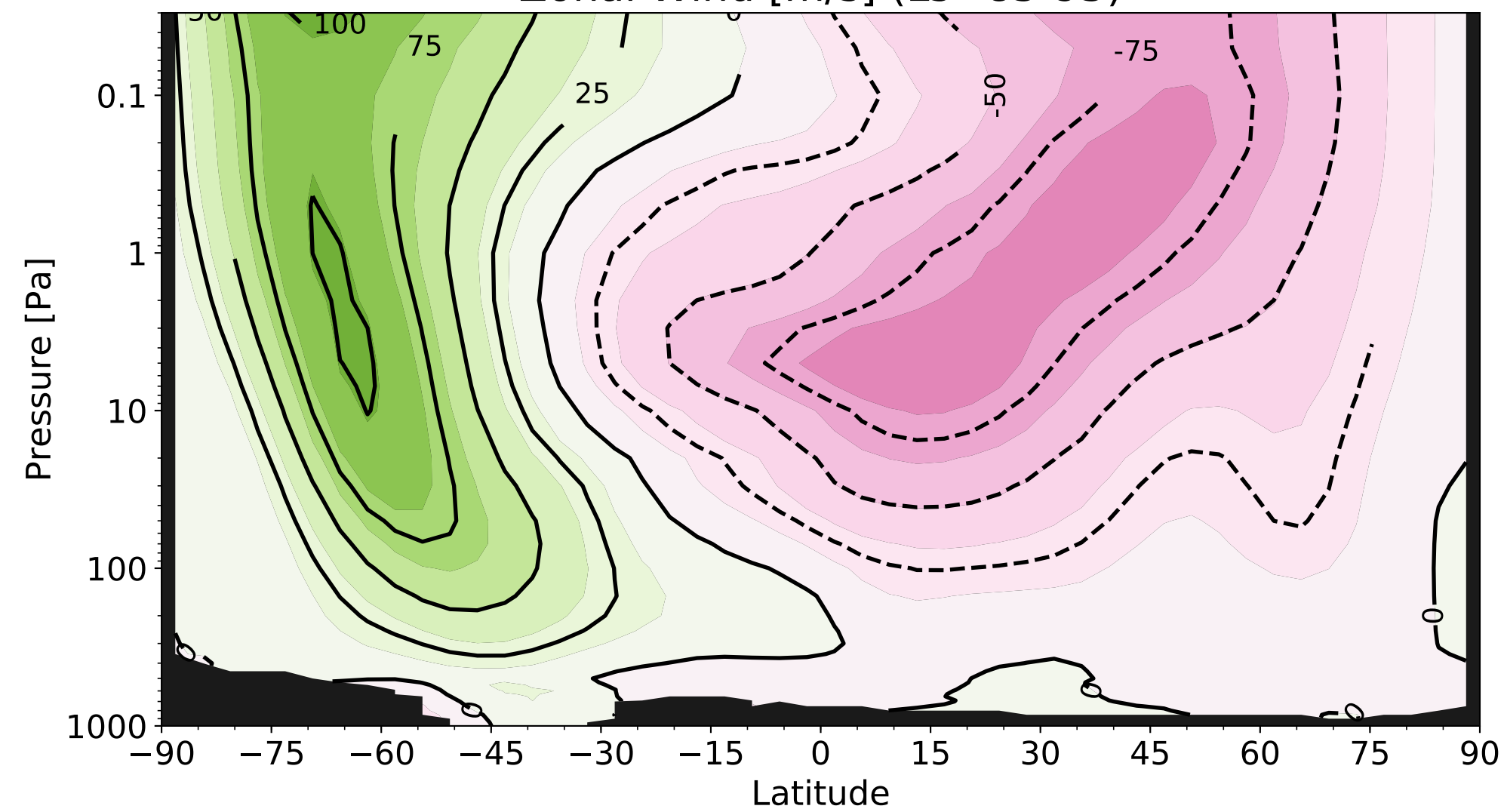
Zonal Mean Dust (dustref) [op/Pa]\*10^3 (Ls=355-5)



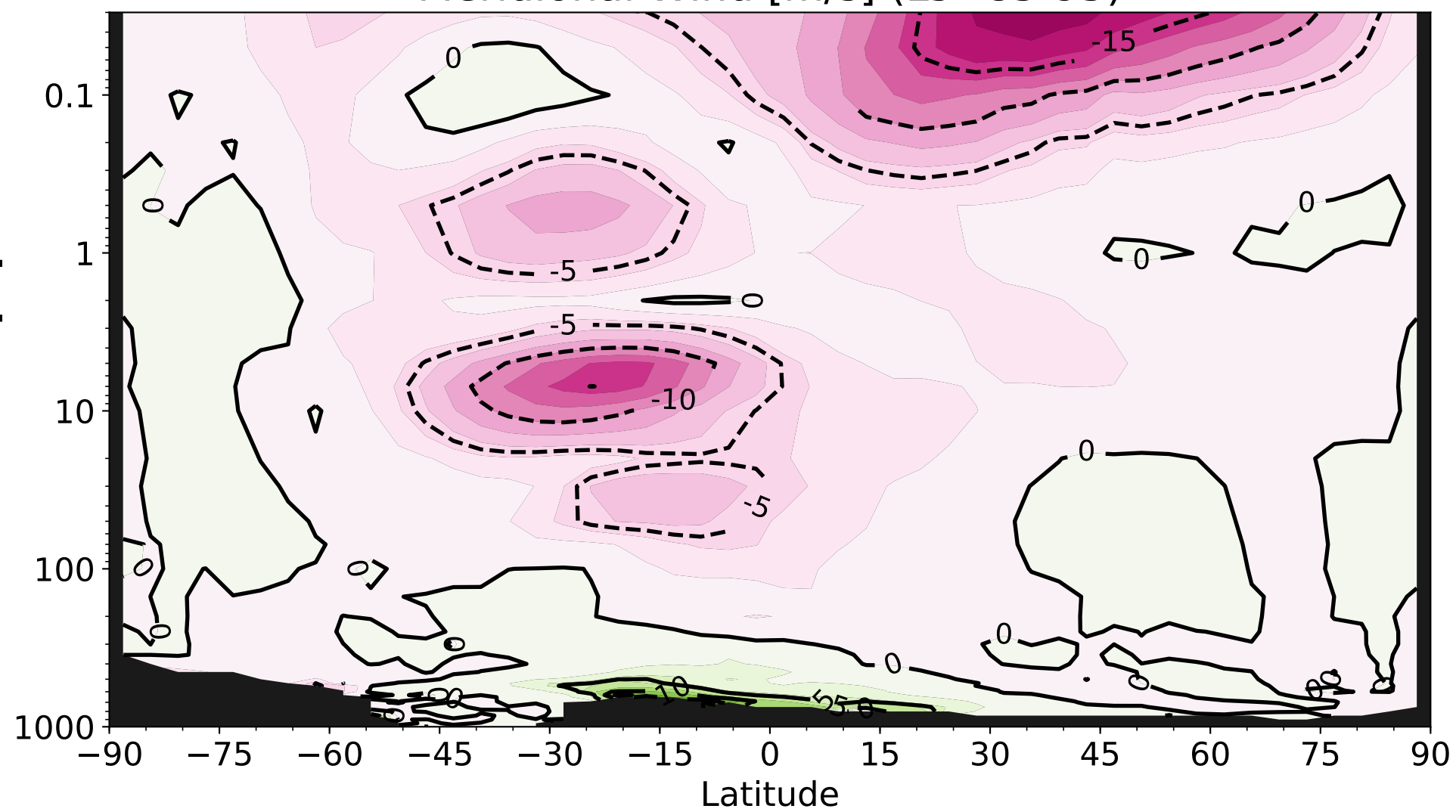
Temperature [K] (Ls=85-95)



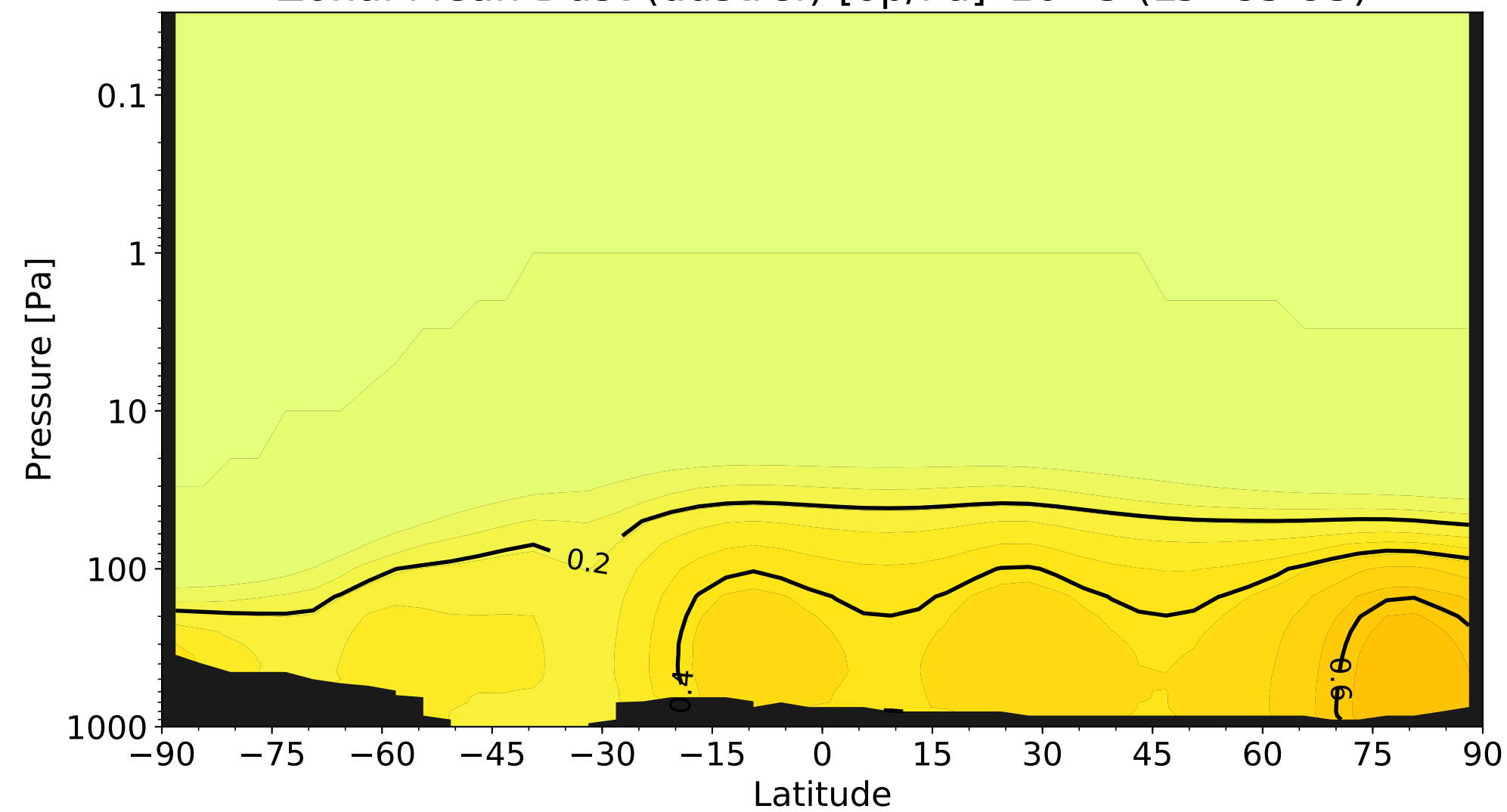
Zonal Wind [m/s] (Ls=85-95)



Meridional Wind [m/s] (Ls=85-95)

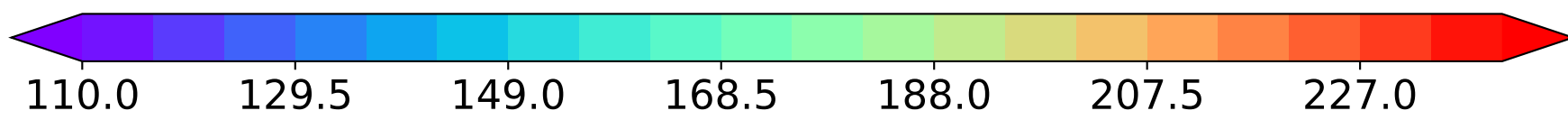
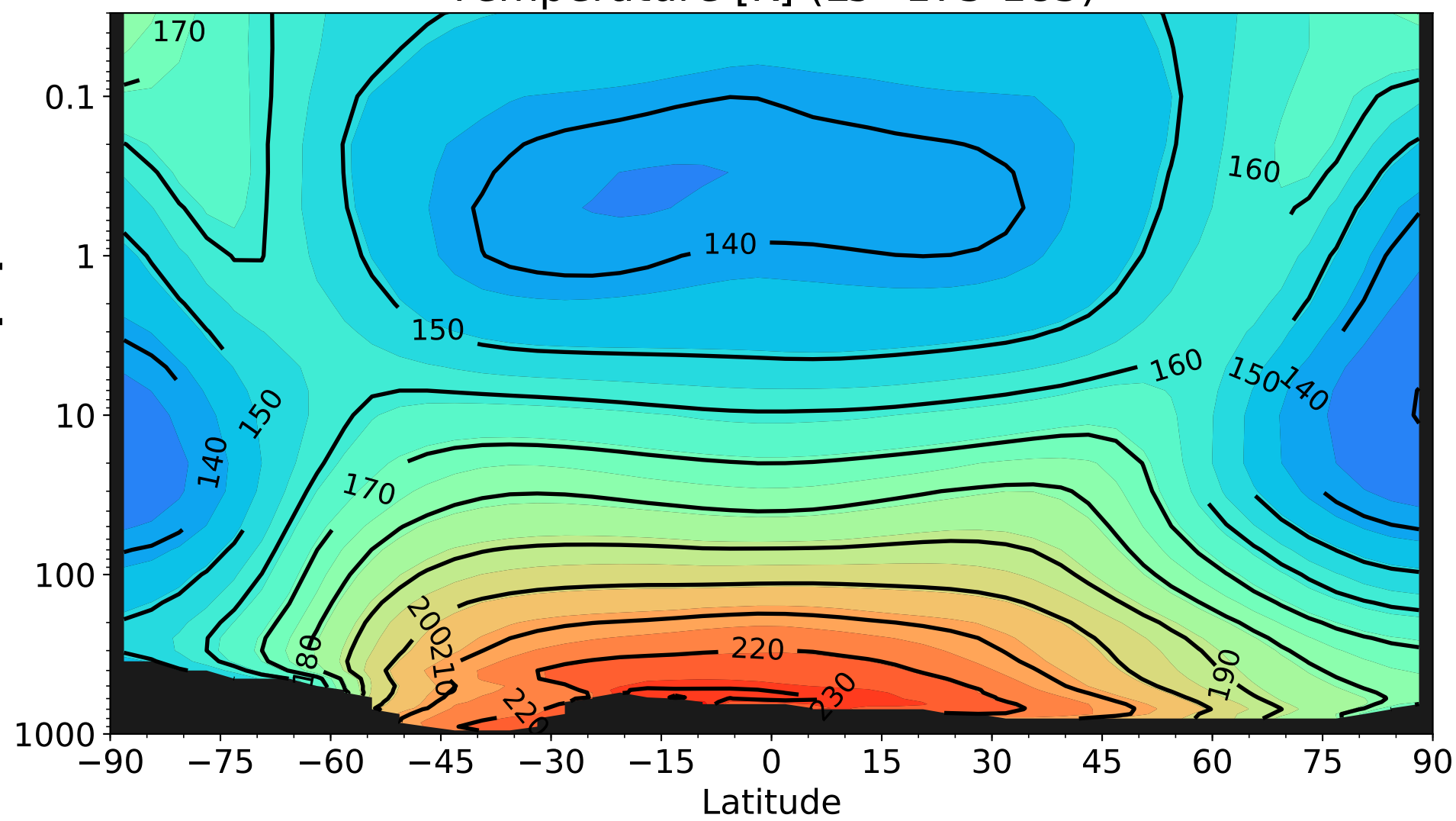


Zonal Mean Dust (dustref) [op/Pa]\*10^3 (Ls=85-95)


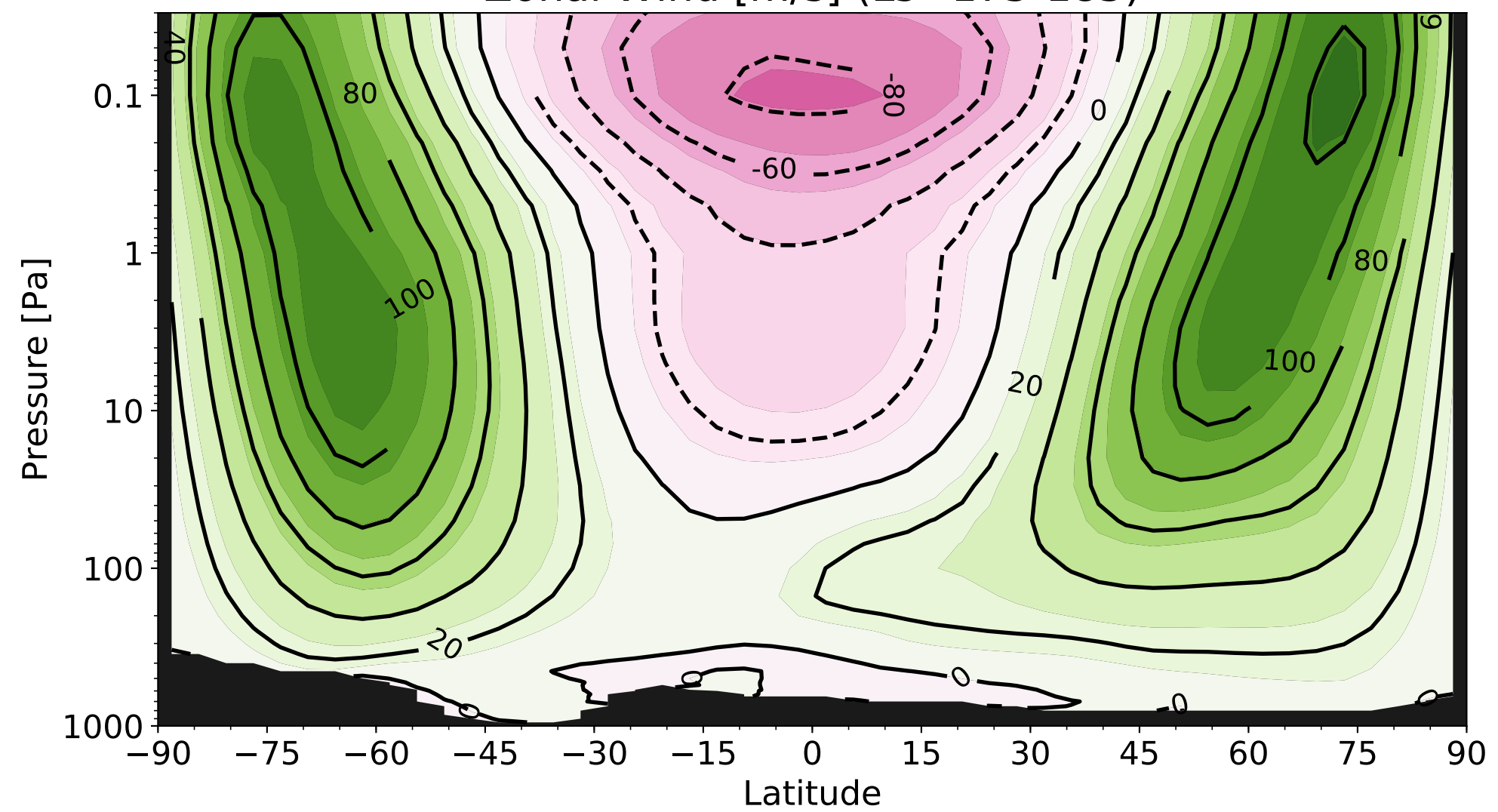





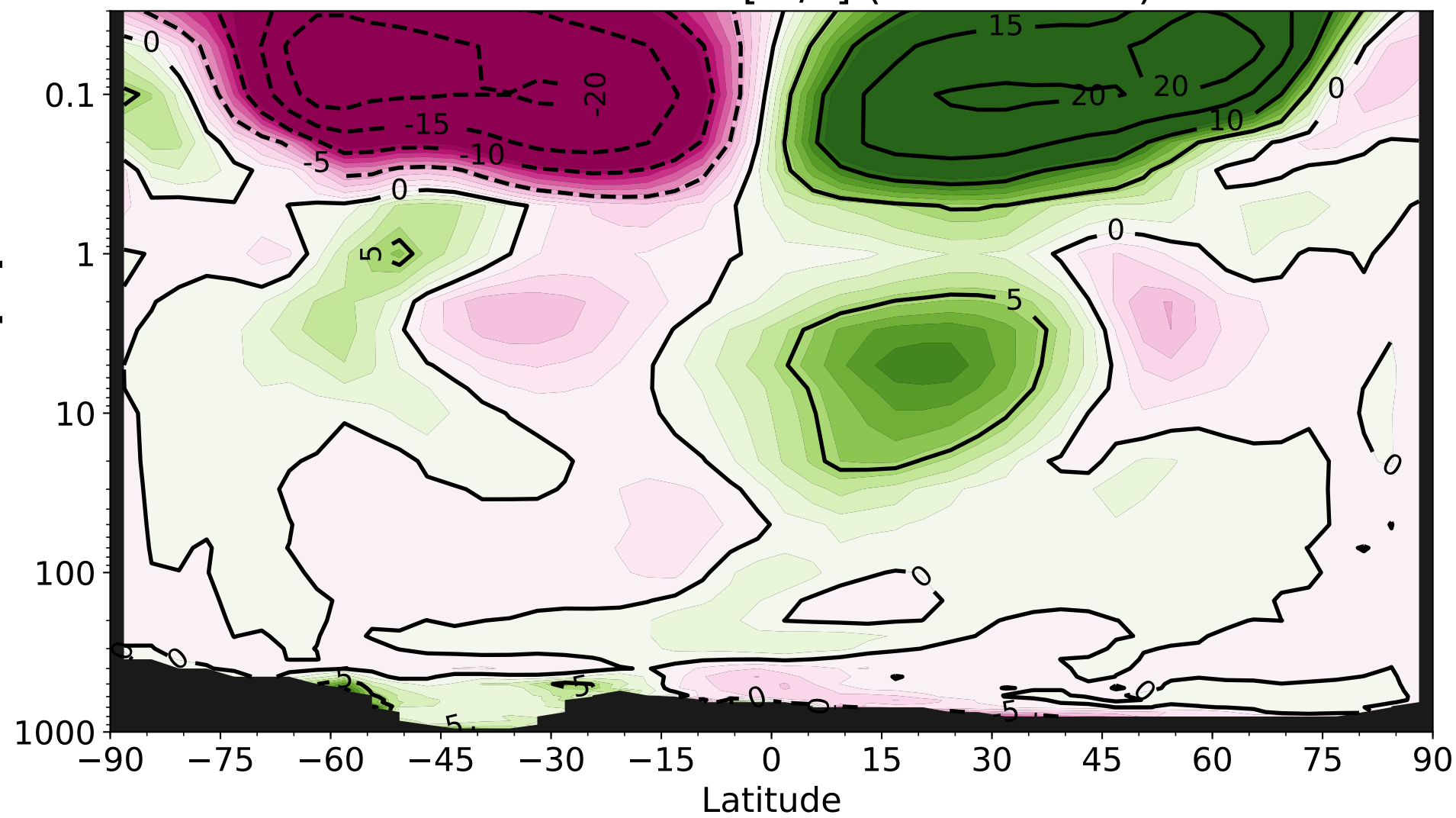
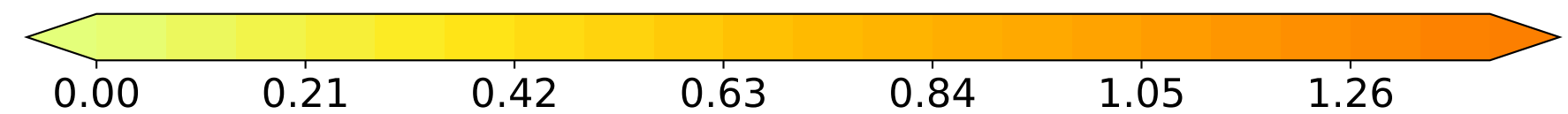
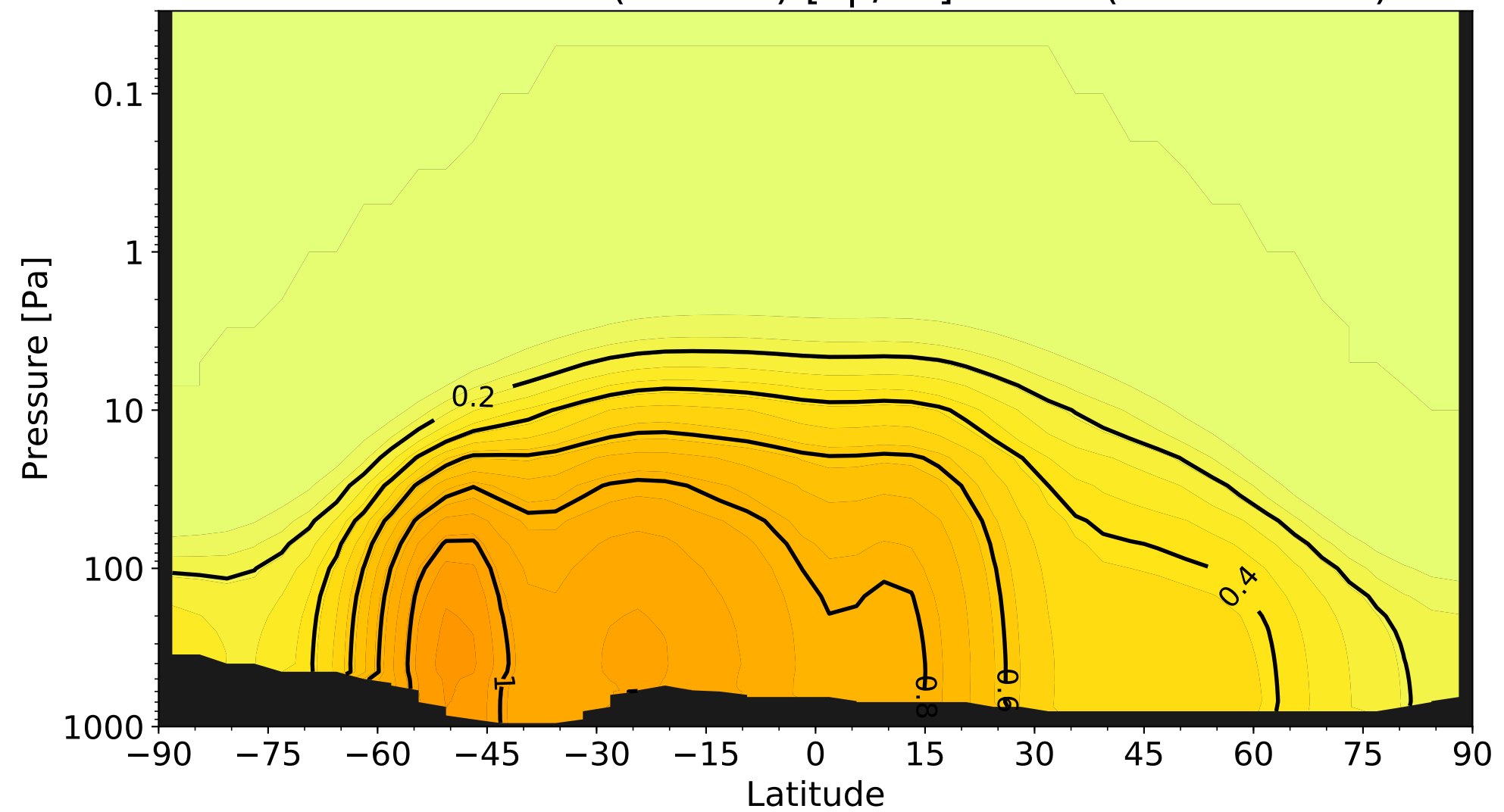
Temperature [K] (Ls=175-185)



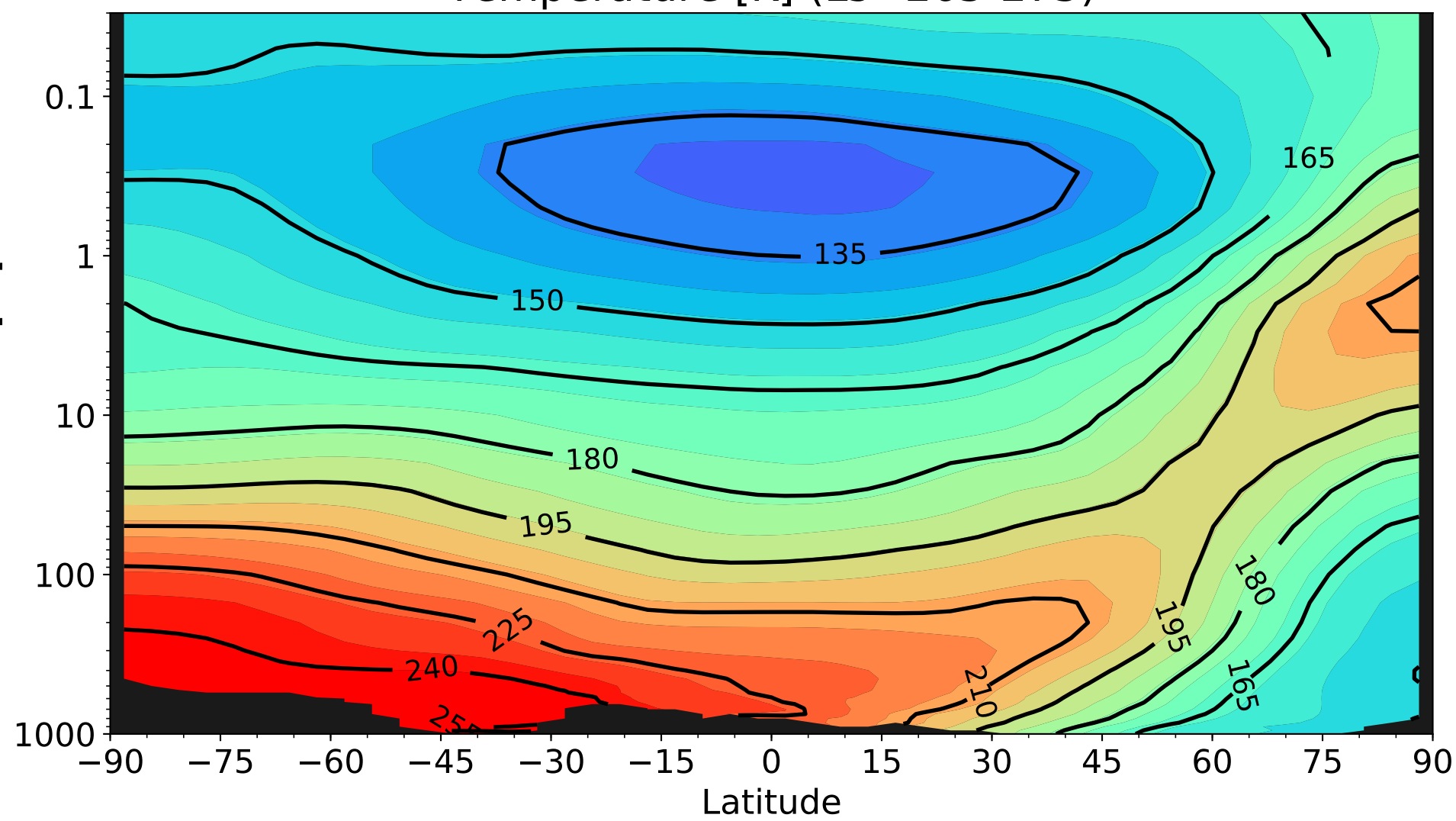
Zonal Wind [m/s] (Ls=175-185)



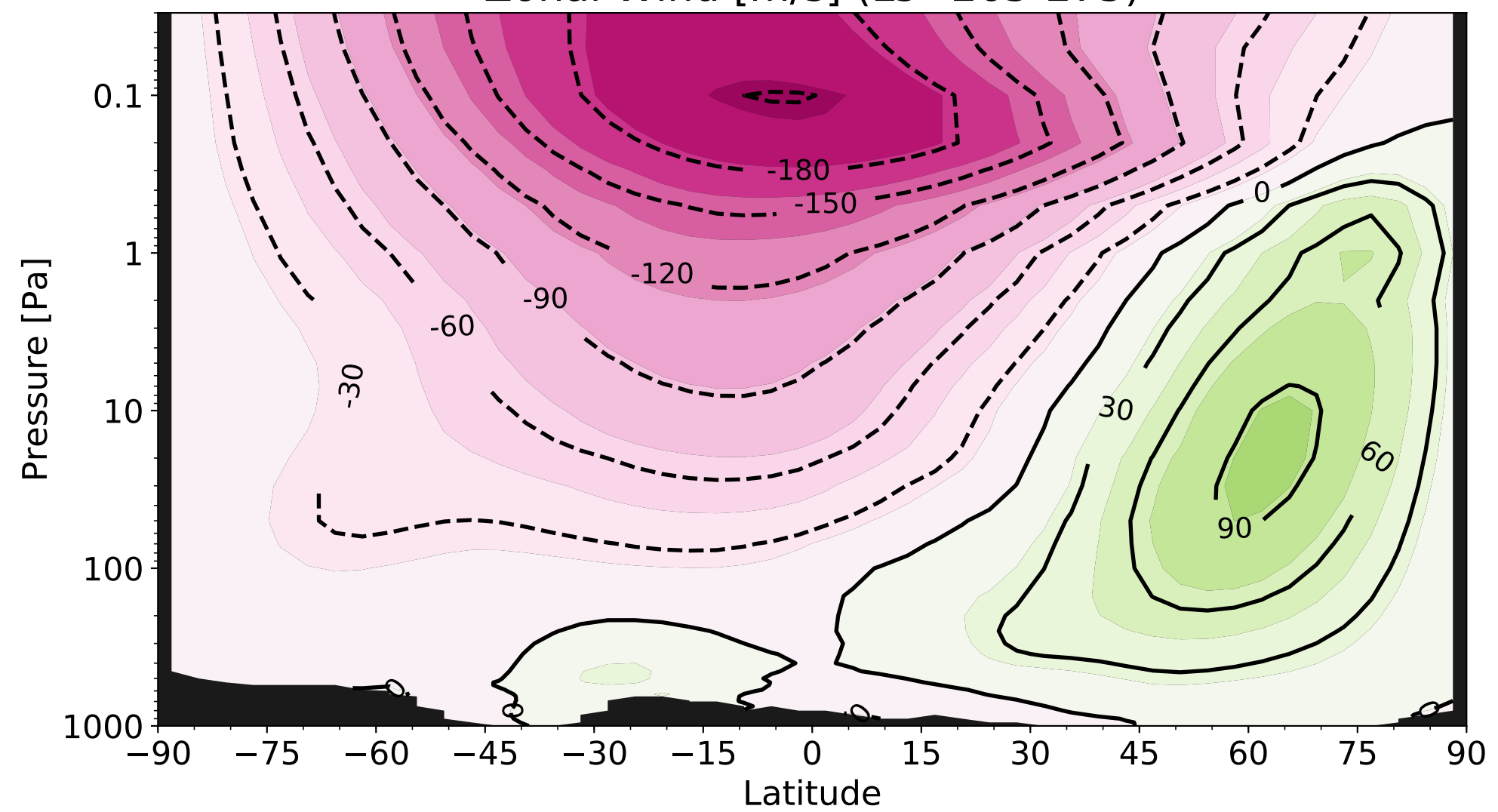
Meridional Wind [m/s] (Ls=175-185)

Zonal Mean Dust (dustref) [op/Pa]\*10<sup>3</sup> (Ls=175-185)

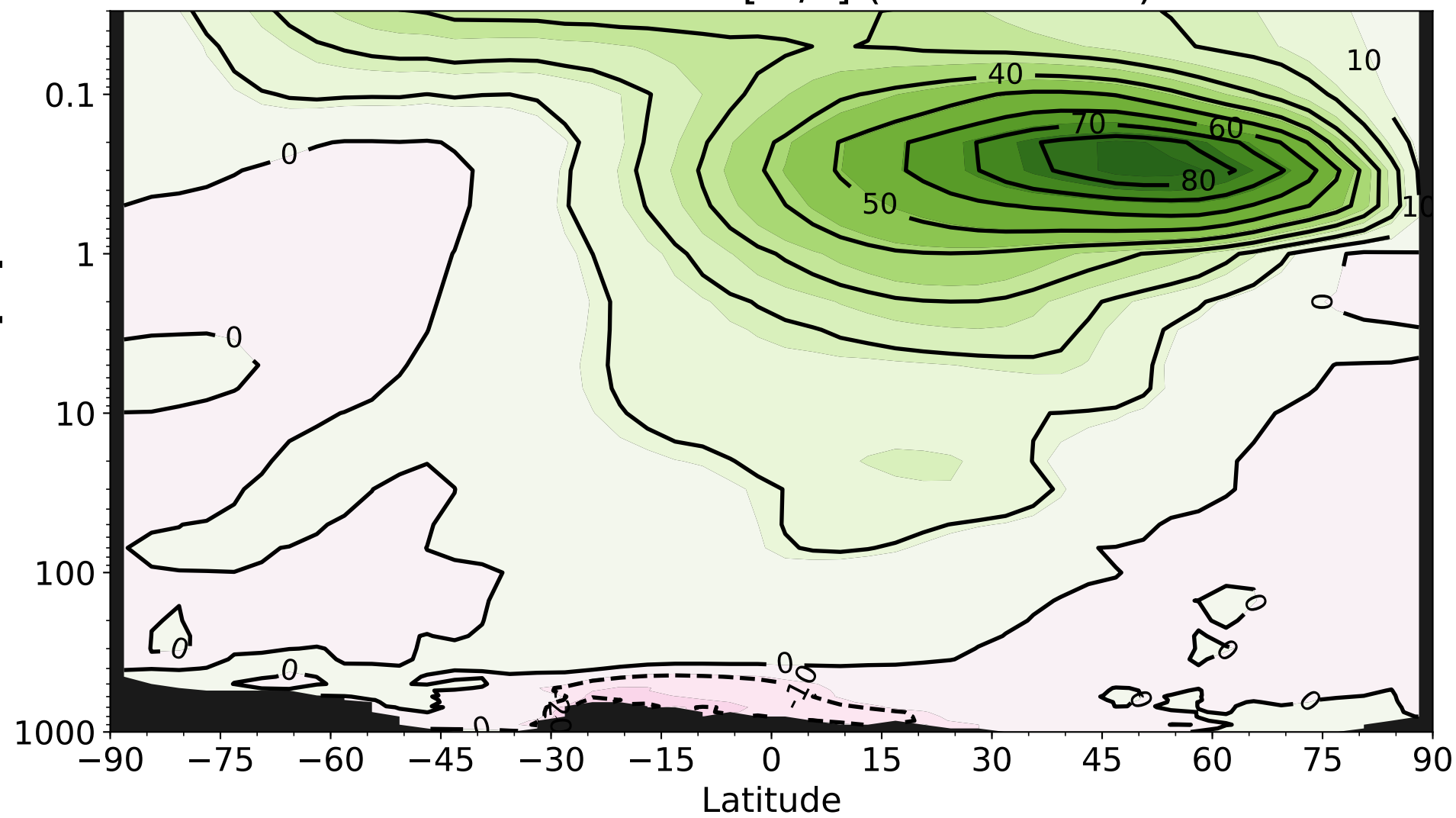
Temperature [K] (Ls=265-275)



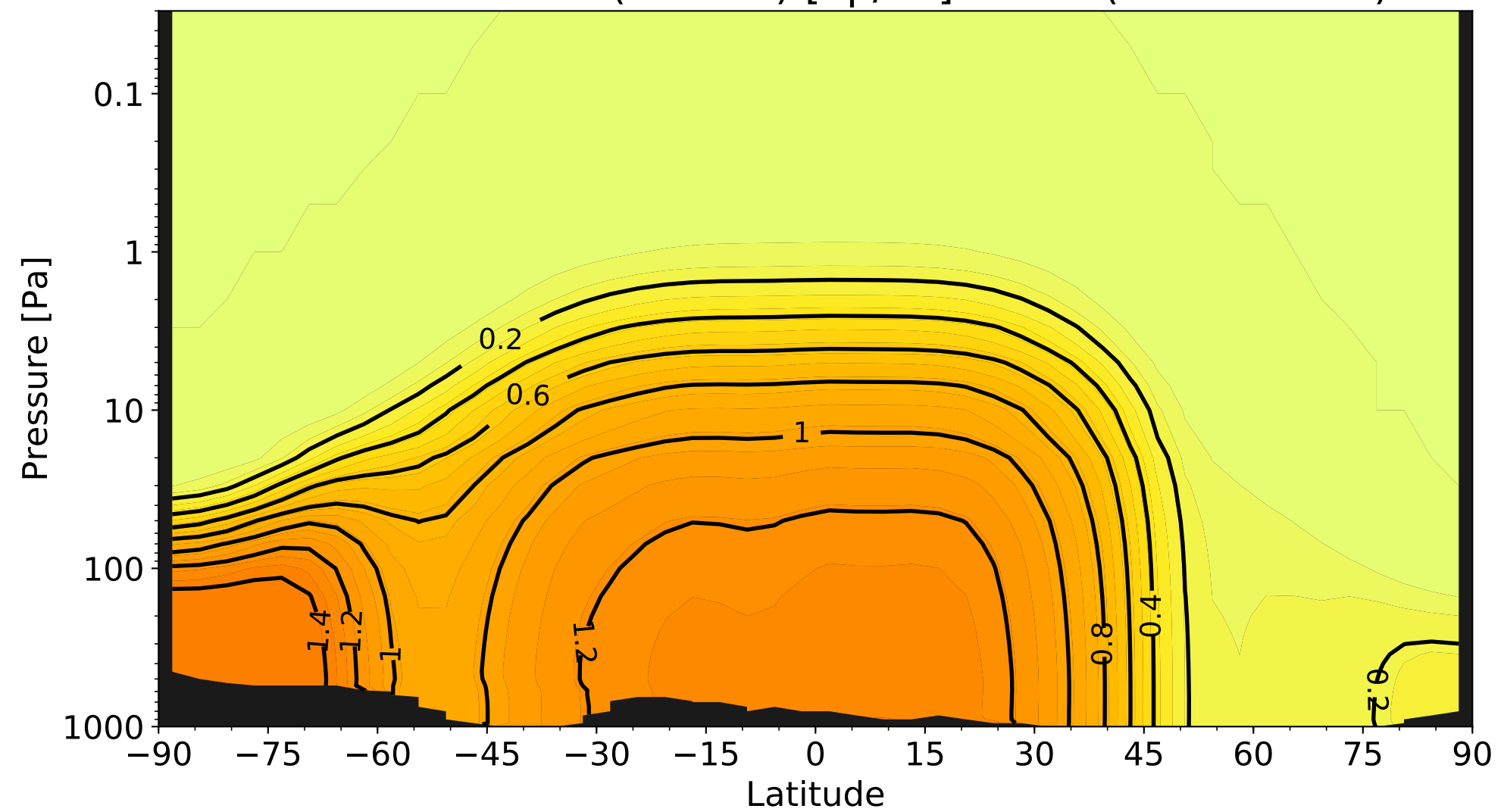
Zonal Wind [m/s] (Ls=265-275)



Meridional Wind [m/s] (Ls=265-275)

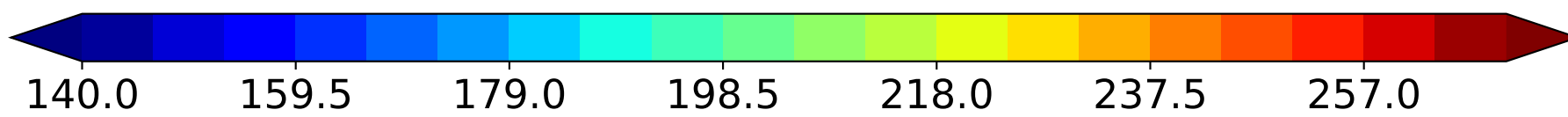
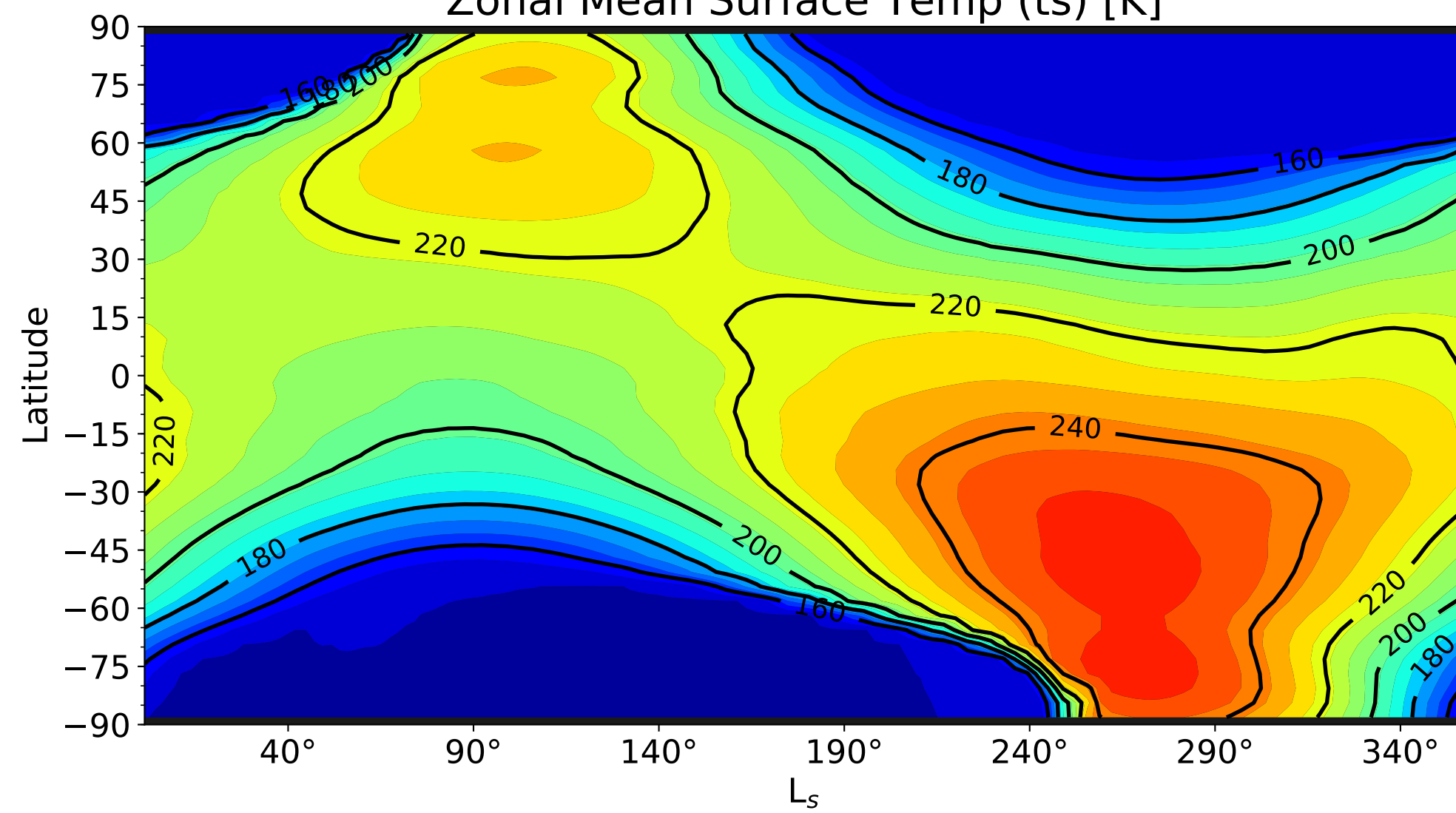


Zonal Mean Dust (dustref) [op/Pa]\*10^3 (Ls=265-275)

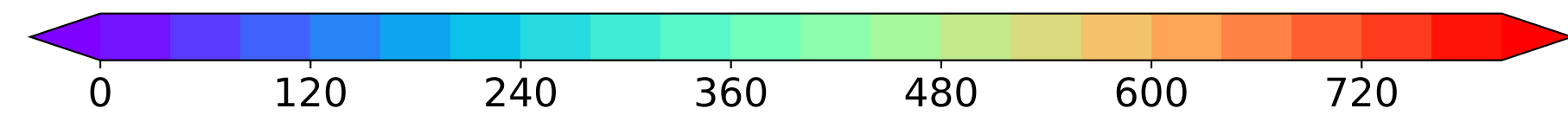
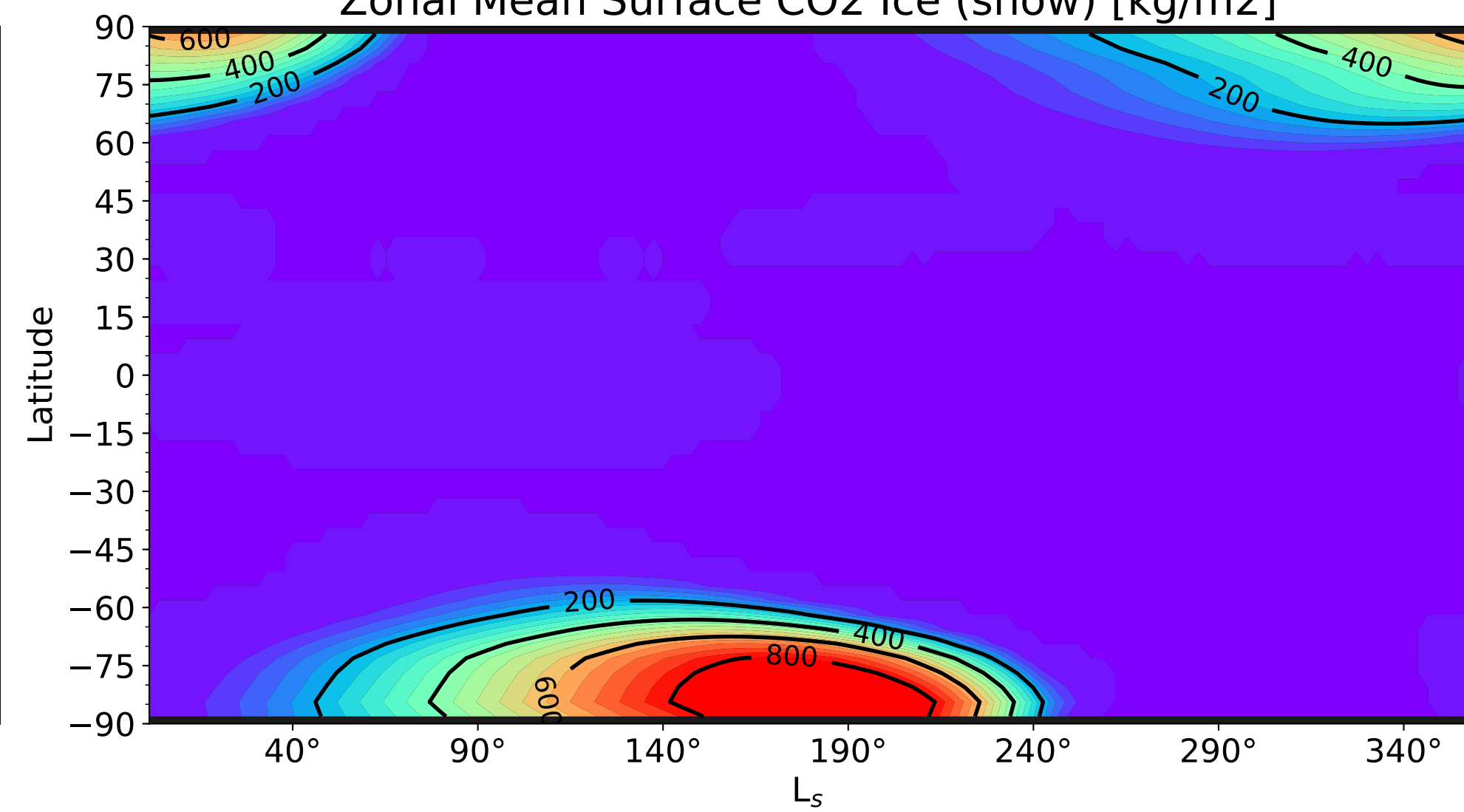




Zonal Mean Surface Temp (ts) [K]



Zonal Mean Surface CO2 Ice (snow) [kg/m2]



Zonal Mean Visible Dust OD (taudust\_VIS; norm.) [op]

