

SILEX Fire Report in France

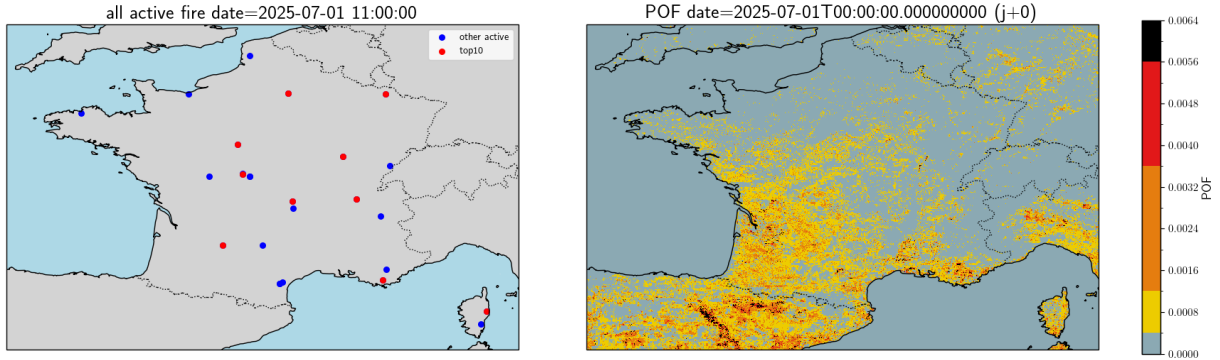
1 current status at 20250701T 11H:00MZ

Top 10 Fire Events in France by FRP within the last 30min time window processed starting at 20250701T 11H:00MZ

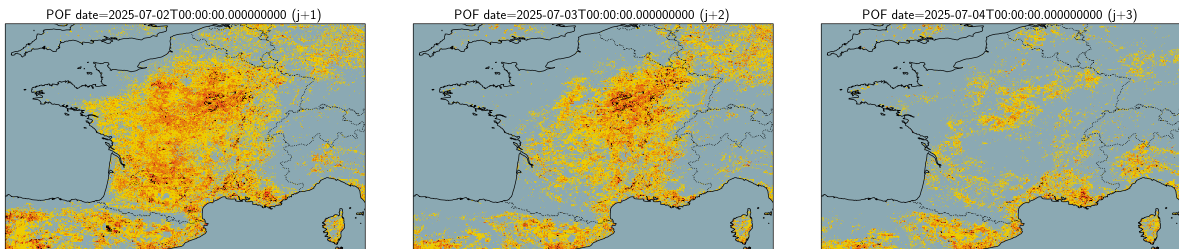
Name	Last Obs	FRP (MW)	Area (km ²)
2B143 Linguizzetta	2025-06-29 18:34	99.52	15.61
36231 Velles	2025-06-29 17:48	66.40	4.02
41148 Montlivault	2025-06-29 15:48	61.17	0.00
57602 Rurange-lès-Thionville	2025-06-29 12:02	45.50	0.00
01366 Sainte-Julie	2025-07-01 10:52	36.78	0.00
47011 Anthé	2025-06-29 15:48	31.89	0.00
21513 Quemigny-Poisot	2025-06-29 12:48	30.78	0.00
63193 Lempdes	2025-06-29 15:48	27.63	0.00
83091 Pierrefeu-du-Var	2025-06-29 13:37	25.80	0.00
02410 Largny-sur-Automne	2025-06-29 12:02	24.80	0.00

Number of active fires in France: 26

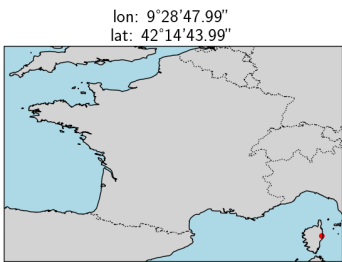
(A fire is considered active in the current version of FET if it has at least one observation within the last 2 days)



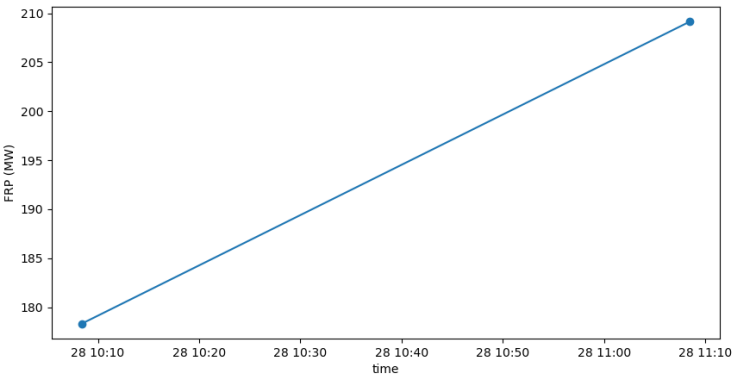
2 Evolution POF over the next 3 days:



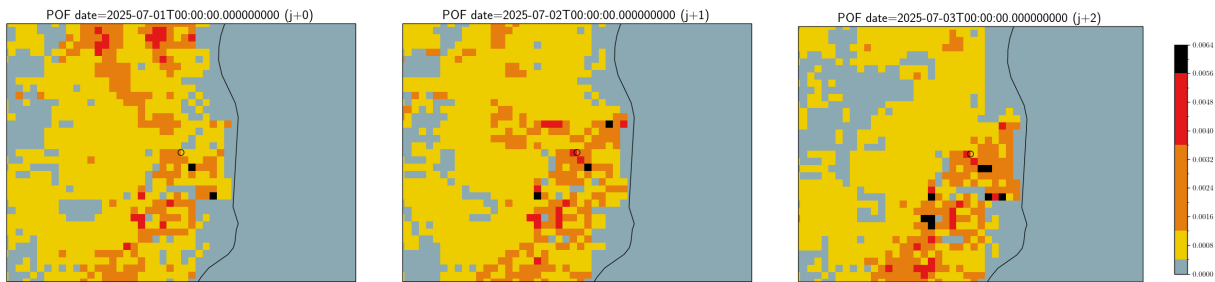
2B143 Linguizzetta



Last Obs:
20250629T18:28Z
FRP: 99.52 MW
Area: 15.61 km



POF over next 3 days



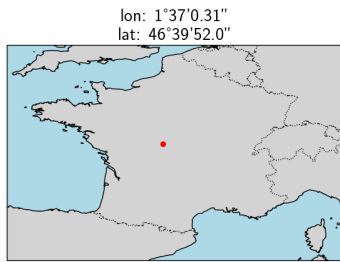
RGB over last 3h



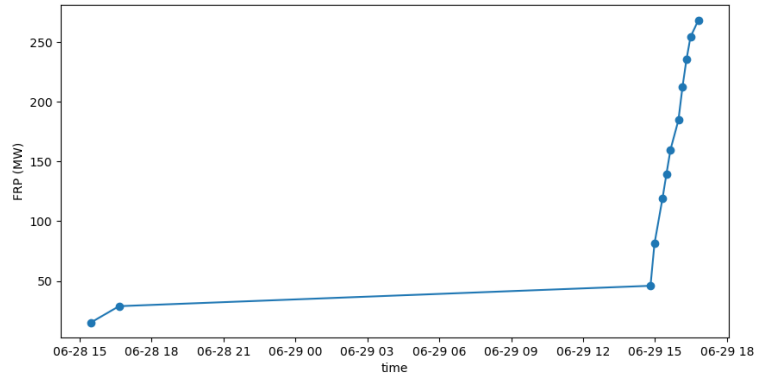
IR38 over last 3h



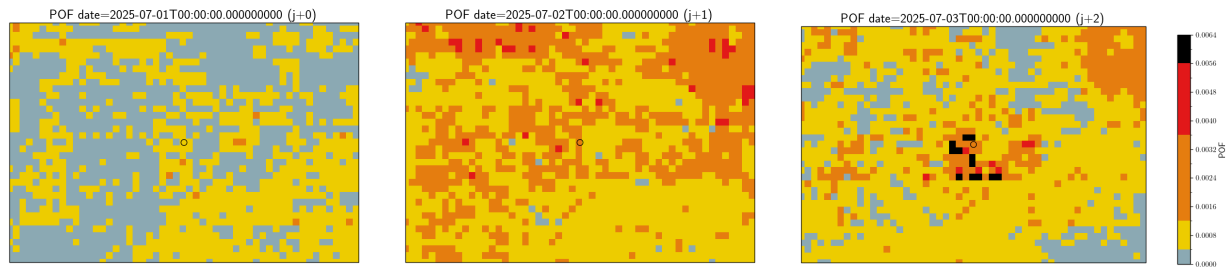
36231 Velles




Last Obs:
20250629T17:08Z
FRP: 66.40 MW
Area: 4.02 km



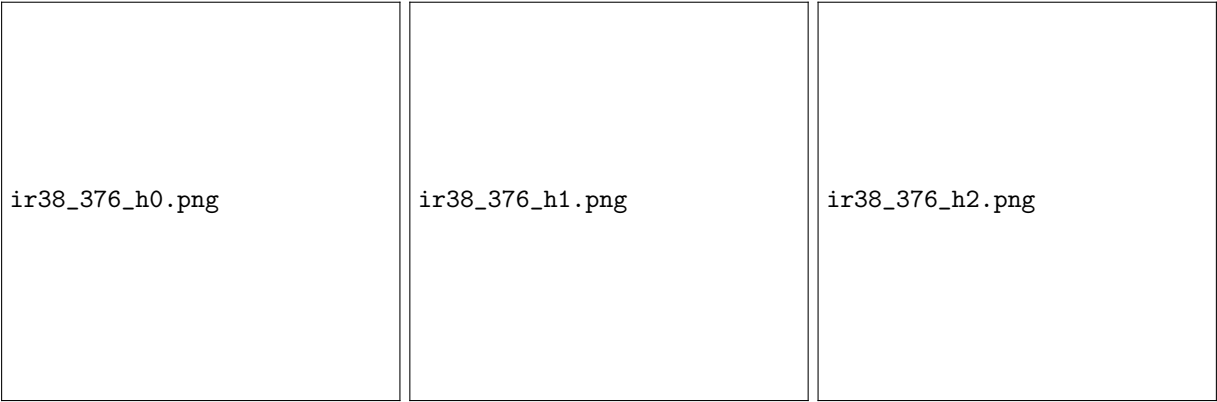
POF over next 3 days



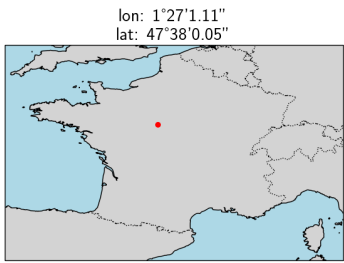
RGB over last 3h



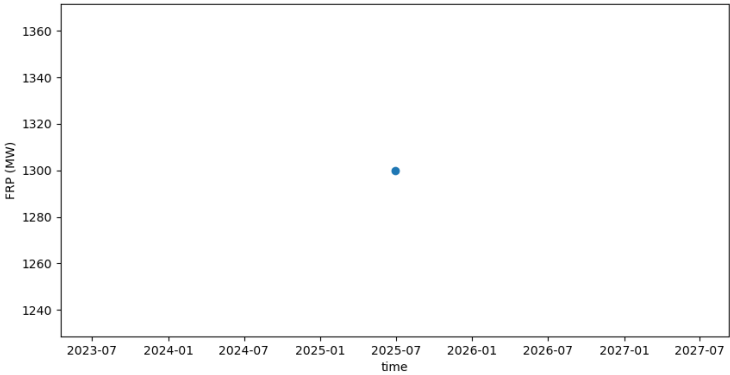
IR38 over last 3h



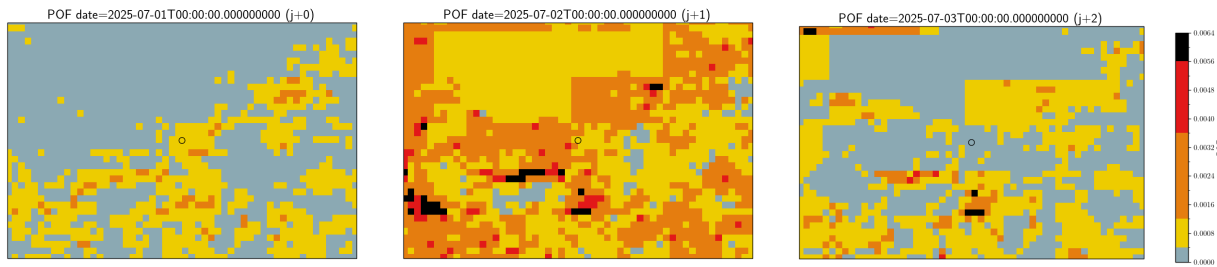
41148 Montlivault




Last Obs:
20250629T15:28Z
FRP: 61.17 MW
Area: 0.00 km




POF over next 3 days



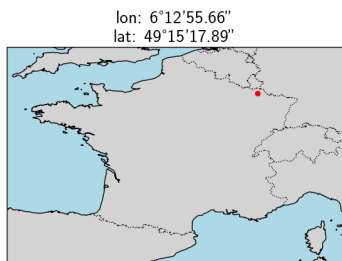
RGB over last 3h



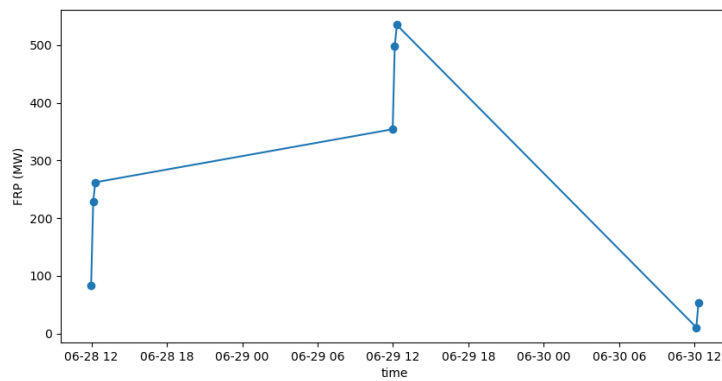
IR38 over last 3h



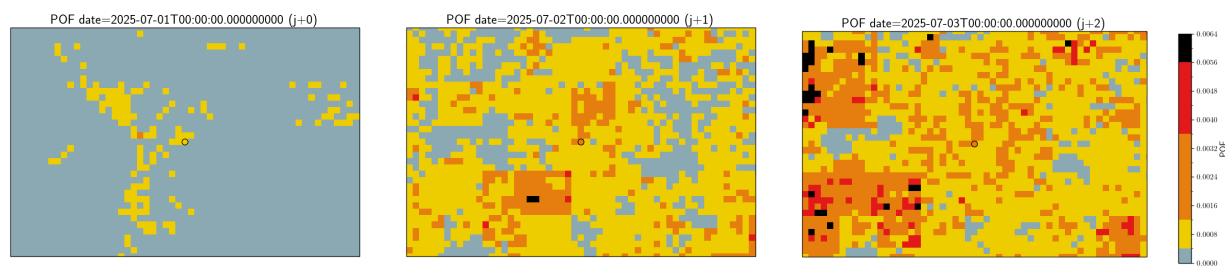
57602 Rurange-lès-Thionville



Last Obs:
20250629T12:09Z
FRP: 45.50 MW
Area: 0.00 km



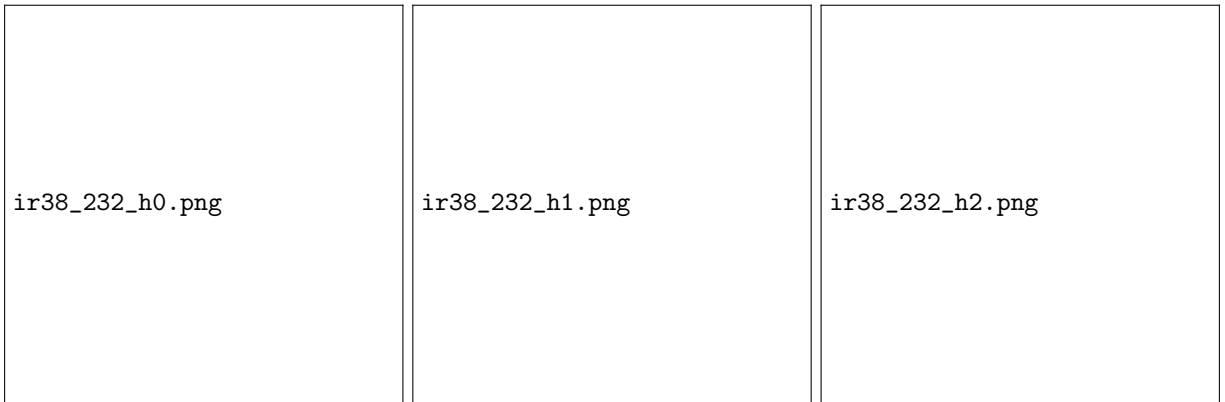
POF over next 3 days



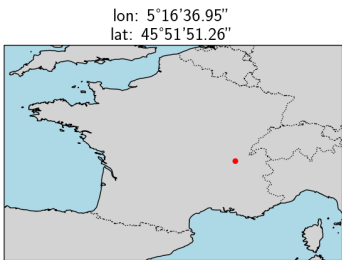
RGB over last 3h



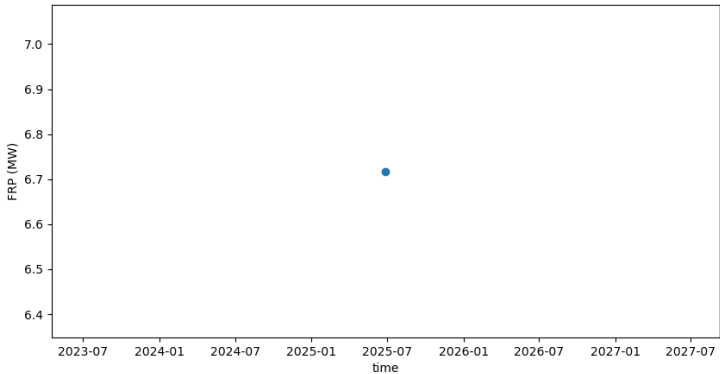
IR38 over last 3h



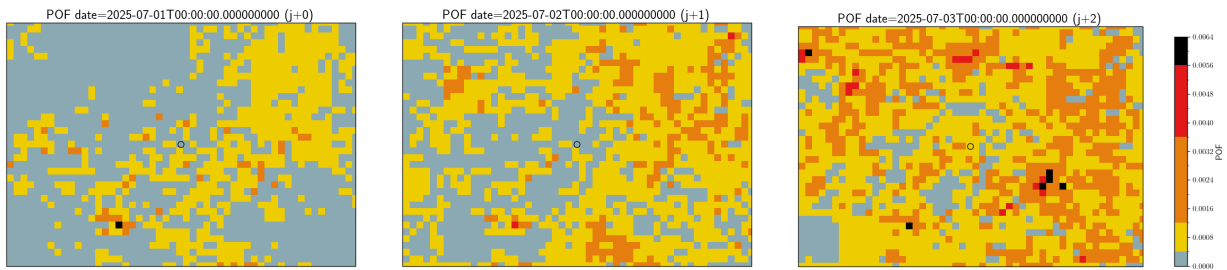
01366 Sainte-Julie



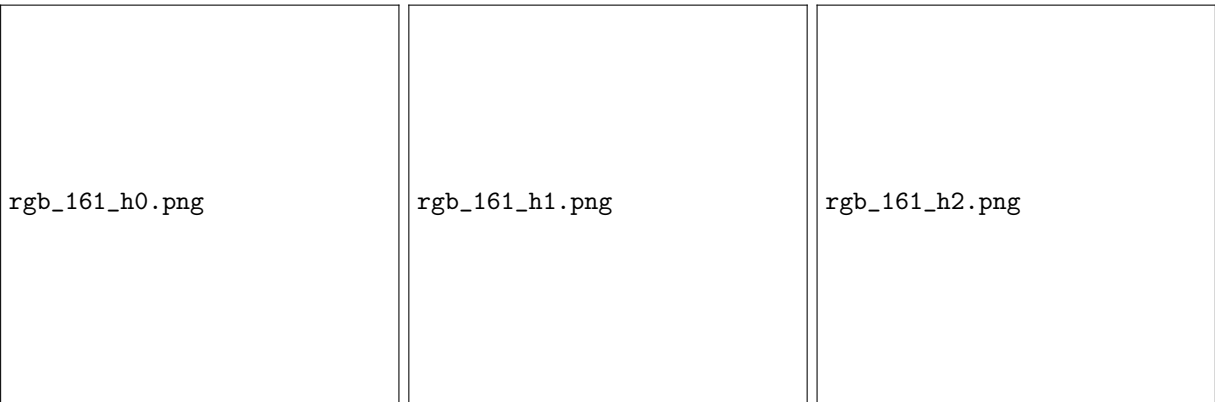
Last Obs:
20250701T10:58Z
FRP: 36.78 MW
Area: 0.00 km



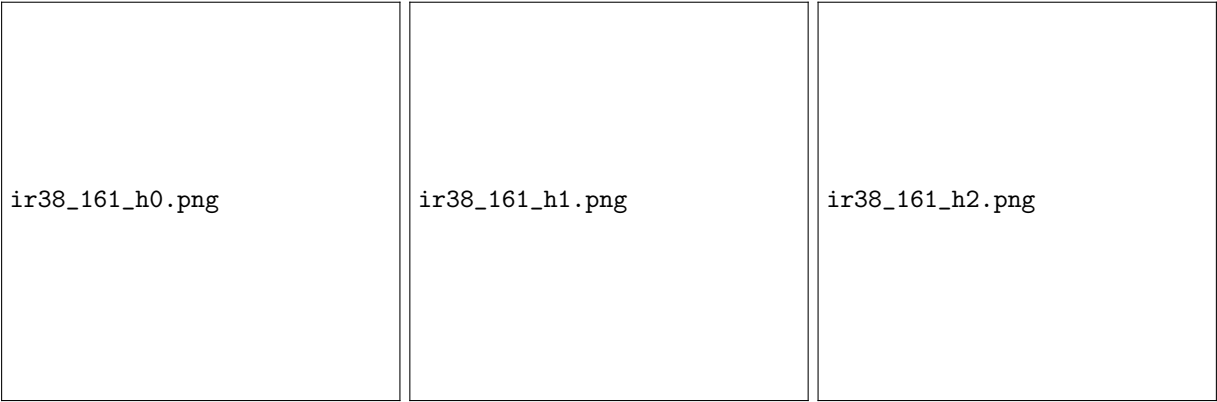
POF over next 3 days



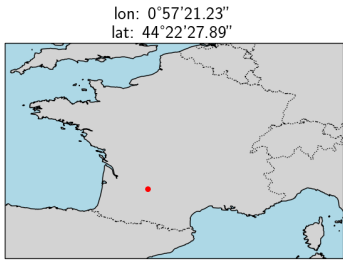
RGB over last 3h



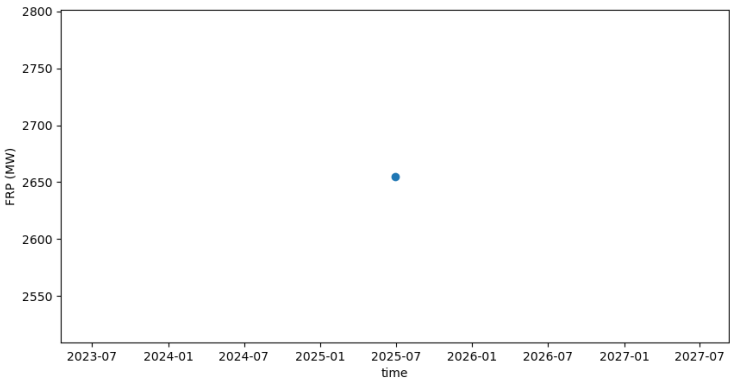
IR38 over last 3h



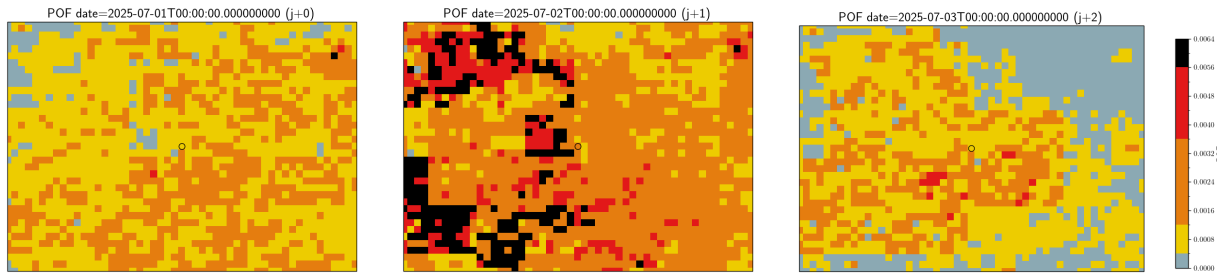
47011 Anthé




Last Obs:
20250629T15:48Z
FRP: 31.89 MW
Area: 0.00 km




POF over next 3 days



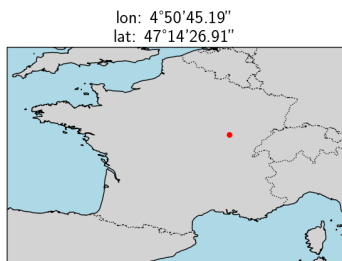
RGB over last 3h



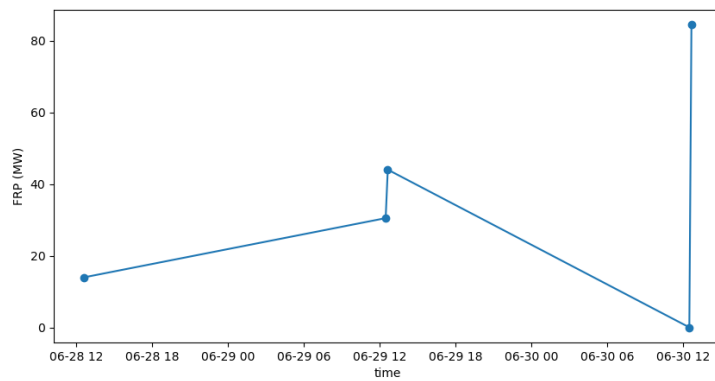
IR38 over last 3h



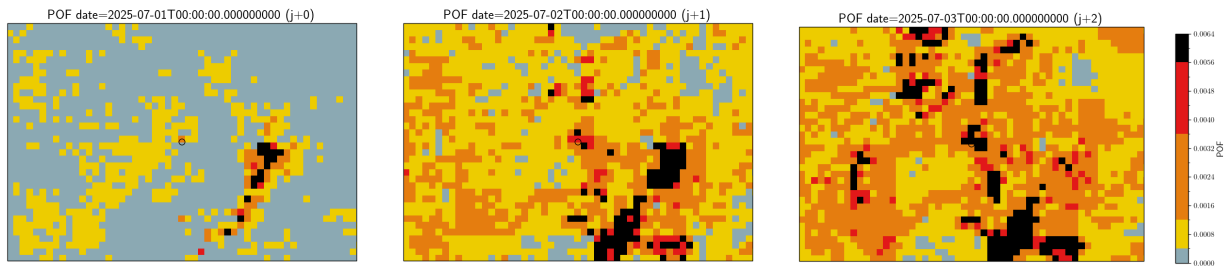
21513 Quemigny-Poisot



Last Obs:
20250629T12:28Z
FRP: 30.78 MW
Area: 0.00 km



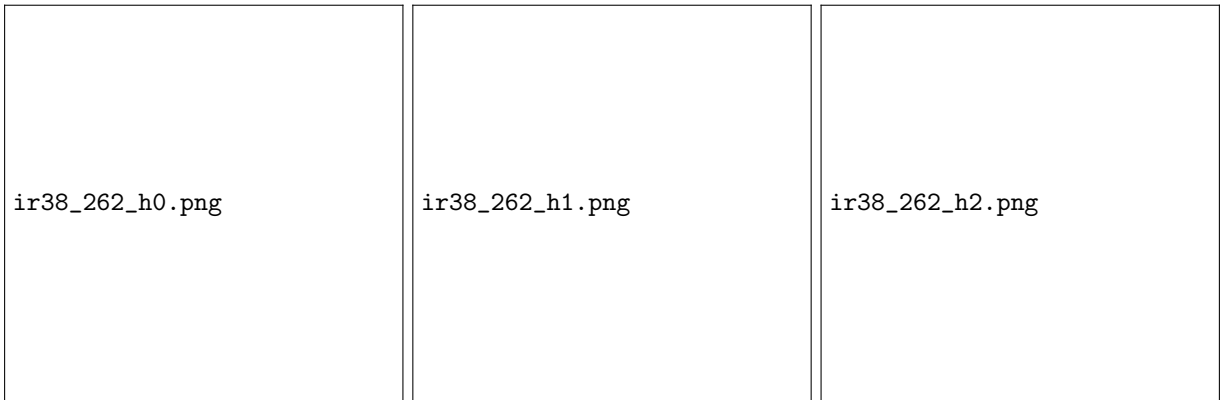
POF over next 3 days



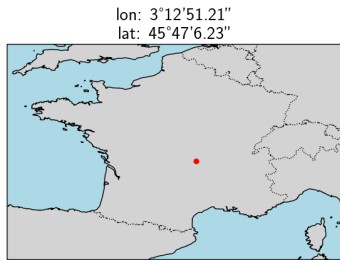
RGB over last 3h



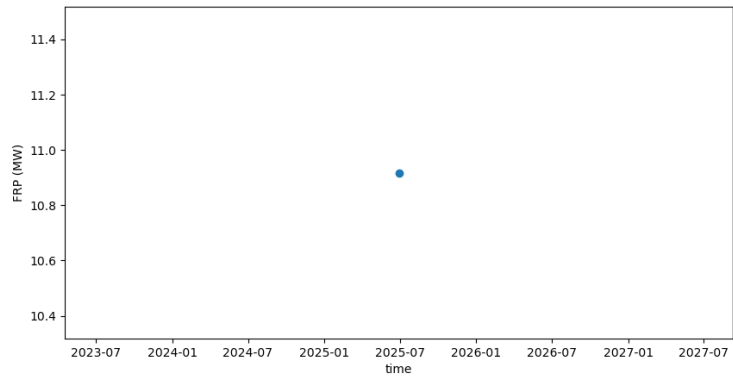
IR38 over last 3h



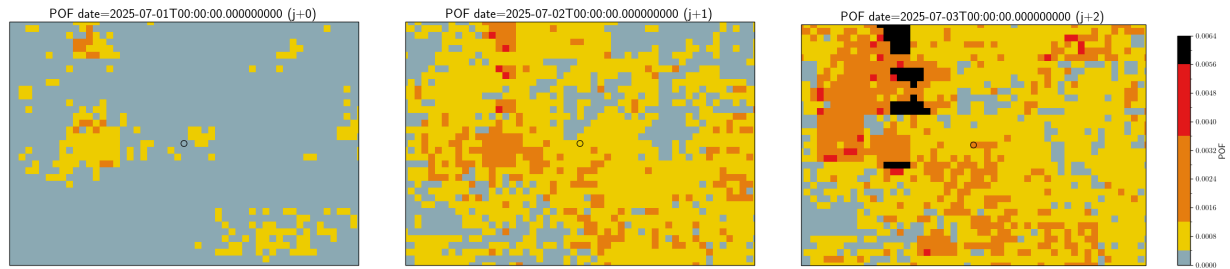
63193 Lempdes




Last Obs:
20250629T15:38Z
FRP: 27.63 MW
Area: 0.00 km



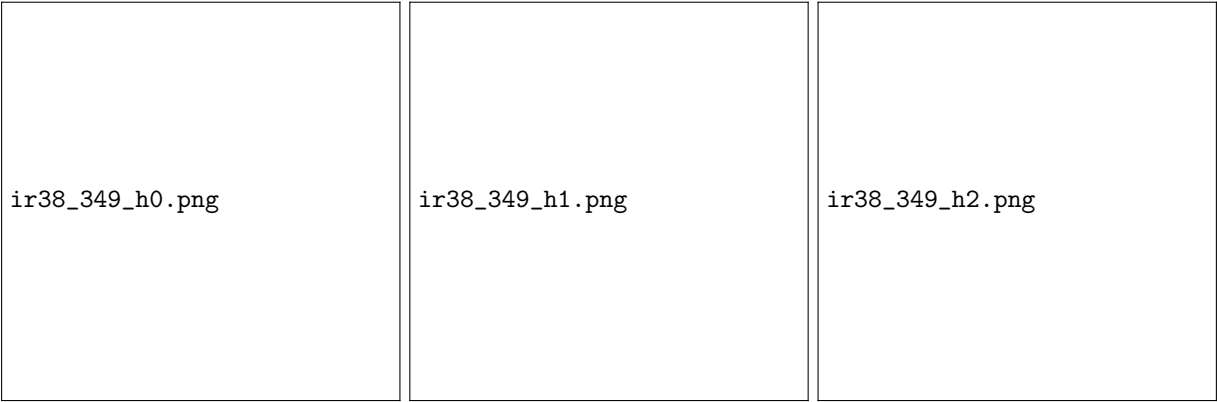
POF over next 3 days



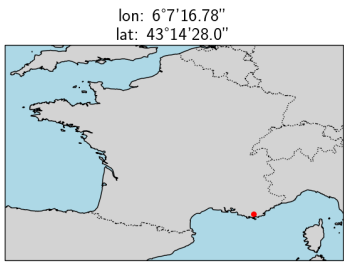
RGB over last 3h



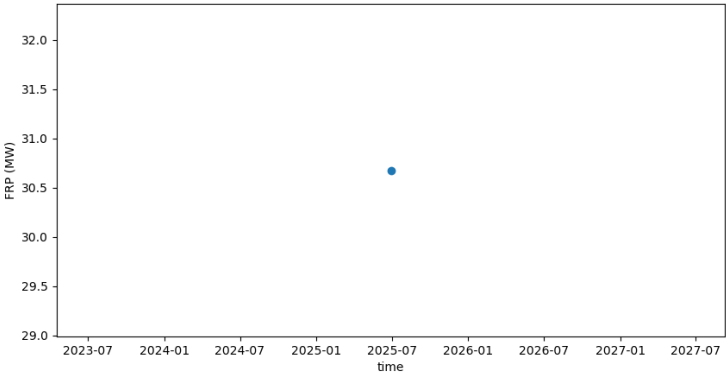
IR38 over last 3h



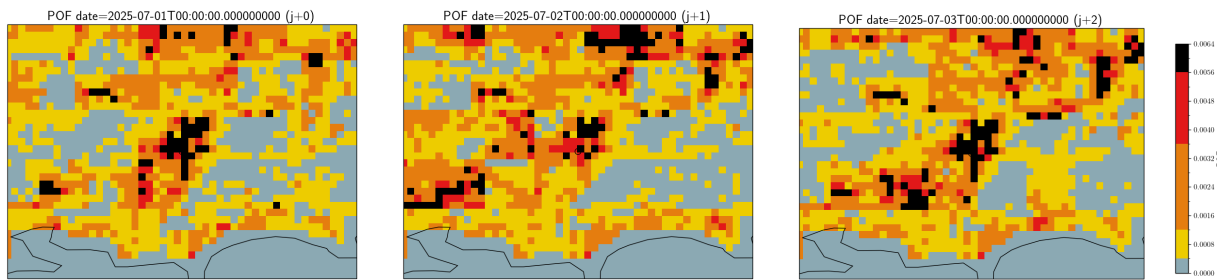
83091 Pierrefeu-du-Var




Last Obs:
20250629T13:08Z
FRP: 25.80 MW
Area: 0.00 km




POF over next 3 days



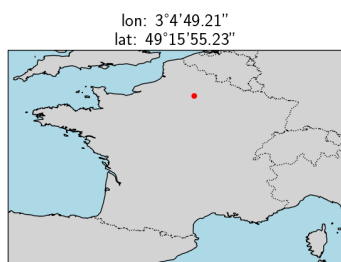
RGB over last 3h



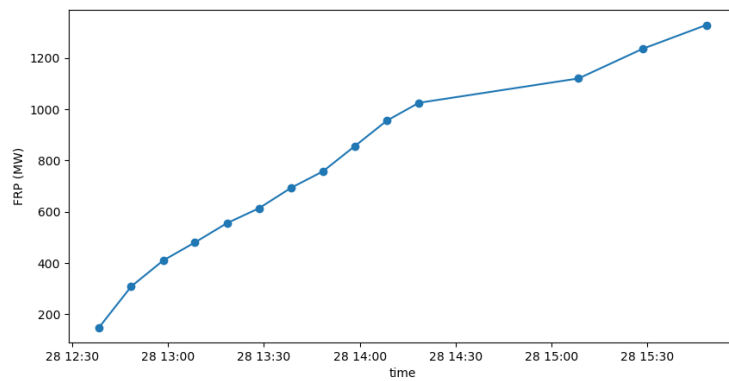
IR38 over last 3h



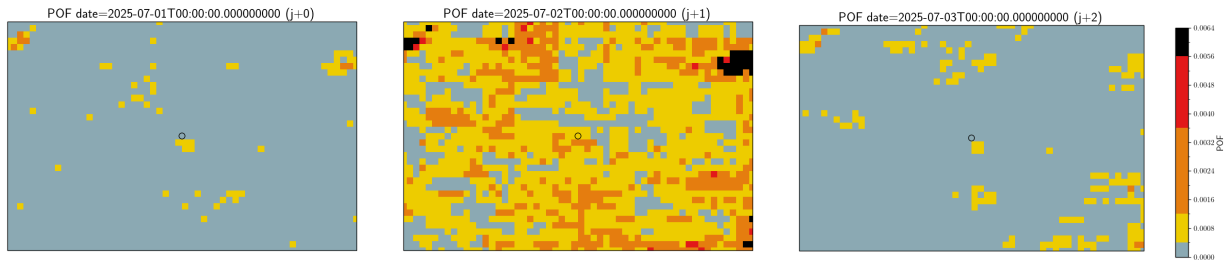
02410 Largny-sur-Automne



Last Obs:
20250629T12:59Z
FRP: 24.80 MW
Area: 0.00 km



POF over next 3 days



RGB over last 3h



IR38 over last 3h

