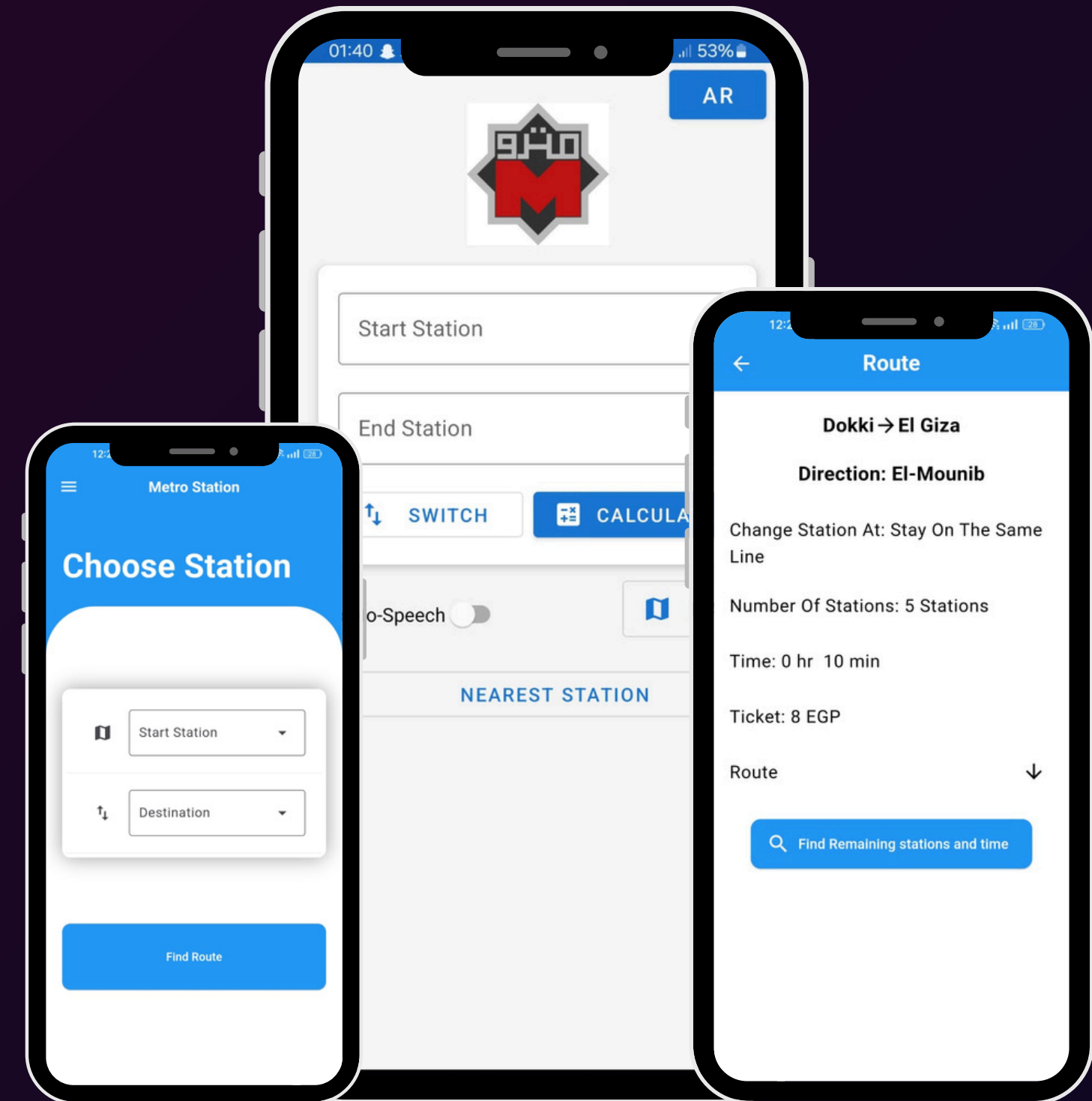




# Mobile Apps

CAIRO METRO



# FACTS

Cairo Metro is the first metro network in Africa and has been operational since 1990. The network consists of three lines .

Cairo Metro is a rapid electric railway network for transporting people serving the governorates of Greater Cairo. Three surface and tunnel lines are currently operating in this network, and an additional fourth line is being constructed

It was opened in 1987 as Line 1 from Helwan to Ramses Square with a length of 29 kilometres As of 2013, the metro carried nearly 4 million passengers per day. As of 15 May 2024, the Cairo Metro has 84 stations






## Features of this application :

- select from and to stations
- show stations on map
- nearest station to user's current location
- nearest station to any location the user can input
- show remaining distance and time to destination
- Multi-Language Support
- Ticket Pricing Information

# Overview Of Cairo Metro

---

Cairo Metro Navigator is a user-friendly, multilingual mobile application designed to help commuters navigate the Cairo metro system with ease. Whether you're a daily commuter or a tourist, this app provides all the information you need to make your journey smoother and more convenient.



# Application Advantages

---

01 Multilingual Support

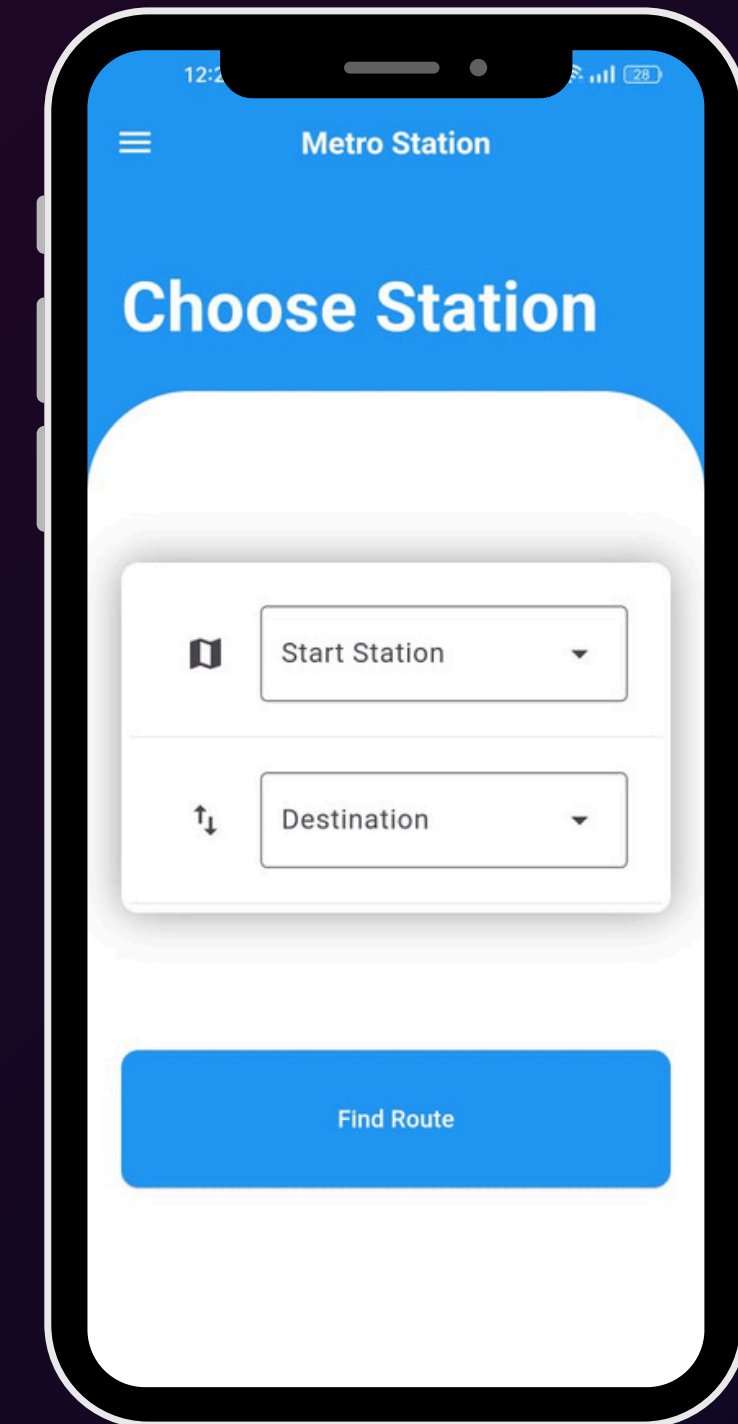
02 Real-Time Information

02 Accurate Ticket Pricing

04 User Location Integration

03 Enhanced Metro Experience

06 Time-Saving





# Application Features

01

Multi-Language Support

02

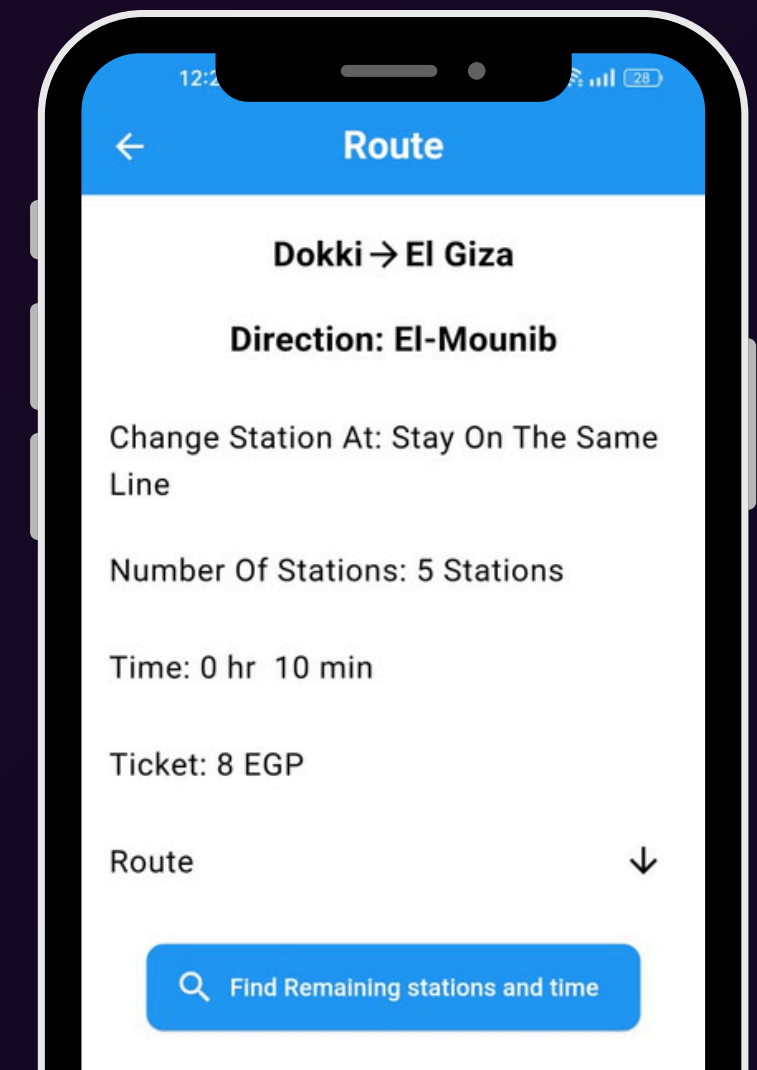
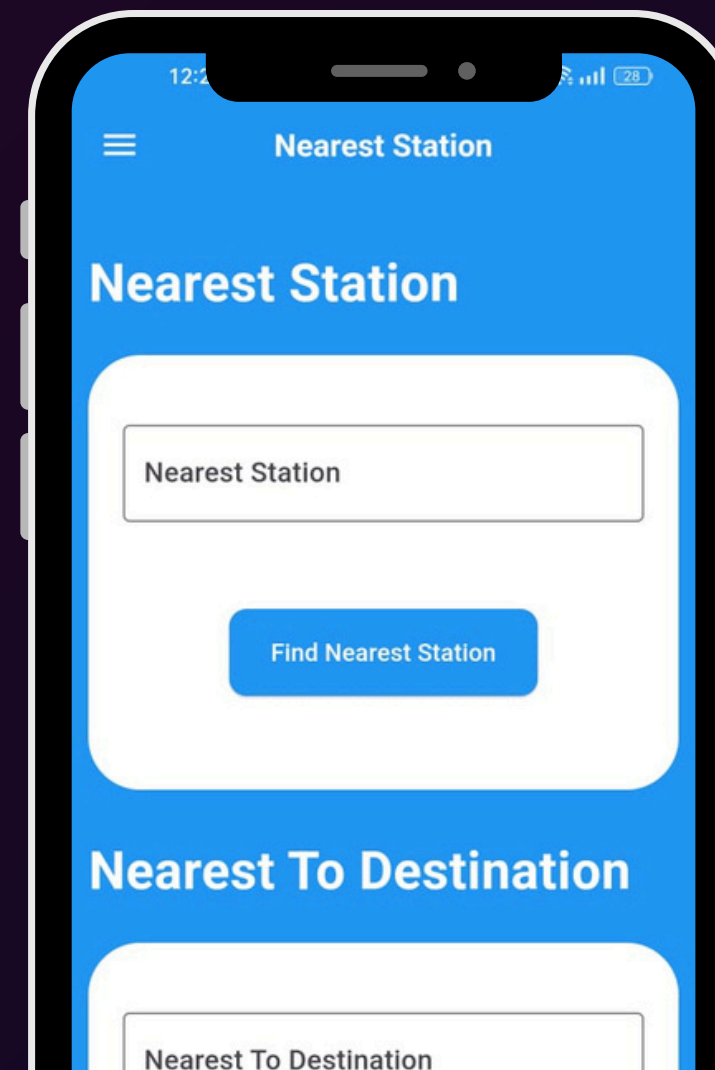
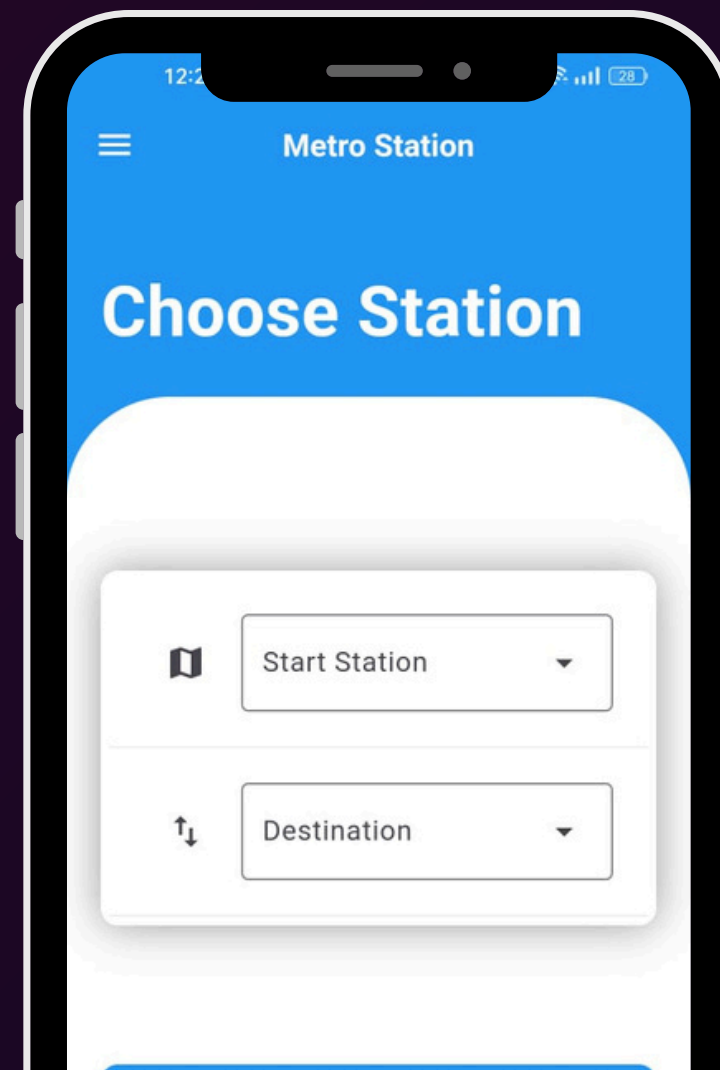
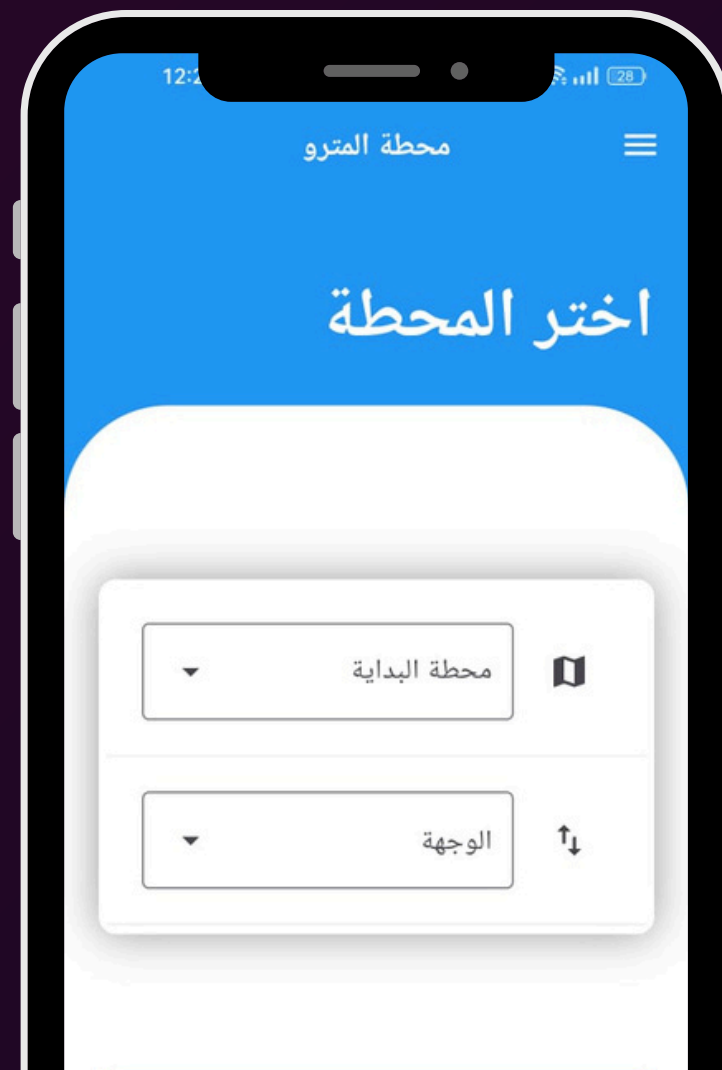
Metro Navigation

03

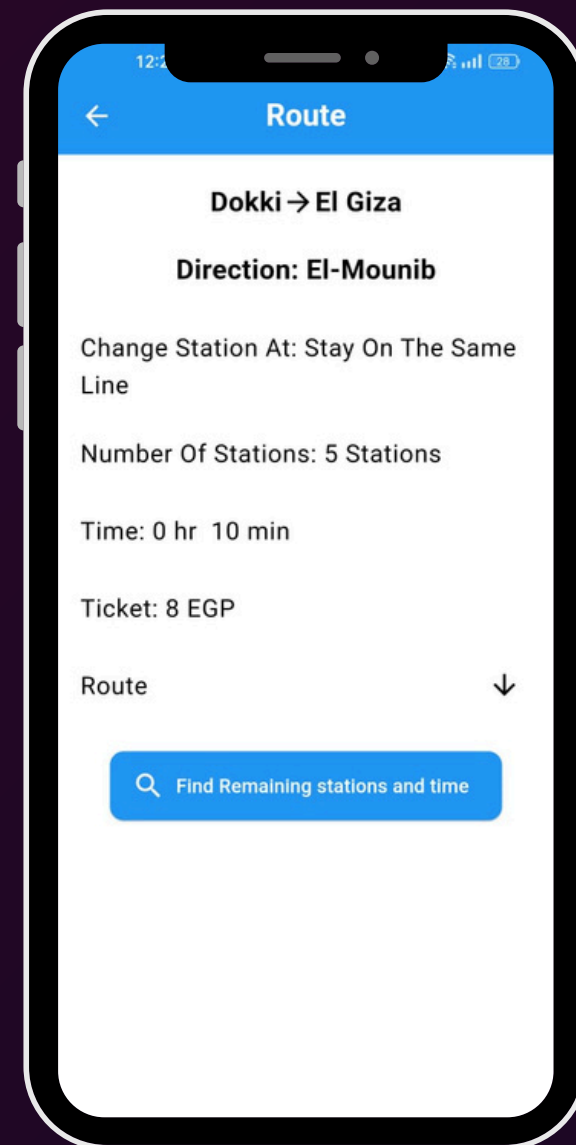
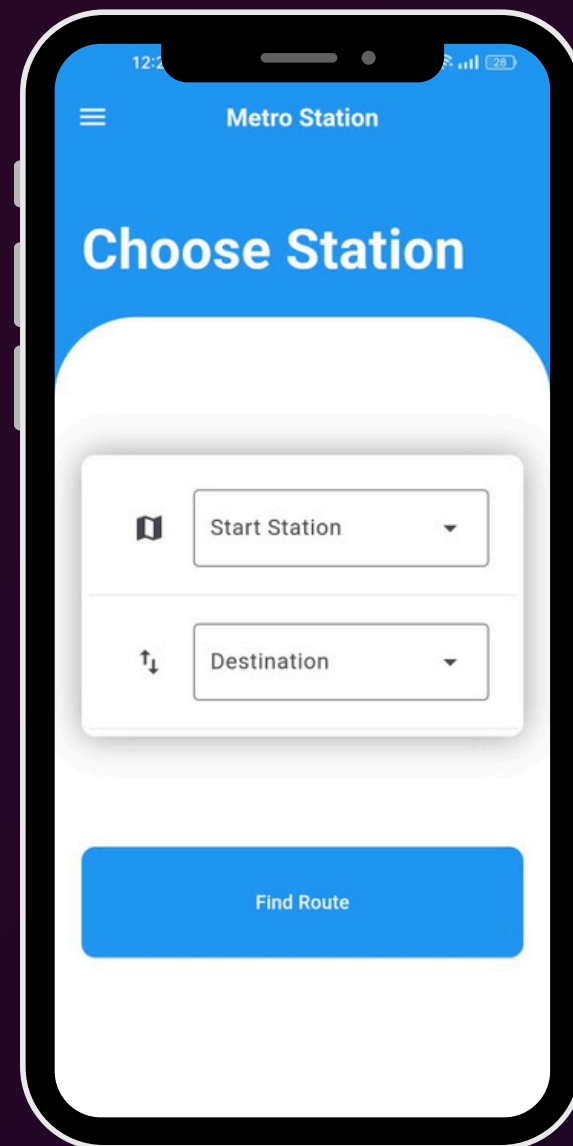
Nearest Station Finder

04

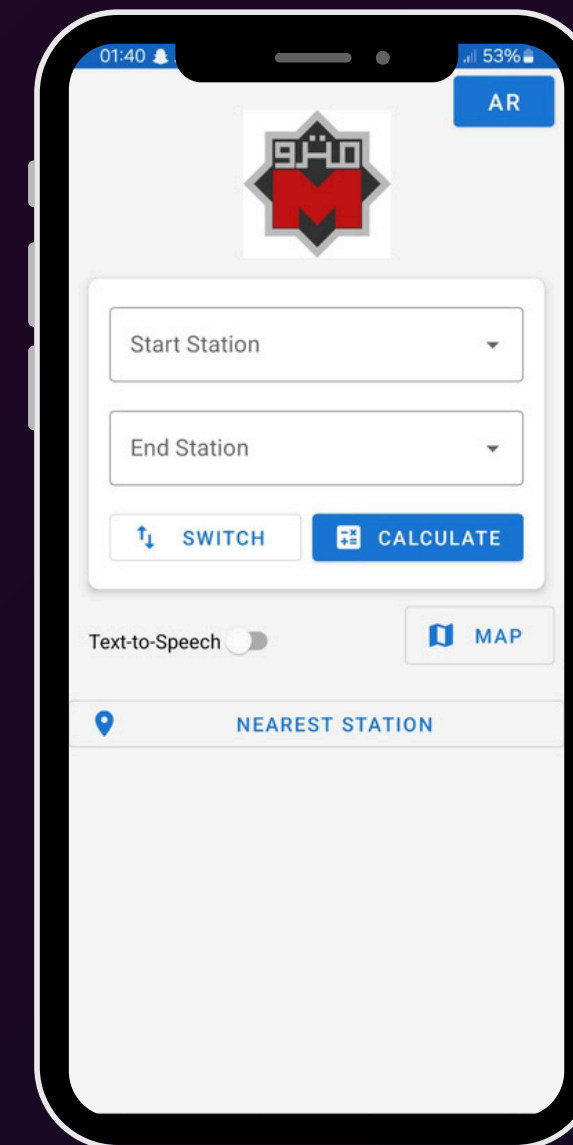
Route details



## Flutter



## Flutter



## Android

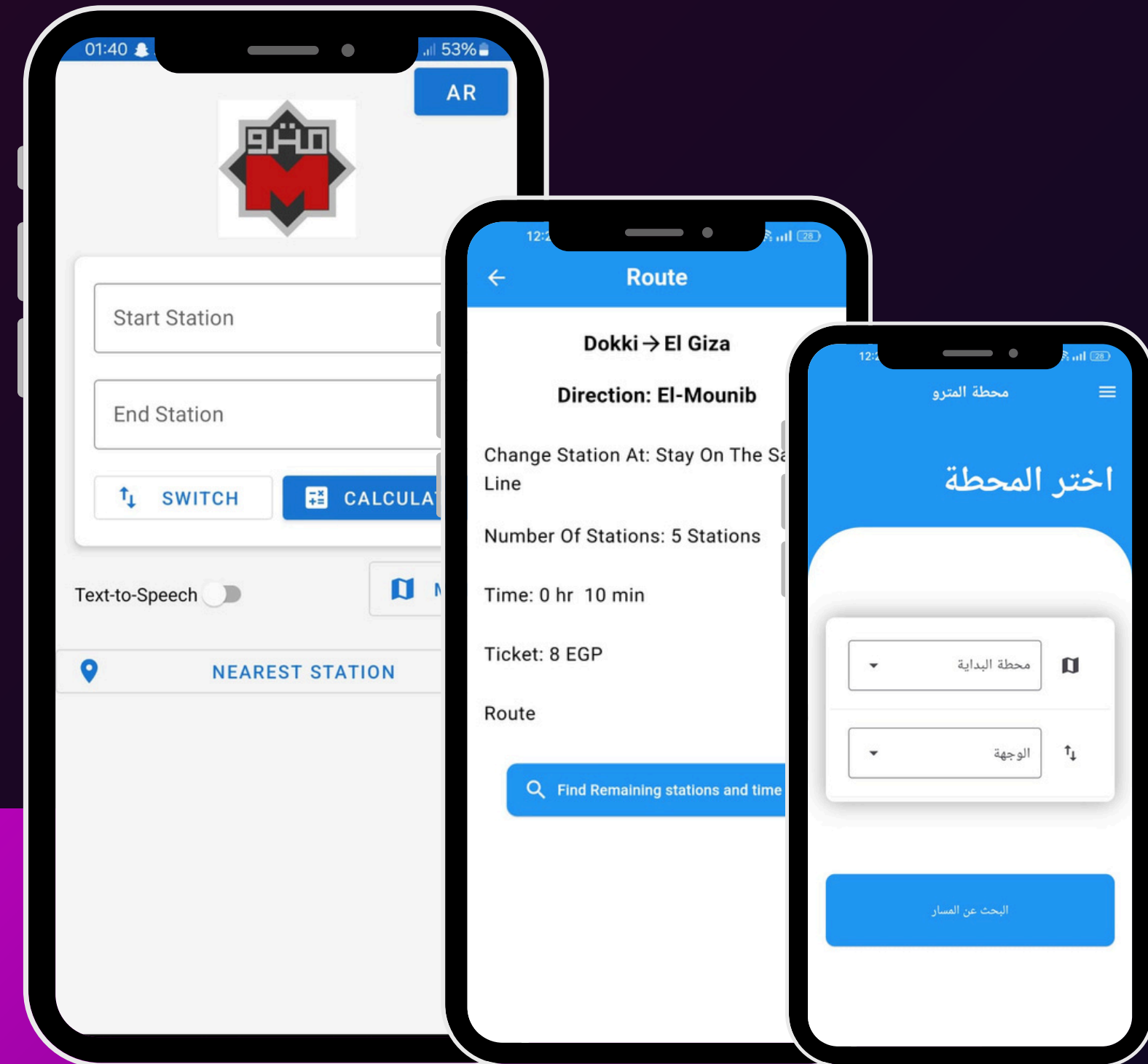
## Android





# Team Members

- Ahmed Khaled Abdullah
- Hamsa Hisham kamal
- Abdallah Essam Abdallah
- Saha Ashraf Hassan
- Farah Mohamed El Gamel
- Mohammed Hossam







# Thank You

---

