

Tableau - Dashboard 1 - Tableau license expires in 7 days

File Data Worksheet Dashboard Story Analysis Map Format Server Window Help

Home Navigation Tools Standard View Share Show Me

Data Analytics

airlines

Search

Tables

- airlines.csv
 - Active
 - Airline ID
 - Alias
 - Callsign
 - Country
 - Iata
 - Icao
 - Name
 - Index
 - airlines.csv (Count)
- airplanes.csv
 - IATA code
 - ICAO code
 - Name (airplanes.csv)
 - Index (Airplanes.Csv)
 - airplanes.csv (Count)
- airports.csv
 - Airport ID
 - City
 - Country (airports.csv)
 - DST
 - IATA (airports.csv)
 - ICAO Code

Columns

Rows

Filters

Country (airports.csv)

Marks

Automatic

Color Size Text

Detail Tooltip

AGG(Number of Airports)

No. of Airports

148

Country (airports.csv)

India

Data Source Sheet 1 Sheet 8 Sheet 4 Sheet 5 Sheet 6 Sheet 7 Sheet 10 Dashboard 1 Dashboard 2 Dashboard 3 Dashboard 4 Story 1

1 mark 1 row by 1 column SUM of AGG(Number of Airports): 148

Tableau - Dashboard 1 - Tableau license expires in 7 days

File Data Worksheet Dashboard Story Analysis Map Format Server Window Help

Home Navigation Standard View Share Show Me

Data Analytics

airlines

Search

Tables

- airlines.csv
 - Active
 - Airline ID
 - Alias
 - Callsign
 - Country
 - Iata
 - Icao
 - Name
 - Index
 - airlines.csv (Count)
- airplanes.csv
 - IATA code
 - ICAO code
 - Name (airplanes.csv)
 - Index (Airplanes.Csv)
 - airplanes.csv (Count)
- airports.csv
 - Airport ID
 - City
 - Country (airports.csv)
 - DST
 - IATA (airports.csv)
 - IATA Code

Columns: index no, Name (airports.csv), City, ICAO Code

Rows: Country (airports.csv)

Filters: Country (airports.csv), top n: True

Marks: SUM(Altitude)

Airports at higher altitude within a country

index no	Name (airports.csv)	City	ICAO Code	
1	Zhezkazgan Airport	Zhezkazgan	UAKD	1,250
	Yubileyniy Airfield	Baikonur	UAON	328
	Ust-Kamennogorsk Airport	Ust Kamenogorsk	UASK	939

Country (airports.csv): Kazakhstan

3 marks 3 rows by 1 column SUM(Altitude): 2,517

Tableau - Dashboard 1 - Tableau license expires in 7 days

FileDataWorksheetDashboardStoryAnalysisMapFormatServerWindowHelp

Home

Navigation

Fit Height

Share

Show Me

Data

Analytics

airlines

Search

Filter

Columns

Tables

airlines.csv

Active

Airline ID

Alias

Callsign

Country

Iata

Icao

Name

Index

airlines.csv (Count)

airplanes.csv

IATA code

ICAO code

Name (airplanes.csv)

Index (Airplanes.Csv)

airplanes.csv (Count)

airports.csv

Airport ID

City

Country (airports.csv)

DST

IATA (airports.csv)

ICAO Code

Pages

Columns

Rows

Name (airports.csv)

City

ICAO Code

Filters

ICAO Code

Marks

Automatic

Color

Size

Text

Detail

Tooltip

SUM(Altitude)

Airports at Higher Altitude in World

Name (airports.csv)	City	ICAO Code	
Daocheng Yading Airport	Daocheng	ZUDC	14,472
Qamdo Bangda Airport	Bangda	ZUBD	14,219
Kangding Airport	Kangding	ZUKD	14,042
Ngari Gunsa Airport	Shiquanhe	ZUAL	14,022
El Alto International Airport	La Paz	SLLP	13,355
Capitan Nicolas Rojas Airport	Potosi	SLPO	12,913
Yushu Batang Airport	Yushu	ZYLS	12,816
Copacabana Airport	Copacabana	SLCC	12,591
Inca Manco Capac International Airport	Juliaca	SPJL	12,552
Golog Maqin Airport	Golog	ZLGL	12,426

Data Source

Sheet 1

Sheet 8

Sheet 4

Sheet 5

Sheet 6

Sheet 7

Sheet 10

Dashboard 1

Dashboard 2

Dashboard 3

Dashboard 4

Story 1

10 marks

10 rows by 1 column

SUM(Altitude): 133,408

Tableau - Dashboard 1 - Tableau license expires in 7 days

File Data Worksheet Dashboard Story Analysis Map Format Server Window Help

Home Navigation Fit Height Show Me

Data Analytics

airlines

Search

Tables

- airlines.csv
 - Active
 - Airline ID
 - Alias
 - Callsign
 - Country
 - Iata
 - Icao
 - Name
 - Index
 - airlines.csv (Count)
- airplanes.csv
 - IATA code
 - ICAO code
 - Name (airplanes.csv)
 - Index (Airplanes.Csv)
 - airplanes.csv (Count)
- airports.csv
 - Airport ID
 - City
 - Country (airports.csv)
 - DST
 - IATA (airports.csv)
 - ICAO Code

Marks

Automatic

Color Size Label

Detail Tooltip

Active

Filters

Country: Colombia

Active: Y

Pages

Rows

Columns

Airline ID	Name	Icao	Callsign	
110	ACES Colombia	AES	ACES	
1224	AeroRep	RPB	AEROREPUBLICA	
4691	SATENA	NSE	SATENA	
5020	TAMPA	TPA	TAMPA	
11765	EasyFly	EFY	EASYFLY	
16151	CCML Airlines	CCC	Null	
16262	Fly Colombia (Interliging Flights)	3FF	Null	
18946	VivaColombia	VVC	Null	
19813	All Colombia	7KK	Null	
20073	All America CO	7ZC	Null	

Active

(All)

n

N

Y

Country

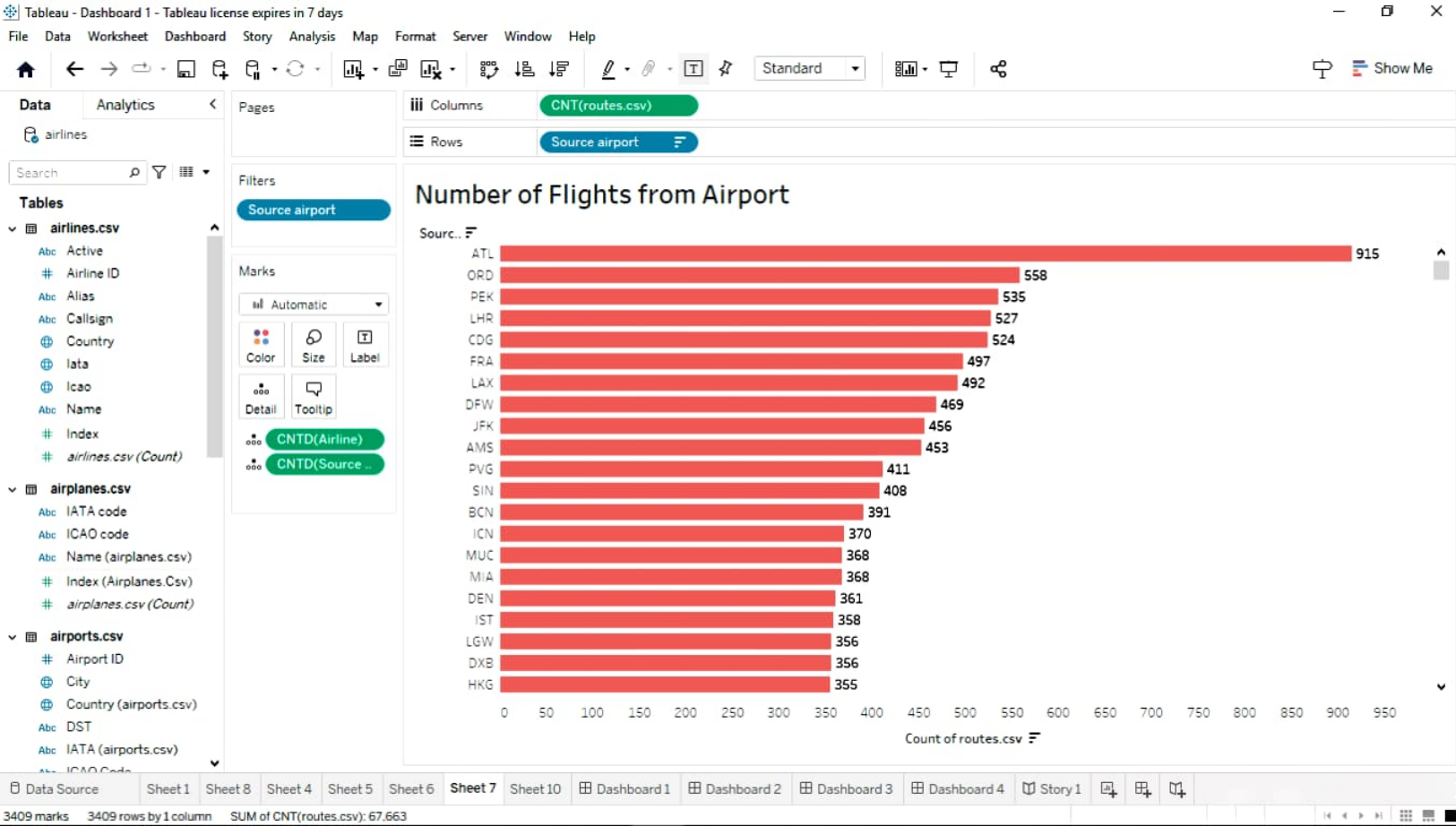
Colombia

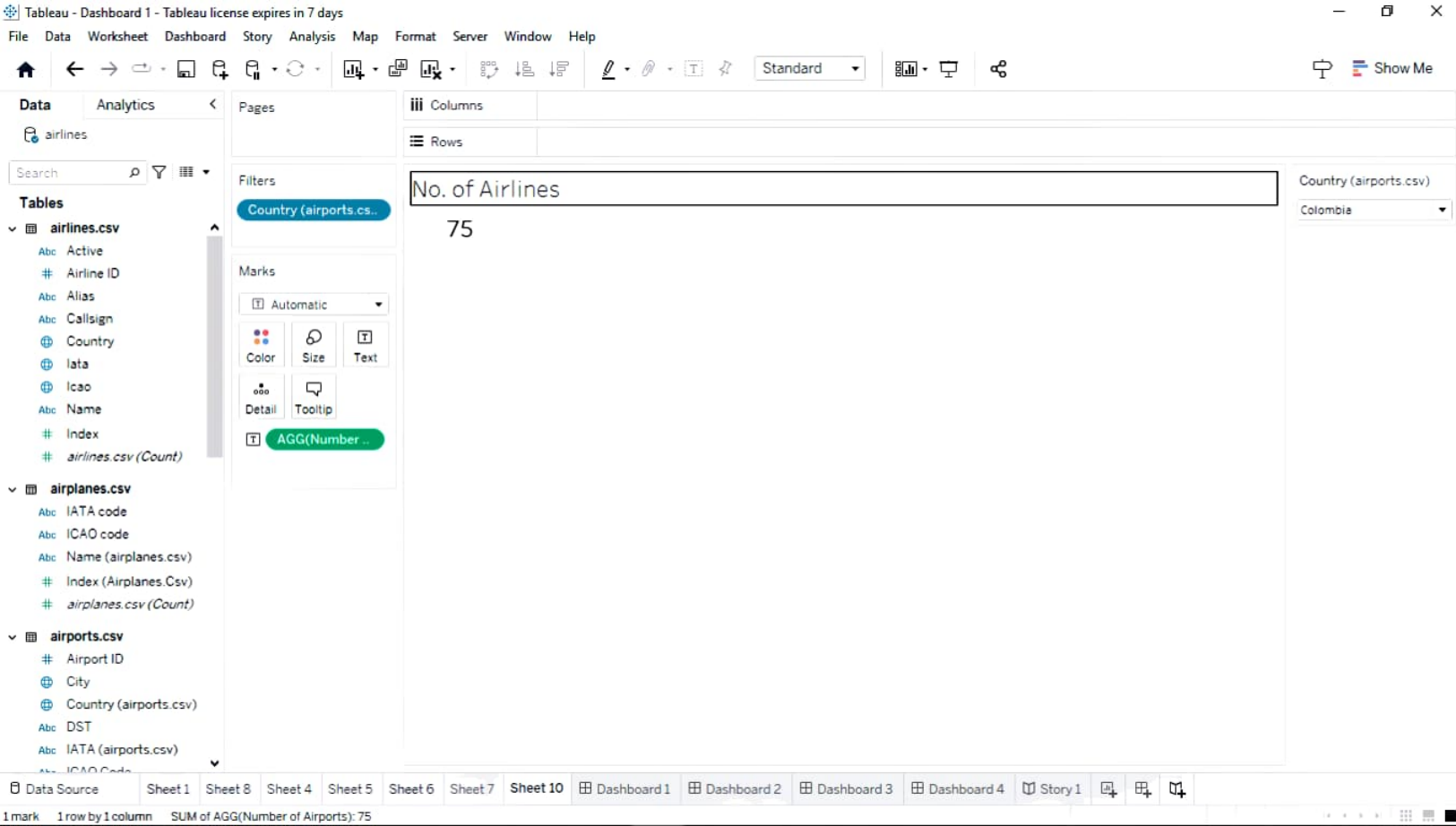
Active

Y

Data Source Sheet 1 Sheet 8 Sheet 4 Sheet 5 Sheet 6 Sheet 7 Sheet 10 Dashboard 1 Dashboard 2 Dashboard 3 Dashboard 4 Story 1

10 marks 10 rows by 1 column





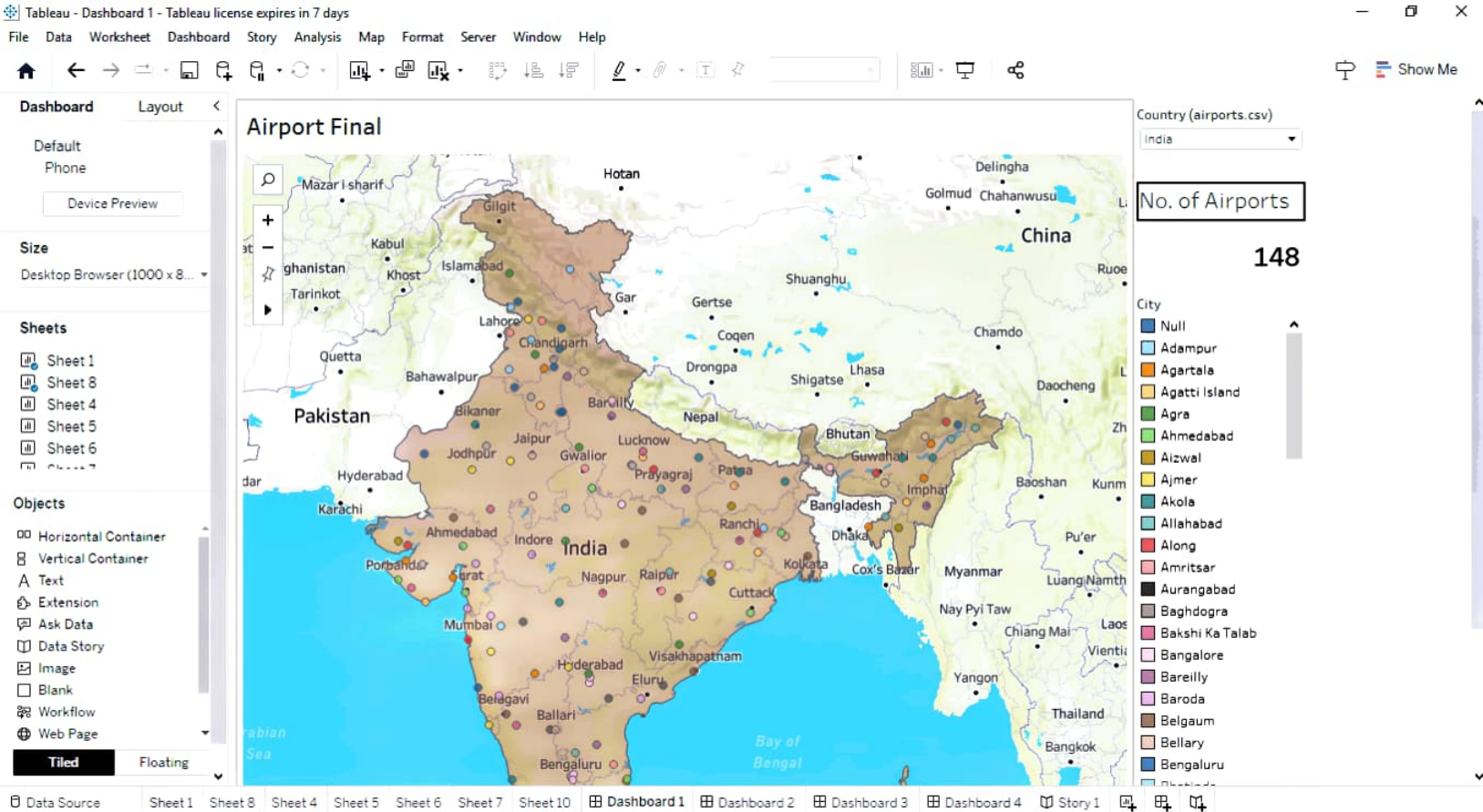


Tableau - Dashboard 1 - Tableau license expires in 7 days

FileDataWorksheetDashboardStoryAnalysisMapFormatServerWindowHelp

DashboardLayout

DefaultPhoneDevice Preview

SizeDesktop Browser (1000 x 800)

Sheets

Sheet 1Sheet 8Sheet 4Sheet 5Sheet 6Sheet 7

Objects

Horizontal ContainerVertical ContainerTextExtensionAsk DataData StoryImageBlankWorkflowWeb Page

TiledFloating

Airlines Within A Country

Airline ID	Name	Icao	Callsign	
110	ACES Colombia	AES	ACES	
1224	AeroRep	RPB	AEROREPUBLICA	
4691	SATENA	NSE	SATENA	
5020	TAMPA	TPA	TAMPA	
11765	EasyFly	EFY	EASYFLY	
16151	CCML Airlines	CCC	Null	
16262	Fly Colombia (Interliging Flights)	3FF	Null	
18946	VivaColombia	VVC	Null	
19813	All Colombia	7KK	Null	
20073	All America CO	7ZC	Null	

CountryColombia

No. of Airlines75

Active

☐ (All)☐ n☐ N☒ Y

Active Y

Country (airports.csv)Colombia

Data SourceSheet 1Sheet 8Sheet 4Sheet 5Sheet 6Sheet 7Sheet 10Dashboard 1Dashboard 2Dashboard 3Dashboard 4Story 1

Tableau - Dashboard 1 - Tableau license expires in 7 days

FileDataWorksheetDashboardStoryAnalysisMapFormatServerWindowHelp

Home

Back

Forward

Refresh

Print

Export

Share

Help

Dashboard

Layout

Default

Phone

Device Preview

Size

Custom size (1100 x 600)

Sheets

Sheet 1

Sheet 8

Sheet 4

Sheet 5

Sheet 6

Sheet 7

Objects

Horizontal Container

Vertical Container

Text

Extension

Ask Data

Data Story

Image

Blank

Workflow

Web Page

Tiled

Floating

Airports at higher altitude within a country

Country (airports.csv)

Kazakhstan

index no	Name (airports.csv)	City	ICAO Code	
1	Zhezkazgan Airport	Zhezkazgan	UAKD	1,250
	Yubileyniy Airfield	Balkonur	UAON	328
	Ust-Kamennogorsk Airport	Ust Kamenogorsk	UASK	939

Airports at Higher Altitude in World

Name (airports.csv)	City	ICAO Code	
Daocheng Yading Airport	Daocheng	ZUDC	14,472
Qamdo Bangda Airport	Bangda	ZUBD	14,219
Kangding Airport	Kangding	ZUKD	14,042
Ngari Gunsa Airport	Shiquanhe	ZUAL	14,022
El Alto International Airport	La Paz	SLLP	13,355
Capitan Nicolas Rojas Airport	Potosi	SLPO	12,913
Yushu Batang Airport	Yushu	ZYLS	12,816
Copacabana Airport	Copacabana	SLCC	12,591
Inca Manco Capac International Airport	Julica	SPJL	12,552
Golog Maqin Airport	Golog	ZLGL	12,426

Data Source

Sheet 1

Sheet 8

Sheet 4

Sheet 5

Sheet 6

Sheet 7

Sheet 10

Dashboard 1

Dashboard 2

Dashboard 3

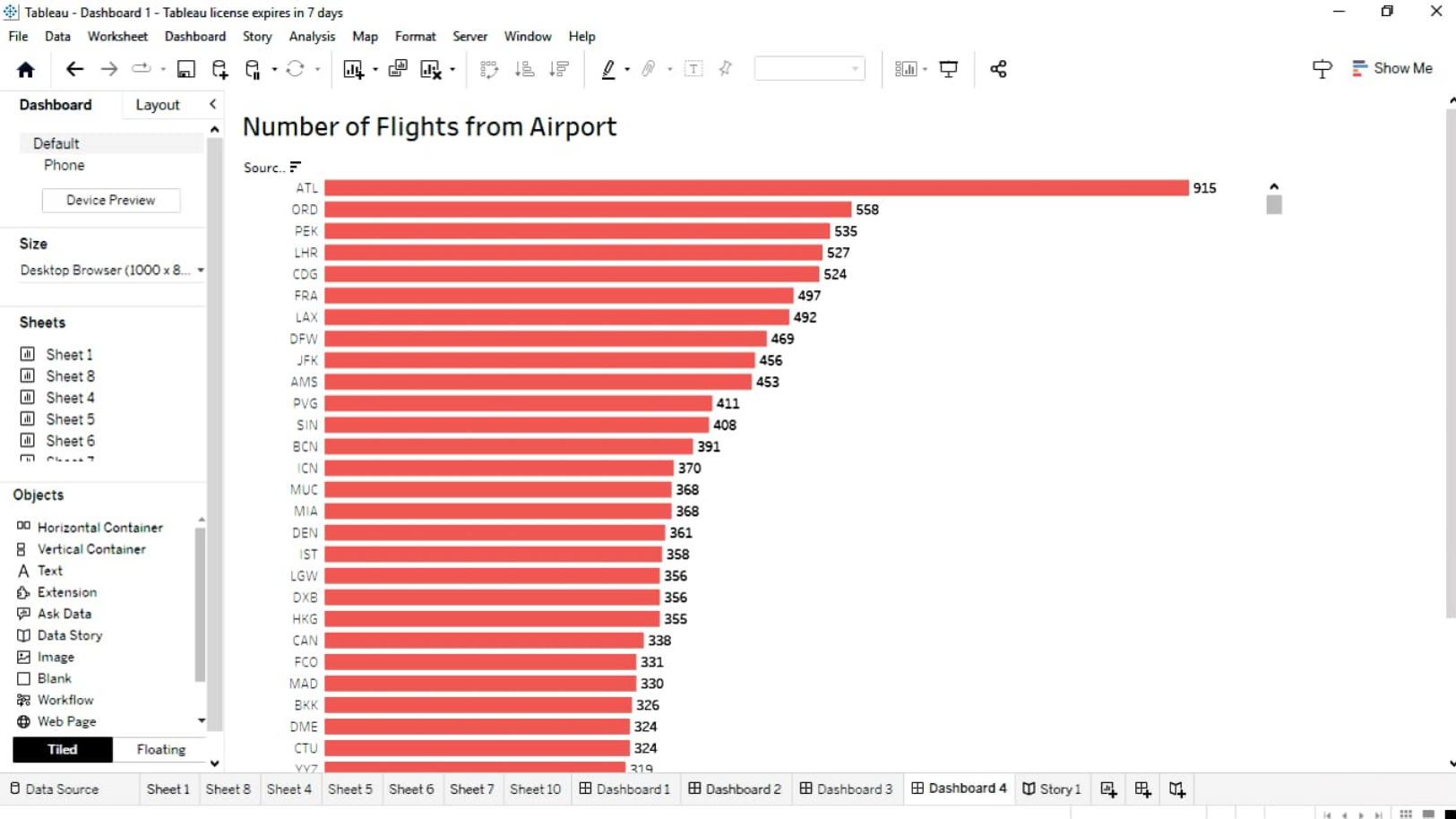
Dashboard 4

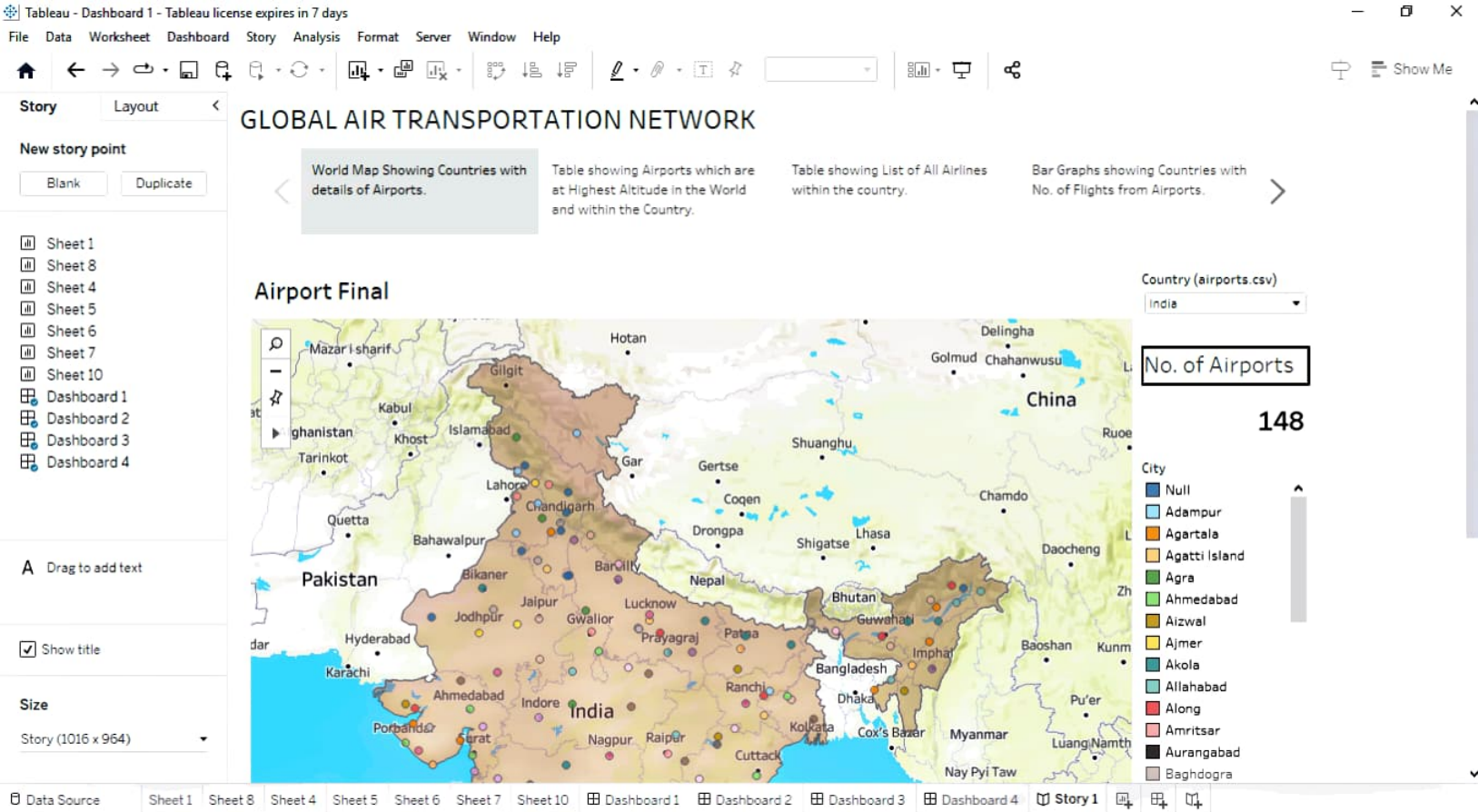
Story 1

+

+

+







Story Layout

New story point

Blank

Duplicate

Sheet 1

Sheet 8

Sheet 4

Sheet 5

Sheet 6

Sheet 7

Sheet 10

Dashboard 1

Dashboard 2

Dashboard 3

Dashboard 4

A Drag to add text

☒ Show title

Size

Story (1016 x 964)

GLOBAL AIR TRANSPORTATION NETWORK

World Map Showing Countries with details of Airports.

Table showing Airports which are at Highest Altitude in the World and within the Country.

Table showing List of All Airlines within the country.

Bar Graphs showing Countries with No. of Flights from Airports.

Airlines Within A Country

Airline ID	Name	Icao	Callsign	
110	ACES Colombia	AES	ACES	
1224	AeroRep	RPB	AEROREPUBLICA	
4691	SATENA	NSE	SATENA	
5020	TAMPA	TPA	TAMPA	
11765	EasyFly	EFY	EASYFLY	
16151	CCML Airlines	CCC	Null	
16262	Fly Colombia (Interliging Flights)	3FF	Null	
18946	VivaColombia	VVC	Null	
19813	All Colombia	7KK	Null	
20073	All America CO	7ZC	Null	

Country

Colombia

No. of Airlines

75

Active

☐ (All)☐ n☐ N☒ Y

Active

☒ Y

Country (airports.csv)

Colombia



Story Layout

New story point

Blank

Duplicate

Sheet 1

Sheet 8

Sheet 4

Sheet 5

Sheet 6

Sheet 7

Sheet 10

Dashboard 1

Dashboard 2

Dashboard 3

Dashboard 4

A Drag to add text

☒ Show title

Size

Story (1016 x 964)

GLOBAL AIR TRANSPORTATION NETWORK

World Map Showing Countries with details of Airports.

Table showing Airports which are at Highest Altitude in the World and within the Country.

Table showing List of All Airlines within the country.

Bar Graphs showing Countries with No. of Flights from Airports.

Airports at higher altitude within a country

Country (airports.csv)

Kazakhstan

index no	Name (airports.csv)	City	ICAO Code	
1	Zhezkazgan Airport	Zhezkazgan	UAKD	1,250
	Yubileyniy Airfield	Baikonur	UAON	328
	Ust-Kamennogorsk Airport	Ust Kamenogorsk	UASK	939

Airports at Higher Altitude in World

Name (airports.csv)	City	ICAO Code	
Daocheng Yading Airport	Daocheng	ZUDC	14,472
Qamdo Bangda Airport	Bangda	ZUBD	14,219
Kangding Airport	Kangding	ZUKD	14,042
Ngari Gunsa Airport	Shiquanhe	ZUAL	14,022
El Alto International Airport	La Paz	SLLP	13,355
Capitan Nicolas Rojas Airport	Potosi	SLPO	12,913
Yushu Batang Airport	Yushu	ZYLS	12,816



Story Layout

New story point

Blank

Duplicate

- Sheet 1
- Sheet 8
- Sheet 4
- Sheet 5
- Sheet 6
- Sheet 7
- Sheet 10
- Dashboard 1
- Dashboard 2
- Dashboard 3
- Dashboard 4

A Drag to add text

☒ Show title

Size

Story (1016 x 964)

GLOBAL AIR TRANSPORTATION NETWORK

World Map Showing Countries with details of Airports.

Table showing Airports which are at Highest Altitude in the World and within the Country.

Table showing List of All Airlines within the country.

Bar Graphs showing Countries with No. of Flights from Airports.

Number of Flights from Airport

Source..

