

AGROTECH RISK PRIVATE LIMITED EMPANELED FOR KCC RENEWAL FOR PROVIDING DIGITAL LAND RECORD AND CROP VERIFICATION FOR KCC RENEWAL

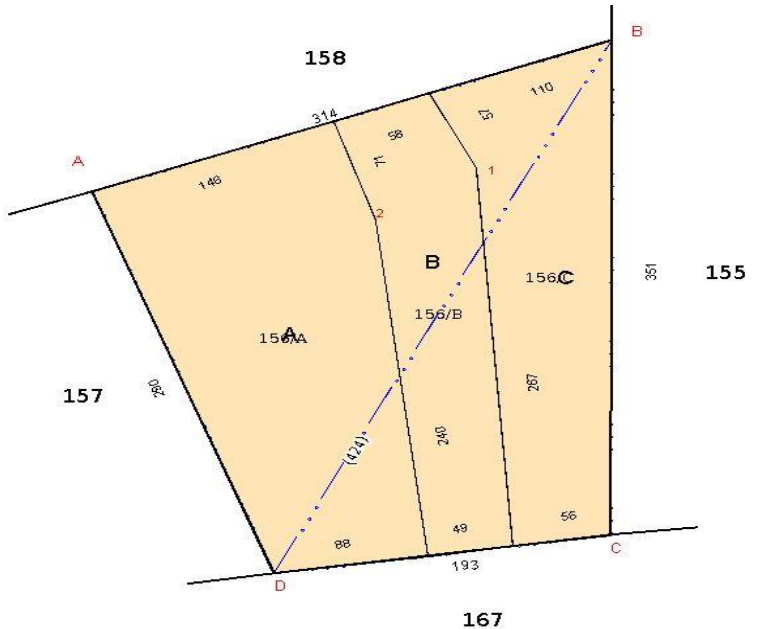
<u>BORROWERS NAME</u>	-	PANDI PARAMESWARAMMA
<u>CIF/COL/ACCOUNTNUMBER</u>	-	32722090157
<u>BRANCH NAME</u>	-	PEDURU (15377)



SOURCE	CUSTOMER DETAIL	CROP DETAIL	LAND DETAIL
ONLINE LAND VERIFICATION INPUT FIELDS	CIF/COL/ACCOUNTNUMBER-32722090157		LAND LOCATION (VILLAGE, MANDAL, DISTRICT, STATE)- PEDURU, THOTAPALLI GUDUR, SPSR NELLORE, ANDHRA PRADESH
	FARMER'S NAME- PANDI PARAMESWARAMMA		
	FATHER / SPOUSE NAME- NAGENDRA BABU		STATE- ANDHRA PRADESH
	FARMER'S MOBILE NO- 7995183459		DISTRICT- SPSR NELLORE
	FARMERS RESIDENTIAL ADDRESS- GAMALLAPALEM PEDURU VILL, TP GUDUR MANDAL, SPSR NELLORE		SUB DISTRICT/MANDAL- THOTAPALLI GUDUR
			TEHSIL/MANDAL- THOTAPALLI GUDUR
			VILLAGE- PEDURU
			PIN CODE- 524311
			KHASRA NUMBER- 156c, 155-b, 155-a, 154-b, 146-B, 146-A, 145-B, 145-A/2, 239b, 237c/2, 237c/1, 135-2/b
			KHATA DETAILS- 1509
			PLOT NO- NA
			SURVEY NO- 156c, 155-b, 155-a, 154-b, 146-B, 146-A, 145-B, 145-A/2, 239b, 237c/2, 237c/1, 135-2/b
			TOTAL LAND AREA- NA
			LAND AREA OF FARMER- 1.94 HA

Verified on 20/05/2022 -09:47

REPORT FOR KHASRA NUMBER – 156C

SOURCE	CUSTOMER DETAIL	CROP DETAIL	LAND DETAIL
ONLINE LAND VERIFICATION OUTPUT FIELDS	LOAN REFERENCE NUMBER- 32722090157	CROP TYPE- KHARIF	LAND LOCATION (VILLAGE, Mandal, District, State)- PEDURU, THOTAPALLI GUDUR, NELLORE, ANDHRA PRADESH
	FARMER'S NAME- PANDI PARAMESWARAMMA	CROP NAME- PADDY	STATE- ANDHRA PRADESH
	FATHER / SPOUSE NAME- NAGENDRA BABU	TENTATIVE SOWING- END OF JULY	DISTRICT- NELLORE
	FARMER'S MOBILE NUMBER- 7995183459	TENTATIVE HARVESTING- EARLY OF DECEMBER	SUB DISTRICT/MANDAL- THOTAPALLI GUDUR
	KCC ACCOUNT NUMBER- NEW	CROP HEALTH- LIKELY TO BE NORMAL	TEHSIL/MANDAL- THOTAPALLI GUDUR
	FARMERS ADDRESS- NOT AVAILABLE ONLINE	ESTIMATED YIELD- 3900 KG/HA	VILLAGE- PEDURU
	STATE- ANDHRA PRADESH	LAST SATELLITE INSPECTION DATE- END OF OCTOBER	EXTENT IN ACRES- 0.22 ACRE (TOTAL AREA OF 156C KHASRA NO)
	DISTRICT - NELLORE		LAND REVENUE- YES
	TEHSIL/MANDAL- THOTAPALLI GUDUR		KHASRA NUMBER- 156C
	VILLAGE - PEDURU	KHASRA DETAIL- 	
	LAND TOTAL AREA- 5.0550 ACRES		BOUNDED BY NORTH- 158
			BOUNDED BY SOUTH- 167
			BOUNDED BY EAST- 155
			BOUNDED BY WEST- 156/B
			HYPOTHECATION/MORTGAGE DETAILS- YES

NEIGHBORHOOD PLOTS DETAILS-

NEIGHBORHOOD PLOTS	DETAILS OF KHASRA NUMBER	TOTAL AREA, ACRES	OWNER NAME	FATHERS/ HUSBAND NAME	VILLAGE	MORTGAGE DETAILS	LAND REVENUE
158	158-A	0.22	BURLA RAVINDERA REDDY	RAMANA REDDY	PEDURU	NA	YES
167	167	1.53	GOVT LAND	GOVT LAND	PEDURU	NA	YES
155	155-A	0.39	PANDI SUGUNAMMA	SURVESWARAIAH	PEDURU	NA	YES
156/B	156/B	0.17	NADAVALLA UPENDRA	BHAVANI	PEDURU	NA	YES

Verified on 20/05/2022 –10:01

REPORT FOR KHASRA NUMBER – 155-B

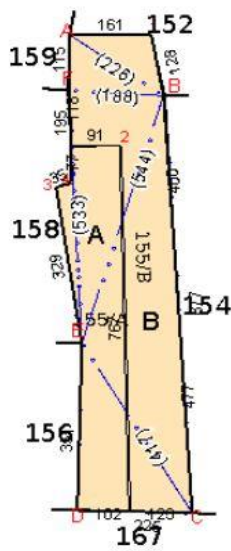
SOURCE	CUSTOMER DETAIL	CROP DETAIL	LAND DETAIL
ONLINE LAND VERIFICATION OUTPUT FIELDS	LOAN REFERENCE NUMBER- 32722090157	CROP TYPE- KHARIF	LAND LOCATION (VILLAGE, MANDAL, DISTRICT, STATE)- PEDURU, THOTAPALLI GUDUR, NELLORE, ANDHRA PRADESH
	FARMER'S NAME- PANDI PARAMESWARAMMA	CROP NAME- PADDY	STATE- ANDHRA PRADESH
	FATHER / SPOUSE NAME- NAGENDRA BABU	TENTATIVE SOWING- END OF JULY	DISTRICT- NELLORE
	FARMER'S MOBILE NUMBER- 7995183459	TENTATIVE HARVESTING- EARLY OF DECEMBER	SUB DISTRICT/MANDAL- THOTAPALLI GUDUR
	KCC ACCOUNT NUMBER- NEW	CROP HEALTH- LIKELY TO BE NORMAL	TEHSIL/MANDAL- THOTAPALLI GUDUR
	FARMERS ADDRESS- NOT AVAILABLE ONLINE	ESTIMATED YIELD- 4100 KG/HA	VILLAGE- PEDURU
	STATE- ANDHRA PRADESH	LAST SATELLITE INSPECTION DATE- END OF OCTOBER	EXTENT IN ACRES- 0.06 ACRE (TOTAL AREA OF 155-B KHASRA NO)
	DISTRICT - NELLORE		LAND REVENUE- YES
	TEHSIL/MANDAL- THOTAPALLI GUDUR		KHASRA NUMBER- 155-B
	VILLAGE - PEDURU	<div>KHASRA DETAIL-</div> <div></div>	
	LAND TOTAL AREA- 5.0550 ACRES		BOUNDED BY NORTH- 152
			BOUNDED BY SOUTH- 167
			BOUNDED BY EAST- 154
			BOUNDED BY WEST- 155-A
		HYPOTHECATION/MORTGAGE DETAILS- NO	

NEIGHBORHOOD PLOTS DETAILS-

NEIGHBORHOOD PLOTS	DETAILS OF KHASRA NUMBER	TOTAL AREA, ACRES	OWNER NAME	FATHERS/ HUSBAND NAME	VILLAGE	MORTGAGE DETAILS	LAND REVENUE
152	152-A/1	0.80	MAGUNTLA ADITYA REDDY	SATYANARAYAN REDDY	PEDURU	NA	YES
167	167	1.53	GOVT LAND	GOVT LAND	PEDURU	NA	YES
154	154-a	0.19	ANNAM SRINIVASULU	NARSIMHULU	PEDURU	NA	YES
155-A	155-A	0.72	PUNDI SHUGANAMMA	SARVESHAWARA RAO	PEDURU	NA	YES

Verified on 20/05/2022 –10:12

REPORT FOR KHASRA NUMBER – 155-A

SOURCE	CUSTOMER DETAIL	CROP DETAIL	LAND DETAIL
ONLINE LAND VERIFICATION OUTPUT FIELDS	LOAN REFERENCE NUMBER- 32722090157	CROP TYPE- KHARIF	LAND LOCATION (VILLAGE, MANDAL, DISTRICT, STATE)- PEDURU, THOTAPALLI GUDUR, NELLORE, ANDHRA PRADESH
	FARMER'S NAME- PANDI PARAMESWARAMMA	CROP NAME- PADDY	STATE- ANDHRA PRADESH
	FATHER / SPOUSE NAME- NAGENDRA BABU	TENTATIVE SOWING- END OF JULY	DISTRICT- NELLORE
	FARMER'S MOBILE NUMBER- 7995183459	TENTATIVE HARVESTING- EARLIER OF DECEMBER	SUB DISTRICT/MANDAL- THOTAPALLI GUDUR
	KCC ACCOUNT NUMBER- NEW	CROP HEALTH- LIKELY TO BE NORMAL	TEHSIL/MANDAL- THOTAPALLI GUDUR
	FARMERS ADDRESS- NOT AVAILABLE ONLINE	ESTIMATED YIELD- 4000 KG/HA	VILLAGE- PEDURU
	STATE- ANDHRA PRADESH	LAST SATELLITE INSPECTION DATE- END OF OCTOBER	EXTENT IN ACRES- 0.39 ACRE (TOTAL AREA OF 155-A OF KHASRA NO)
	DISTRICT - NELLORE		LAND REVENUE- YES
	TEHSIL/MANDAL- THOTAPALLI GUDUR		KHASRA NUMBER- 155-A
	VILLAGE - PEDURU	KHASRA DETAIL- 	
	LAND TOTAL AREA- 5.0550 ACRES		BOUNDED BY NORTH-155-B
			BOUNDED BY SOUTH- 167
			BOUNDED BY EAST- 155-B
			BOUNDED BY WEST- 158
			HYPOTHECATION/MORTGAGE DETAILS- YES

NEIGHBORHOOD PLOTS DETAILS-

NEIGHBORHOOD PLOTS	DETAILS OF KHASRA NUMBER	TOTAL AREA, ACRES	OWNER NAME	FATHERS/ HUSBAND NAME	VILLAGE	MORTGAGE DETAILS	LAND REVENUE
155-B	155-B	1.25	PUNDI SARESHAWARA RAO	VENKATA SUBBAIAH	PEDURU	NA	YES
167	167	1.53	GOVT LAND	GOVT LAND	PEDURU	NA	YES
155-B	155-B	1.25	PUNDI SARESHAWARA RAO	VENKATA SUBBAIAH	PEDURU	NA	YES
158	158-A	0.22	BURLA RAVINDERA REDDY	RAMANA REDDY	PEDURU	NA	YES

Verified on 20/05/2022 –10:25

REPORT FOR KHASRA NUMBER – 154-B

SOURCE	CUSTOMER DETAIL	CROP DETAIL	LAND DETAIL
ONLINE LAND VERIFICATION OUTPUT FIELDS	LOAN REFERENCE NUMBER- 32722090157	CROP TYPE- KHARIF	LAND LOCATION (VILLAGE, MANDAL, DISTRICT, STATE)- PEDURU, THOTAPALLI GUDUR, NELLORE, ANDHRA PRADESH
	FARMER'S NAME- PANDI PARAMESWARAMMA	CROP NAME- PADDY	STATE- ANDHRA PRADESH
	FATHER / SPOUSE NAME- NAGENDRA BABU	TENTATIVE SOWING- END OF JULY	DISTRICT- NELLORE
	FARMER'S MOBILE NUMBER- 7995183459	TENTATIVE HARVESTING- EARLY OF DECEMBER	SUB DISTRICT/MANDAL- THOTAPALLI GUDUR
	KCC ACCOUNT NUMBER- NEW	CROP HEALTH- LIKELY TO BE NORMAL	TEHSIL/MANDAL- THOTAPALLI GUDUR
	FARMERS ADDRESS- NOT AVAILABLE ONLINE	ESTIMATED YIELD- 3950 KG/HA	VILLAGE- PEDURU
	STATE- ANDHRA PRADESH	LAST SATELLITE INSPECTION DATE- END OF OCTOBER	EXTENT IN ACRES- 0.36 ACRE (TOTAL AREA OF 154-B KHASRA NO)
	DISTRICT - NELLORE		LAND REVENUE- YES
	TEHSIL/MANDAL- THOTAPALLI GUDUR		KHASRA NUMBER- 154-B
	VILLAGE - PEDURU	<div> <div>KHASRA DETAIL-</div> </div>	
	LAND TOTAL AREA- 5.0550 ACRES		BOUNDED BY NORTH- 152
			BOUNDED BY SOUTH- 144
			BOUNDED BY EAST- 154-A
			BOUNDED BY WEST- 155
			HYPOTHECATION/MORTGAGE DETAILS- YES

NEIGHBORHOOD PLOTS DETAILS-

NEIGHBORHOOD PLOTS	DETAILS OF KHASRA NUMBER	TOTAL AREA, ACRES	OWNER NAME	FATHERS/ HUSBAND NAME	VILLAGE	MORTGAGE DETAILS	LAND REVENUE
152	152-A/1	0.80	MAGUNTLA ADITYA REDDY	SATYANARAYANA REDDY	PEDURU	NA	YES
144	144	1.62	GOVT LAND	GOVT LAND	PEDURU	NA	YES
154-A	154-A	0.49	ANNAM SRINIVASULU	NARSIMHULU	PEDURU	NA	YES
155	155-A	0.39	PANDI SUGUNAMMA	SURVESWARAIAH	PEDURU	NA	YES

Verified on 20/05/2022 –10:32

REPORT FOR KHASRA NUMBER – 146-B

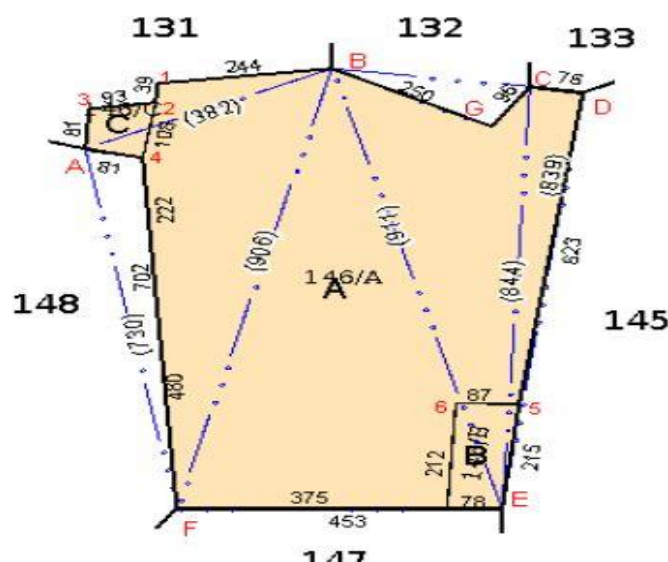
SOURCE	CUSTOMER DETAIL	CROP DETAIL	LAND DETAIL
ONLINE LAND VERIFICATION OUTPUT FIELDS	LOAN REFERENCE NUMBER- 32722090157	CROP TYPE- KHARIF	LAND LOCATION (VILLAGE, MANDAL, DISTRICT, STATE)- PEDURU, THOTAPALLI GUDUR, NELLORE, ANDHRA PRADESH
	FARMER'S NAME- PANDI PARAMESWARAMMA	CROP NAME- PADDY	STATE- ANDHRA PRADESH
	FATHER / SPOUSE NAME- NAGENDRA BABU	TENTATIVE SOWING- END OF JULY	DISTRICT- NELLORE
	FARMER'S MOBILE NUMBER- 7995183459	TENTATIVE HARVESTING- EARLY OF DECEMBER	SUB DISTRICT/MANDAL- THOTAPALLI GUDUR
	KCC ACCOUNT NUMBER- NEW	CROP HEALTH- LIKELY TO BE NORMAL	TEHSIL/MANDAL- THOTAPALLI GUDUR
	FARMERS ADDRESS- NOT AVAILABLE ONLINE	ESTIMATED YIELD- 3900 KG/HA	VILLAGE- PEDURU
	STATE- ANDHRA PRADESH	LAST SATELLITE INSPECTION DATE- END OF OCTOBER	EXTENT IN ACRES- 0.16 ACRES (TOTAL AREA OF 146-B KHASRA NO)
	DISTRICT - NELLORE		LAND REVENUE- YES
	TEHSIL/MANDAL- THOTAPALLI GUDUR		KHASRA NUMBER- 146-B
	VILLAGE - PEDURU	KHASRA DETAIL- 	
	LAND TOTAL AREA- 5.0550 ACRES		BOUNDED BY NORTH- 146-A
			BOUNDED BY SOUTH- 147
			BOUNDED BY EAST- 145
			BOUNDED BY WEST- 146-A
			HYPOTHECATION/MORTGAGE DETAILS- YES

NEIGHBORHOOD PLOTS DETAILS-

NEIGHBORHOOD PLOTS	DETAILS OF KHASRA NUMBER	TOTAL AREA, ACRES	OWNER NAME	FATHERS/ HUSBAND NAME	VILLAGE	MORTGAGE DETAILS	LAND REVENUE
146-A	146-A	1.98	THIRUMURU SRINIVASULU REDDY	SETHU RAMI REDDY	PEDURU	NA	YES
147	147-A	0.15	VEMPULURI VENKAIAH	BALA RAMAIAH	PEDURU	NA	YES
145	145-A/1	0.16	UPPALA RAMAIAH	SRI	PEDURU	NA	YES
146-A	146-A	1.98	THIRUMURU SRINIVASULU REDDY	SETHU RAMI REDDY	PEDURU	NA	YES

Verified on 20/05/2022 –10:45

REPORT FOR KHASRA NUMBER – 146-A

SOURCE	CUSTOMER DETAIL	CROP DETAIL	LAND DETAIL
ONLINE LAND VERIFICATION OUTPUT FIELDS	LOAN REFERENCE NUMBER- 32722090157	CROP TYPE- KHARIF	LAND LOCATION (VILLAGE, MANDAL, DISTRICT, STATE)- PEDURU, THOTAPALLI GUDUR, NELLORE, ANDHRA PRADESH
	FARMER'S NAME- PANDI PARAMESWARAMMA	CROP NAME- PADDY	STATE- ANDHRA PRADESH
	FATHER / SPOUSE NAME- NAGENDRA BABU	TENTATIVE SOWING- END OF JULY	DISTRICT- NELLORE
	FARMER'S MOBILE NUMBER- 7995183459	TENTATIVE HARVESTING- EARLIER OF DECEMBER	SUB DISTRICT/MANDAL- THOTAPALLI GUDUR
	KCC ACCOUNT NUMBER- NEW	CROP HEALTH- LIKELY TO BE NORMAL	TEHSIL/MANDAL- THOTAPALLI GUDUR
	FARMERS ADDRESS- NOT AVAILABLE ONLINE	ESTIMATED YIELD- 4050 KG/HA	VILLAGE- PEDURU
	STATE- ANDHRA PRADESH	LAST SATELLITE INSPECTION DATE- END OF OCTOBER	EXTENT IN ACRES- 0.04 ACRE (TOTAL AREA OF 146-A KHASRA NO)
	DISTRICT - NELLORE		LAND REVENUE- YES
	TEHSIL/MANDAL- THOTAPALLI GUDUR		KHASRA NUMBER- 146-A
	VILLAGE - PEDURU	KHASRA DETAIL- 	
	LAND TOTAL AREA- 5.0550 ACRES		BOUNDED BY NORTH- 132
			BOUNDED BY SOUTH- 147
			BOUNDED BY EAST- 145
			BOUNDED BY WEST- 148
			HYPOTHECATION/MORTGAGE DETAILS- YES

NEIGHBORHOOD PLOTS DETAILS-

NEIGHBORHOOD PLOTS	DETAILS OF KHASRA NUMBER	TOTAL AREA, ACRES	OWNER NAME	FATHERS/ HUSBAND NAME	VILLAGE	MORTGAGE DETAILS	LAND REVENUE
132	132	1.35	UPPALA VENKATESWARA PRASAD	RAMANAIAH	PEDURU	NA	YES
147	147-A	0.15	VEMPULURI VENKAIAH	BALA RAMAIAH	PEDURU	NA	YES
145	145-A/1	0.16	UPPALA RAMAIAH	SRI	PEDURU	NA	YES
148	148-A	0.22	NASINA PADMAVATHAMMA	SURENDRA NATH	PEDURU	NA	YES

Verified on 20/05/2022 –10:51

REPORT FOR KHASRA NUMBER – 145-B

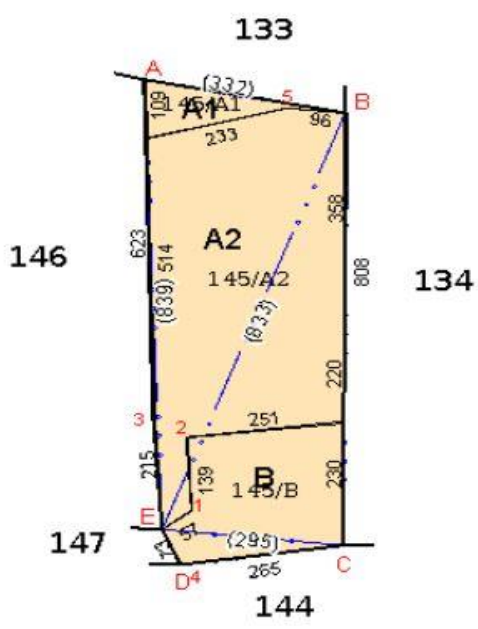
SOURCE	CUSTOMER DETAIL	CROP DETAIL	LAND DETAIL
ONLINE LAND VERIFICATION OUTPUT FIELDS	LOAN REFERENCE NUMBER- 32722090157	CROP TYPE- KHARIF	LAND LOCATION (VILLAGE, MANDAL, DISTRICT, STATE)- PEDURU, THOTAPALLI GUDUR, NELLORE, ANDHRA PRADESH
	FARMER'S NAME- PANDI PARAMESWARAMMA	CROP NAME- PADDY	STATE- ANDHRA PRADESH
	FATHER / SPOUSE NAME- NAGENDRA BABU	TENTATIVE SOWING- END OF JULY	DISTRICT- NELLORE
	FARMER'S MOBILE NUMBER- 7995183459	TENTATIVE HARVESTING- EARLY OF DECEMBER	SUB DISTRICT/MANDAL- THOTAPALLI GUDUR
	KCC ACCOUNT NUMBER- NEW	CROP HEALTH- LIKELY TO BE NORMAL	TEHSIL/MANDAL- THOTAPALLI GUDUR
	FARMERS ADDRESS- NOT AVAILABLE ONLINE	ESTIMATED YIELD- 3900 KG/HA	VILLAGE- PEDURU
	STATE- ANDHRA PRADESH	LAST SATELLITE INSPECTION DATE- END OF OCTOBER	EXTENT IN ACRES- 0.59 ACRE (TOTAL AREA OF 145-B KHASRA NO)
	DISTRICT - NELLORE		LAND REVENUE- YES
	TEHSIL/MANDAL- THOTAPALLI GUDUR		KHASRA NUMBER- 145-B
	VILLAGE - PEDURU	KHASRA DETAIL-	
	LAND TOTAL AREA- 5.0550 ACRES		BOUNDED BY NORTH- 145-A2
			BOUNDED BY SOUTH- 144
			BOUNDED BY EAST- 134
			BOUNDED BY WEST- 147
			HYPOTHECATION/MORTGAGE DETAILS- YES

NEIGHBORHOOD PLOTS DETAILS-

NEIGHBORHOOD PLOTS	DETAILS OF KHASRA NUMBER	TOTAL AREA, ACRES	OWNER NAME	FATHERS/ HUSBAND NAME	VILLAGE	MORTGAGE DETAILS	LAND REVENUE
145-A2	145-A2	1.86	PUNDI PARAMESHWARAMMA	NAGENDRA BABU	PEDURU	NA	YES
144	144	1.62	GOVT LAND	GOVT LAND	PEDURU	NA	YES
134	134-1	0.32	UPPALA VENKATA PRASAD	RAMANAIAH	PEDURU	NA	YES
147	147-A	0.55	VEMPULURI VENKAMMA	BALARAMAIA H	PEDURU	NA	YES

Verified on 20/05/2022 –11:09

REPORT FOR KHASRA NUMBER – 145-A/2

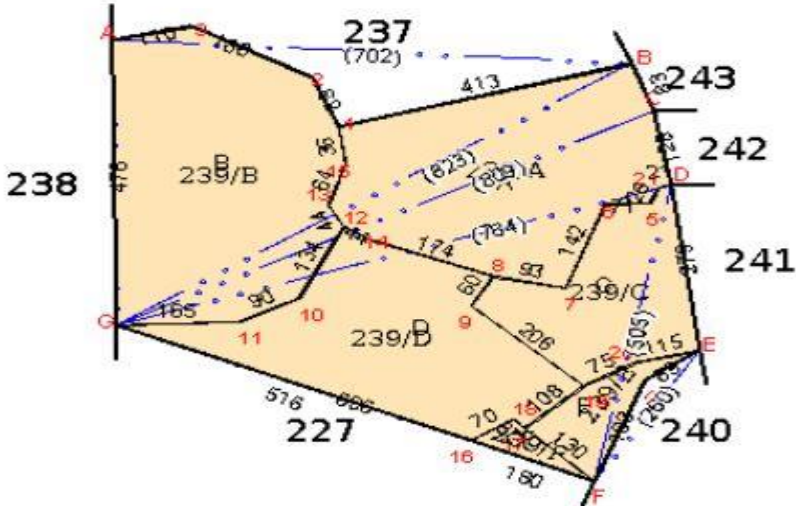
SOURCE	CUSTOMER DETAIL	CROP DETAIL	LAND DETAIL
ONLINE LAND VERIFICATION OUTPUT FIELDS	LOAN REFERENCE NUMBER- 32722090157	CROP TYPE- KHARIF	LAND LOCATION (VILLAGE, MANDAL, DISTRICT, STATE)- PEDURU, THOTAPALLI GUDUR, NELLORE, ANDHRA PRADESH
	FARMER'S NAME- PANDI PARAMESWARAMMA	CROP NAME- PADDY	STATE- ANDHRA PRADESH
	FATHER / SPOUSE NAME- NAGENDRA BABU	TENTATIVE SOWING- END OF JULY	DISTRICT- NELLORE
	FARMER'S MOBILE NUMBER- 7995183459	TENTATIVE HARVESTING- EARLIER OF DECEMBER	SUB DISTRICT/MANDAL- THOTAPALLI GUDUR
	KCC ACCOUNT NUMBER- NEW	CROP HEALTH- LIKELY TO BE NORMAL	TEHSIL/MANDAL- THOTAPALLI GUDUR
	FARMERS ADDRESS- NOT AVAILABLE ONLINE	ESTIMATED YIELD- 4100 KG/HA	VILLAGE- PEDURU
	STATE- ANDHRA PRADESH	LAST SATELLITE INSPECTION DATE- END OF OCTOBER	EXTENT IN ACRES- 1.86 ACRES (TOTAL AREA OF 145-A/2 KHASRA NO)
	DISTRICT - NELLORE		LAND REVENUE- YES
	TEHSIL/MANDAL- THOTAPALLI GUDUR		KHASRA NUMBER- 145-A/2
	VILLAGE - PEDURU	KHASRA DETAIL- 	
	LAND TOTAL AREA- 5.0550 ACRES		BOUNDED BY NORTH- 145/A1
			BOUNDED BY SOUTH- 145-B
			BOUNDED BY EAST- 134
			BOUNDED BY WEST- 146
			HYPOTHECATION/MORTGAGE DETAILS- NO

NEIGHBORHOOD PLOTS DETAILS-

NEIGHBORHOOD PLOTS	DETAILS OF KHASRA NUMBER	TOTAL AREA, ACRES	OWNER NAME	FATHERS/ HUSBAND NAME	VILLAGE	MORTGAGE DETAILS	LAND REVENUE
145-A1	145-A1	0.16	UPPALA RAMANNAIAH	SHREE	PEDURU	NA	YES
145-B	145-B	0.59	PUNDI PARAMESHWARAMMA	NAGENDRA BABU	PEDURU	NA	YES
134	134-1	0.32	UPPALA VENKATA PRASAD	RAMANAIAH	PEDURU	NA	YES
146	146-A	0.40	TIRUMURTHI SRINIVASULU REDDY	SETHURAMI REDDY	PEDURU	NA	YES

Verified on 20/05/2022 –11:19

REPORT FOR KHASRA NUMBER – 239B

SOURCE	CUSTOMER DETAIL	CROP DETAIL	LAND DETAIL
ONLINE LAND VERIFICATION OUTPUT FIELDS	LOAN REFERENCE NUMBER- 32722090157	CROP TYPE- KHARIF	LAND LOCATION (VILLAGE, MANDAL, DISTRICT, STATE)- PEDURU, THOTAPALLI GUDUR, NELLORE, ANDHRA PRADESH
	FARMER'S NAME- PANDI PARAMESWARAMMA	CROP NAME- PADDY	STATE- ANDHRA PRADESH
	FATHER / SPOUSE NAME- NAGENDRA BABU	TENTATIVE SOWING- END OF JULY	DISTRICT- NELLORE
	FARMER'S MOBILE NUMBER-7995183459	TENTATIVE HARVESTING- EARLY OF DECEMBER	SUB DISTRICT/MANDAL- THOTAPALLI GUDUR
	KCC ACCOUNT NUMBER- NEW	CROP HEALTH- LIKELY TO BE NORMAL	TEHSIL/MANDAL- THOTAPALLI GUDUR
	FARMERS ADDRESS- NOT AVAILABLE ONLINE	ESTIMATED YIELD- 3900 KG/HA	VILLAGE- PEDURU
	STATE- ANDHRA PRADESH	LAST SATELLITE INSPECTION DATE- END OF OCTOBER	EXTENT IN ACRES- 0.36 ACRE (TOTAL AREA OF 239B KHASRA NO)
	DISTRICT - NELLORE		LAND REVENUE- YES
	TEHSIL/MANDAL- THOTAPALLI GUDUR		KHASRA NUMBER- 239B
	VILLAGE - PEDURU	KHASRA DETAIL- 	
	LAND TOTAL AREA- 5.0550 ACRES		BOUNDED BY NORTH- 237
			BOUNDED BY SOUTH- 239/D
			BOUNDED BY EAST- 239/A
			BOUNDED BY WEST- 238
			HYPOTHECATION/MORTGAGE DETAILS- NO

NEIGHBORHOOD PLOTS DETAILS-

NEIGHBORHOOD PLOTS	DETAILS OF KHASRA NUMBER	TOTAL AREA, ACRES	OWNER NAME	FATHERS/ HUSBAND NAME	VILLAGE	MORTGAGE DETAILS	LAND REVENUE
237	237-A	0.13	UNDALA MUNINDRAMMA	PENCHALAMMA	PEDURU	NA	YES
239-D	239-D	0.98	PANDI BRAHMANANDA	VENKATASUBBAIAH	PEDURU	NA	YES
239-A	239-A	1.0	PANDI BRAHMANANDA	VENKATASUBBAIAH	PEDURU	NA	YES
238	238	0.53	GOVT LAND	GOVT LAND	PEDURU	NA	YES

Verified on 20/05/2022 –11:30

REPORT FOR KHASRA NUMBER – 237C/2

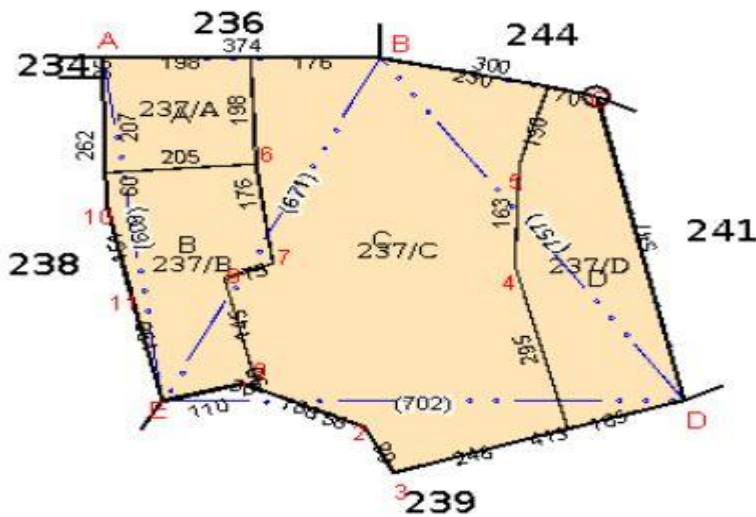
SOURCE	CUSTOMER DETAIL	CROP DETAIL	LAND DETAIL
ONLINE LAND VERIFICATION OUTPUT FIELDS	LOAN REFERENCE NUMBER- 32722090157	CROP TYPE- KHARIF	LAND LOCATION (VILLAGE, MANDAL, DISTRICT, STATE)- PEDURU, THOTAPALLI GUDUR, NELLORE, ANDHRA PRADESH
	FARMER'S NAME- PANDI PARAMESWARAMM	CROP NAME- PADDY	STATE- ANDHRA PRADESH
	FATHER / SPOUSE NAME- NAGENDRA BABU	TENTATIVE SOWING- END OF JULY	DISTRICT- NELLORE
	FARMER'S MOBILE NUMBER- 7995183459	TENTATIVE HARVESTING- EARLY OF DECEMBER	SUB DISTRICT/MANDAL- THOTAPALLI GUDUR
	KCC ACCOUNT NUMBER- NEW	CROP HEALTH- LIKELY TO BE NORMAL	TEHSIL/MANDAL- THOTAPALLI GUDUR
	FARMERS ADDRESS- NOT AVAILABLE ONLINE	ESTIMATED YIELD- 4000 KG/HA	VILLAGE- PEDURU
	STATE- ANDHRA PRADESH	LAST SATELLITE INSPECTION DATE- END OF OCTOBER	EXTENT IN ACRES- 0.05 ACRE (TOTAL AREA OF 237C/2 KHASRA NO)
	DISTRICT - NELLORE		LAND REVENUE- YES
	TEHSIL/MANDAL- THOTAPALLI GUDUR		KHASRA NUMBER- 237C/2
	VILLAGE - PEDURU	KHASRA DETAIL- 	
	LAND TOTAL AREA- 5.0550 ACRES		BOUNDED BY NORTH- 236
			BOUNDED BY SOUTH- 239
			BOUNDED BY EAST- 237/D
			BOUNDED BY WEST- 237/B
			HYPOTHECATION/MORTGAGE DETAILS- NO

NEIGHBORHOOD PLOTS DETAILS-

NEIGHBORHOOD PLOTS	DETAILS OF KHASRA NUMBER	TOTAL AREA, ACRES	OWNER NAME	FATHERS/ HUSBAND NAME	VILLAGE	MORTGAGE DETAILS	LAND REVENUE
236	236	0.09	GADDVARAPU SURESH REDDY	VENKATARAMI REDDY	PEDURU	NA	YES
239	239A	0.15	PANDI BRAHMANANDA	VENKATA SUBBAIAH	PEDURU	NA	YES
237-D	237-D	0.09	GANDAVARAUPU SURESH	VENKATA RAMI REDDY	PEDURU	NA	YES
237-B	237-B	0.53	GOVT LAND	GOVT LAND	PEDURU	NA	YES

Verified on 20/05/2022 –11:45

REPORT FOR KHASRA NUMBER – 237C/1

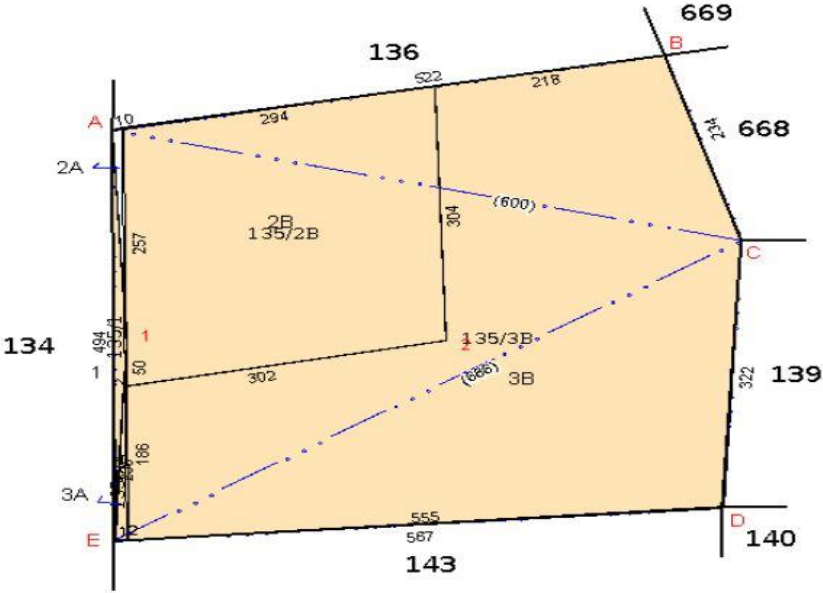
SOURCE	CUSTOMER DETAIL	CROP DETAIL	LAND DETAIL
ONLINE LAND VERIFICATION OUTPUT FIELDS	LOAN REFERENCE NUMBER- 32722090157	CROP TYPE- KHARIF	LAND LOCATION (VILLAGE, MANDAL, DISTRICT, STATE)- PEDURU, THOTAPALLI GUDUR, NELLORE, ANDHRA PRADESH
	FARMER'S NAME- PANDI PARAMESWARAMMA	CROP NAME- PADDY	STATE- ANDHRA PRADESH
	FATHER / SPOUSE NAME- NAGENDRA BABU	TENTATIVE SOWING- END OF JULY	DISTRICT- NELLORE
	FARMER'S MOBILE NUMBER- 7995183459	TENTATIVE HARVESTING- EARLY OF DECEMBER	SUB DISTRICT/MANDAL- THOTAPALLI GUDUR
	KCC ACCOUNT NUMBER- NEW	CROP HEALTH- LIKELY TO BE NORMAL	TEHSIL/MANDAL- THOTAPALLI GUDUR
	FARMERS ADDRESS- NOT AVAILABLE ONLINE	ESTIMATED YIELD- 3900 KG/HA	VILLAGE- PEDURU
	STATE- ANDHRA PRADESH	LAST SATELLITE INSPECTION DATE- END OF OCTOBER	EXTENT IN ACRES- 0.15 ACRE (TOTAL AREA OF 237C/1 KHASRA NO)
	DISTRICT - NELLORE		LAND REVENUE- YES
	TEHSIL/MANDAL- THOTAPALLI GUDUR		KHASRA NUMBER- 237C/1
	VILLAGE - PEDURU	KHASRA DETAIL- 	
	LAND TOTAL AREA- 5.0550 ACRES		BOUNDED BY NORTH- 236
			BOUNDED BY SOUTH- 239
			BOUNDED BY EAST- 237/D
			BOUNDED BY WEST- 237/B
			HYPOTHECATION/MORTGAGE DETAILS- NO

NEIGHBORHOOD PLOTS DETAILS-

NEIGHBORHOOD PLOTS	DETAILS OF KHASRA NUMBER	TOTAL AREA, ACRES	OWNER NAME	FATHERS/ HUSBAND NAME	VILLAGE	MORTGAGE DETAILS	LAND REVENUE
236	236	0.09	GADDVARAPU SURESH REDDY	VENKATARAMI REDDY	PEDURU	NA	YES
239	239A	0.15	PANDI BRAHMANANDA	VENKATA SUBBAIAH	PEDURU	NA	YES
237-D	237-D	0.09	GANDAVARAUPU SURESH	VENKATA RAMI REDDY	PEDURU	NA	YES
237-B	237-B	0.53	GOVT LAND	GOVT LAND	PEDURU	NA	YES

Verified on 20/05/2022 –11:52

REPORT FOR KHASRA NUMBER – 135-2/B

SOURCE	CUSTOMER DETAIL	CROP DETAIL	LAND DETAIL
ONLINE LAND VERIFICATION OUTPUT FIELDS	LOAN REFERENCE NUMBER- 32722090157	CROP TYPE- KHARIF	LAND LOCATION (VILLAGE, MANDAL, DISTRICT, STATE)- PEDURU, THOTAPALLI GUDUR, NELLORE, ANDHRA PRADESH
	FARMER'S NAME- PANDI PARAMESWARAMMA	CROP NAME- PADDY	STATE- ANDHRA PRADESH
	FATHER / SPOUSE NAME- NAGENDRA BABU	TENTATIVE SOWING- END OF JULY	DISTRICT- NELLORE
	FARMER'S MOBILE NUMBER- 7995183459	TENTATIVE HARVESTING- EARLY OF DECEMBER	SUB DISTRICT/MANDAL- THOTAPALLI GUDUR
	KCC ACCOUNT NUMBER- NEW	CROP HEALTH- LIKELY TO BE NORMAL	TEHSIL/MANDAL- THOTAPALLI GUDUR
	FARMERS ADDRESS- NOT AVAILABLE ONLINE	ESTIMATED YIELD- 4100 KG/HA	VILLAGE- PEDURU
	STATE- ANDHRA PRADESH	LAST SATELLITE INSPECTION DATE- END OF OCTOBER	EXTENT IN ACRES- 0.845 ACRE (TOTAL AREA OF 135-2/B KHASRA NO)
	DISTRICT - NELLORE		LAND REVENUE- YES
	TEHSIL/MANDAL- THOTAPALLI GUDUR		KHASRA NUMBER- 135-2/B
	VILLAGE - PEDURU	KHASRA DETAIL- 	
	LAND TOTAL AREA- 5.0550 ACRES		BOUNDED BY NORTH- 136
			BOUNDED BY SOUTH- 135/3B
			BOUNDED BY EAST- 139
			BOUNDED BY WEST- 134
			HYPOTHECATION/MORTGAGE DETAILS- NO

NEIGHBORHOOD PLOTS DETAILS-

NEIGHBORHOOD PLOTS	DETAILS OF KHASRA NUMBER	TOTAL AREA, ACRES	OWNER NAME	FATHERS/ HUSBAND NAME	VILLAGE	MORTGAGE DETAILS	LAND REVENUE
136	136-A	2.78	ANNAMULA NIRMALA	SAIBABA REDDY	PEDURU	NA	YES
135-3B	135-3B	0.96	JANA MASTHANAIAH	SESHAIAH	PEDURU	NA	YES
139	139-A	0.68	PANDI SUNIL	PRASAD	PEDURU	NA	YES
134	134-1	0.32	UPPALA VENKATA PRASAD	RAMAIAH	PEDURU	NA	YES