

**1.21bn**

**Population**

**943**

**Sex Ratio**

**3.17M**

**Area km<sup>2</sup>**

**72.12%**

**Literacy Rate**

### Additional Insights

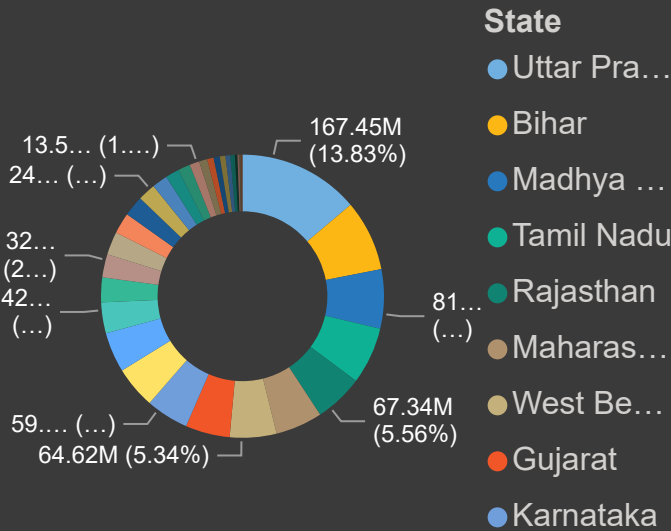
- **Telangana** and **Ladakh** are newly formed states given the statehood in last decade because there is no color fill.
- Overall area in Census is less than official geographical area, reason being census wasn't conducted in few areas such as POK, AC.

### State and District

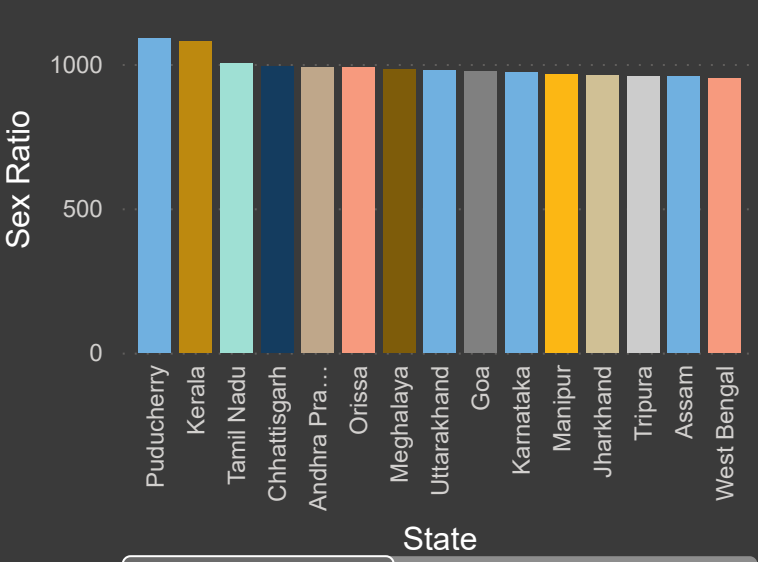
District ● Adilabad ● Agra ● Ahmadabad ● Ahmad... ● Aizawl ▶



Population by State



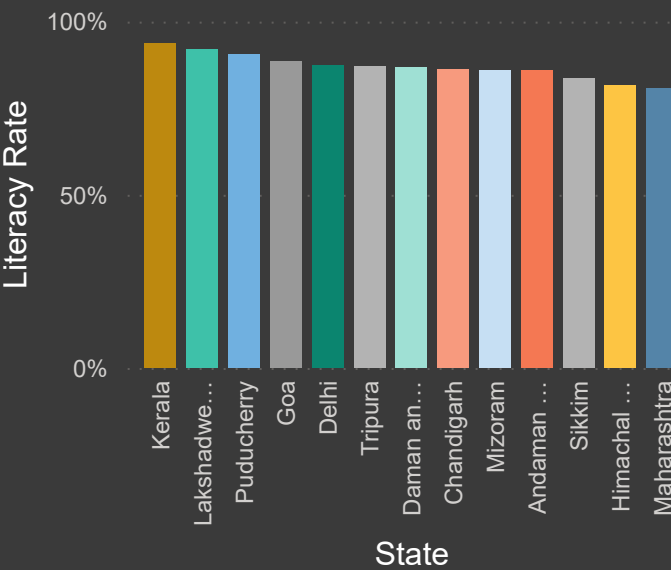
Sex Ratio by State



State

- ☐ Andaman And Nicobar Islands
- ☐ Andhra Pradesh
- ☐ Arunachal Pradesh
- ☐ Assam
- ☐ Bihar
- ☐ Chandigarh
- ☐ Chhattisgarh
- ☐ Dadra and Nagar Haveli
- ☐ Daman and Diu

Literacy Rate by State



Literacy Table

District	State	Literacy Rate
Alirajpur	Madhya Pradesh	36.10%
Bijapur	Chhattisgarh	40.86%
Dantewada	Chhattisgarh	42.12%
Jhabua	Madhya Pradesh	43.30%
Nabarangapur	Orissa	46.43%
Shrawasti	Uttar Pradesh	46.74%
Malkangiri	Orissa	48.54%
Narayanpur	Chhattisgarh	48.62%
Kurung Kumey	Arunachal Pradesh	48.75%
Pakur	Jharkhand	48.82%
Barwani	Madhya Pradesh	49.08%
Koraput	Orissa	49.21%
Bahraich	Uttar Pradesh	49.36%
Total		72.12%

District

- Search
- ☐ Adilabad
  - ☐ Agra
  - ☐ Ahmadabad
  - ☐ Ahmadnagar
  - ☐ Aizawl
  - ☐ Ajmer
  - ☐ Akola
  - ☐ Alappuzha