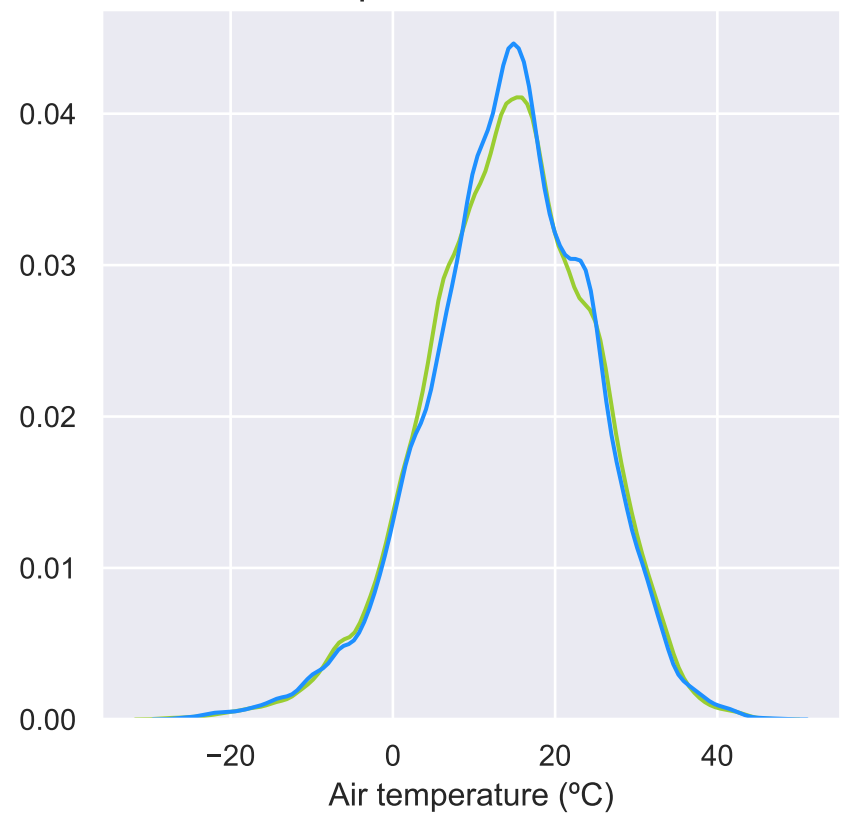
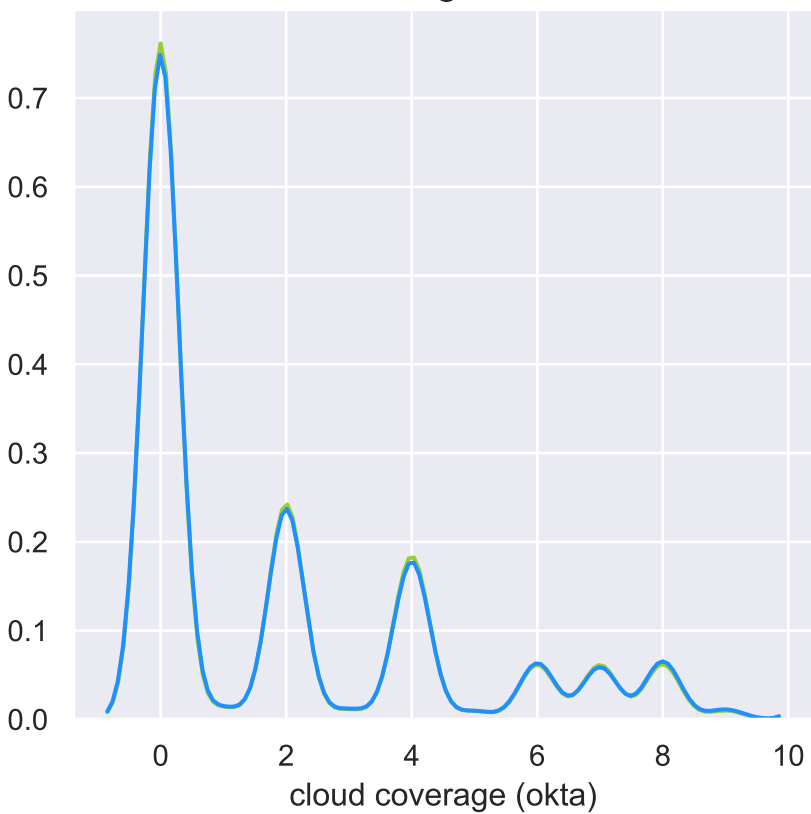


2017 weather data compared to 2016 weather data (overlay)

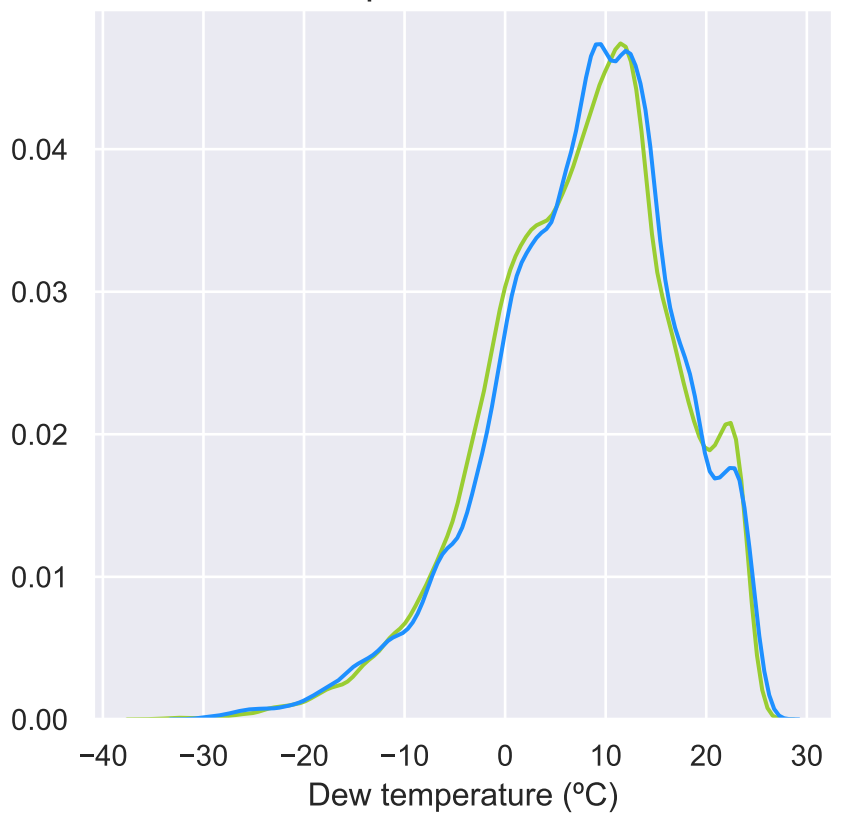
Air temperature distribution



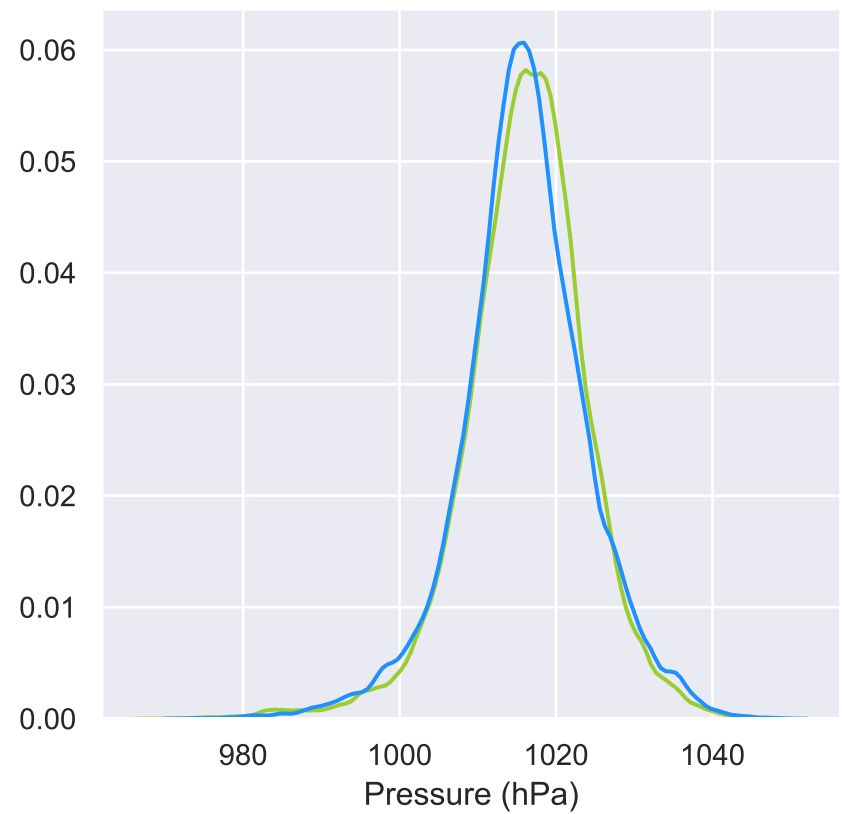
Cloud coverage distribution



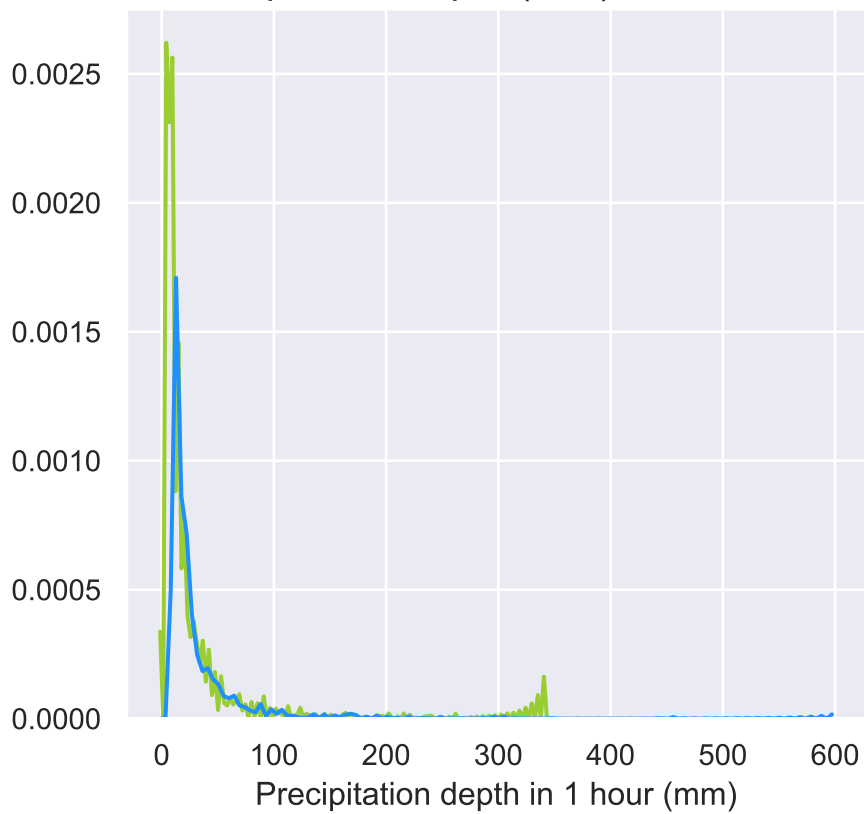
Dew temperature distribution



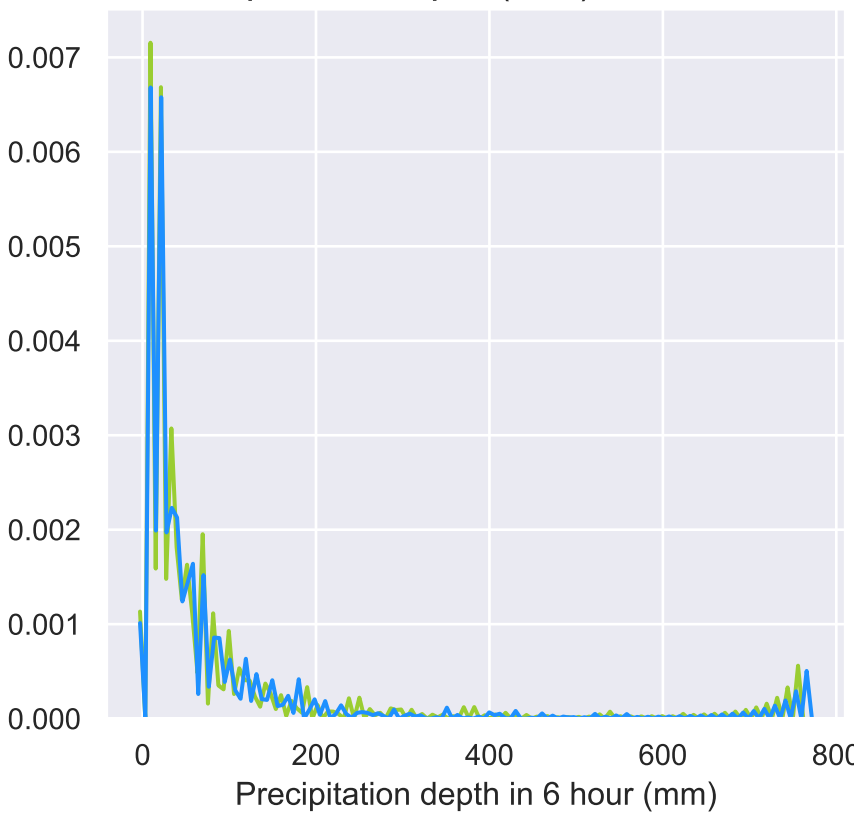
Pressure distribution



Precipitation depth (1 hr) distribution



Precipitation depth (6 hr) distribution



Wind speed distribution

