



Michael Adetona

Surveyor • Developer

Personal info

Address

Plot 2, Adeleke Street

Igando-Oloja,

Ibjeu-Iekki

Lagos-state

Nigeria.

+2349023011622


powerofelectron616@gmail.com

[thegeonerds](#)

Michael Adetona

Soft Skills

Leadership




Collaboration



Hard Skills


Web Design and Development



Geographic information System



Search Engine Optimization



Languages

English

Summary

Dynamic and detail-oriented full-stack web developer, Surveyor and GIS Specialist. with a knack for conceptualizing and delivering elegant, user-friendly solutions effectively and efficiently. Posses a track record for modifying the standard flood detection algorithm in Google Earth Engine to include the flood vulnerability analysis test and have built different applications to automate complicated surveying and geospatial tasks. Armed with extensive understanding of SQL, geoprocessing tools and cloud. Regular participant and organizer of local hackathons, mapathons and developer meetups



Education

Inview

Obafemi Awolowo University

Faculty: Environmental Design and Management

•

Course of Study: BSc. Surveying and Geoinformatics

2008-2014

Falomo High School

• Akanbi Daramola street, Ikoyi south-west Lagos.

2004-2008

Onward Preparatory School

2001-2004

Eraco Methodist School



Work Experience

2020-01 till
Date

The RedGEM Technologies, Inc.

....your blockchain solutions company

RedGEM Coin Is The 1st Event, Marketing, Entertainment, Shopping & Holiday-Vacation Coin. It Was Also Designed For Movie Premieres, Music Shows, Festivals.

We're the hallmark for excellent BLOCKCHAIN SERVICES, making AMAZING CLIENTS achieve more through innovative & professional solutions-driven mechanism.

May Fair Shopping Center Ife Ede Road, 220101, Ife.

Website: [RedGEM Tech Inc.](#)

Position Occupied: **Chief Technology Officer Part-time**

Position Occupied: **Co-Founder Full-time**

2021-06

ARCSSTEE

African Regional Centre for Space Science and Technology Education-English

Develop Skills and knowledge in 5 prime areas:

- Remote Sensing & GIS
- Satellite Meteorology & Global Climate
- Satellite Communication

- Basic Space & Atmospheric Science
- Global Navigation Satellite System

1, Religious Ground Road, Obafemi Awolowo University Campus, P.M.Box 019, OAU Post Office, Ile-ife.

Website: arcsstee.org.ng

Position Occupied: **Geographic Information System Specialist Intern**

2019-01

Toshmap Global Multi-Ent

Address: No.2 Mbabi Mbayo Street, Off Road 7, P.O Box 1665, ile-ife, Osun-state.

toshmapglobalmultient630@gmail.com

+2348034061039

Position Occupied: **Intern**

2013-06

Space Club OAU

Students for the Exploration & Development of Space, SEDS-Nigeria.

Address: Space Club Secretariat, Ajose lecture theatre basement, faculty of Agriculture, Obafemi Awolowo University, ile-ife, Osun-State, Nigeria

Affiliated to the African Regional Centre for Space and Technology Education in English ARCSSTE-E

Positions Occupied:

Assistant General Secretary 2018-2019

Affair Secretary 2019-2020



Courses & Certifications

Issued: Oct 2021

Regional Training Workshop on E-Station Installation Operations and Troubleshooting

CSSTE Consortium,

Issued: Nov 2021

Jobberman Soft-Skills Training

Jobberman Nigeria

Issued: Oct 2021

Galactic Problem-Solver

NASA Space App Hackathon

Issued: Oct 2020

Nigeria SE4All remote Mapathon

Nigerian Energy Support Programme

Issued: Nov 2019

ESRI Geographic Information System Company

GIS Basics

Issued: Aug 2021

ESRI Geographic Information System Company

ArcGIS Online Basics

Issued: Nov 2019

ESRI Geographic Information System Company

Getting Started with Spatial Analysis

Issued: Feb 2016

Google

Google Digital Skills For Africa



Interests

- blogging
- Listening to Electronic Music
- Playing Video games
- Yoga Meditation
- Swimming and hiking