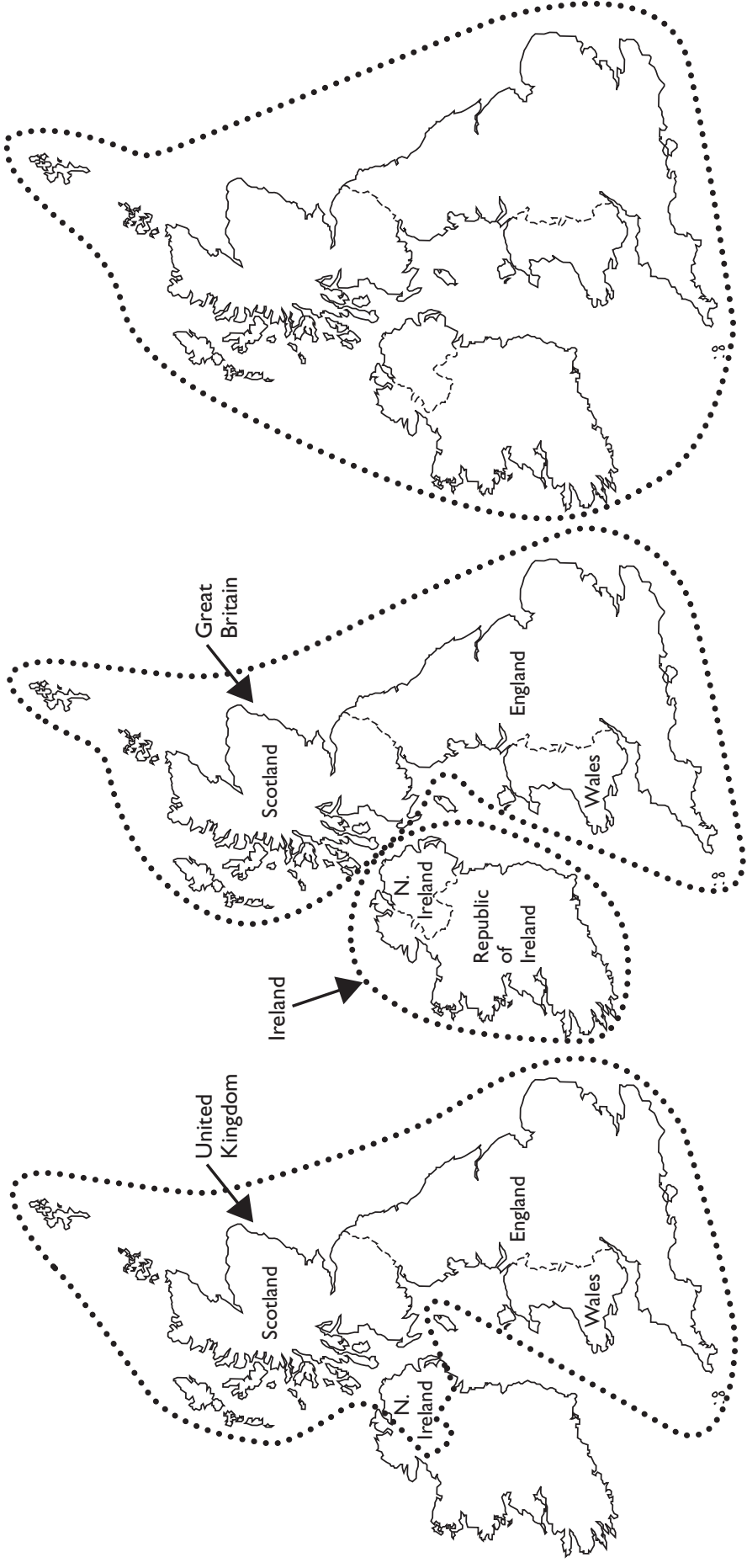


Map 1: UK, Great Britain and British Isles



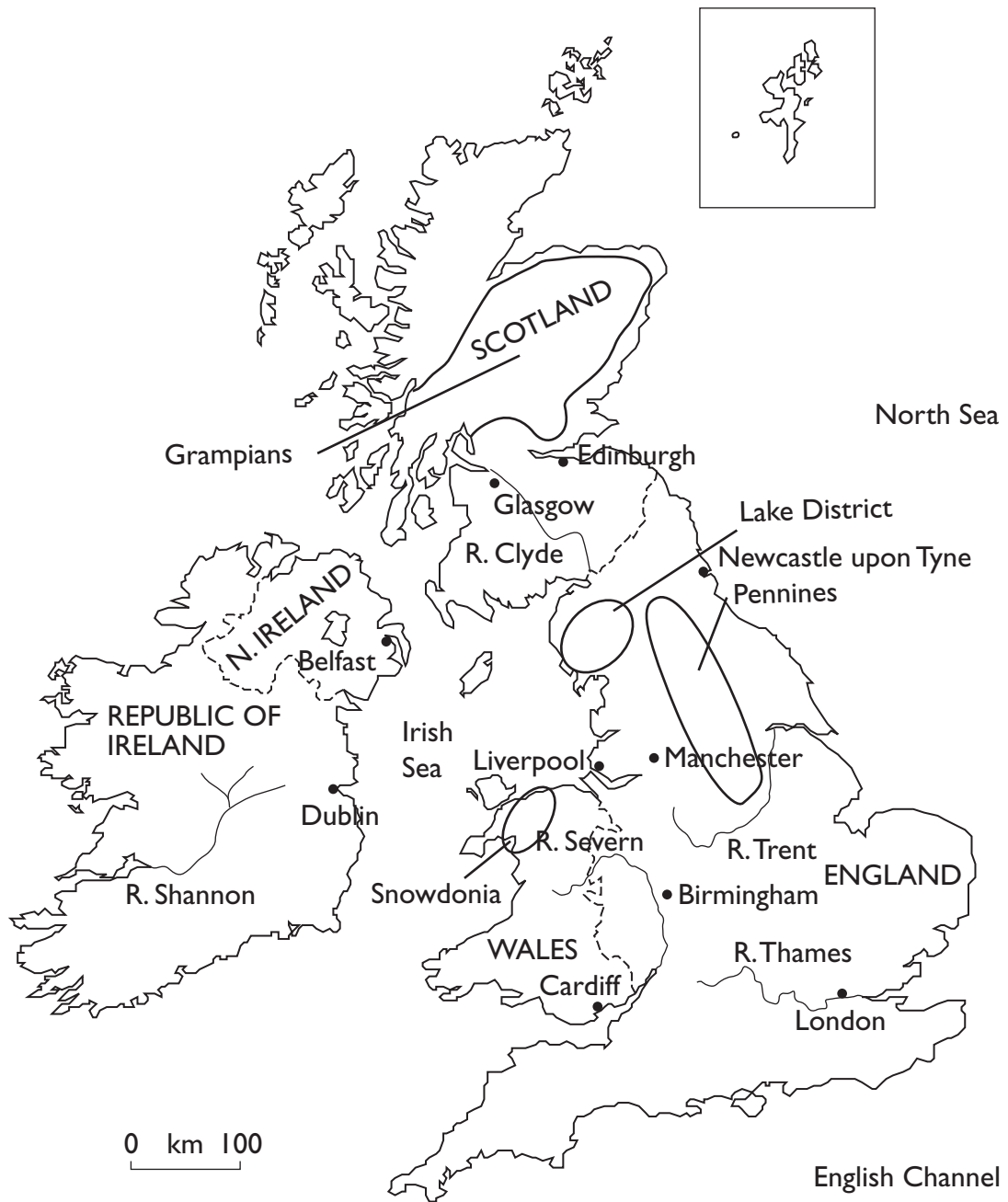
The United Kingdom =
England + Wales + Scotland
+ Northern Ireland

Great Britain = England +
Scotland + Wales

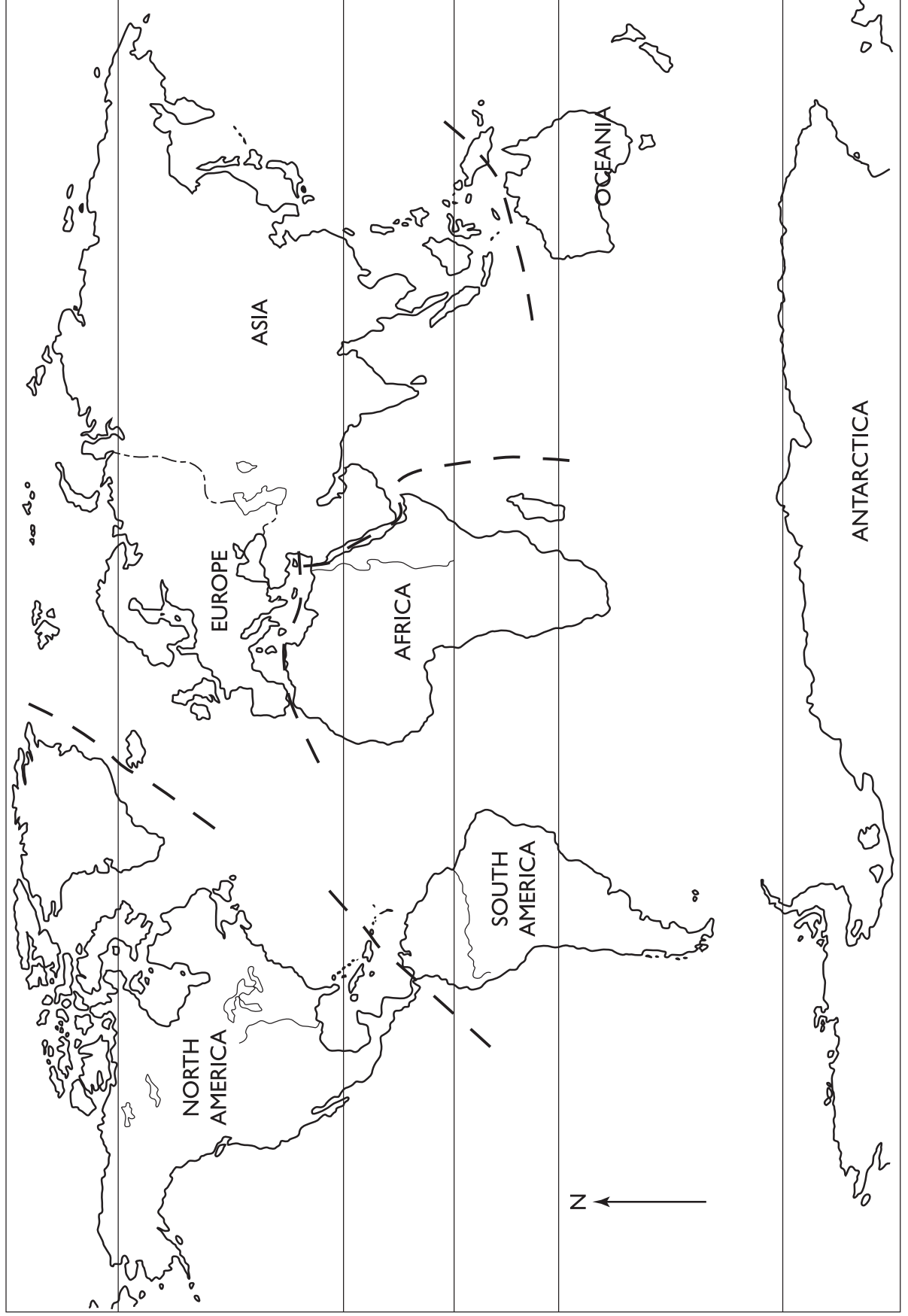
Ireland = Northern Ireland
+ Republic of Ireland

The British Isles =
Great Britain + Ireland
+ Isle of Man

Map 2: British Isles



Map 3: Continents



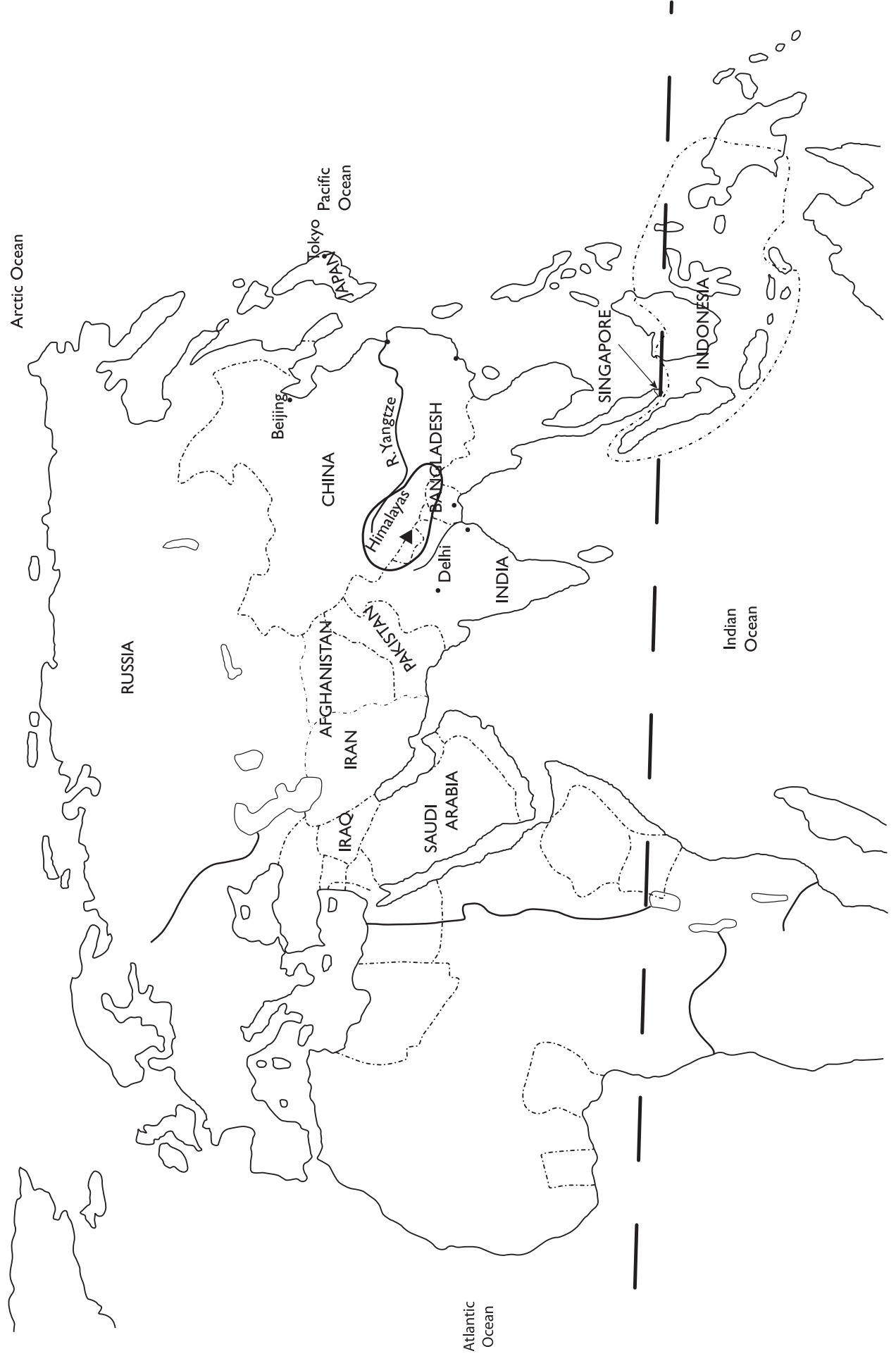
Map 4: Europe: physical geography



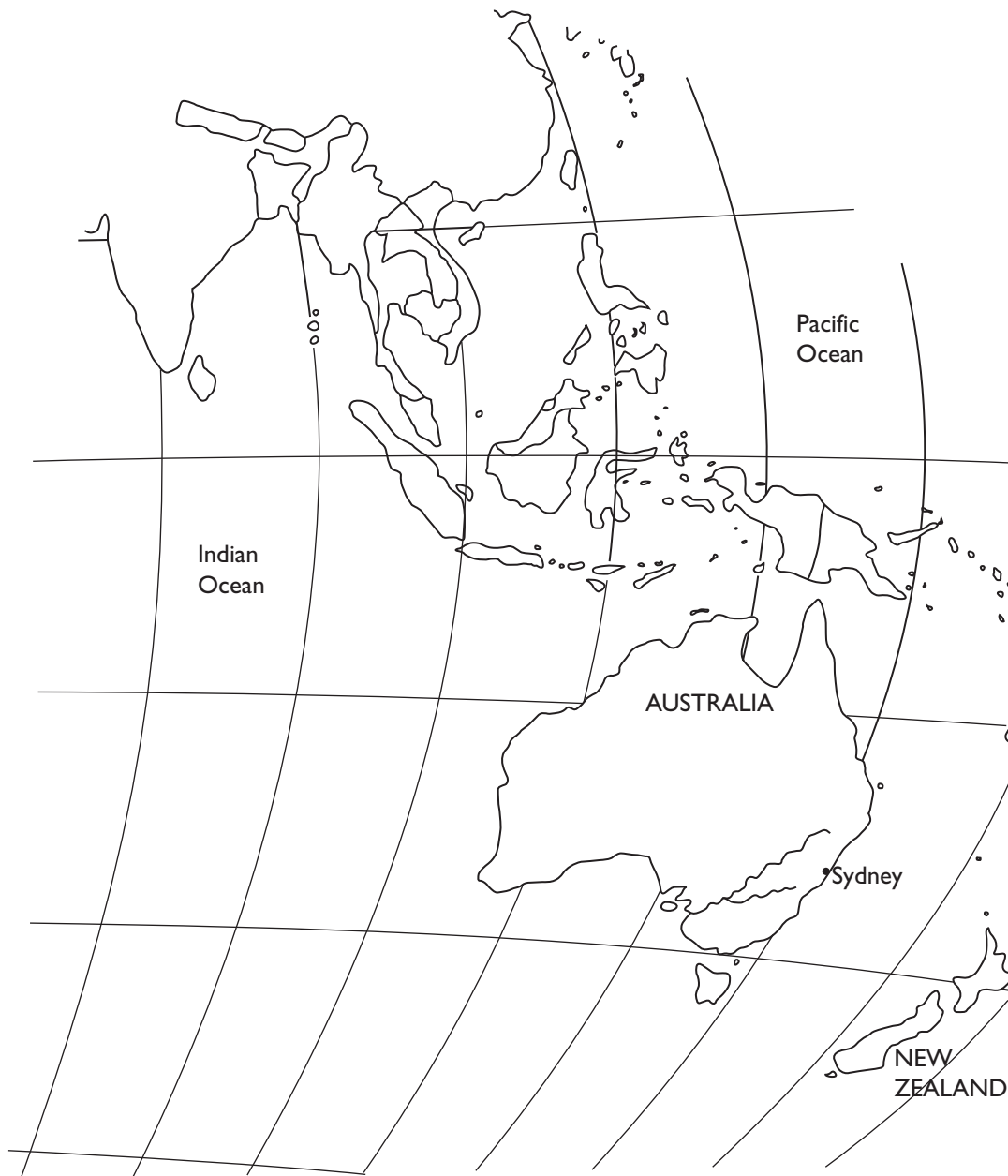
Map 5: The European Union: human geography



Map 6: Asia



Map 7: Oceania



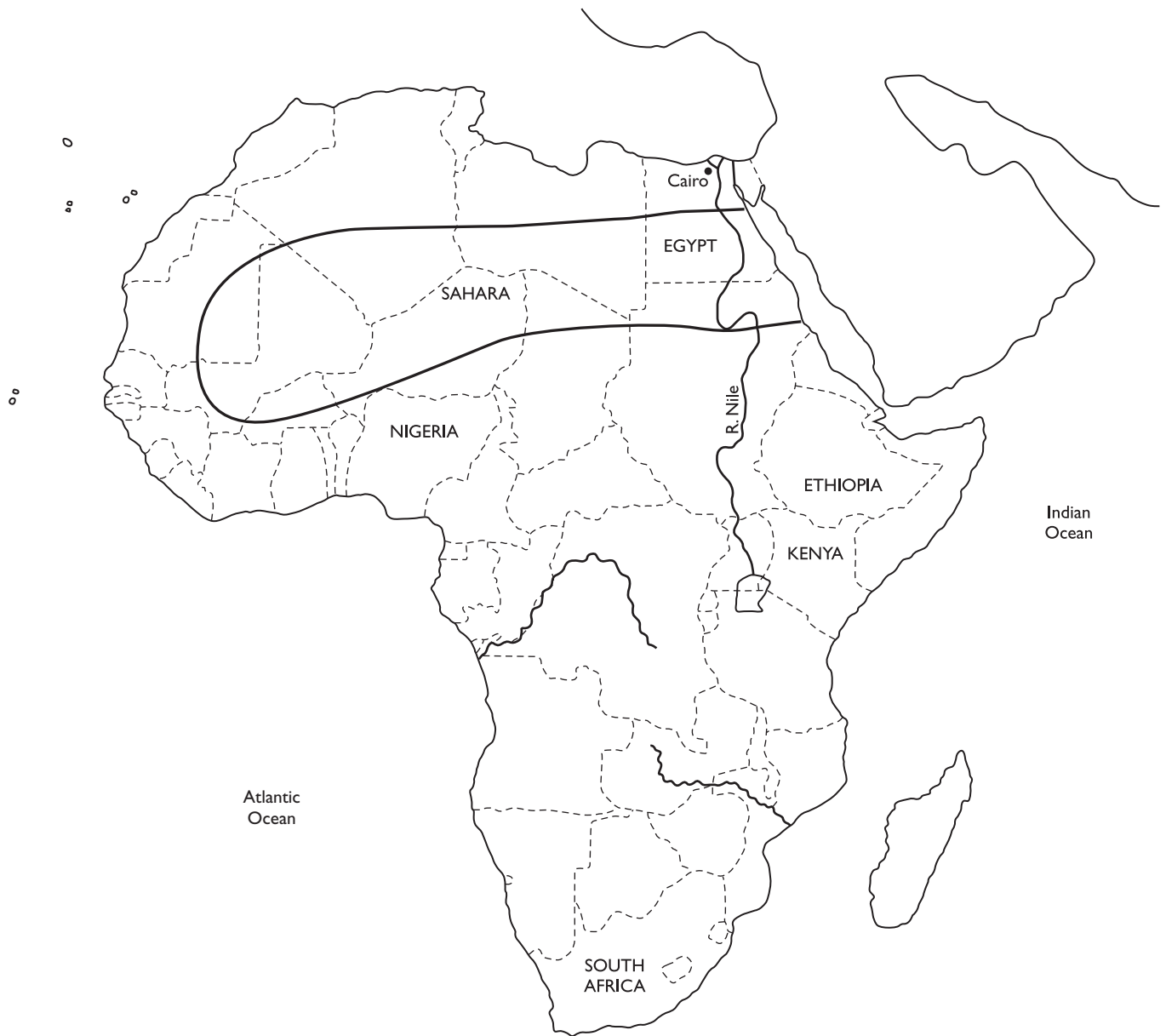
Map 8: North and Central America



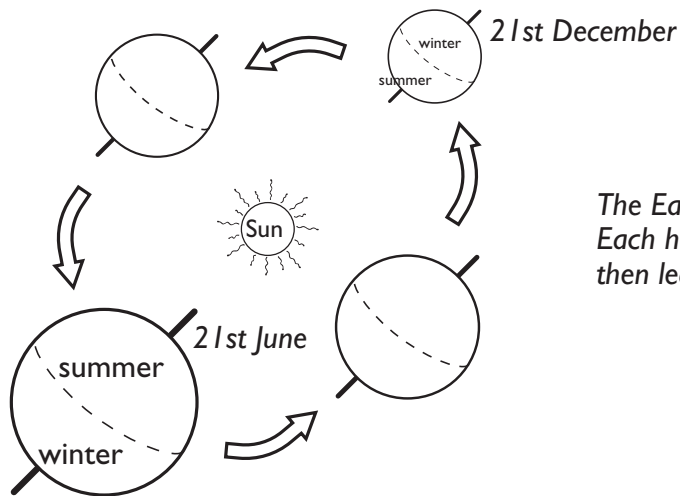
Map 9: South America



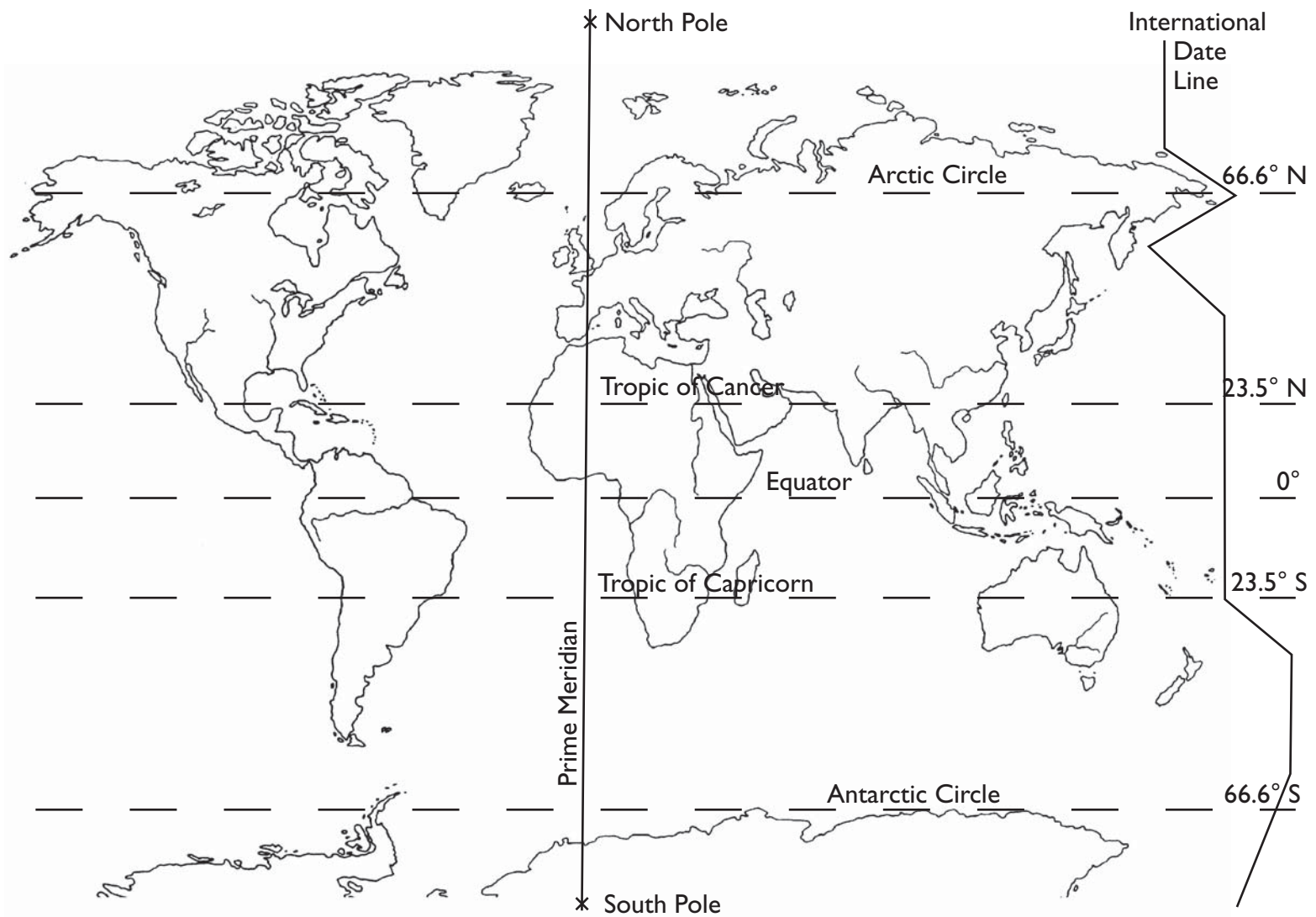
Map 10: Africa



Map 11: General world features



The Earth always tilts in the same direction. Each hemisphere leans towards the Sun, then leans away from it.



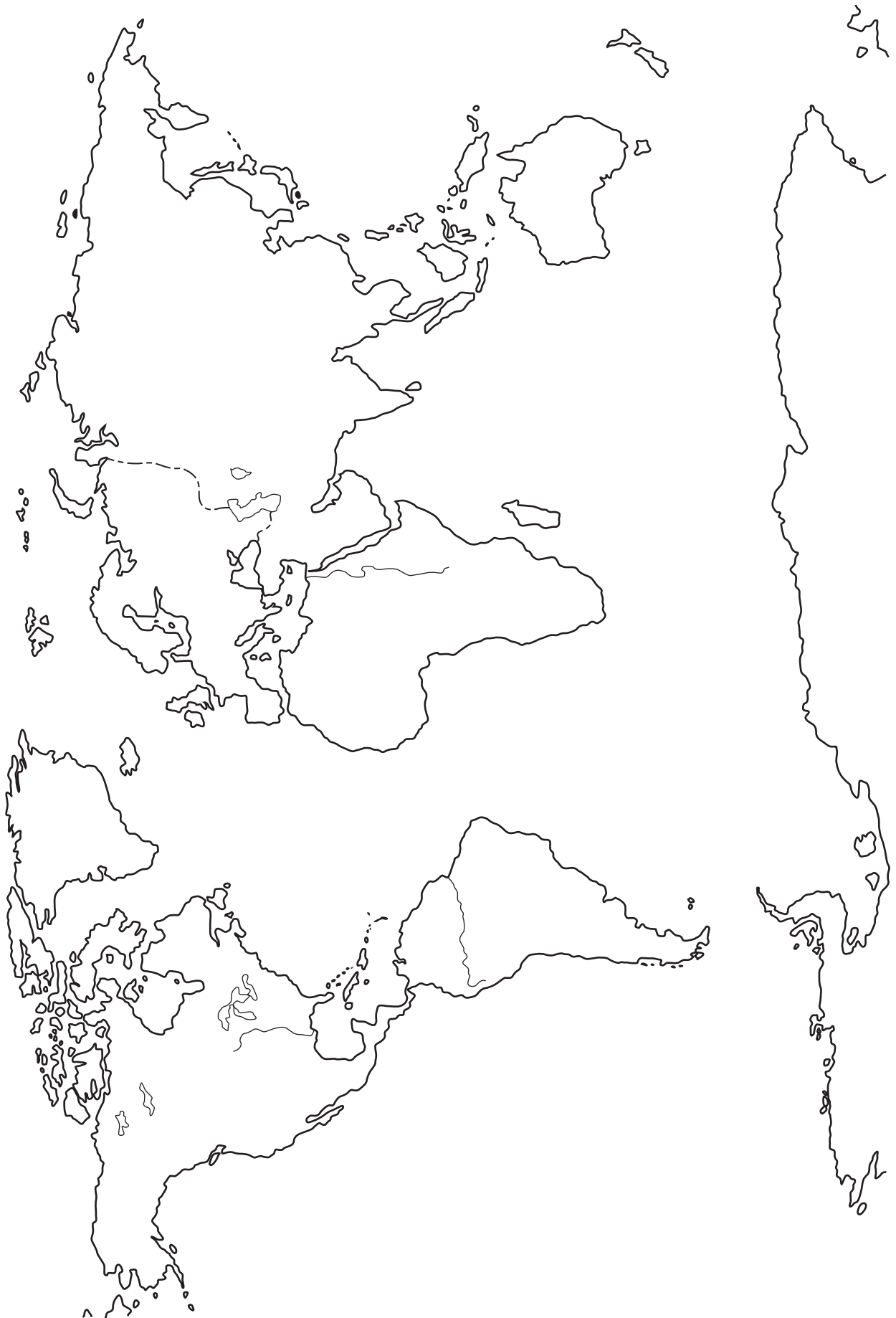


Blank map 1: British Isles





Blank map 2: World





Blank map 3: British Isles – location knowledge



Land features

Grampian Mountains
Lake District

Snowdonia
Pennines

Water features

English Channel
Irish Sea

North Sea
River Clyde

River Severn
River Shannon

River Thames
River Trent

Places

Belfast
Birmingham

Cardiff
Dublin

Edinburgh
Glasgow

London
Manchester

Liverpool
Newcastle

ENGLAND
SCOTLAND
WALES

NORTHERN IRELAND
REPUBLIC OF IRELAND



Blank map 4: Europe – location knowledge



Land features

Alps

Pyrenees

Water features

Arctic Ocean

Atlantic Ocean

English Channel

River Rhine

Places

France (Paris)

Germany (Berlin)

Greece

Irish Republic (Dublin)

Italy (Rome)

Poland (Warsaw)

Spain (Madrid)

Switzerland

Sweden

Ukraine

United Kingdom (London)



Blank map 5: Asia – location knowledge



Land features

Himalayas

Water features

Arctic Ocean

Indian Ocean

Pacific Ocean

River Yangtze

Places

Afghanistan

Bangladesh

China (Beijing)

India (Delhi)

Indonesia

Iran

Iraq

Japan (Tokyo)

Pakistan

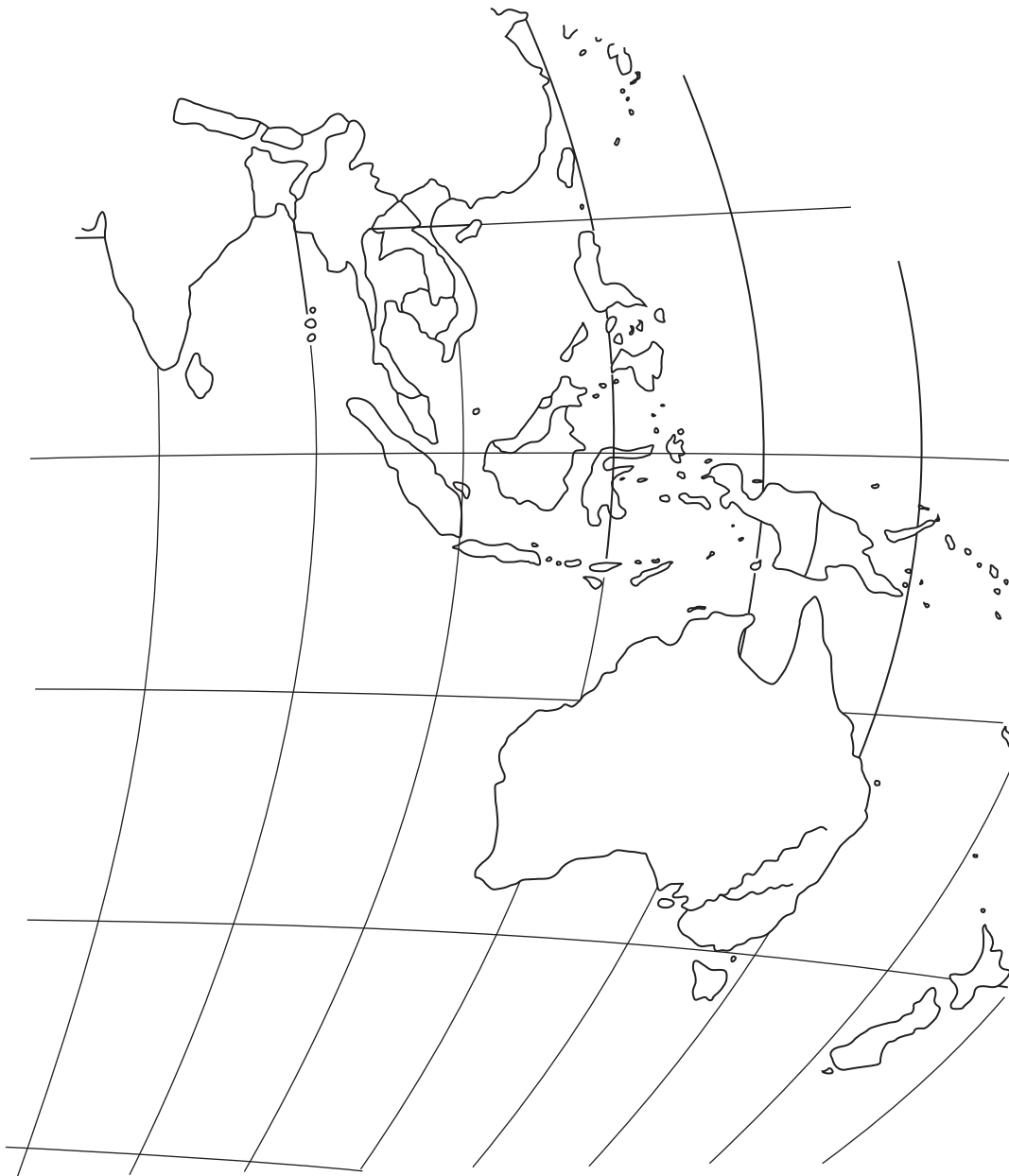
Russia

Saudi Arabia

Singapore



Blank map 6: Oceania – location knowledge



Water features

Indian Ocean
Pacific Ocean

Places

Australia (Sydney)
New Zealand



Blank map 7: North and Central America and the West Indies – location knowledge



Land features

Rocky Mountains

Water features

Mississippi River

Pacific Ocean

Places

Canada

Mexico (Mexico City)

USA (Washington D.C.,
Los Angeles, New York)



Blank map 8: South America – location knowledge



Land features

Andes

Water features

Amazon River

Atlantic Ocean

Pacific Ocean

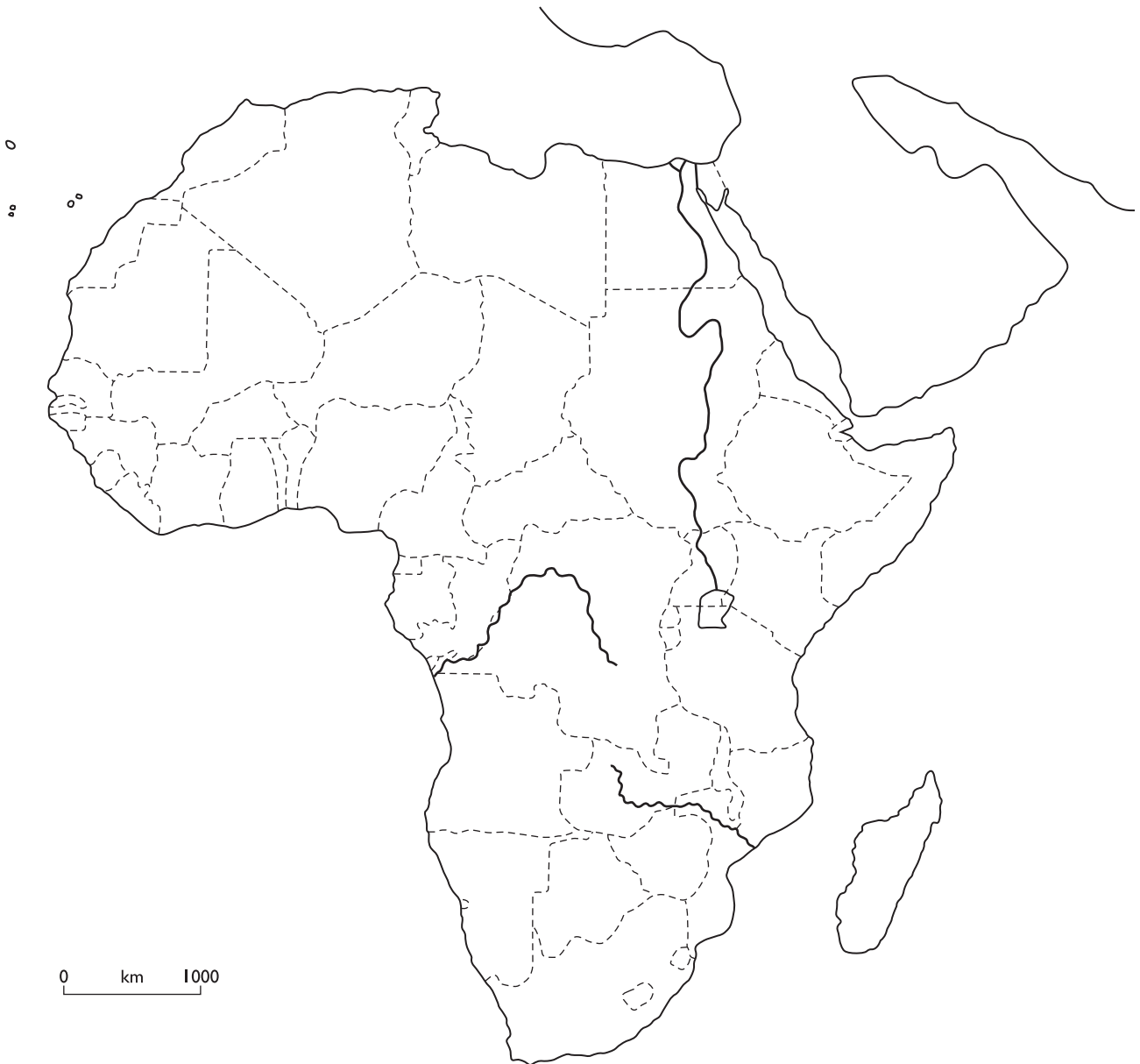
Places

Brazil (Rio de Janeiro)

Chile



Blank map 9: Africa – location knowledge



Land features

Sahara Desert

Water features

Atlantic Ocean

Indian Ocean

River Nile

Places

Egypt (Cairo)

Ethiopia

Kenya

Nigeria

South Africa



Blank map 10: World: general world features



North and South Poles
Prime Meridian
Tropic of Cancer
Tropic of Capricorn

Antarctic Circle
Arctic Circle
Equator
International Date Line