



low promise breakdown dig

?

The Tannin Crawl





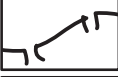

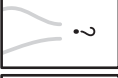



# Manilla Thrilla Cave

25 ft

Location: 32.93076, -107.23296. Access entrance by 20ft rappel over cliff.  
Surveyed by: Alex Fischer, Pete Johnson. 2023.  
Cartography: Christian DeCelle, Alex Fischer.

*Length:* 185 ft  
*Depth:* 68 ft

## Legend

	wall		debris
	underlying wall		sand
	blocks, breakdown		pebbles
	possible continuation		flowstone
	rock border		dripline