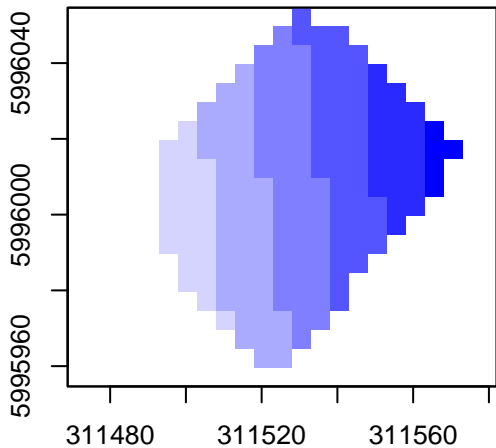
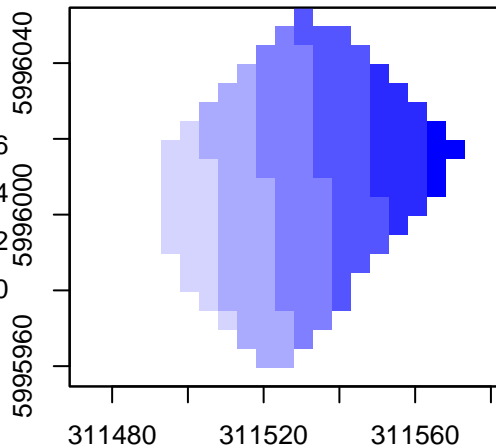


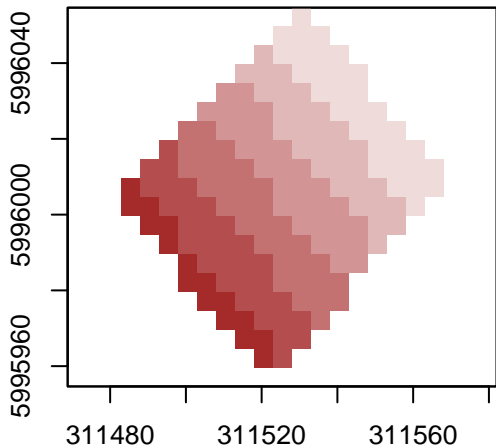
**ru Soil moisture content [%]**



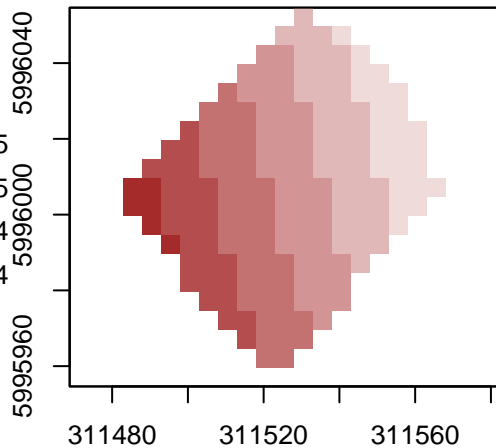
**ru Soil moisture content [mm]**



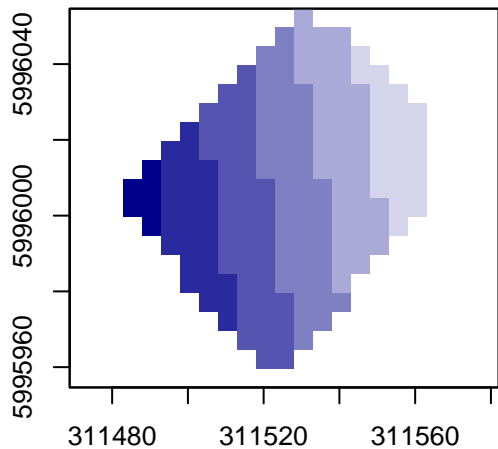
**ru Field Capacity [mm]**



**ru Permanent Wilting Point [mm]**



ru Irrigation Need [mm]



ru Water left until MAD [mm]

