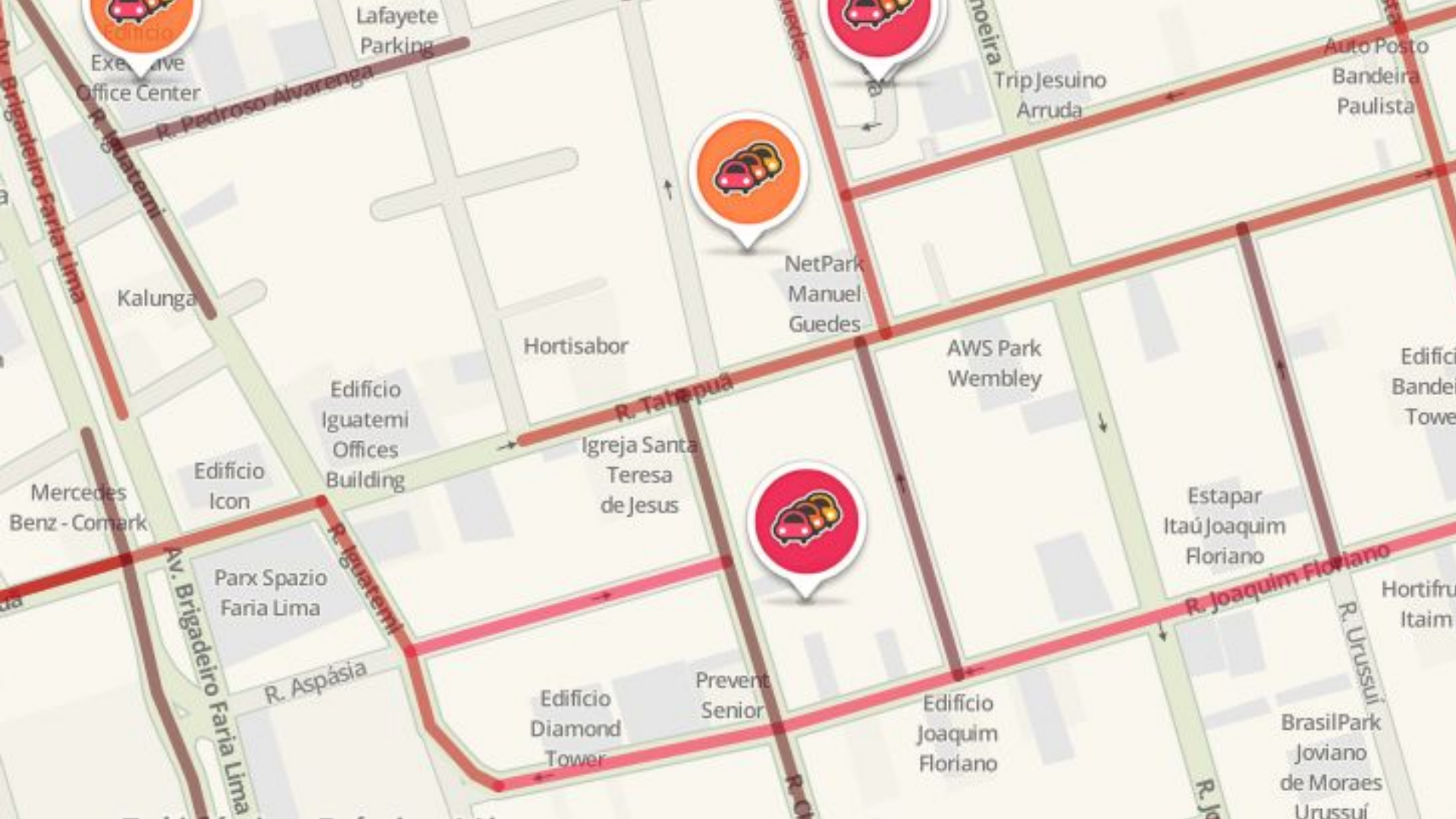


Module 1 - Video 1.2

From Waze map to data





Edificio
Executive
Office Center

Lafayette
Parking

R. Pedroso Alvarenga

Av. Brigadeiro Faria Lima

Kalunga

Hortisabor

NetPark
Manuel
Guedes

Trip Jesuino
Arruda

Auto Posto
Bandeira
Paulista

Edificio
Iguatemi
Offices
Building

Edificio
Icon

Mercedes
Benz - Comark

Parx Spazio
Faria Lima

R. Aspasia

Igreja Santa
Teresa de Jesus

R. Talapua

AWS Park
Wembley

Edificio
Bandeira
Tower

Estapar
Itaú Joaquim
Floriano

R. Joaquim Floriano

Hortifru
Itaim

Edificio
Diamond
Tower

Prevent
Senior

Edificio
Joaquim
Floriano

BrasilPark
Joviano
de Moraes
Urussuí

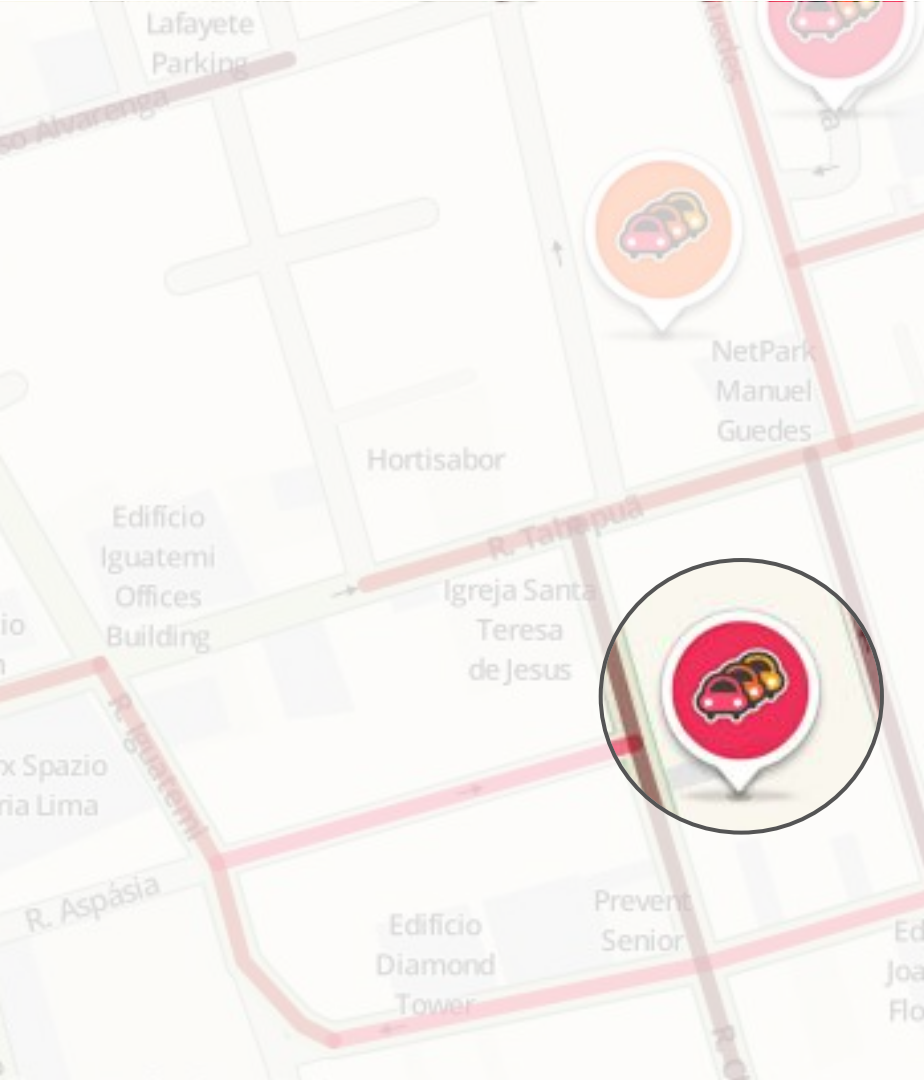
R. Urussui

R. Jd

A map of a city area with various streets and landmarks. Two white boxes with blue borders are overlaid on the map. The first box, labeled 'JAMS', has three blue lines pointing to specific locations: one on R. Guatemini, one on R. Talapua, and one on R. Igutemi. The second box, labeled 'ALERTS', has two blue lines pointing to red circular icons with a car icon, one on R. Talapua and one on R. Joaquim Floriano. The map shows streets like R. Pedroso Alvarenga, R. Guatemini, R. Talapua, R. Joaquim Floriano, and R. Urussui. Landmarks include Edifício Igutemi, Igreja Santa Teresa de Jesus, Edifício Icon, Parx Spazio Faria Lima, Edifício Diamond Tower, Prevent Senior, Edifício Joaquim Floriano, AWS Park Wembley, and Estapar Itaú Joaquim Floriano.

JAMS

ALERTS



Map to alerts

Time

2018/09/20, 23h55

Address

R. Claudomiro Amazonas, São Paulo, Brasil

Type

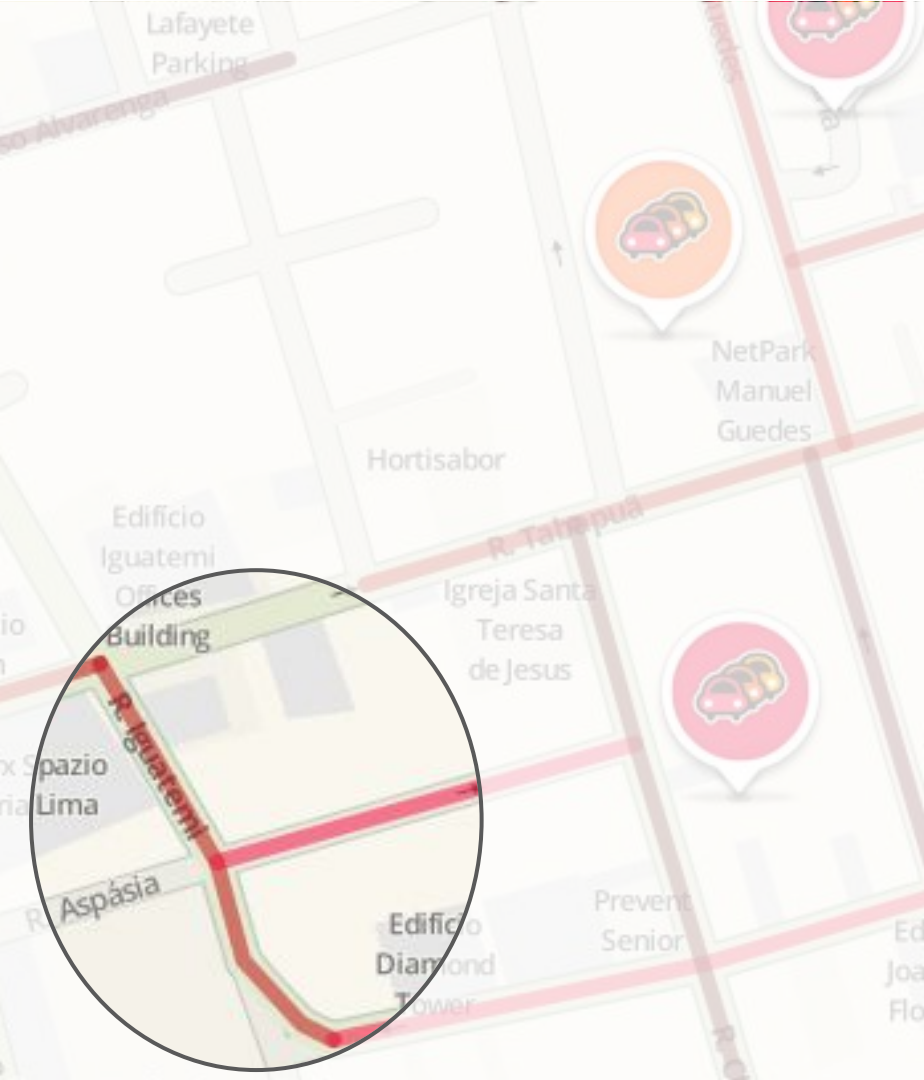
Jam: stand-still traffic

Location

Latitude: -23.585318

Longitude: -46.679824

...



Map to jams

Time

2018/09/20, 23h55

Address

R. Iguatemi, São Paulo, Brasil

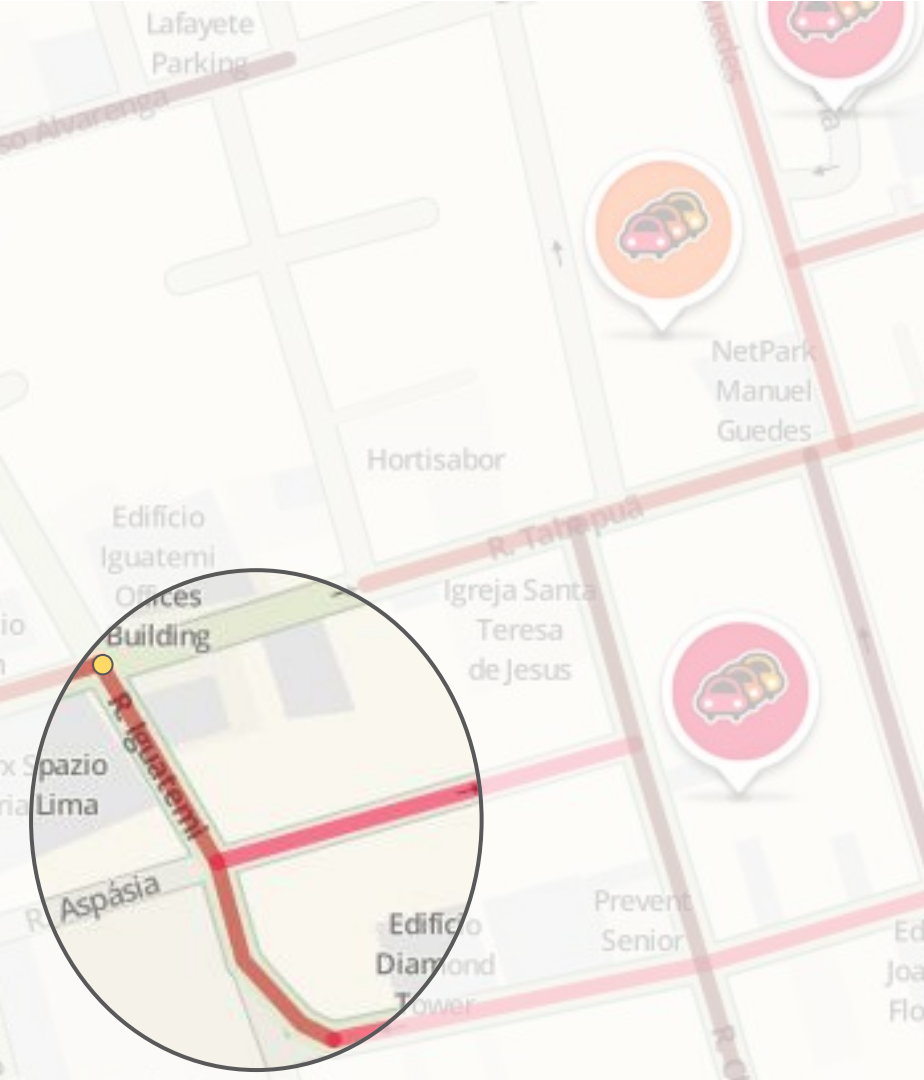
Speed

4.33 km/h

Location

Latitude

Longitude



Map to jams

Time

2018/09/20, 23h55

Address

R. Iguatemi, São Paulo, Brasil

Speed

4.33 km/h

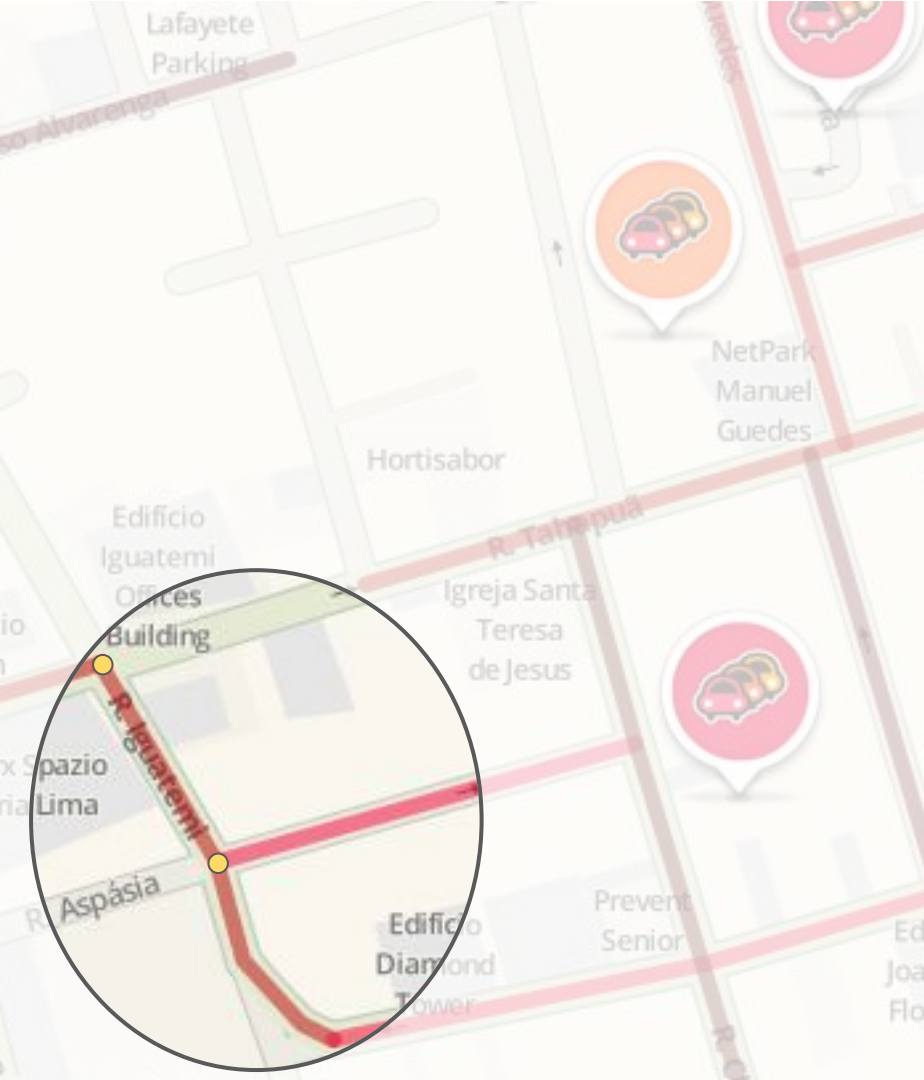
Location

Latitude

-23.584837

Longitude

-46.682061



Map to jams

Time

2018/09/20, 23h55

Address

R. Iguatemi, São Paulo, Brasil

Speed

4.33 km/h

Location

Latitude

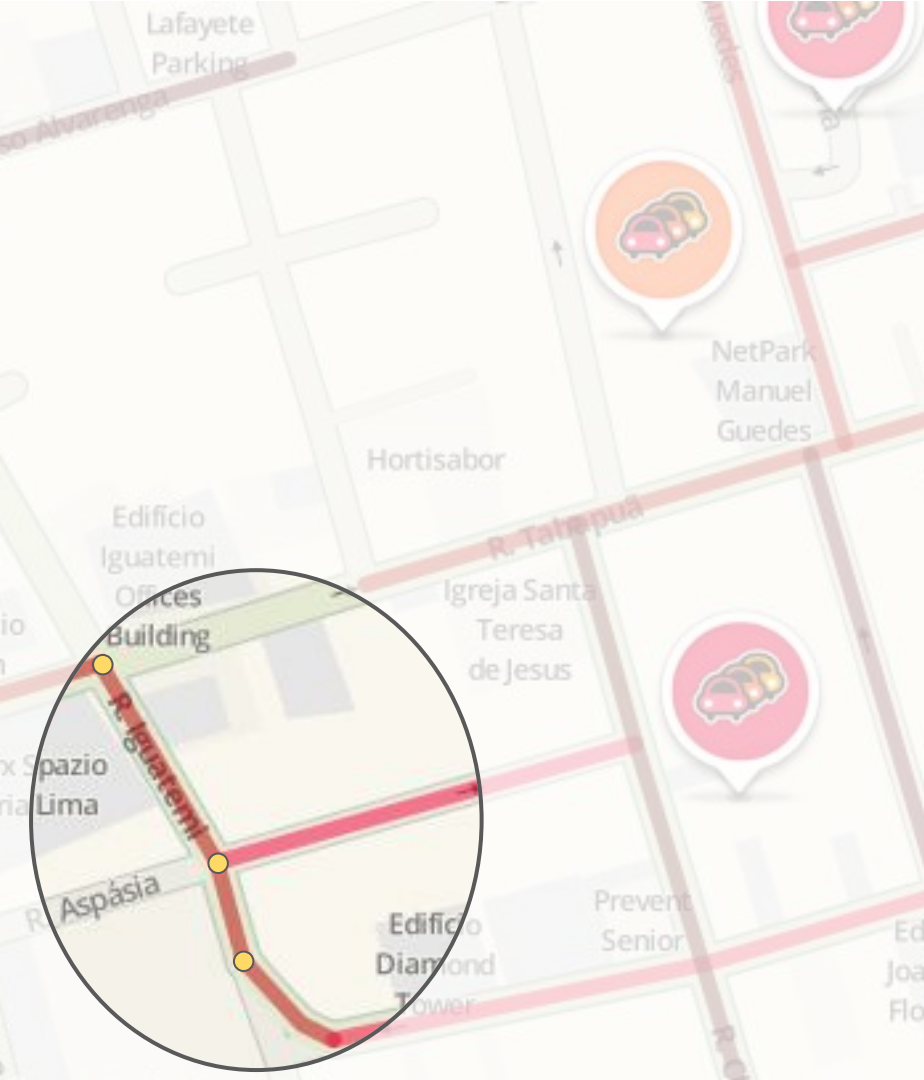
-23.584837

-23.585574

Longitude

-46.682061

-46.681589



Map to jams

Time

2018/09/20, 23h55

Address

R. Iguatemi, São Paulo, Brasil

Speed

4.33 km/h

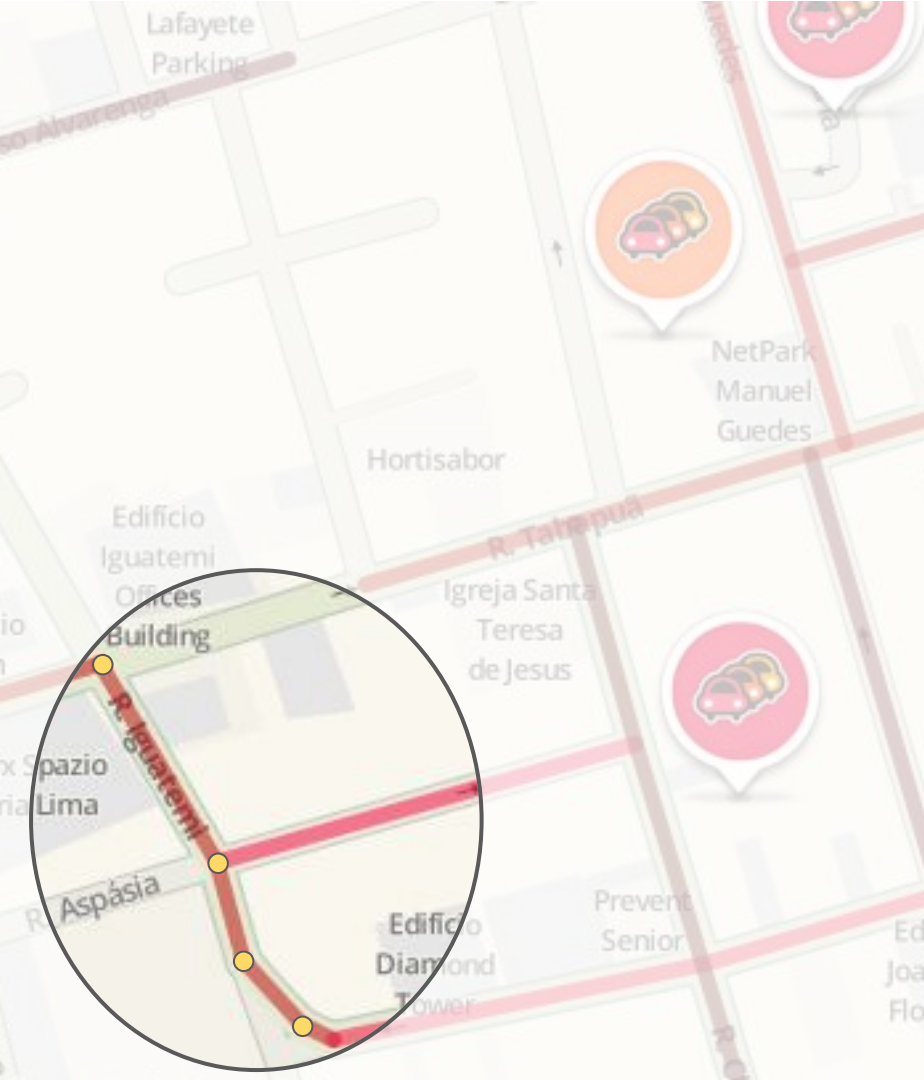
Location

Latitude

-23.584837
-23.585574
-23.585937

Longitude

-46.682061
-46.681589
-46.681475



Map to jams

Time

2018/09/20, 23h55

Address

R. Iguatemi, São Paulo, Brasil

Speed

4.33 km/h

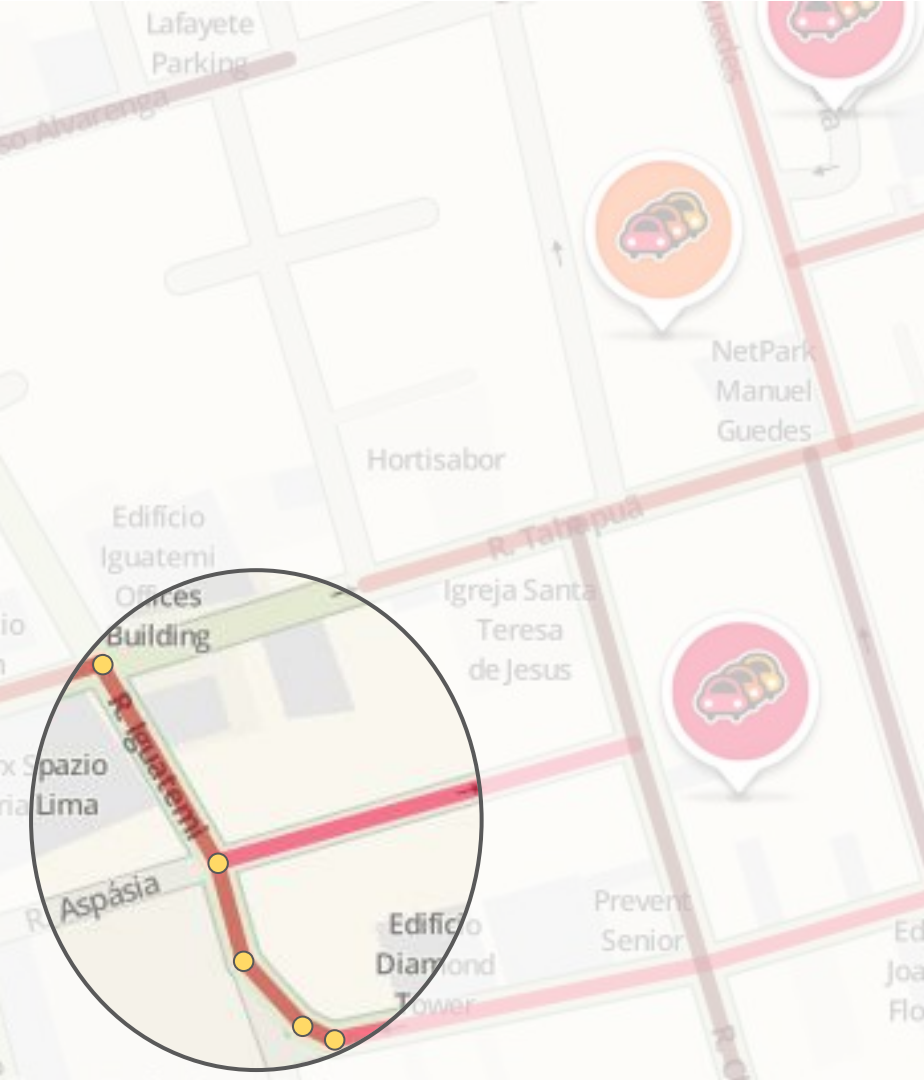
Location

Latitude

-23.584837
-23.585574
-23.585937
-23.586171

Longitude

-46.682061
-46.681589
-46.681475
-46.681242



Map to jams

Time

2018/09/20, 23h55

Address

R. Iguatemi, São Paulo, Brasil

Speed

4.33 km/h

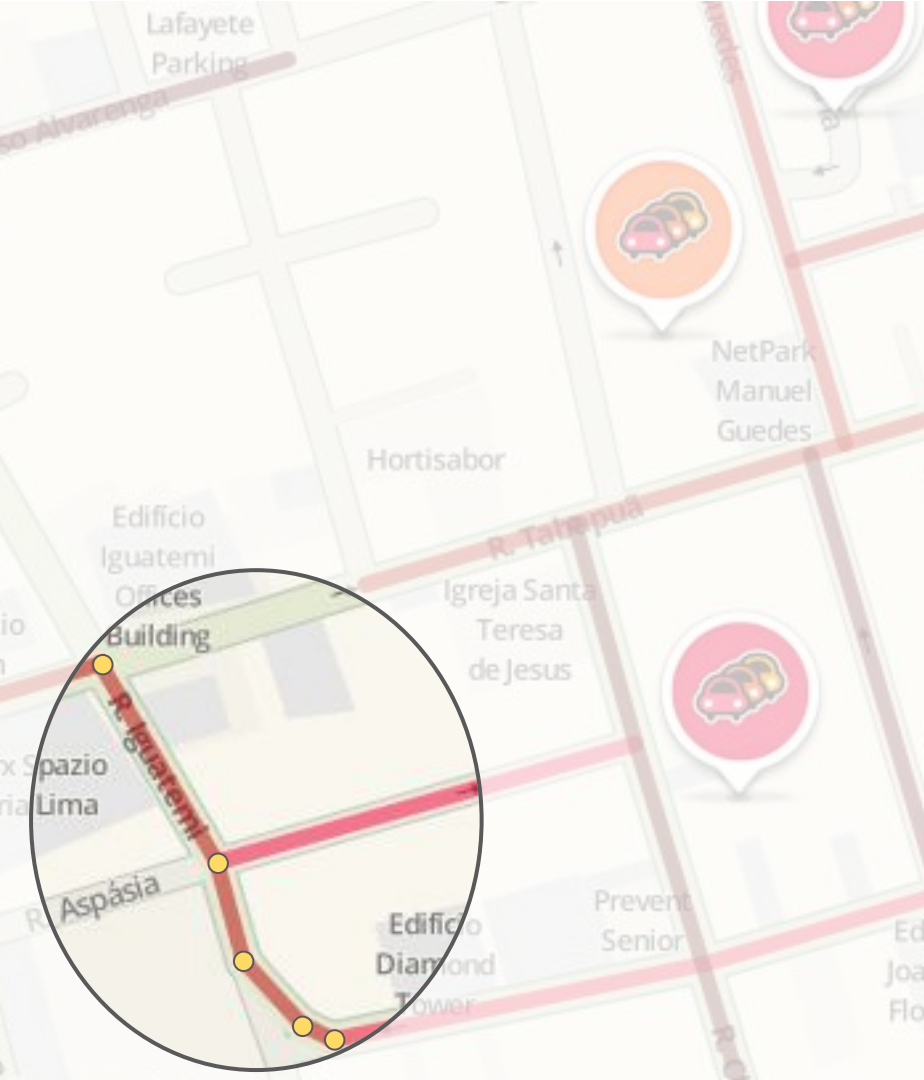
Location

Latitude

-23.584837
-23.585574
-23.585937
-23.586171
-23.586229

Longitude

-46.682061
-46.681589
-46.681475
-46.681242
-46.681111



Map to **irregularity**

Time

2018/09/20, 23h55

Address

R. Iguatemi, São Paulo, Brasil

Speed

4.33 km/h

Location

Latitude

-23.584837
-23.585574
-23.585937
-23.586171
-23.586229

Longitude

-46.682061
-46.681589
-46.681475
-46.681242
-46.681111

In the next video...

JSON

XML

See you in the
next video!

