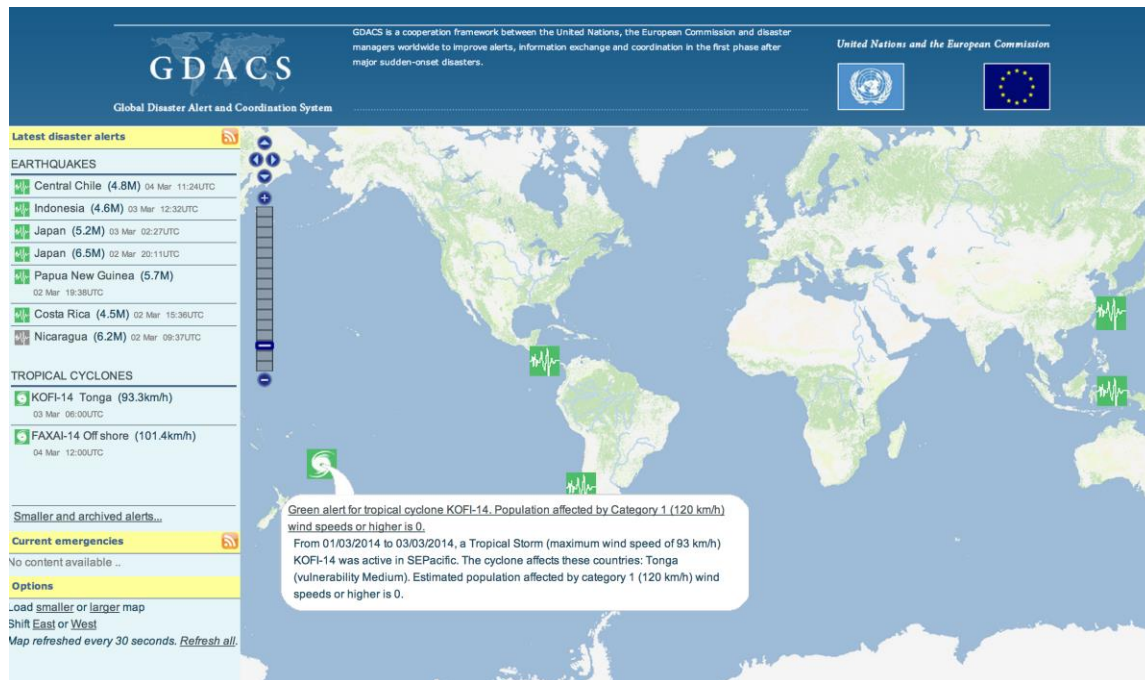


Red Cross: Contextual Data Layers

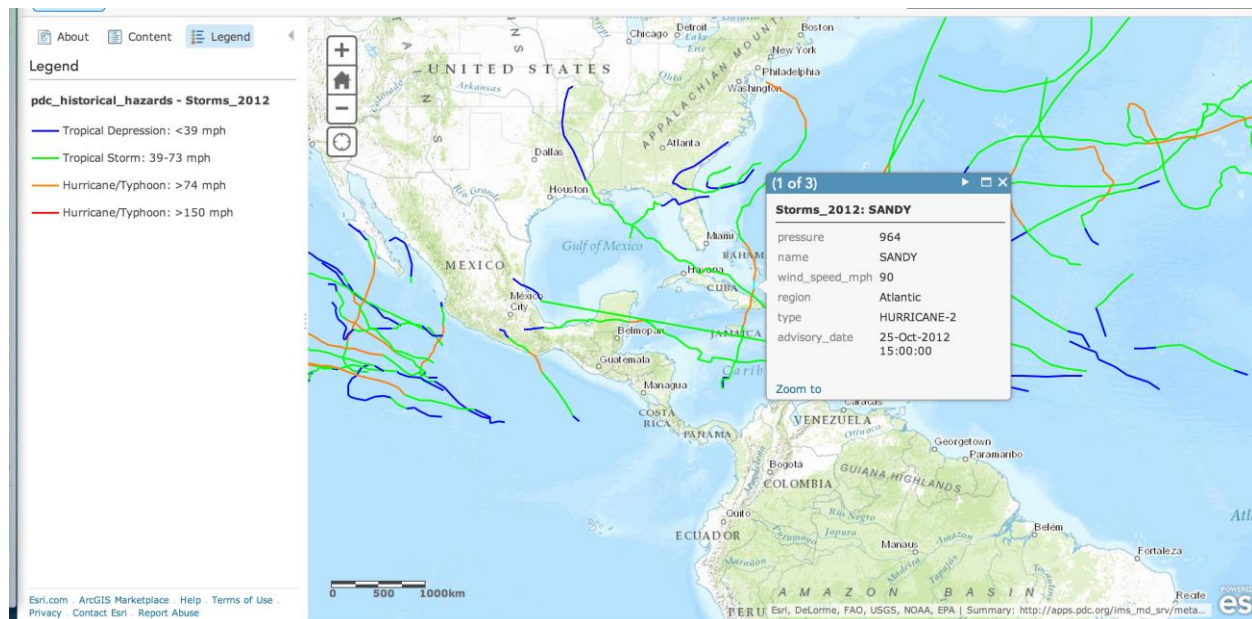
Real Time – Global Data Alert and Coordination System

www.gdacs.org/



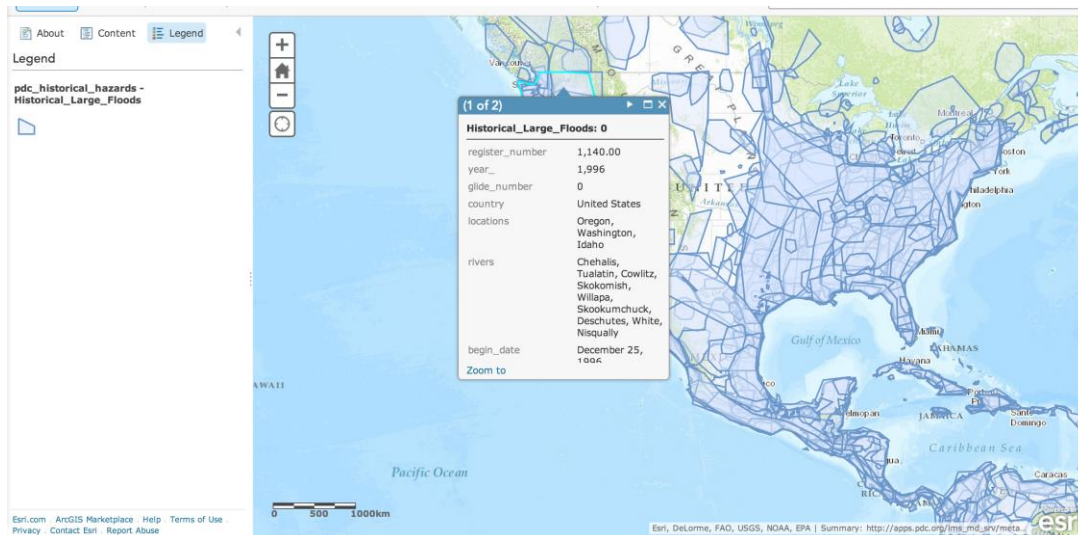
Storms

http://agsc.pdc.org/arcgis/rest/services/global/pdc_historical_hazards/MapServer/20



Floods (Note: this layer has not been styled)

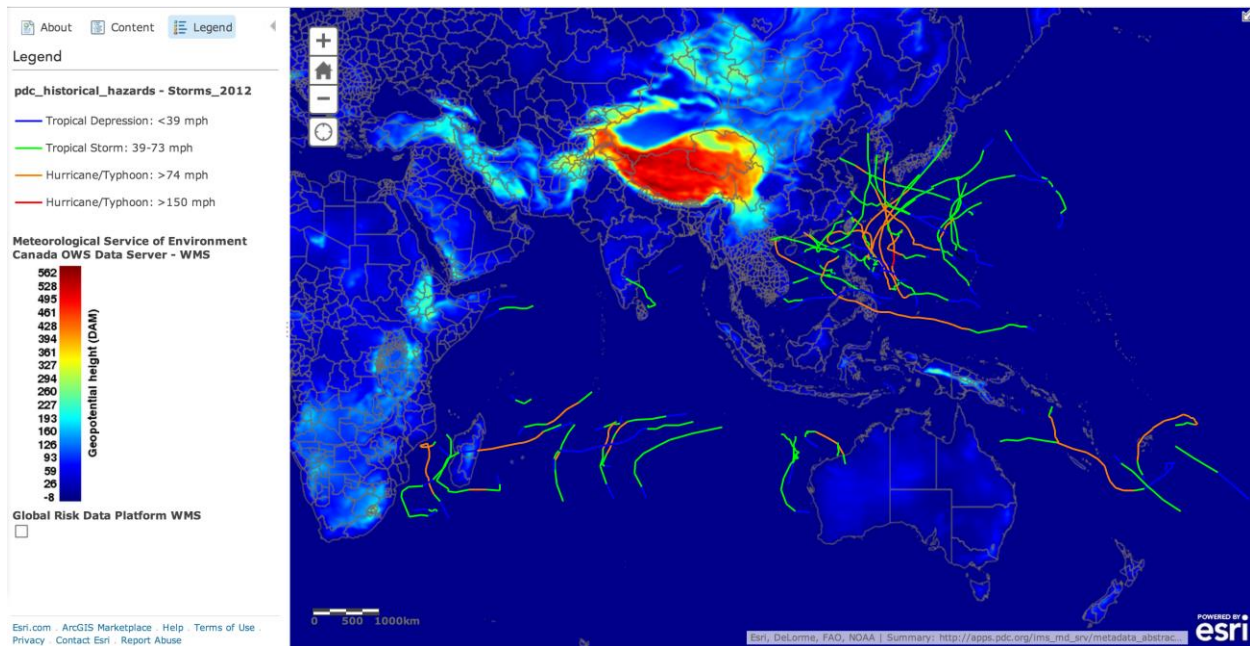
http://agsc.pdc.org/arcgis/rest/services/global/pdc_historical_hazards/MapServer/22



Realtime

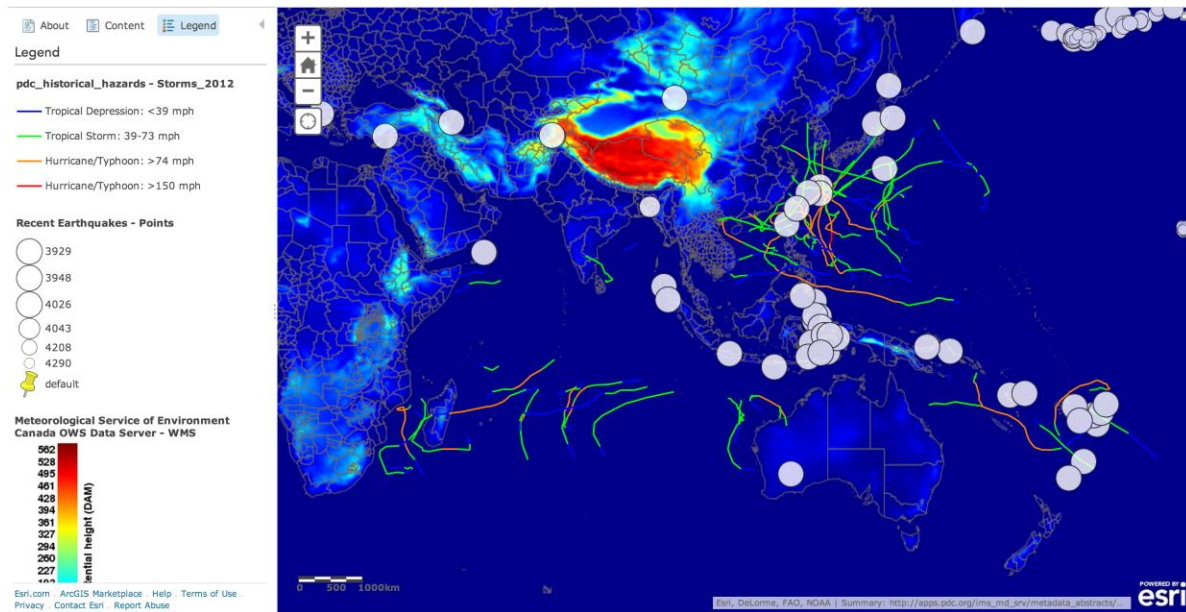
Weather

<http://www.ec.gc.ca/meteo-weather/default.asp?lang=En&n=C0D9B3D8-1#wms>



Global Risk Data Platform

<http://preview.grid.unep.ch:8080/geoserver/ows?>



World Weather

<http://geo.weatheroffice.gc.ca/geomet/?>

Population

http://www.clas.ufl.edu/users/atatem/index_files/AsiaData.htm

Sea-level rise

<http://lacrmt.sahanafoundation.org:8080/geoserver/wms?LAYERS=lacrmt%3Ainund2>