

ROAD ACCIDENT DASHBOARD

TOTAL CASUALTIES **417883**

FATAL CASUALTIES

7135



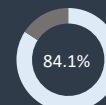
SERIOUS CASUALTIES

59312



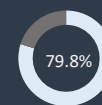
SLIGHT CASUALTIES

351436



HIGHEST CASUALTIES

car - 333485



TOTAL CASUALTIES BY VEHICLE TYPE

333485

12798

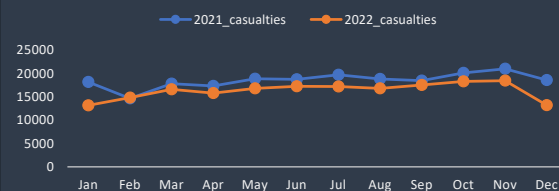
33472

33672

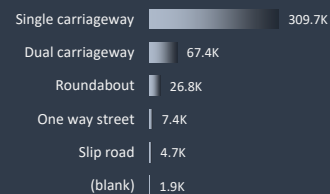
1032

3424

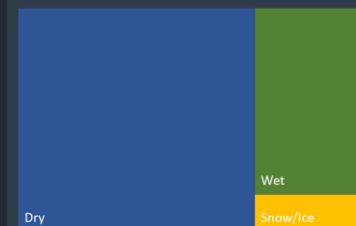
MONTHLY CASUALTIES COMPARISON: 2021 VS 2022



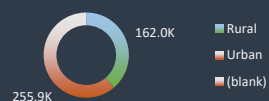
ROAD TYPE CASUALTIES OVERVIEW



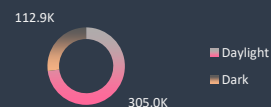
ROAD SURFACE CASUALTIES OVERVIEW



CASUALTIES BY LOCATION



CASUALTIES BY LIGHT CONDITION

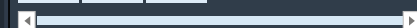


Accident Date

All Periods

YEARS

2021 2022 2023



Urban...

Rural

Urban

(blank)



Sum of Number_of_Casualties
417883

Row Labels	Sum of Number_of_Casualties
Fatal	7135
Serious	59312
Slight	351436
Grand Total	417883

Row Labels	Sum of Number_of_Casualties
Agricultural vehicle	1032
Cars	333485
Bus	12798
Van	33472
Bike	33672
Others	3424
Grand Total	417883

Row Labels	Sum of Number_of_Casualties
(blank)	1.9K
Slip road	4.7K
One way street	7.4K
Roundabout	26.8K
Dual carriageway	67.4K
Single carriageway	309.7K
Grand Total	417883

Year 2021

Row Labels	Sum of Number_of_Casualties
Jan	18173
Feb	14648
Mar	17815
Apr	17335
May	18852
Jun	18728
Jul	19682
Aug	18797
Sep	18456
Oct	20109
Nov	20975
Dec	18576
Grand Total	222146

Row Labels	Sum of Number_of_Casualties
Dry	279445
(blank)	396
Wet	115261
Snow/Ice	22781
Grand Total	417883

Year 2022

Row Labels	Sum of Number_of_Casualties
Jan	13163
Feb	14804
Mar	16575
Apr	15767
May	16775
Jun	17230
Jul	17201
Aug	16796
Sep	17500
Oct	18287
Nov	18439
Dec	13200
Grand Total	195737

Row Labels	Sum of Number_of_Casualties
Rural	162.0K
Urban	255.9K
(blank)	
Grand Total	417.9K

Row Labels	Sum of Number_of_Casualties
Daylight	305.0K
Dark	112.9K
Grand Total	417.9K