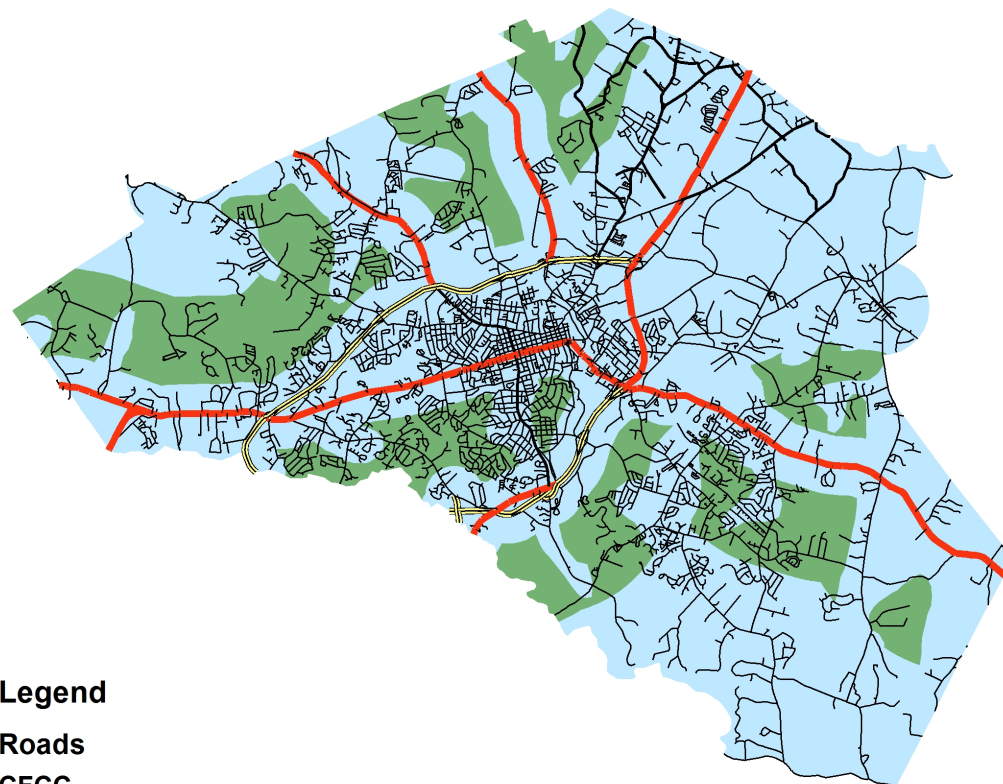







Location for New Training Center



Legend

Roads

CFCC

-  Expressway
-  Highway
-  Major Roads
-  Minor Roads
-  Appropriate Location

0 1.25 2.5 5 Miles



Anayely Moreno
10/23/2017

Source: US EPA, USGS, US Census Bureau

The map shows the suitable areas for the location of a new training center. The polygon overlay method allows us to find the areas that meet the given requirements: environmentally clean, easily accessed but quiet, appropriate soil, and appropriate area.