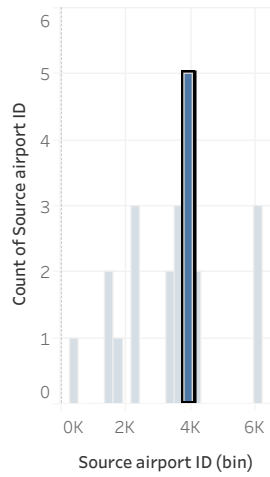


number of airports



Sheet 5

Active	Airline ID	Name
N	1026	All
	1370	Blu
	2001	De
	2634	Gu
	2851	Inc
	2852	Inc
	3918	Pa
	13905	Sk
	16738	NE
Y	218	Air
	241	Air
	569	Air
	2575	Go
	2850	Inc
	2853	Inc

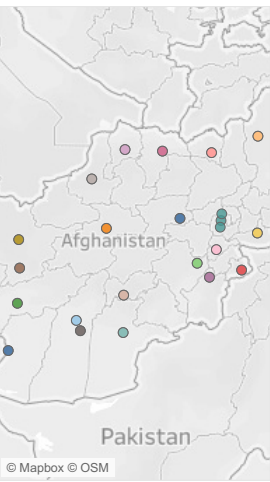
airport at higher

Name (airp..	Name (airp..	City	ICAO (airpo..
Zaranj Airp..	Zaranj Airp..	Zaranj	OAZJ
Tarin Kowt ..	Tarin Kowt ..	Tarin Kowt	OATN
Shindand Ai..	Shindand Ai..	Shindand	OASD
Shebergha..	Shebergha..	Sheberghan	OASG
Sharana Air..	Sharana Air..	Sharona	OASA
Shank Air B..	Shank Air B..	Shank	OASH
Mazar I Sha..	Mazar I Sha..	Mazar-i-sha..	OAMS
Maimana Ai..	Maimana Ai..	Maimama	OAMN
Konduz Air..	Konduz Air..	Kunduz	OAUZ
Khost Airpo..	Khost Airpo..	Khost	OAKS
Kandahar A..	Kandahar A..	Kandahar	OAKN
Jalalabad A..	Jalalabad A..	Jalalabad	OAJL
Herat Airpo..	Herat Airpo..	Herat	OAHR
Hamid Karz..	Hamid Karz..	Kabul	OAKB
Ghazni Airp..	Ghazni Airp..	Ghazni	OAGN
Fayzabad A..	Fayzabad A..	Faizabad	OAFZ
Farah Airpo..	Farah Airpo..	Farah	OAFR
Chakcharan..	Chakcharan..	Chaghcharan	OACC
Camp Basti..	Camp Basti..	Camp Basti..	OAZI
Bost Airport	Bost Airport	Lashkar Gah	OABT
Bamiyan Ai..	Bamiyan Ai..	Bamyan	OABN
Bagram Air ..	Bagram Air ..	Kabul	OAIX

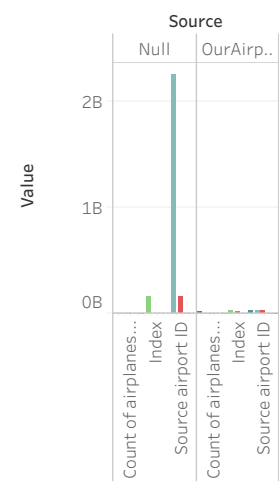
Country (airports.csv)

Afghanistan
City
Bamyan
Camp Bastion
Chaghcharan
Faizabad
Farah
Ghazni
Herat
Jalalabad
Country (airports.csv)
Afghanistan
Country (airports.csv)
Afghanistan
ICAO (airports.csv)
0W18
1A20
2FD7
2XS8
5A8
Limit
Top 10 by
COUNT([airports.csv])
Country
India
Measure Names
Altitude
Count of airlines.csv
Count of airplanes.csv
Count of airports.csv
Count of routes.csv
Destination airport ID
Index
Index (Airplanes.Csv)

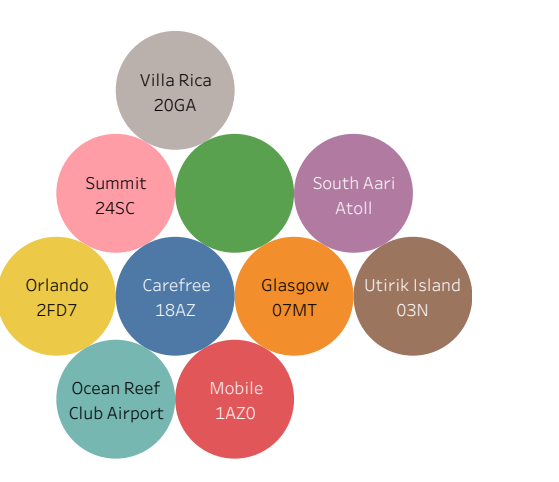
Sheet 1



Sheet 6



Sheet 4



Country (airports.csv)

Afghanistan
City
Bamyan
Camp Bastion
Chaghcharan
Faizabad
Farah
Ghazni
Herat
Jalalabad
Country (airports.csv)
Afghanistan
Country (airports.csv)
Afghanistan
ICAO (airports.csv)
0W18
1A20
2FD7
2XS8
5A8
Limit
Top 10 by
COUNT([airports.csv])
Country
India
Measure Names
Altitude
Count of airlines.csv
Count of airplanes.csv
Count of airports.csv
Count of routes.csv
Destination airport ID
Index
Index (Airplanes.Csv)