














Anderson County; PETROS Quad; Unassigned Field Pool

Buyer: Buyer's Lease#: Production Type ☒ Production Unit Is Active

Wells In Production Uni

Permit	Well Name
 0010209	Coal Creek Mining & Manuf. Co. #CC-1022

	Year	Jan	Feb	Mar	Apr	May	Jun	Jul	Aug	Sep	Oct	Nov	Dec	Totals
	2004	0	0	0	4369.16	5894.03	4858.16	4450.31	4047.14	3502.35	3458.22	3052.71	2979.47	36611.55
	2005	2803.16	2557.67	2697.51	2446.63	2433.19	2261.68	2285.14	2215.15	2043.39	2021.58	1753.88	469.73	25988.71
	2006	2126.29	1828.81	1845.92	1850.39	1886.49	1258.47	1600.07	370.1	2070.52	1843.51	1555.77	1508.96	19745.3
	2007	1567	1296	#####	1366.35	#####	#####	#####	#####	#####	#####	#####	#####	15668.25
	2008	#####	#####	#####	#####	968.633	915.019	911.203	859.564	597.718	942.347	796.64	845.712	11197.35
	2009	0	0	0	0	0	0	0	0	0	0	0	9983.4	9983.4
	2010	0	0	0	0	0	0	0	0	0	0	0	#####	8579.989
	2011	0	0	0	0	0	0	0	0	0	0	0	7094.8	7094.8
	2012	0	0	0	0	0	0	0	0	0	0	0	#####	5806.603
	2013	0	0	0	0	0	0	0	0	0	0	0	4885	4885
	2014	0	0	0	0	0	0	0	0	0	0	0	2383	2383
	2015	0	0	0	0	0	0	0	0	0	0	0	2859	2859
	Totals	7571.24	6762.61	7116.44	11109.2	12567.5	10586.8	10542.7	8739.48	9444.6	9506.85	8273.05	48582.4	150802.9

Add Year

Save

Cancel

Close