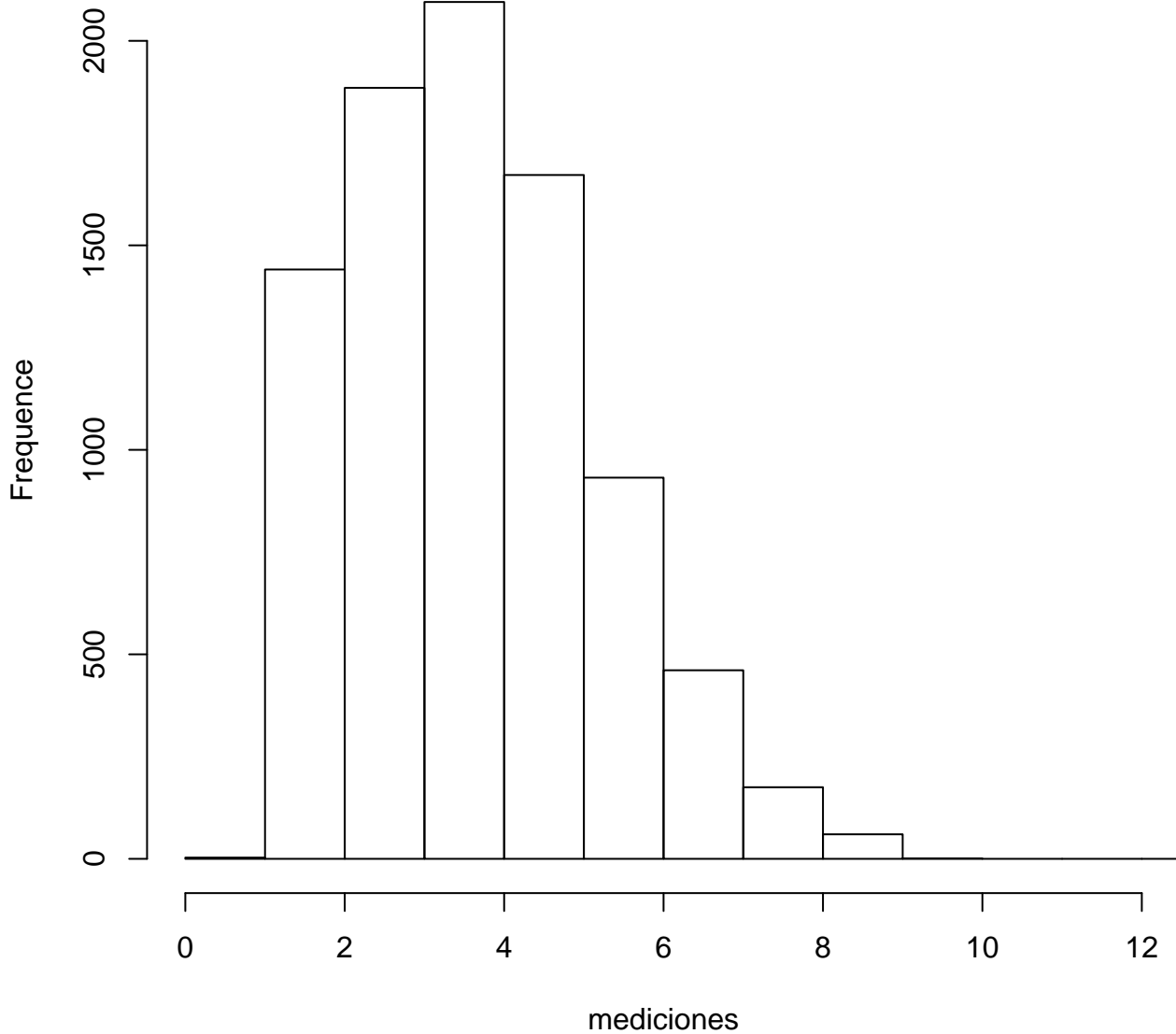
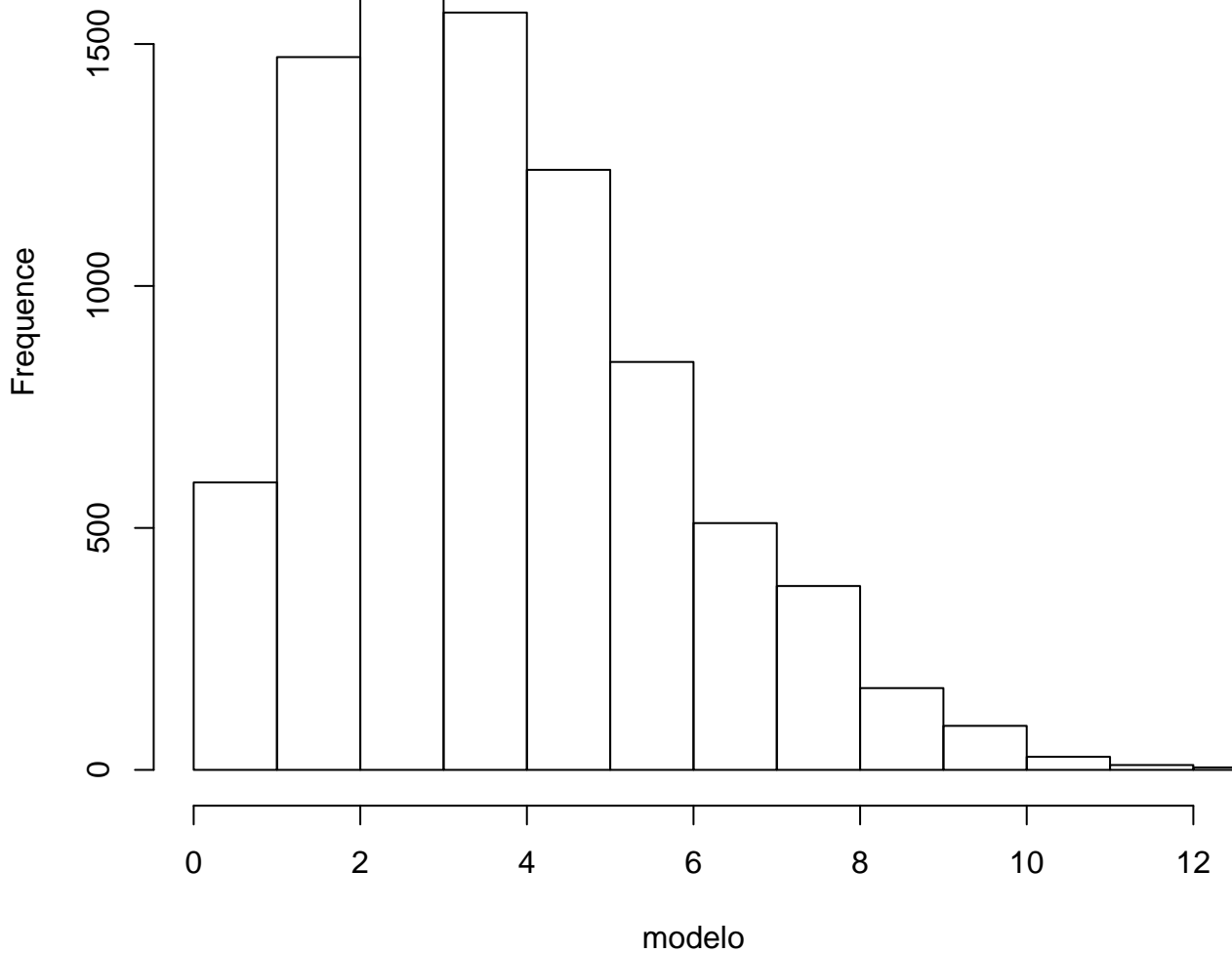


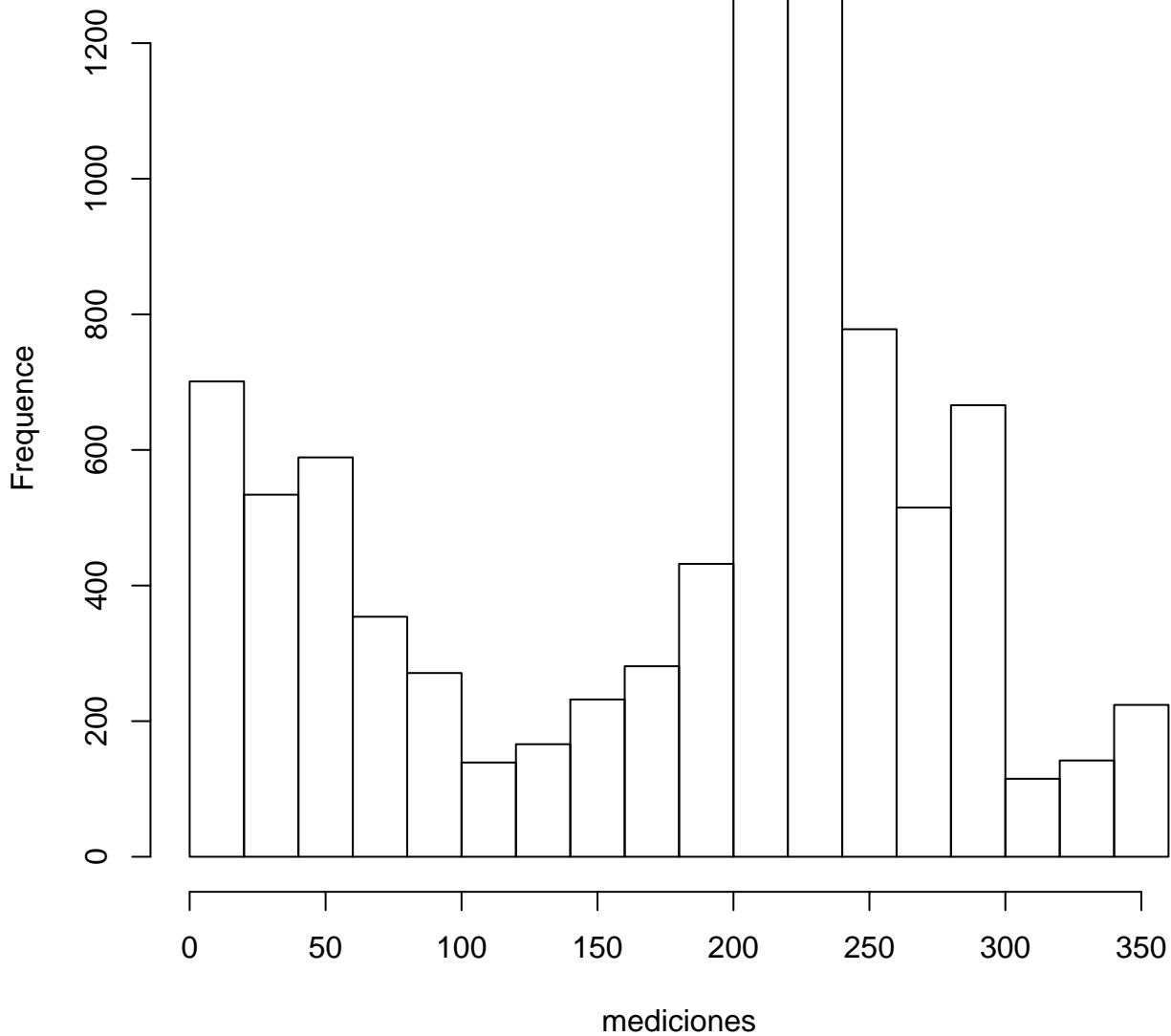
# Magnitud\_viento\_st2



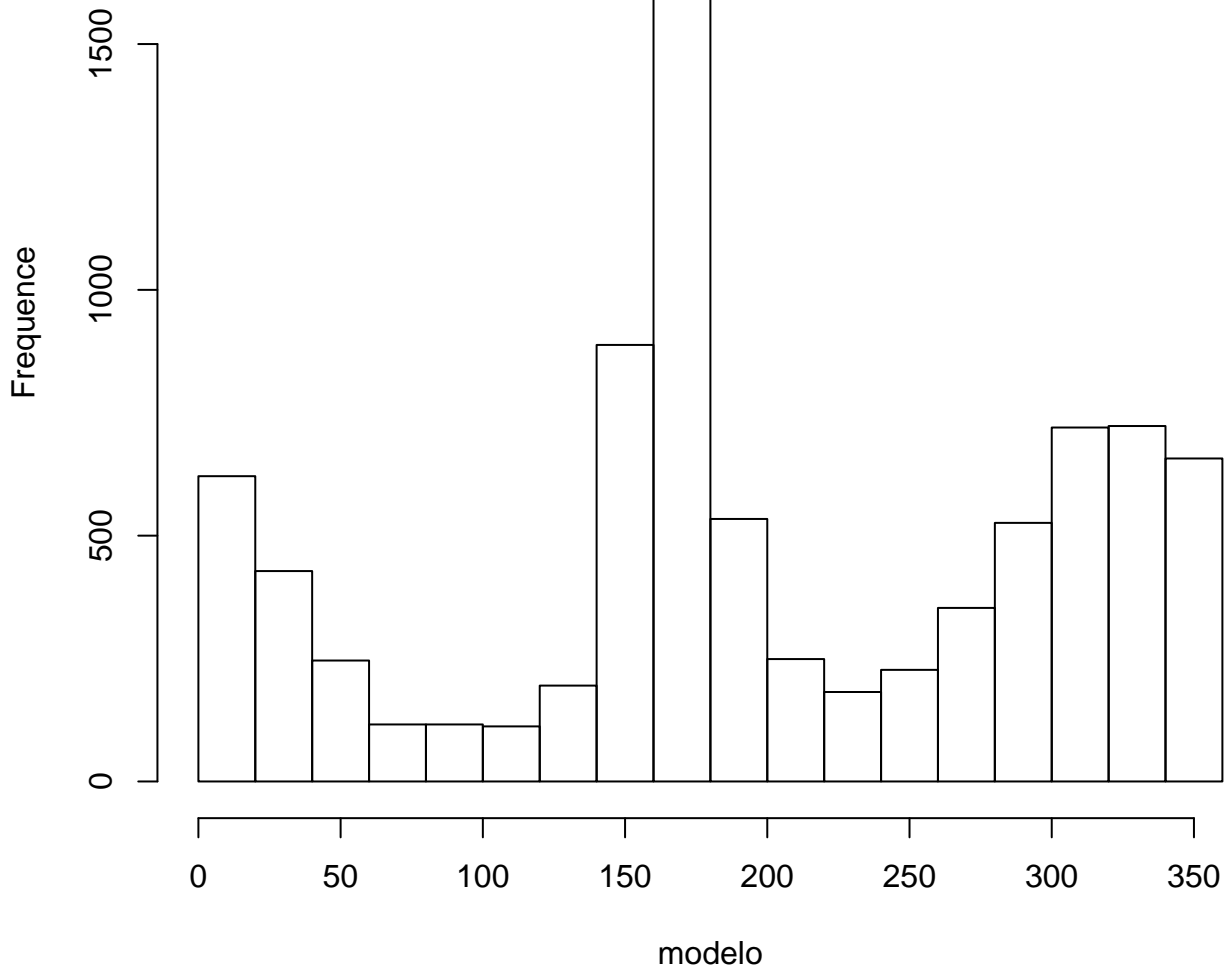
# Magnitud\_viento\_st2



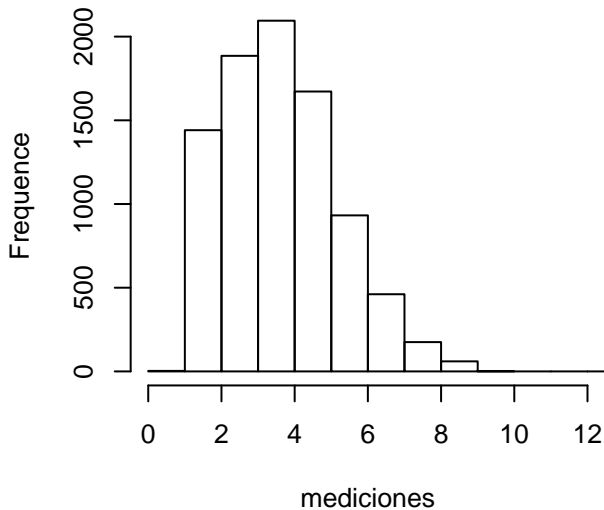
## Dir\_viento\_st2



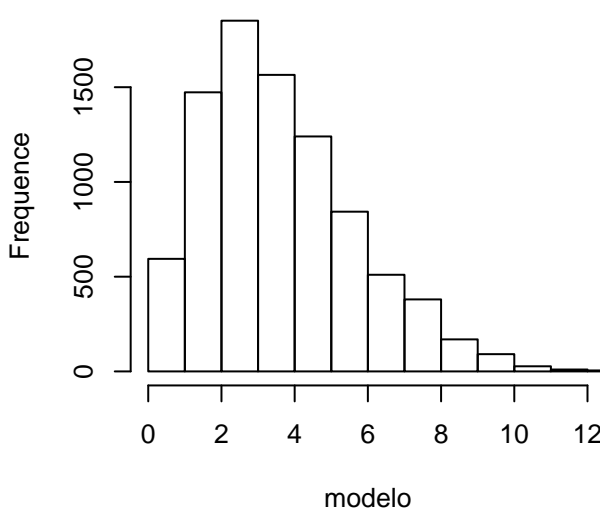
# Dir\_viento\_st2



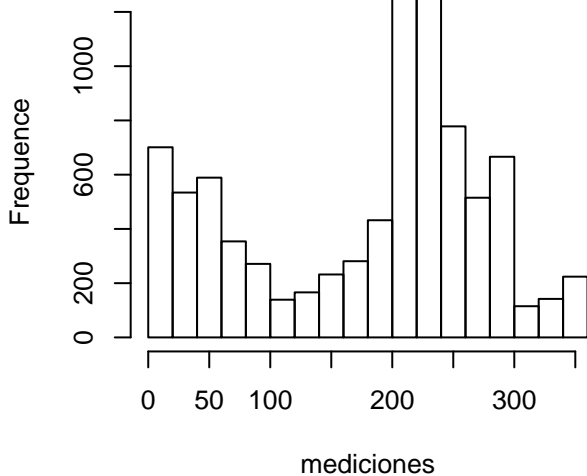
**Magnitud\_viento\_st2**



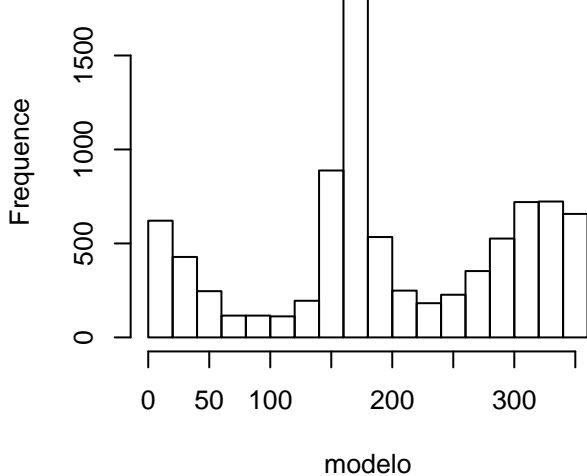
**Magnitud\_viento\_st2**



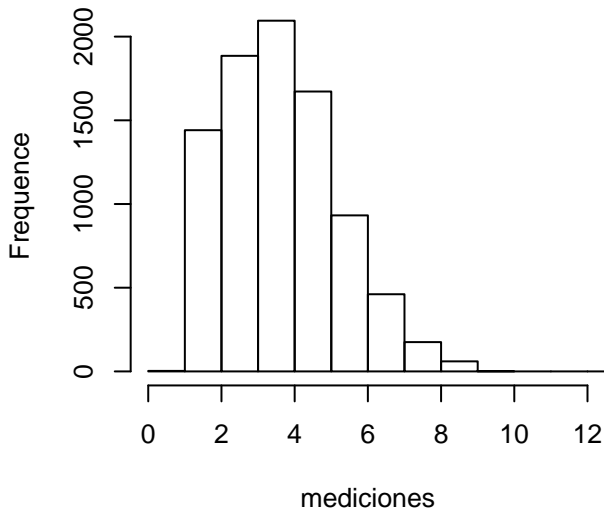
**Dir\_viento\_st2**



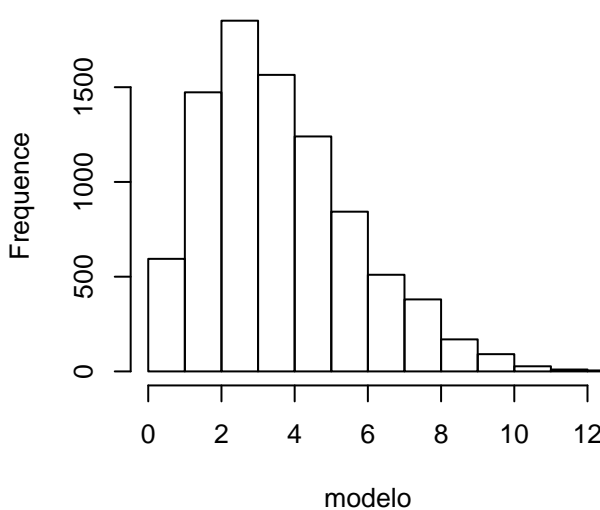
**Dir\_viento\_st2**



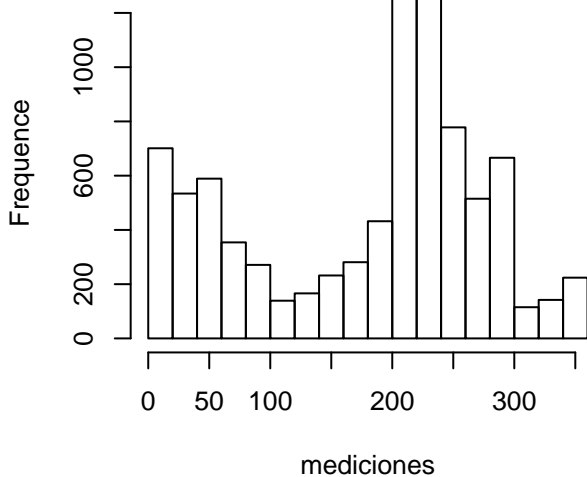
**Magnitud\_viento\_st2**



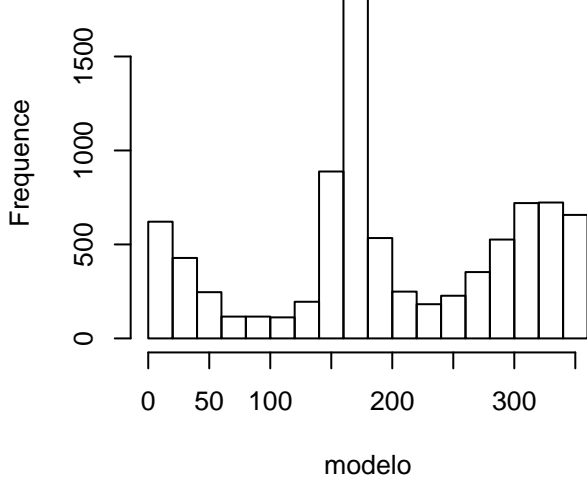
**Magnitud\_viento\_st2**



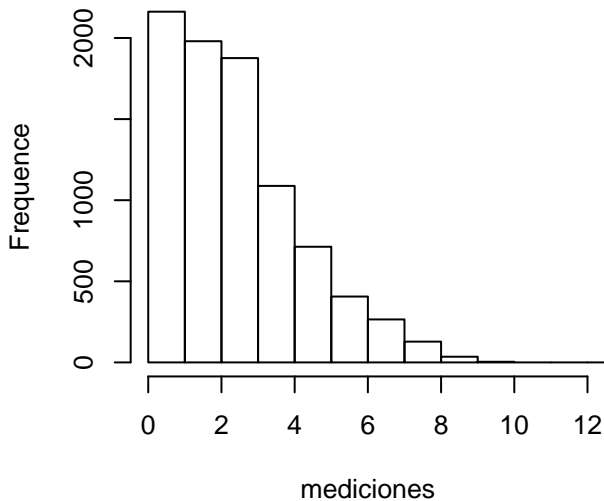
**Dir\_viento\_st2**



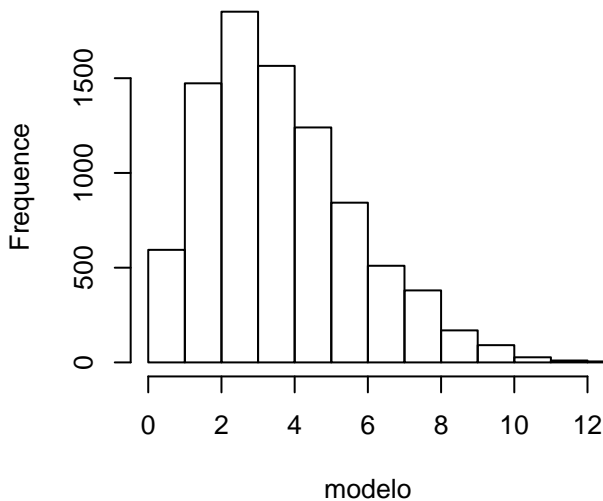
**Dir\_viento\_st2**



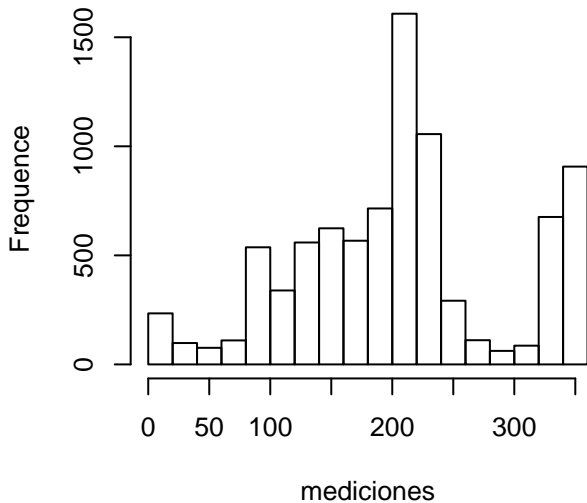
**Magnitud\_viento\_st1**



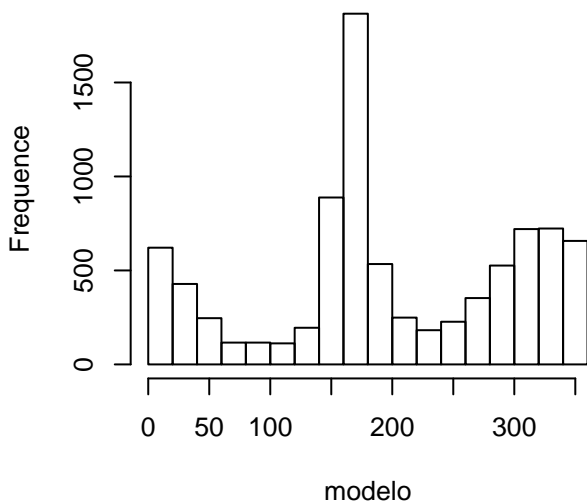
**Magnitud\_viento\_st1**



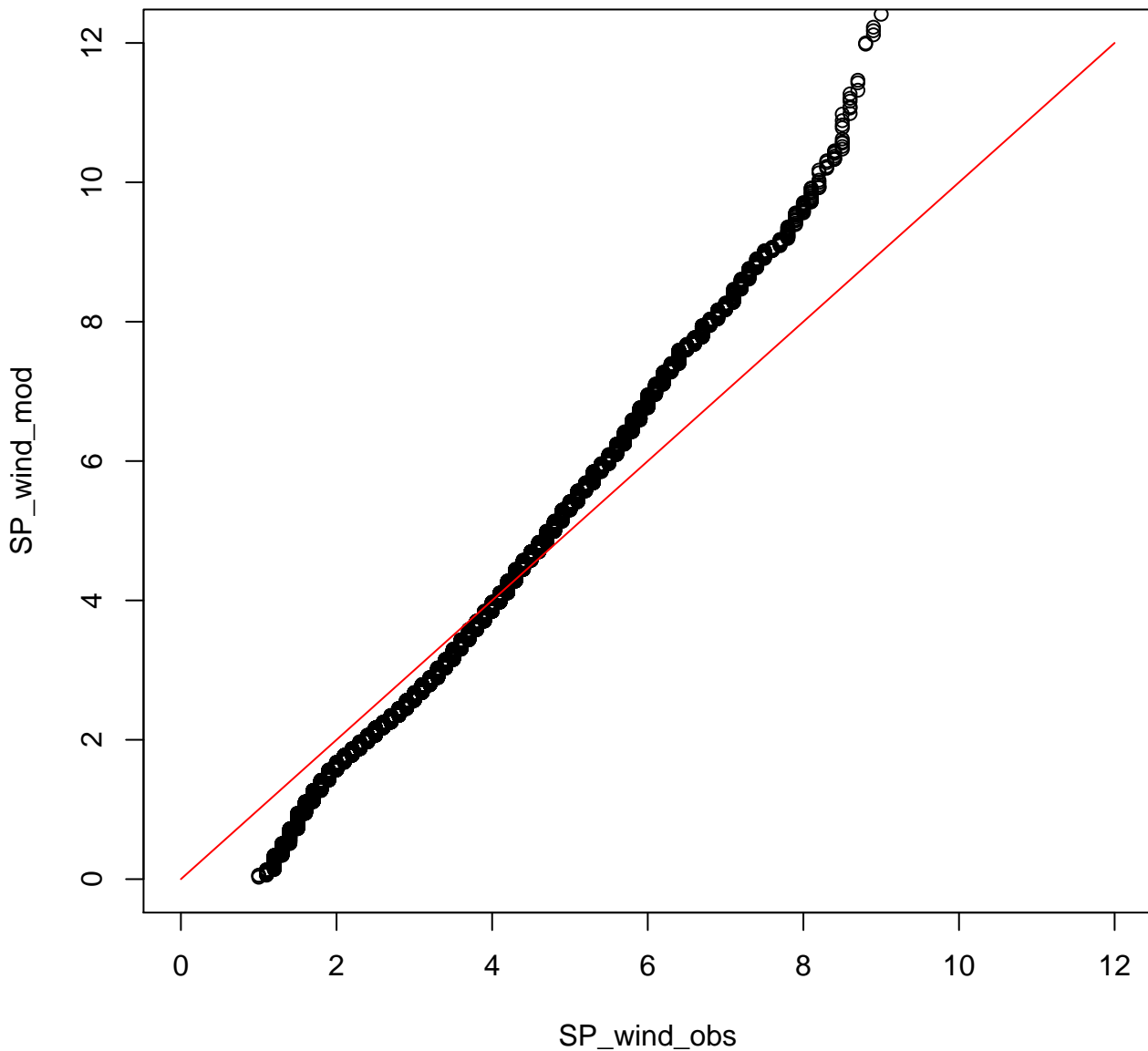
**Dir\_viento\_st1**



**Dir\_viento\_st1**

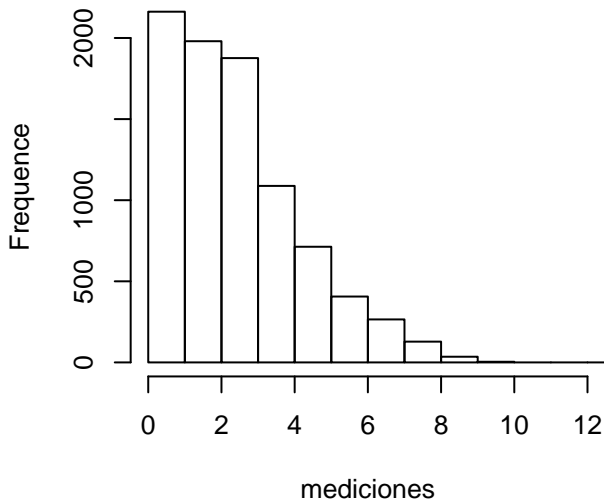


qqplot\_st2

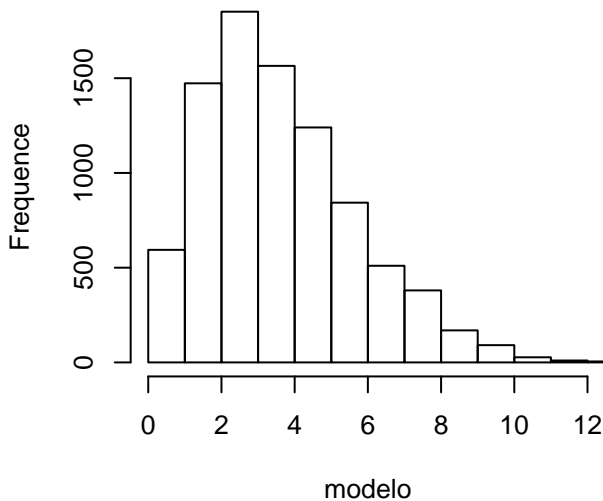




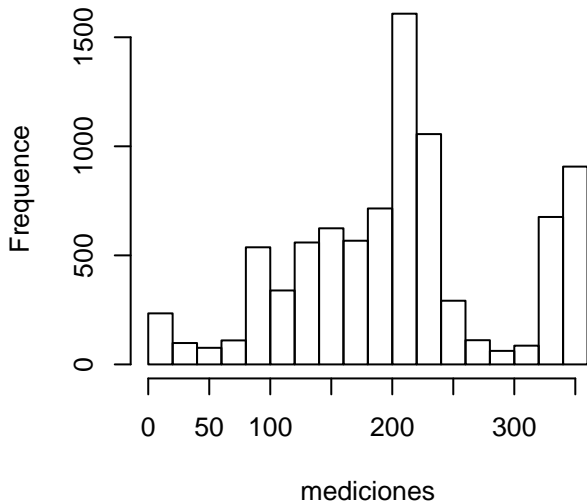
**Magnitud\_viento\_st1**



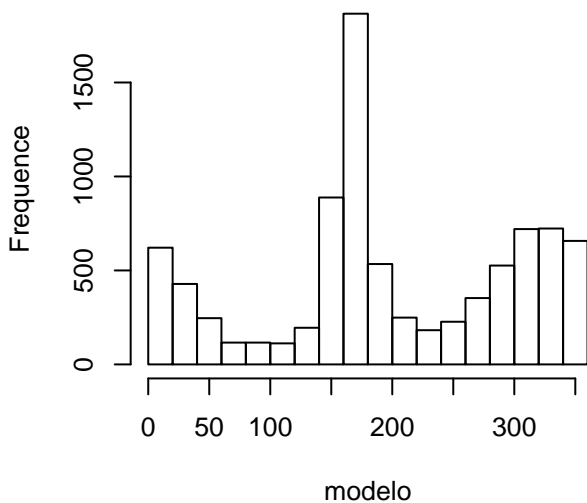
**Magnitud\_viento\_st1**



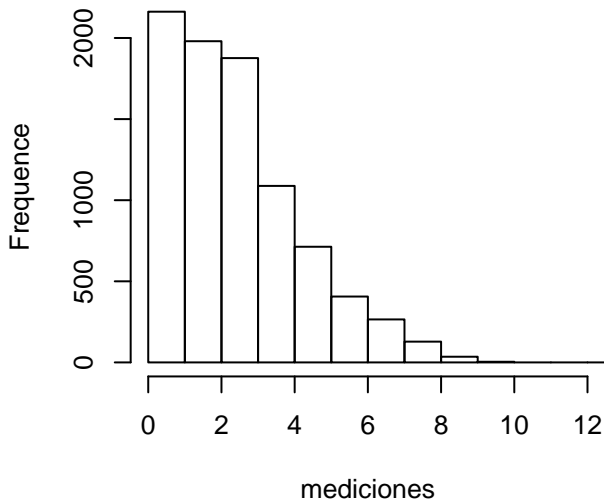
**Dir\_viento\_st1**



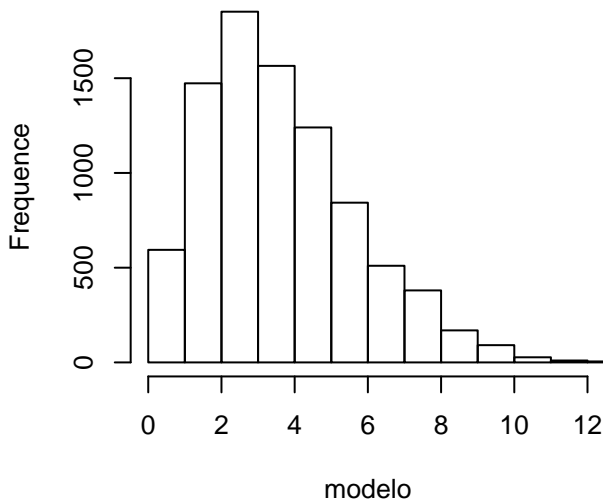
**Dir\_viento\_st1**



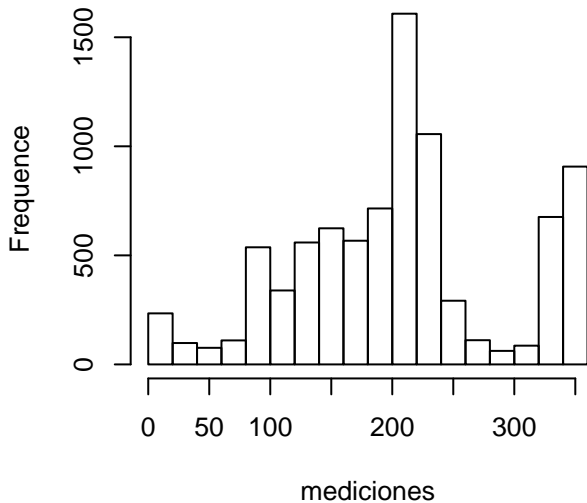
**Magnitud\_viento\_st1**



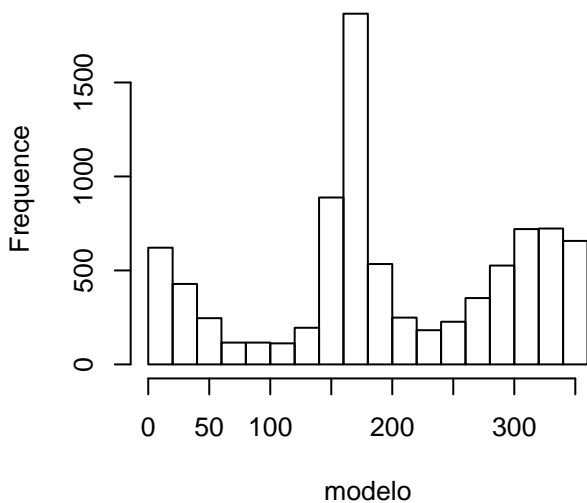
**Magnitud\_viento\_st1**



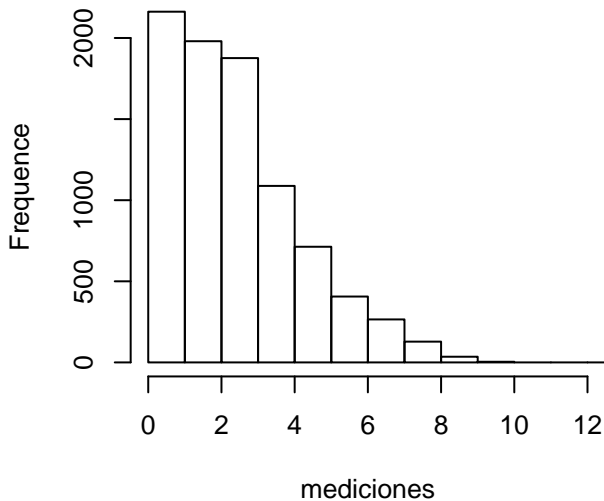
**Dir\_viento\_st1**



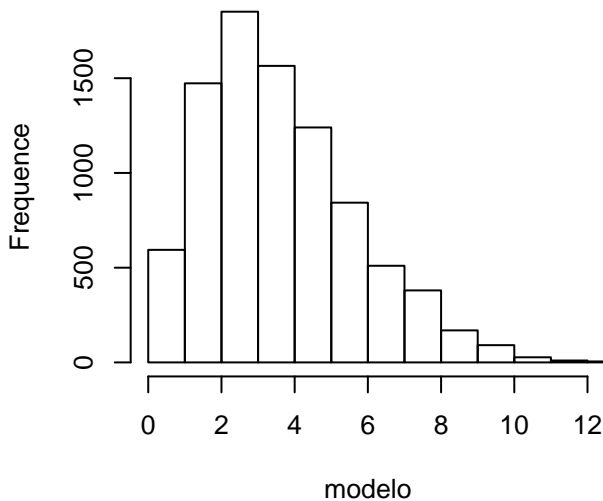
**Dir\_viento\_st1**



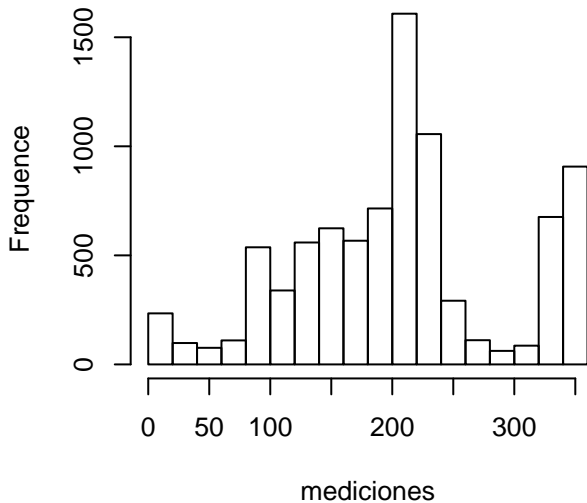
**Magnitud\_viento\_st1**



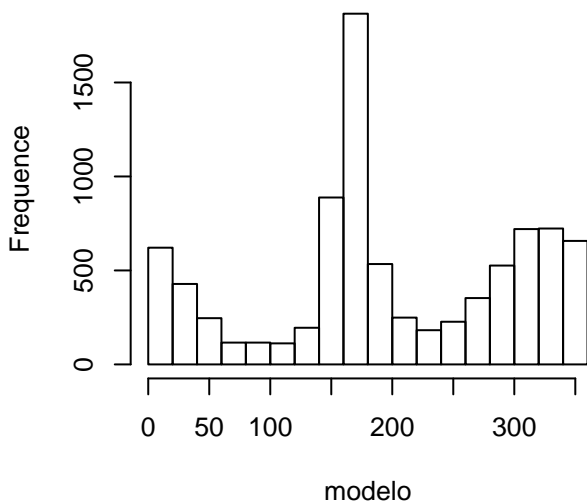
**Magnitud\_viento\_st1**



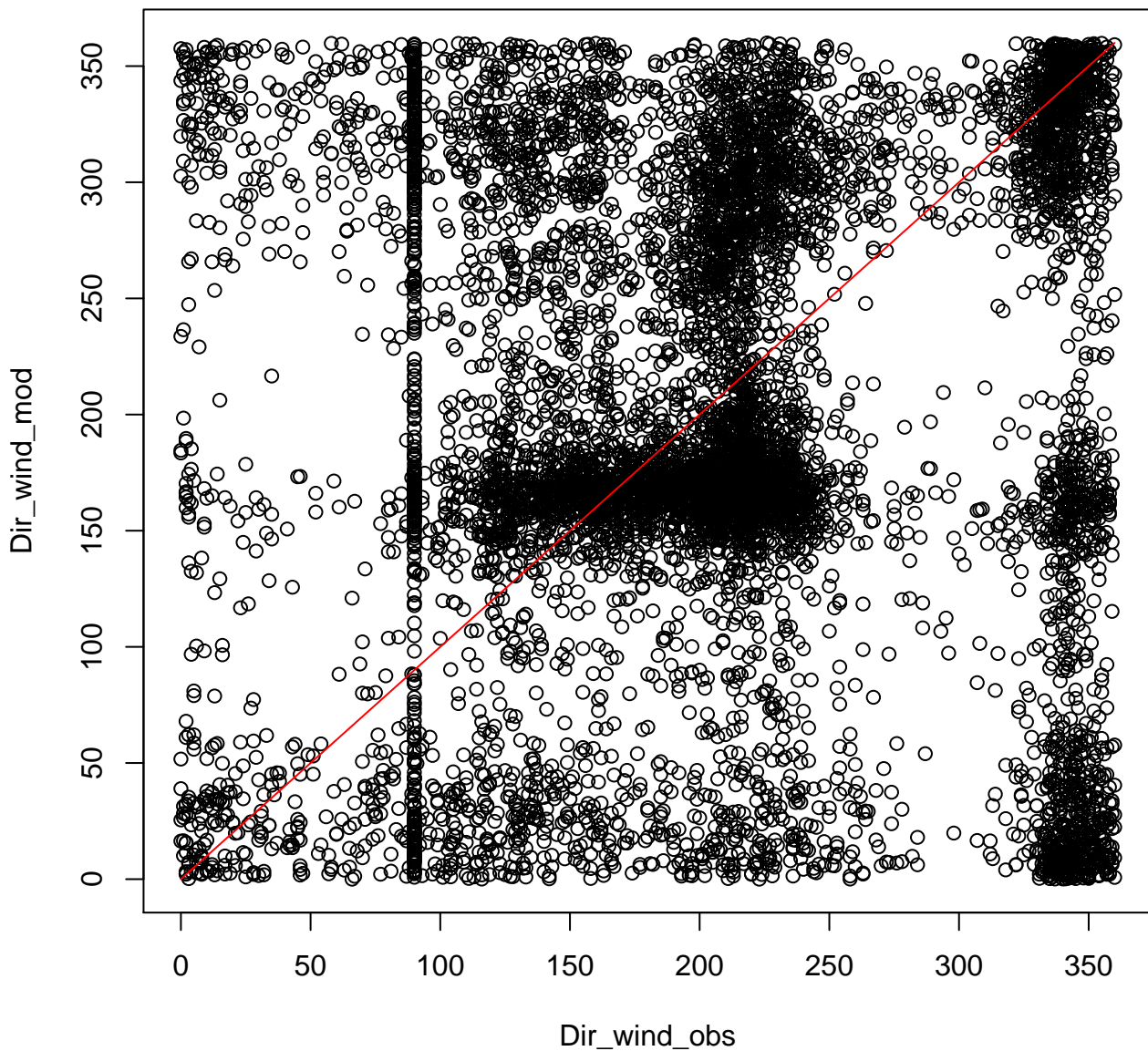
**Dir\_viento\_st1**



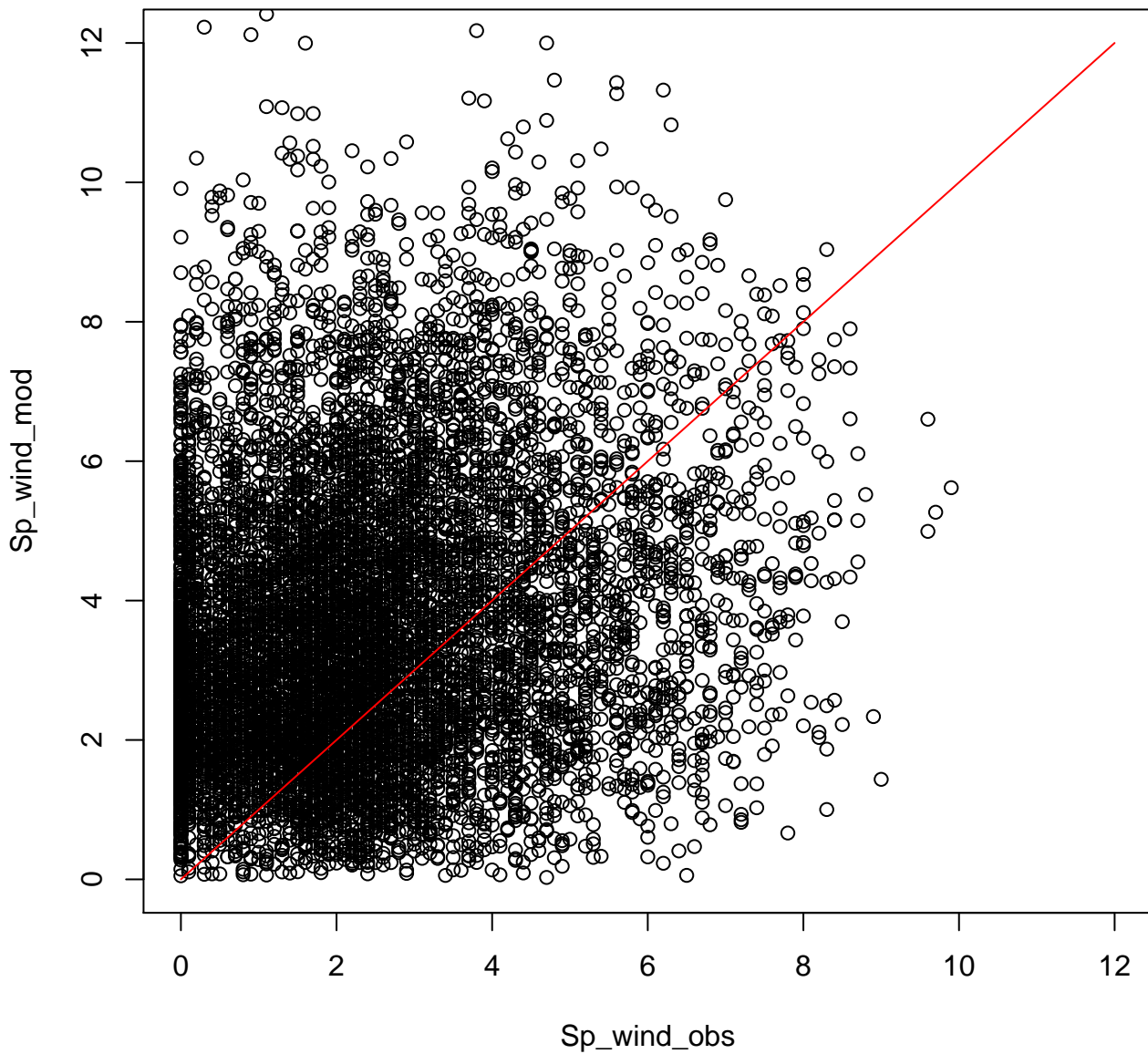
**Dir\_viento\_st1**



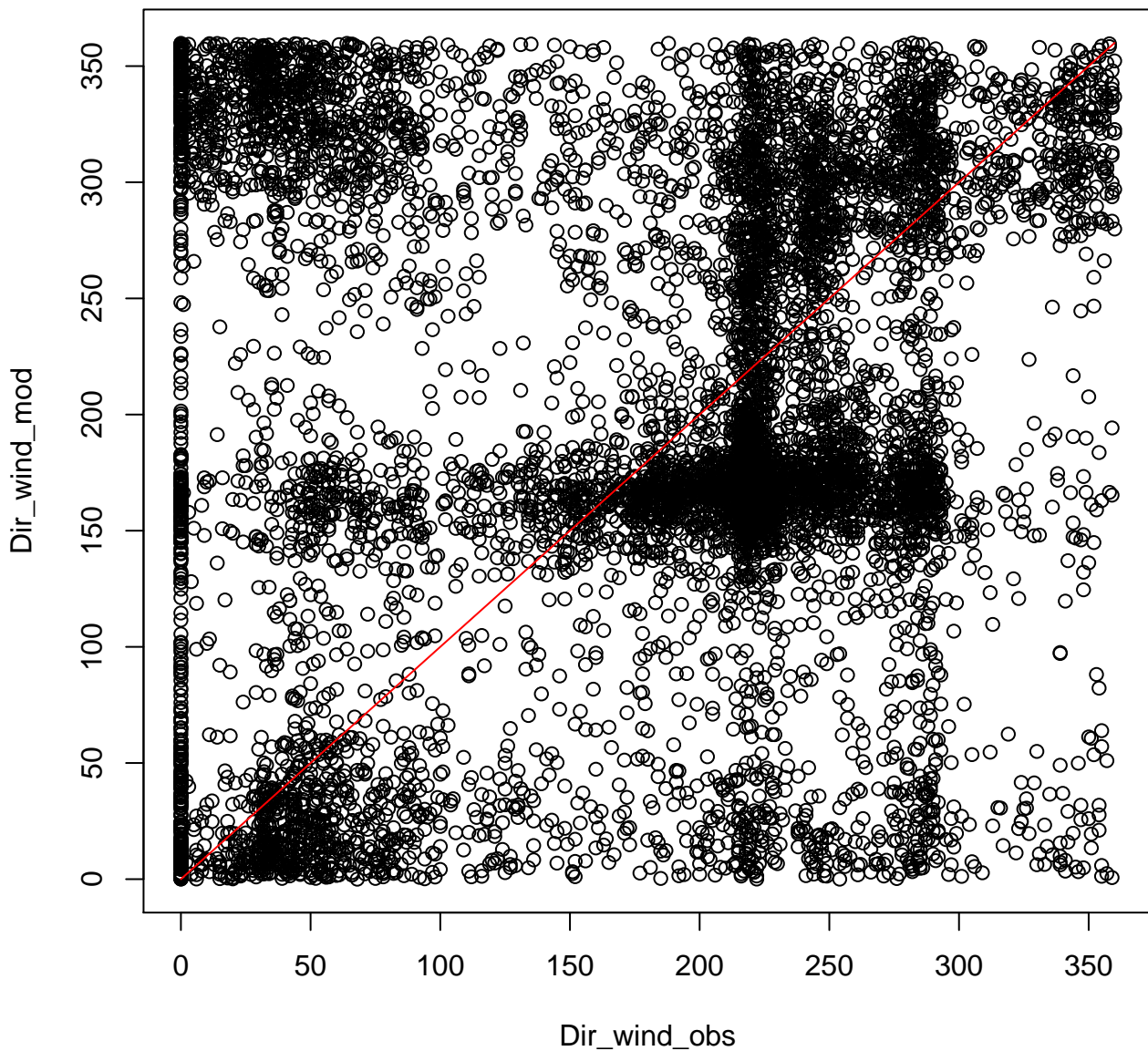
scatterplot\_st1



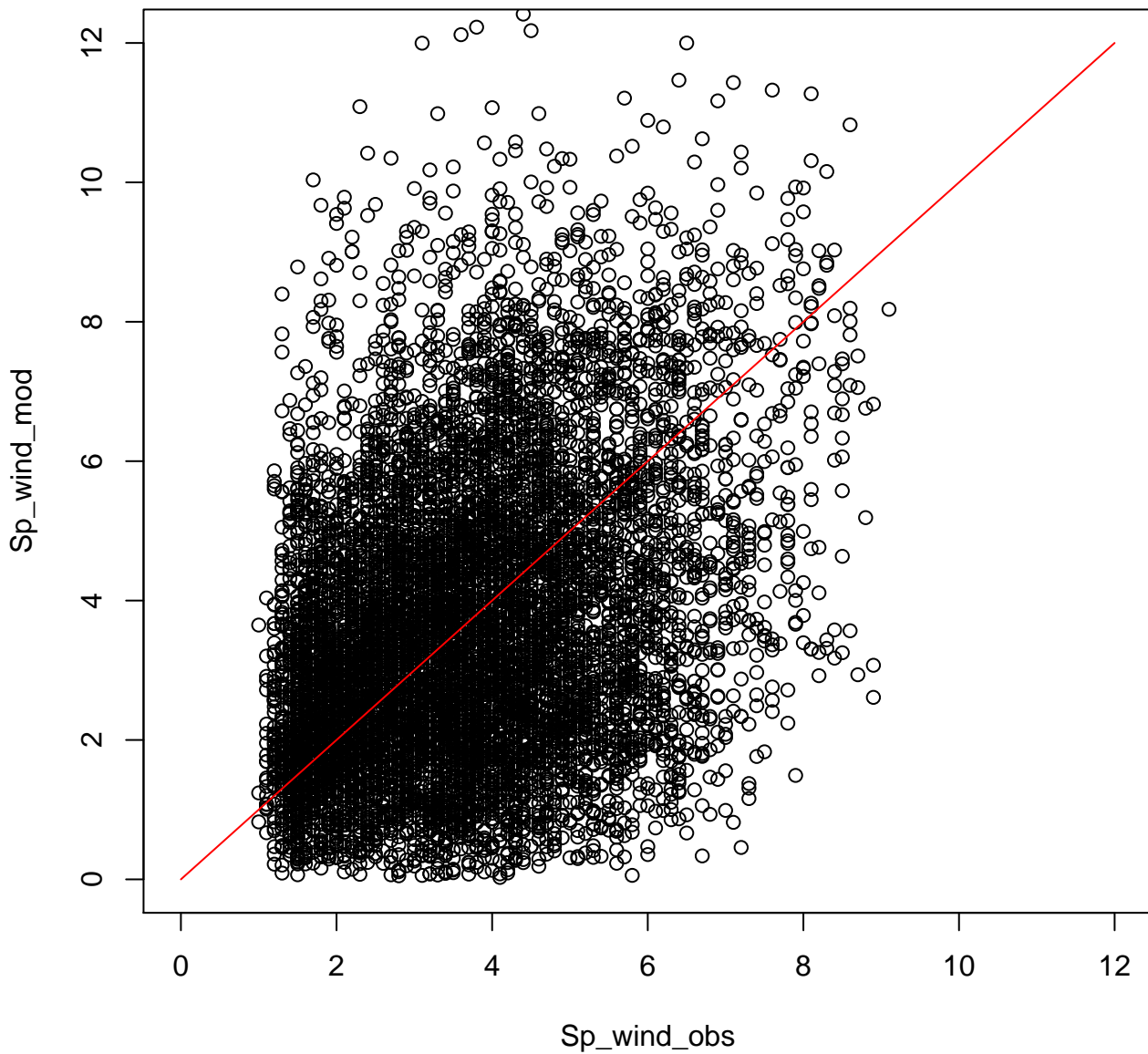
scatterplot\_st1



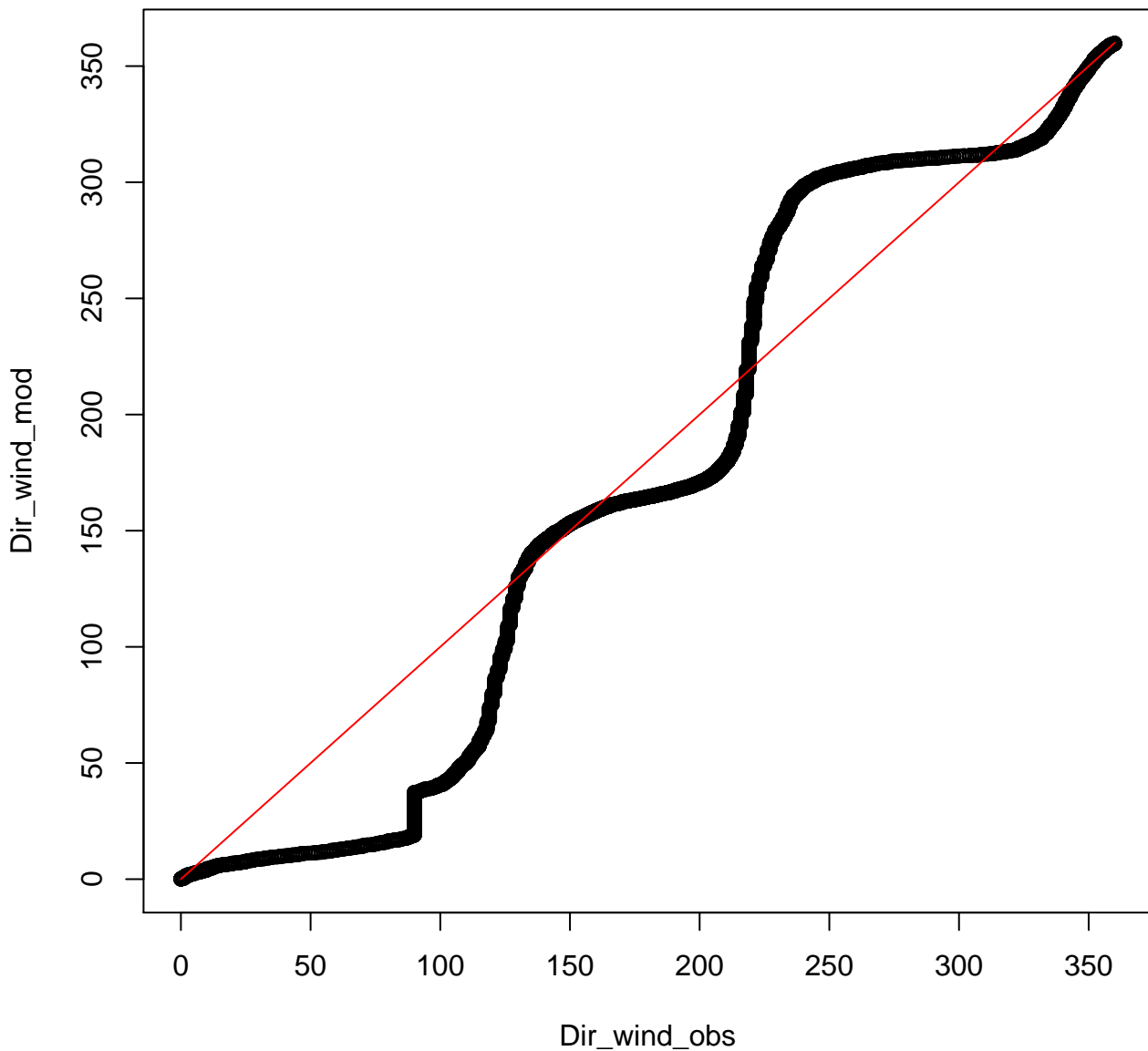
scatterplot\_st2



scatterplot\_st1

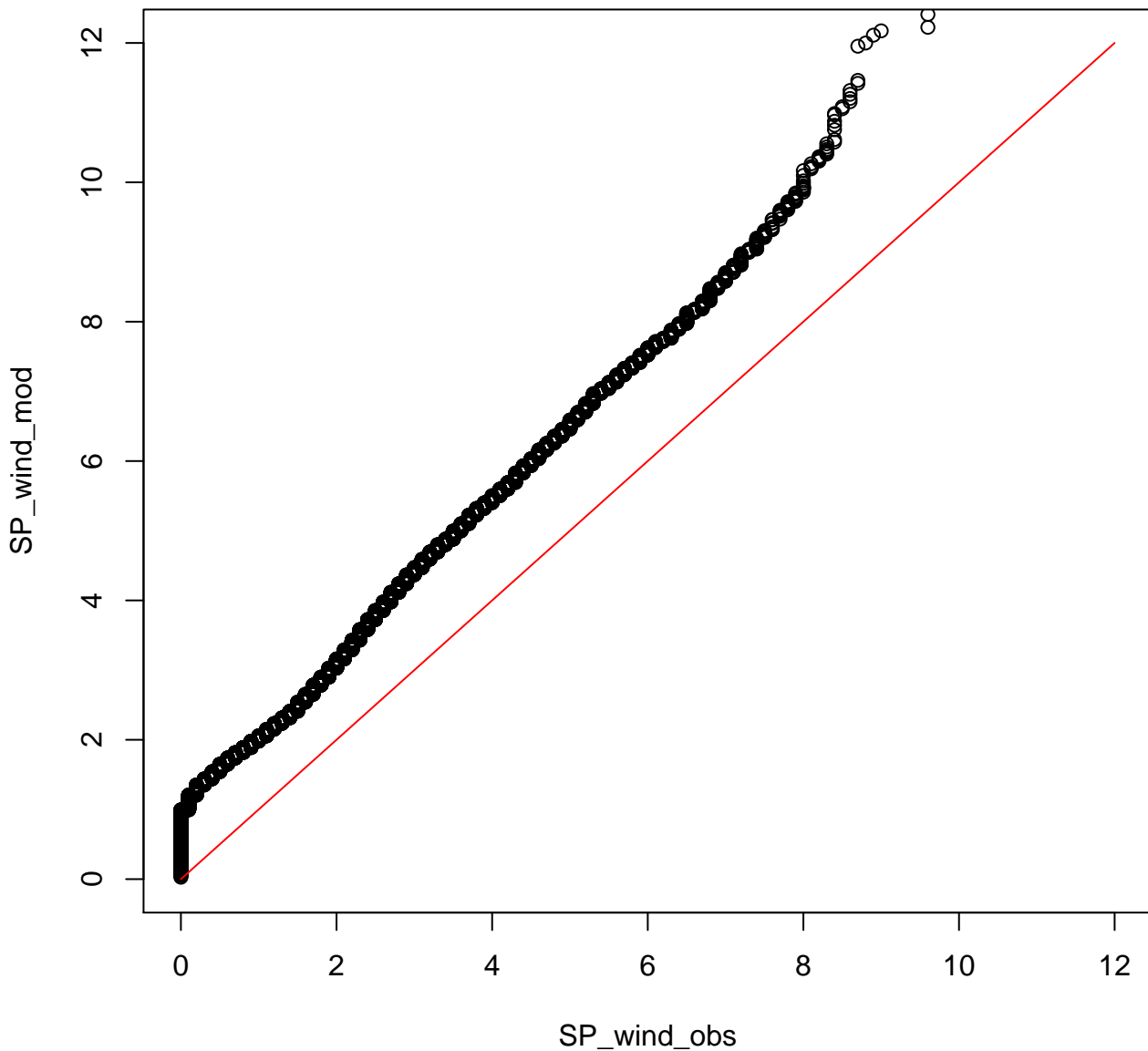


qqplot\_st1

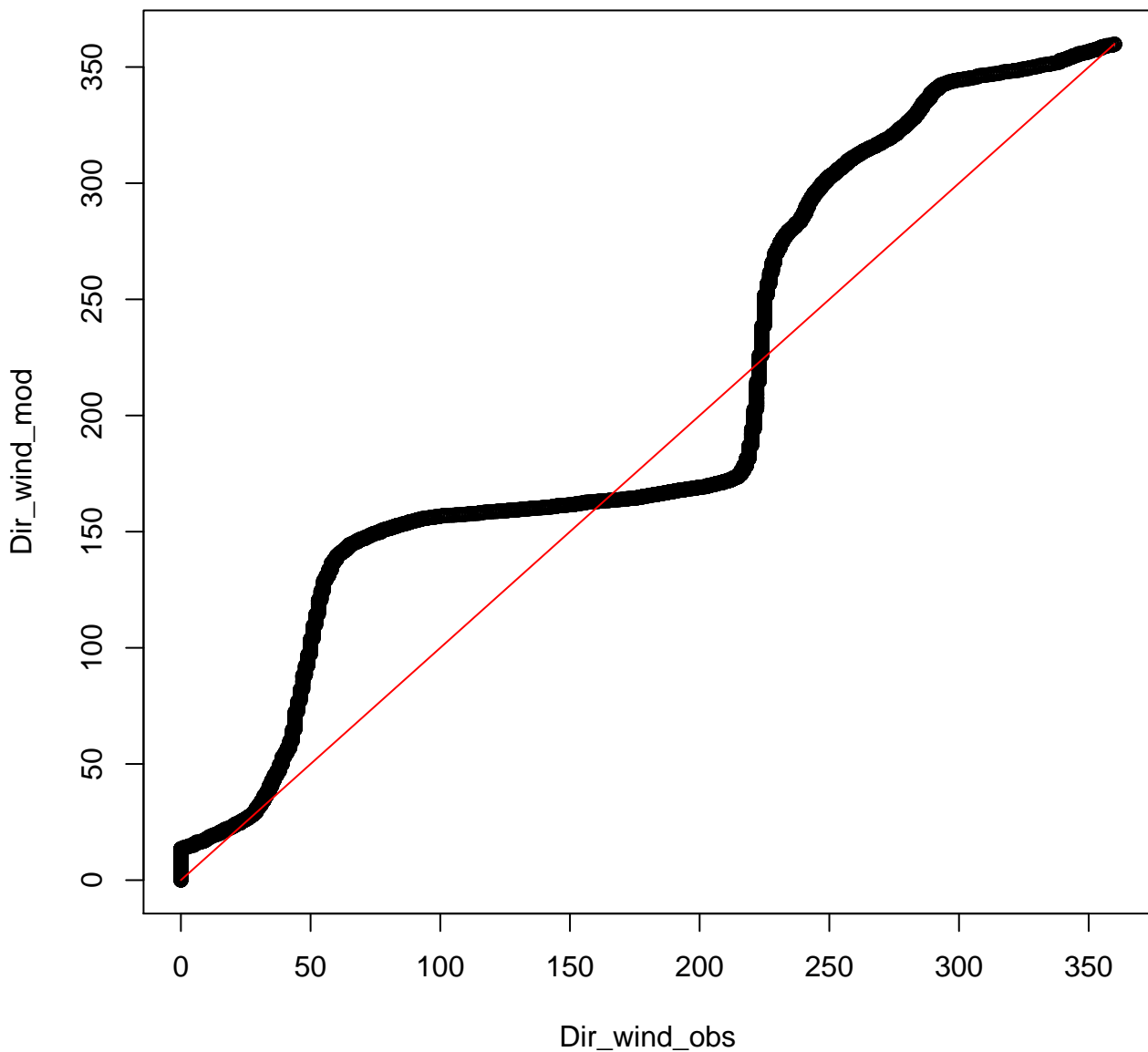




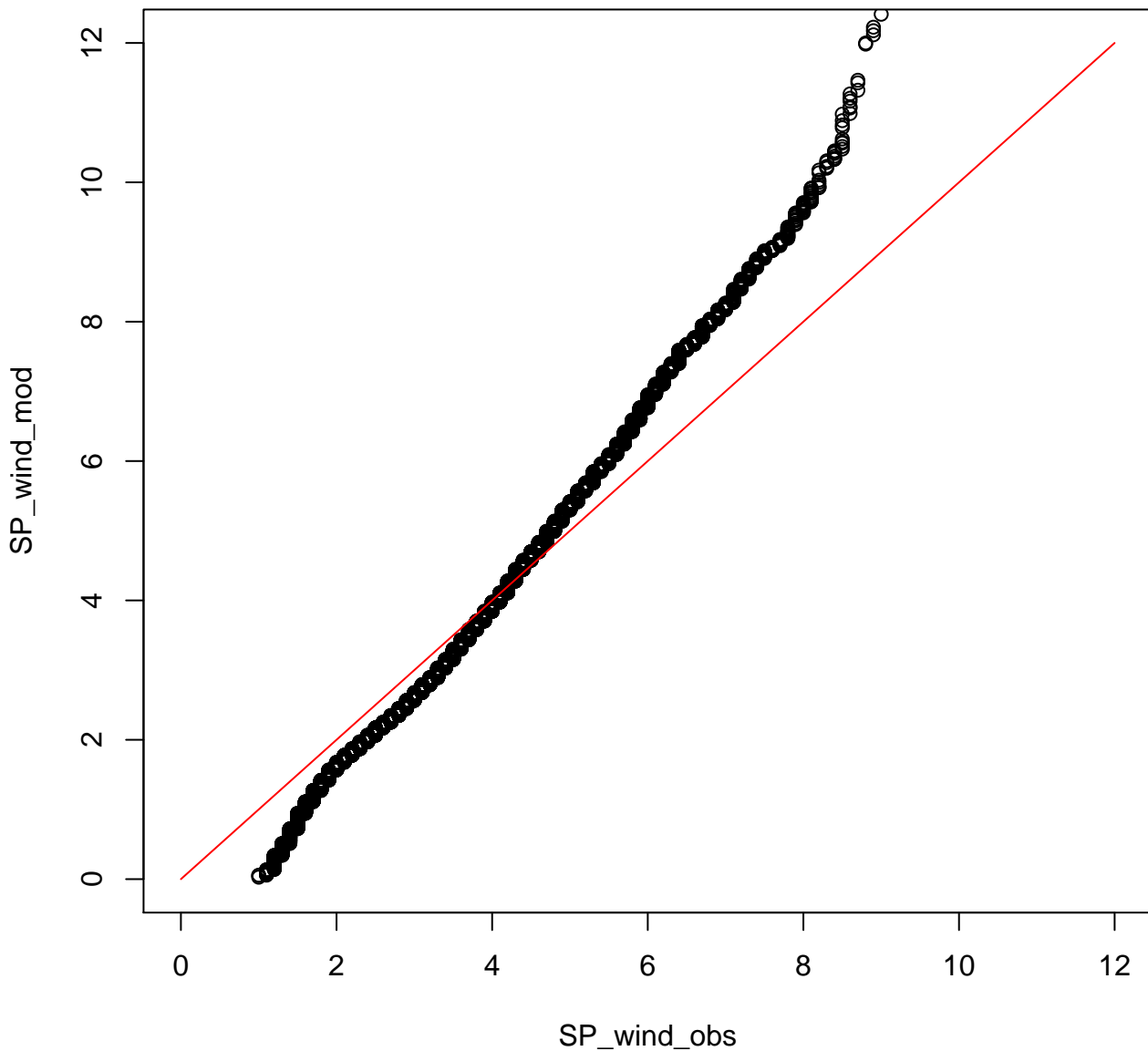
qqplot\_st1



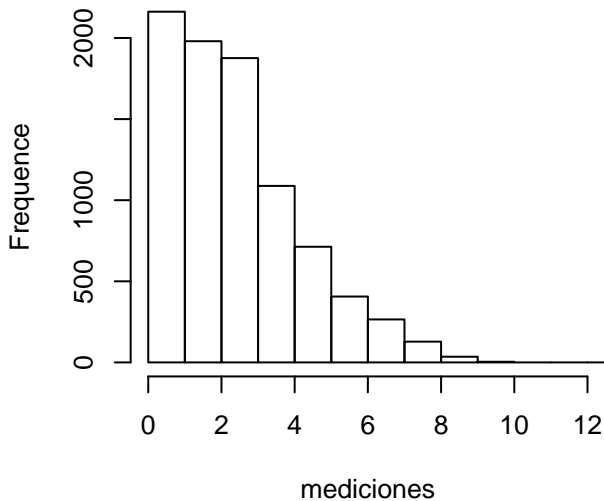
qqplot\_st2



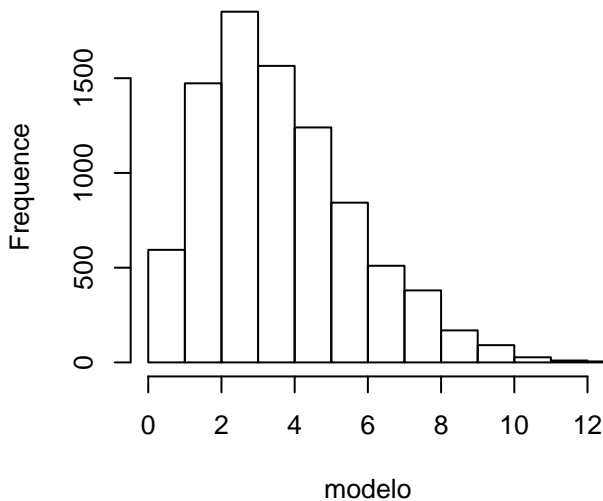
qqplot\_st2



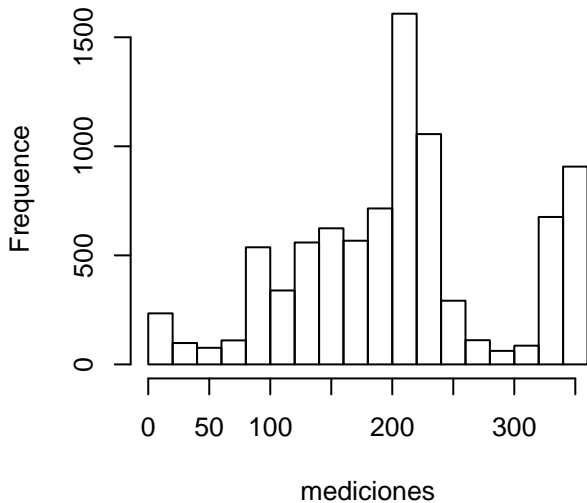
**Magnitud\_viento\_st1**



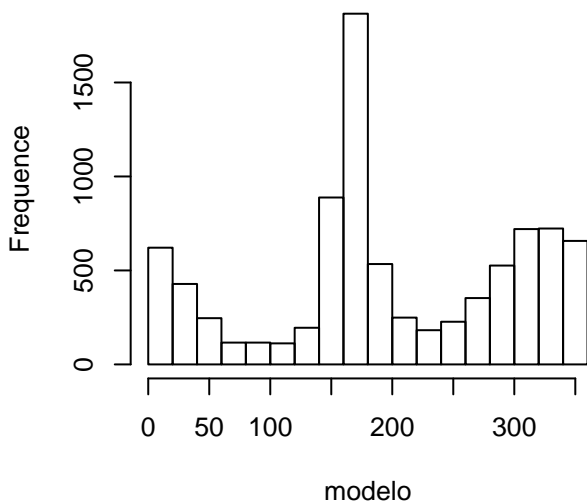
**Magnitud\_viento\_st1**




**Dir\_viento\_st1**




**Dir\_viento\_st1**



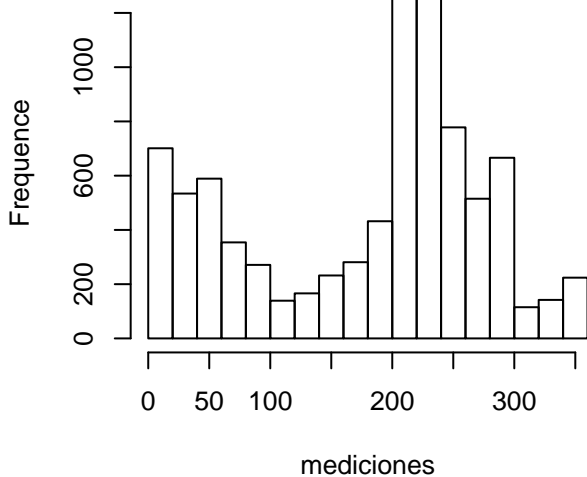
**Magnitud\_viento\_st2**



**Magnitud\_viento\_st2**



**Dir\_viento\_st2**



**Dir\_viento\_st2**

