



Getting the Data




RQP.py



DateTime.csv
{Time/g's}



MapMyRide



RouteName.tcx
{Time/LAT/LON}

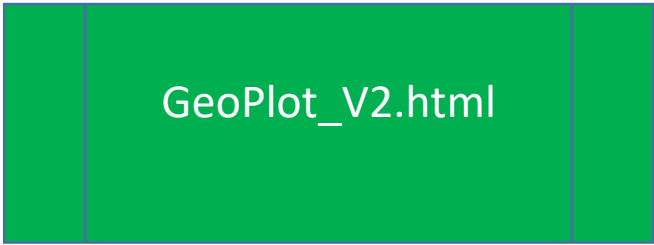


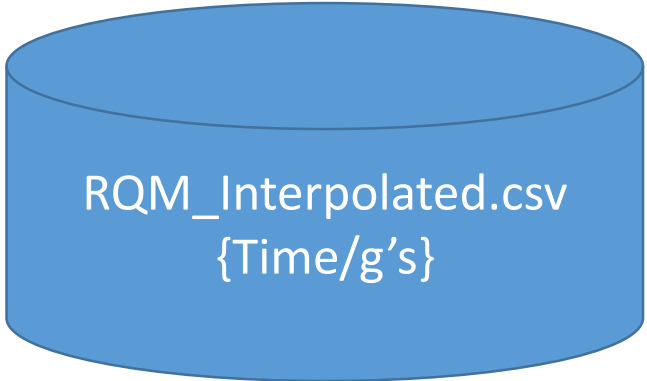
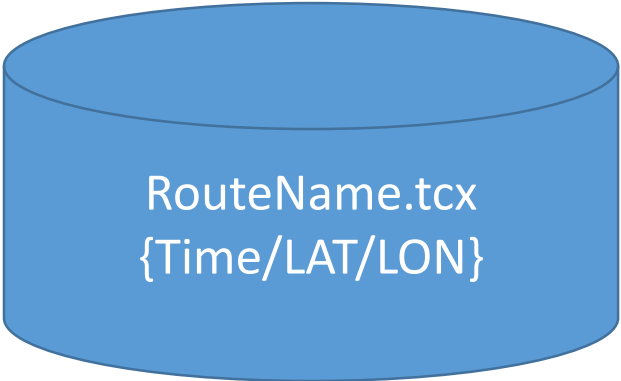
Processing the Data



3 seconds per sample -> 1 second per sample

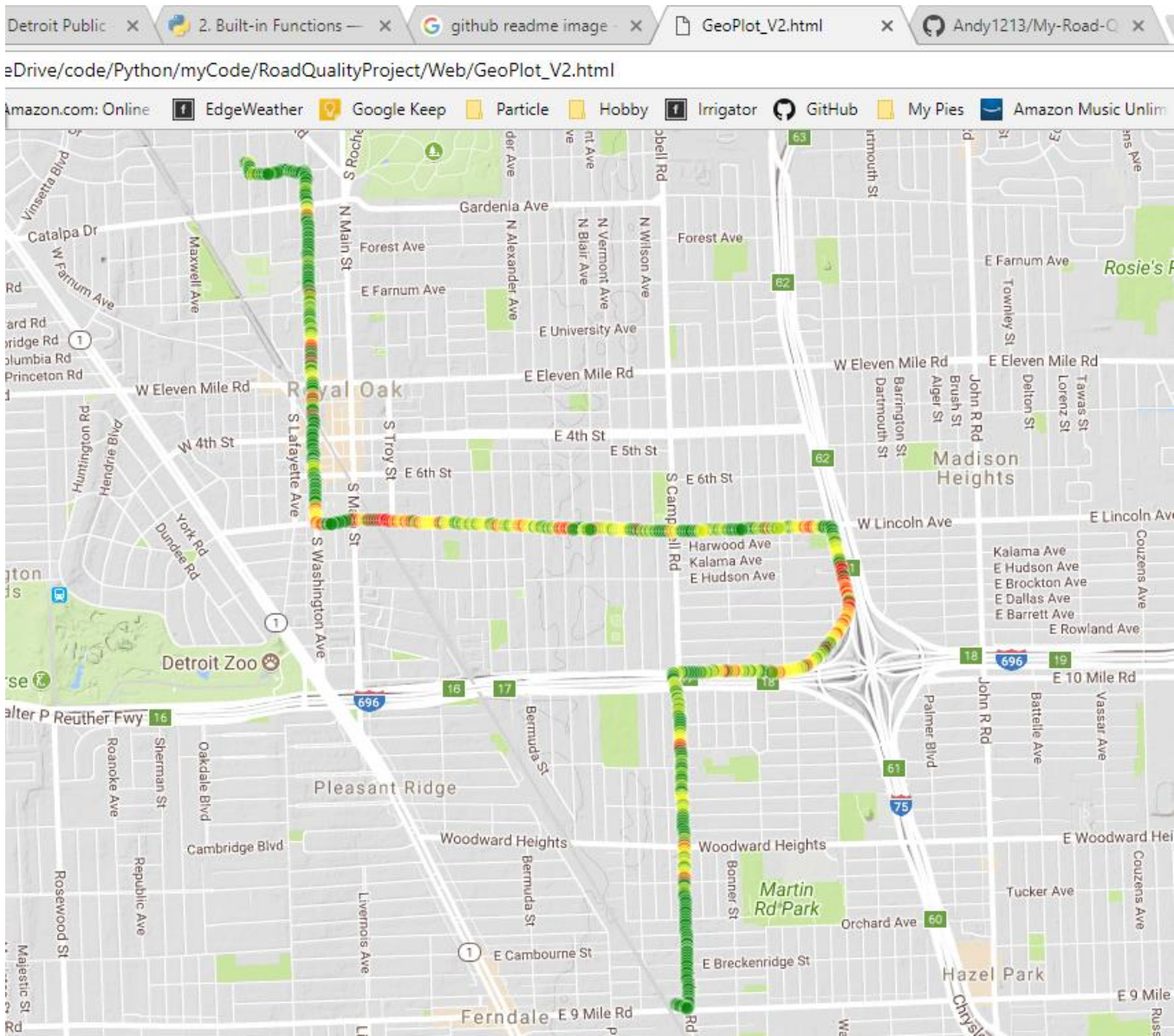
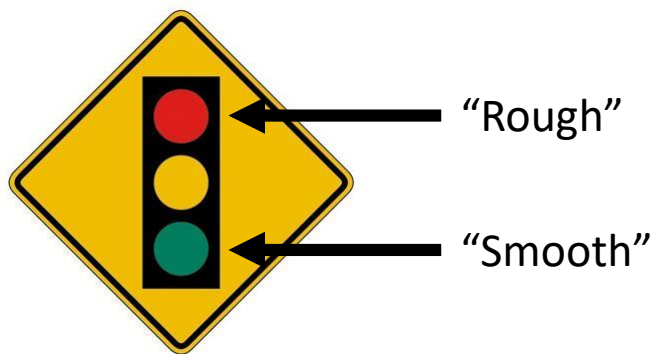
See <http://pandas.pydata.org/>

Making the Web Page

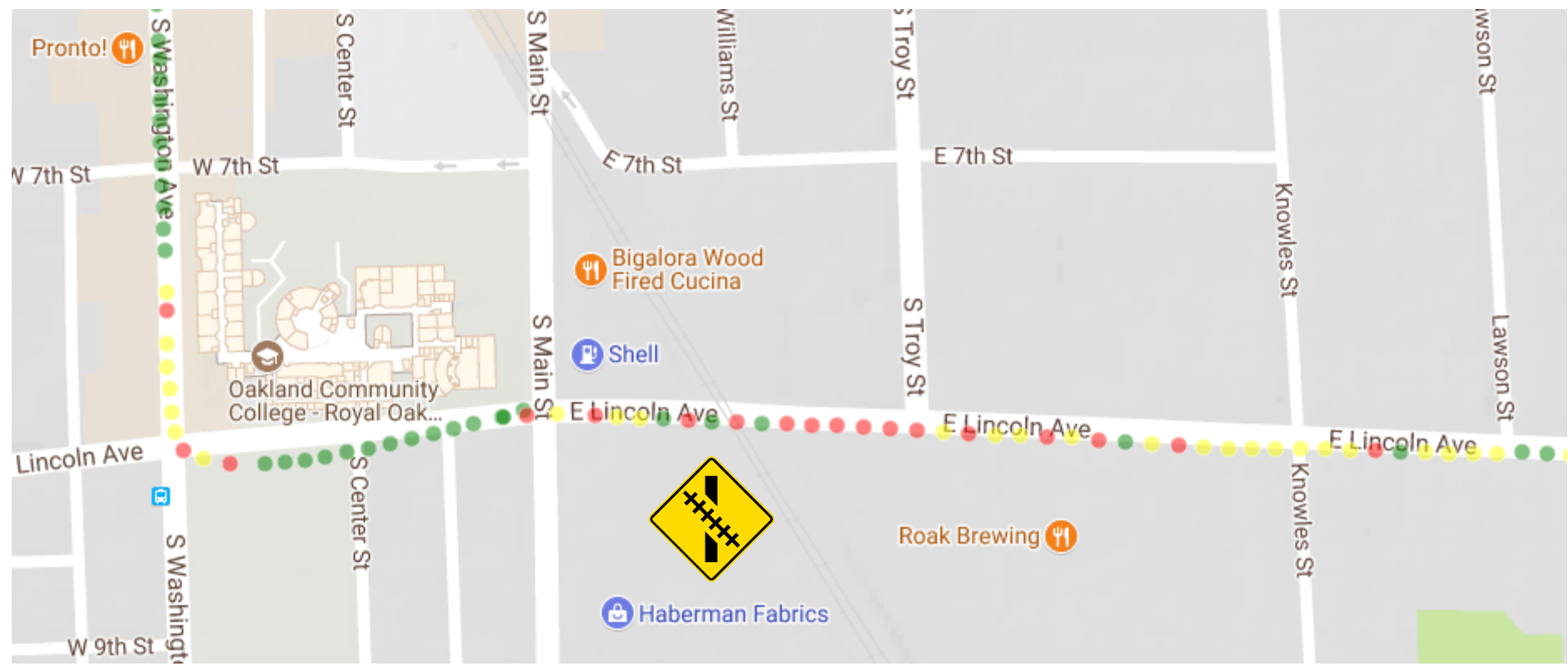


RQM is a 1 to 3
rating based on
g's

Drive to i3



Railroad Crossing



Rough Road

