

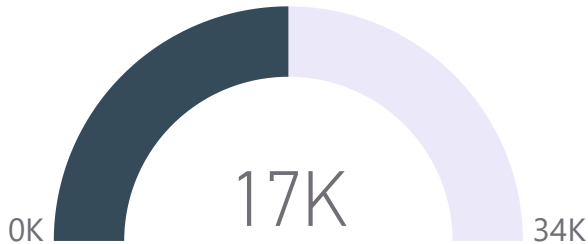
# Bird Species Analysis - Overview Dashboard

- Location\_Type
- Forest
- Grassland

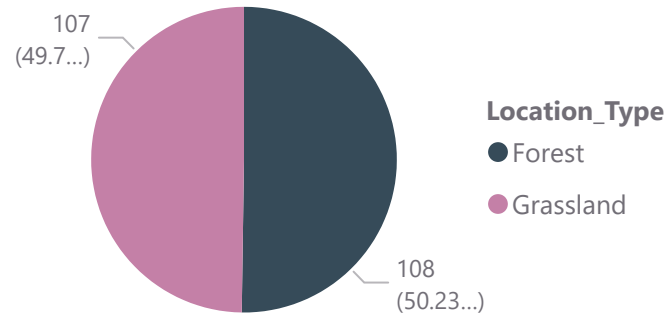
Total Species



Total Observations

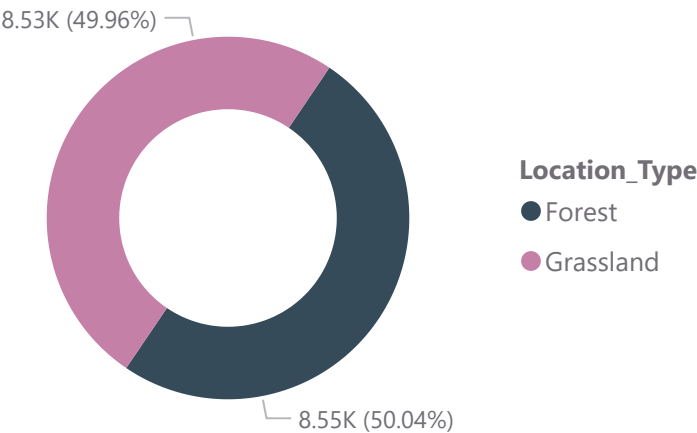


Total Species by Location\_Type



Habitat Split

Count of Common\_Name by Location type

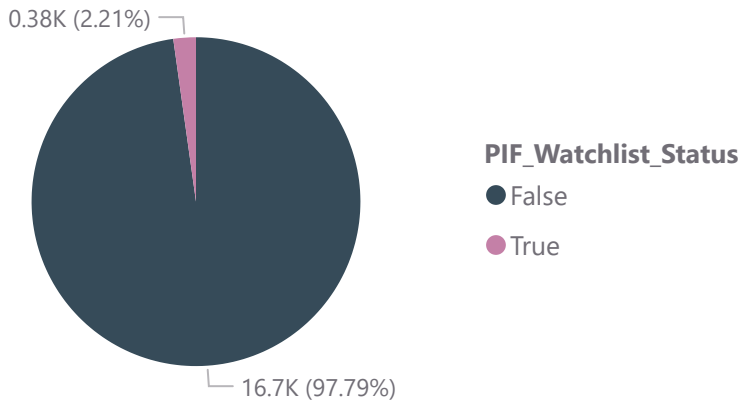


0.09

Flyover Percentage

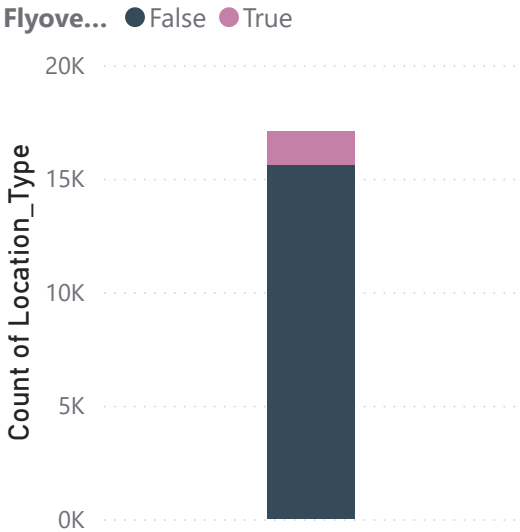
Watchlist Ratio

Count of PIF\_Watchlist\_Status by PIF\_Watchlist\_Status



Flyover Stats

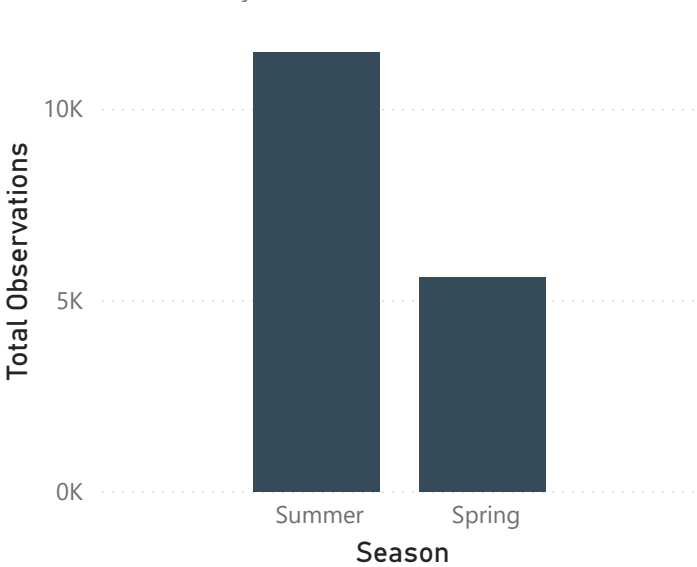
Count of Location\_Type by Flyover\_Observation



# Seasonal and Temporal Trends

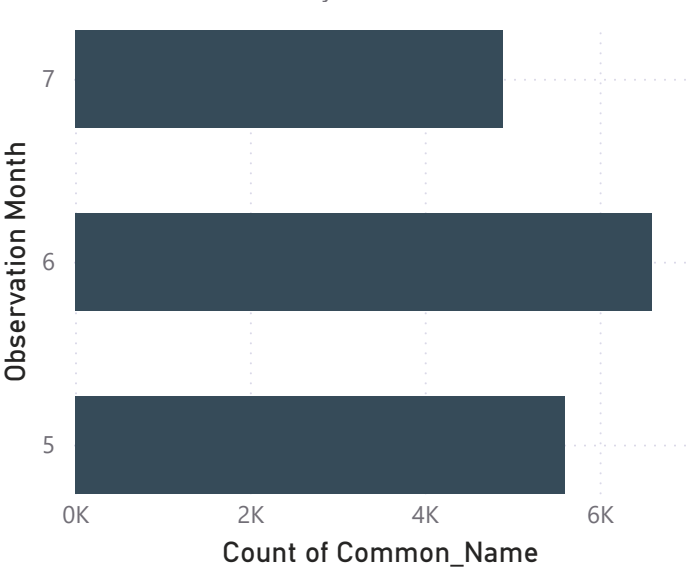
Seasonal Trend

Total Observations by Season

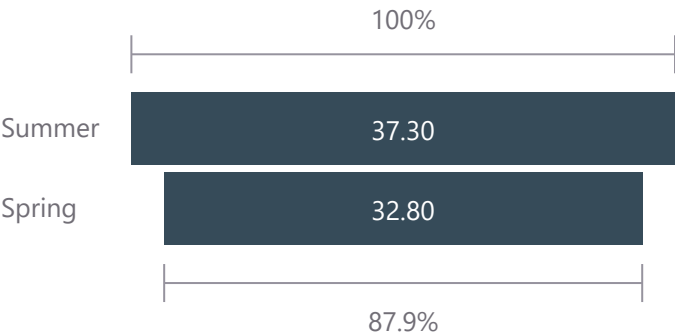


Observation by Month

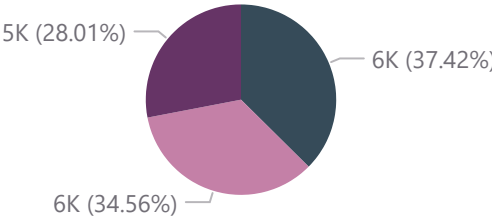
Count of Common\_Name by Observation Month



Max of Temperature by Season



Total Observations by Observer



Location\_Type

- Forest
- Grassland

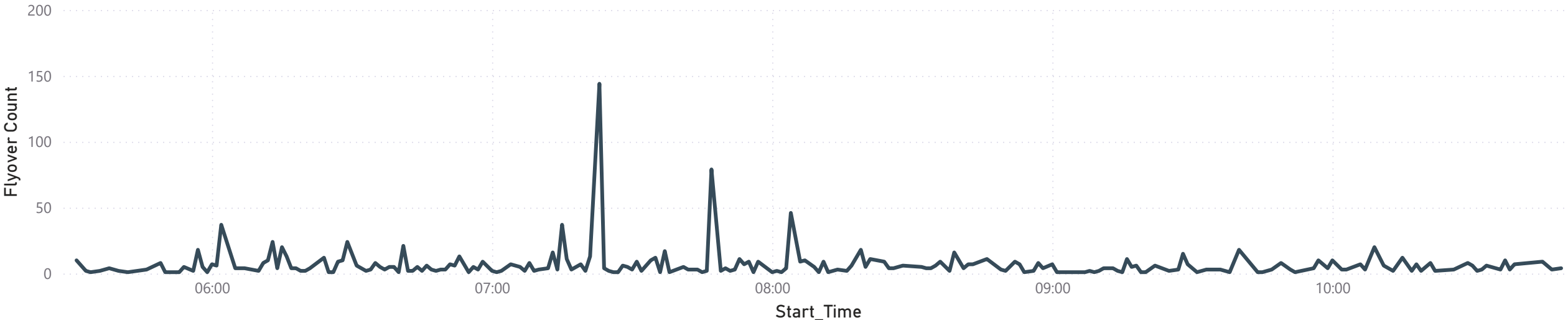
Season

- Spring
- Summer

Observer

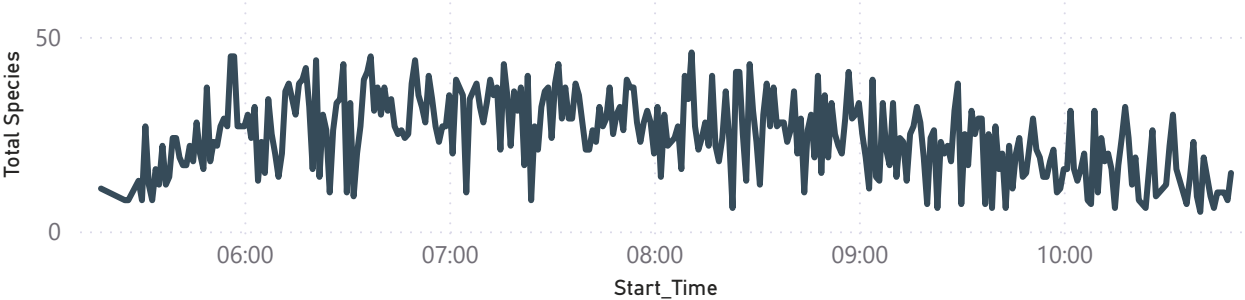
- Elizabeth Oswald
- Kimberly Serno
- Brian Swimelar

Flyover Count by Start\_Time

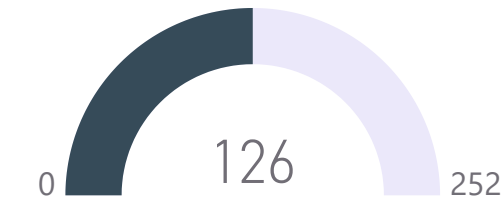


# Species and Location Insights

Total Species by Start\_Time



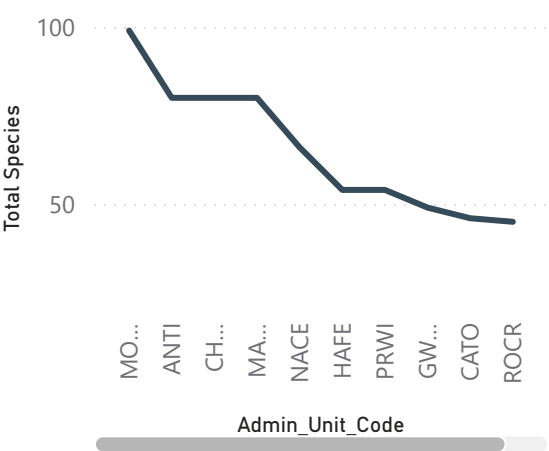
Total Species



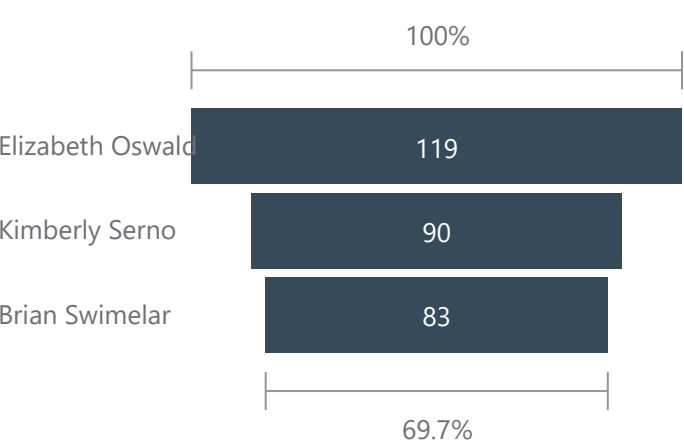
126  
Species by Habitat

Location\_Type  
Forest  
Grassland

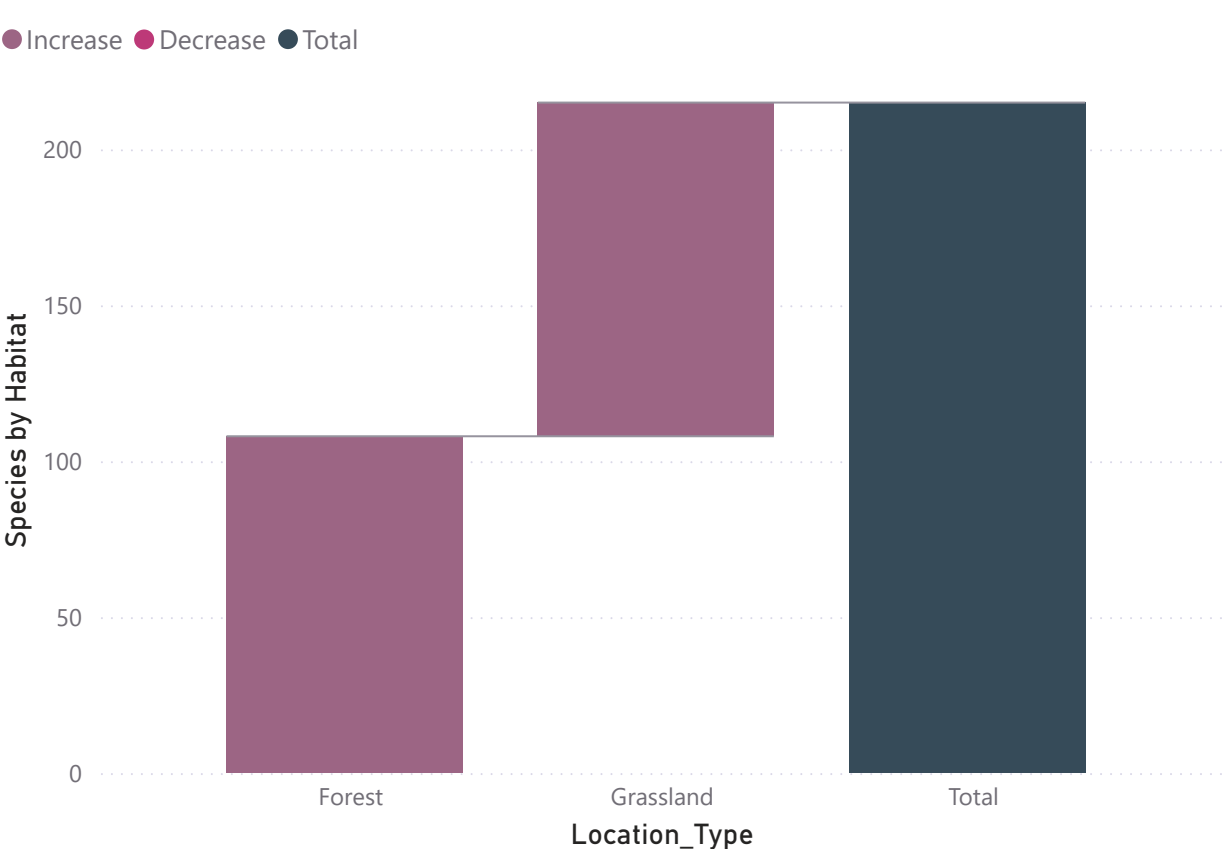
Total Species by Admin\_Unit\_Code



Total Species by Observer



Species by Habitat by Location\_Type



Species Detail Table

Common_Name	Flyover_Observed	Location_Type	Plot_Name	Flyover Percentage	Flyover Count
American Crow	False	Forest	CHOH-0795	0.33	1
American Crow	False	Forest	CHOH-1336	1.00	1
American Crow	False	Forest	MANA-0067	1.00	1
American Crow	False	Forest	ROCR-0145	0.50	1
American Crow	True	Forest	ANTI-0092	1.00	1
American Crow	True	Forest	CHOH-0795	1.00	1
Total				0.09	1486