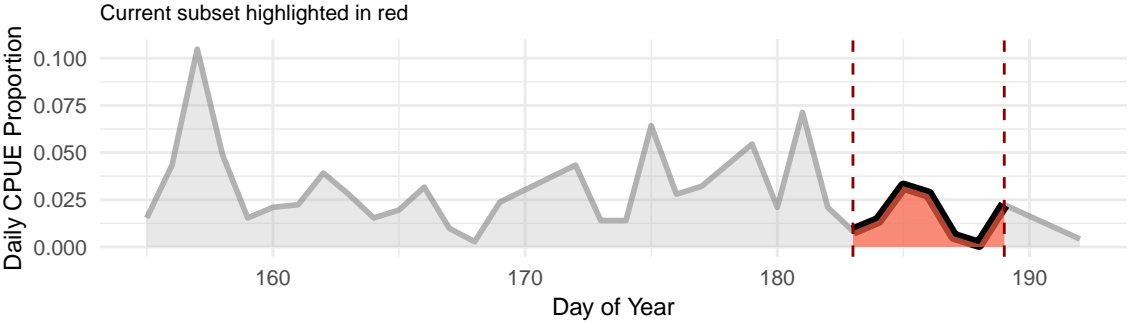
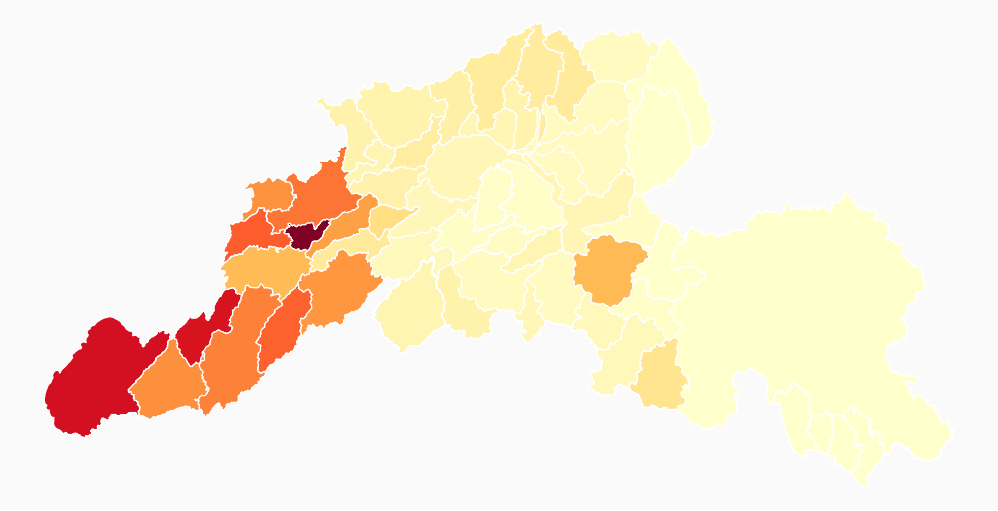


DOY Q4: 183–192

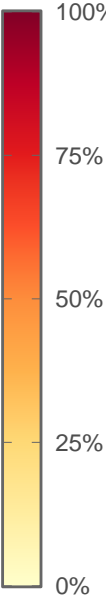


Subset: DOY Q4: 183–192

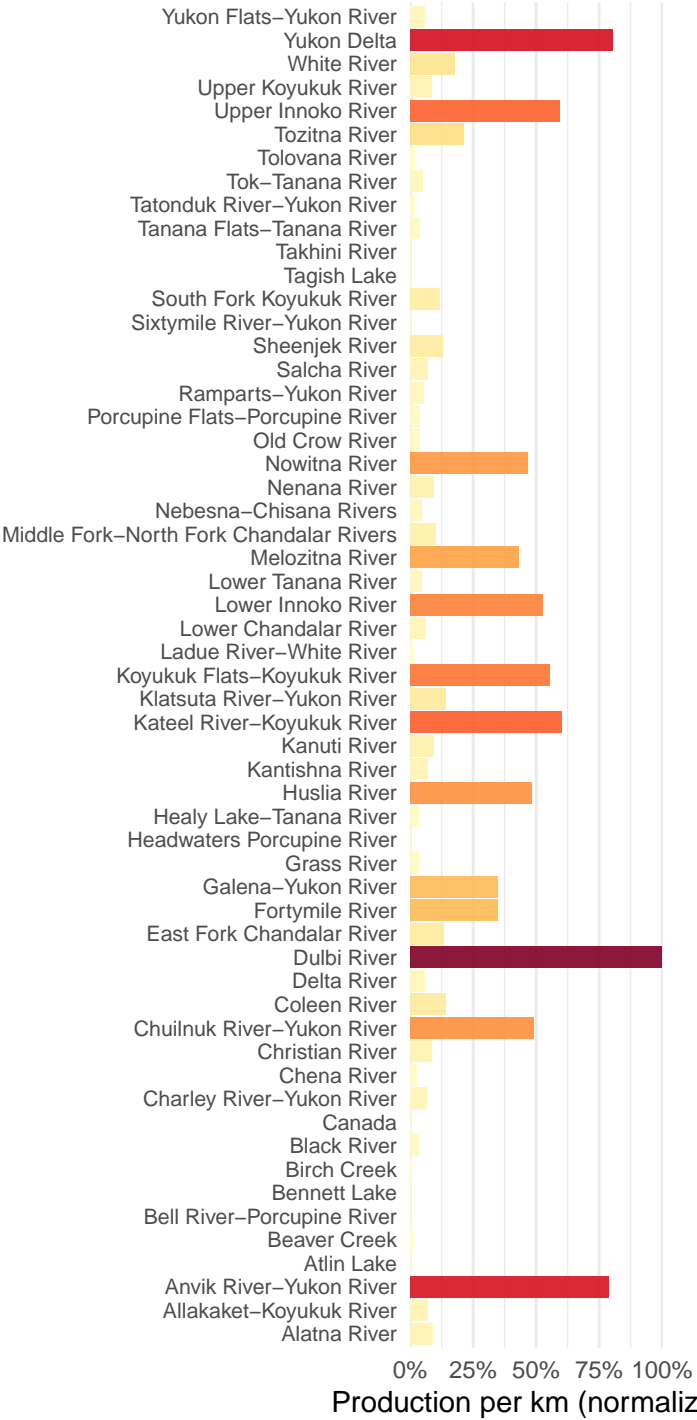
Year 2021 – Watershed: Yukon – Sensitivity: 1e-04



Relative production
per river km



Production per km by HUC 8 (Alphabetical)



0% 25% 50% 75% 100%

Production per km (normalized)