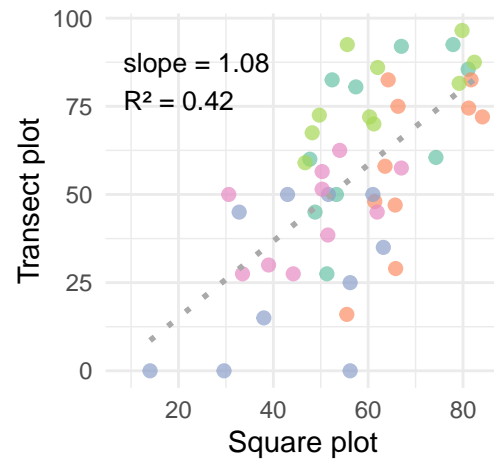
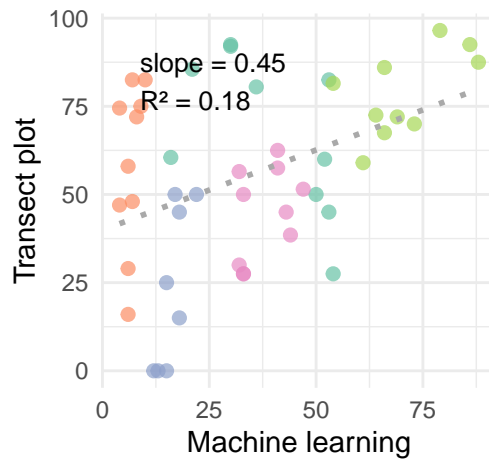
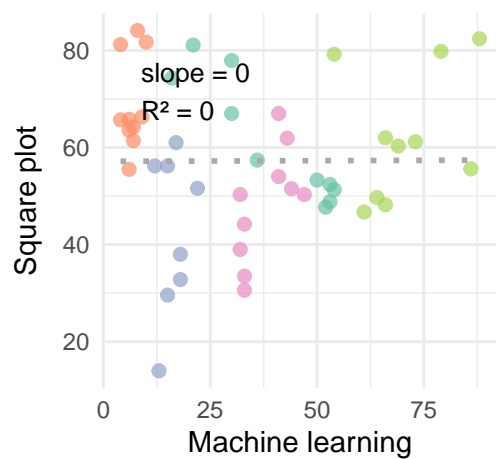
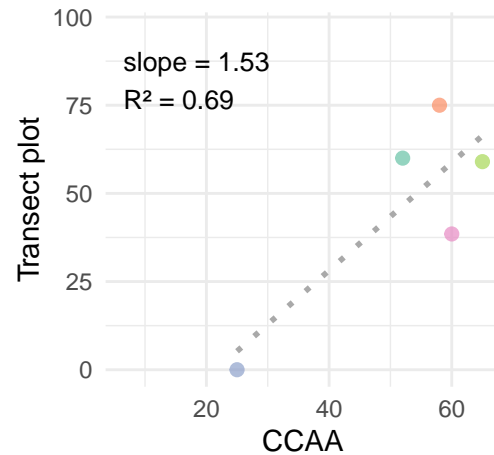
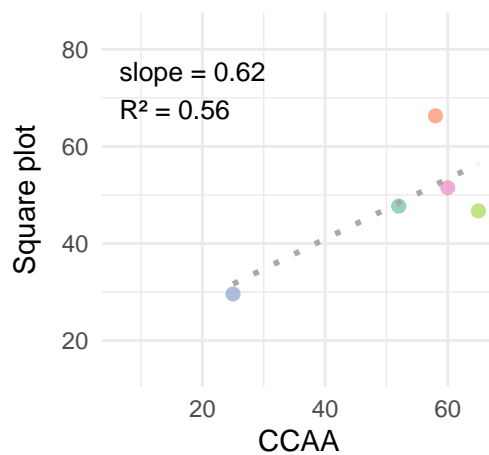
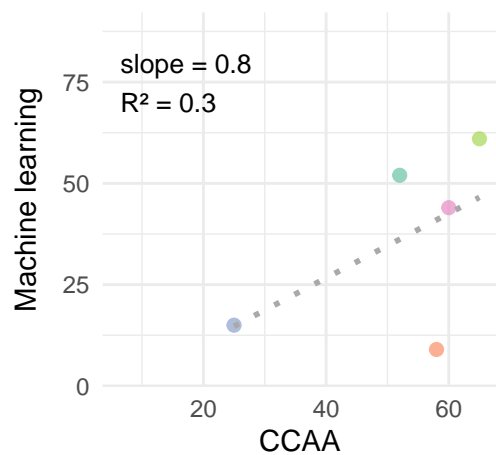


# Estimated grass cover



## Site

- Distribution (OH)
- DOT (OH)
- Gas (OH)
- Solar (MN)
- Transmission (MN)