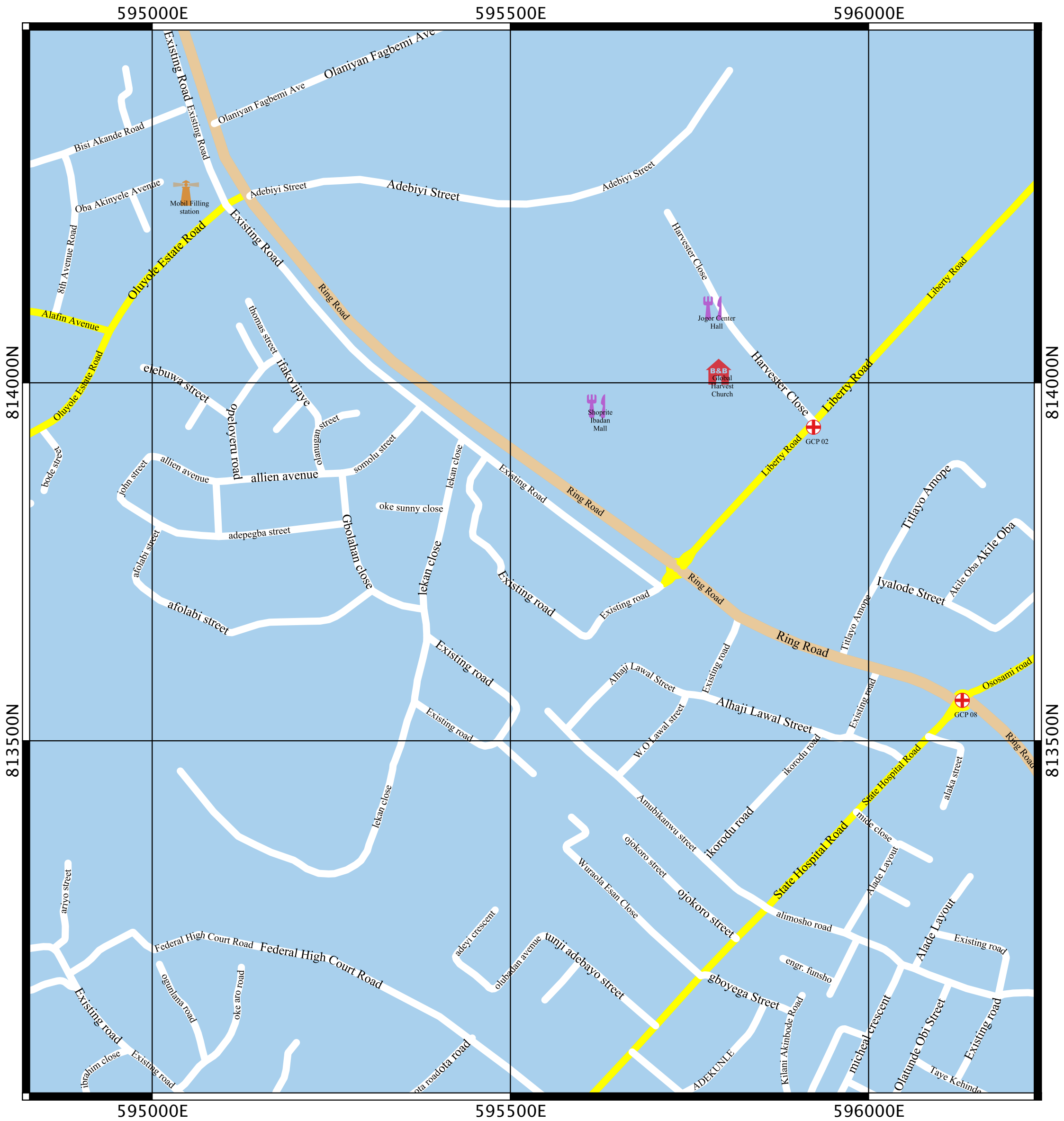

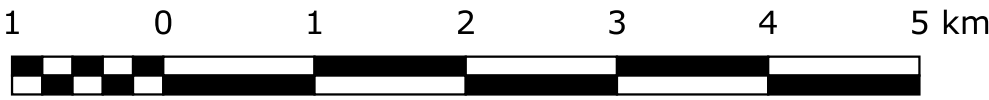


STREET GUIDE MAP OF PART OF OLUYOLE ESTATE IBADAN,  
IBADAN SOUTHWEST LOCAL GOVERNMENT AREA, OYO STATE.

SCALE 1:5,000



**CERTIFICATE**  
I hereby certify that all information given in this project were obtained as a result of observation and measurement made by me on the field and that the survey was carried out in accordance with survey rules and regulation

NAME: OLUNLOYO Olutosin Bidemi  
RANK: Pupil Surveyor

SUPERVISOR: Surv. (Hon). Ireliolu Lanre Sotayo (fnis)

SIGNATURE AND DATE:

**LEGEND**

**POIs**

Bar

Bus stop

Church

GCP

Hospital

Industry

Resturant

School

**Road Type**

TRUNK A : EXPRESS

TRUNK B : MAJOR

TRUNK C : MINOR

SHEET 2 OF 4

ORIGIN : UTM ZONE 31 MINNA DATUM

SEAL