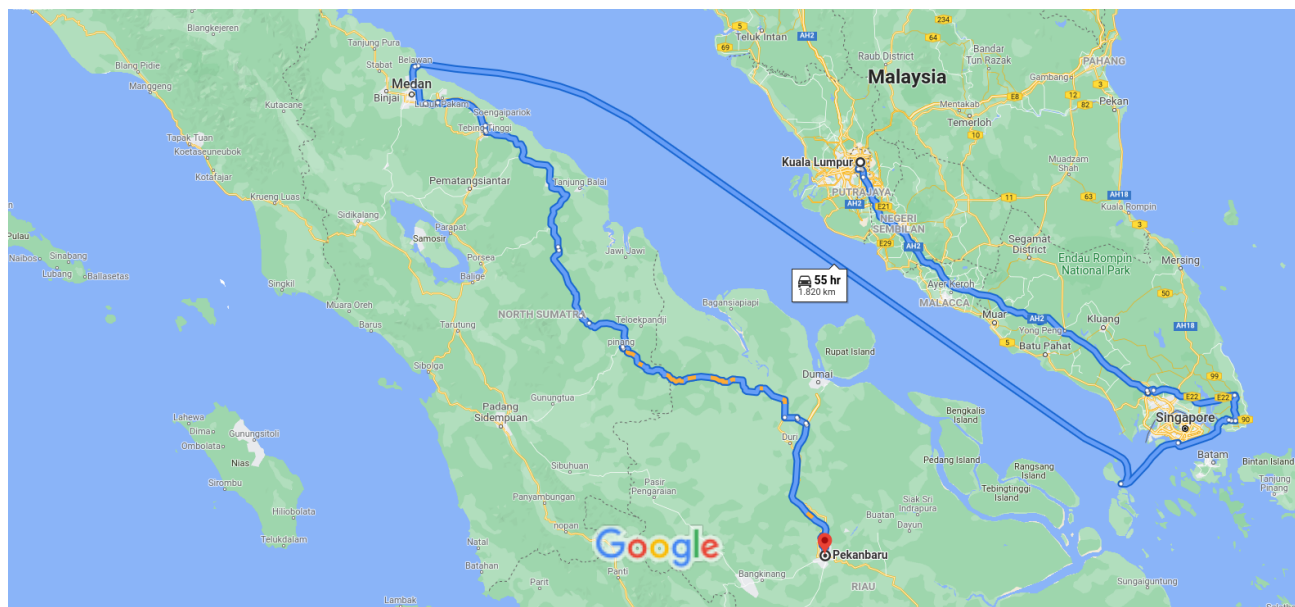




Kuala Lumpur to Pekanbaru

Drive 1,820 km, 55 hr



Map data ©2021 Google 50 km



Kuala Lumpur


Federal Territory of Kuala Lumpur, Malaysia


Follow **Lebuhraya Utara-Selatan/E2** and **Lebuhraya Senai-desaru/E22** to **Jalan Kota Tinggi - Pengerang/Route 92** in **Bandar Penawar**



3 hr 57 min (385 km)



- ↑ 1. Head east on **Jln Damansara**
1.1 km
- ↘ 2. Take the exit toward **Lebuhraya Persekutuan/Petaling Jaya/Shah Alam**
250 m
- ↑ 3. Merge onto **Jln Syed Putra**
3.3 km
- ↑ 4. Keep right at the fork, follow signs for **E10/Lebuhraya NPE/Sungai Besi/Bandar Sunway/Subang Jaya** and merge onto **Lebuhraya Baru Pantai/E10**
 ⚠ Toll road
2.9 km
- ↘ 5. Use the right 2 lanes to take the exit toward **Seremban/Sungai Besi/Kuchai Lama**
 ⚠ Toll road
750 m



-  6. Merge onto Lebuhraya Baru Pantai/E10
 Toll road



 1.4 km
-  7. Take the exit toward Cheras/KLCC/Ampang



 900 m
-  8. Keep right at the fork, follow signs for E2/Seremban/Sg. Besi


 1.1 km
-  9. Keep right and merge onto Lebuhraya Kuala Lumpur - Seremban/E37
 Toll road


 5.9 km
-  10. Continue onto Lebuhraya Utara-Selatan/E2
 Toll road



 290 km
-  11. Take the exit toward Lebuhraya Hubungan Kedua Malaysia - Singapura/E3
 Toll road

 1.3 km
-  12. Continue onto Lebuhraya Hubungan Kedua Malaysia - Singapura/E3
 Toll road

 750 m
-  13. Take exit 304 toward Lapangan Terbang Senai/Ulu Tiram/Pelabuhan Pasir Gudang/Desaru
 Toll road


 350 m
-  14. Continue onto Lebuhraya Hubungan Kedua Malaysia - Singapura


 4.7 km
-  15. Take exit 301A toward Ulu Tiram/Pasir Gudang

 1.4 km
-  16. Continue onto Lebuhraya Senai-desaru/E22
 Toll road


 68.6 km


Continue on Jalan Kota Tinggi - Pengerang/Route 92 to Pengerang


-
- 23 min (25.9 km)
-  17. Turn right onto Jalan Kota Tinggi - Pengerang/Route 92 (signs for Tg. Balau)



 20.5 km
 -  18. Turn right



 3.8 km




-  19. Continue straight

 650 m
-  20. At the roundabout, take the 2nd exit

 260 m
-  21. Turn right


 700 m
-  22. Take the Sebana, MY - Harbourfront, SG ferry
 Toll road


 2 hr 26 min (52.1 km)
-  23. Take the Harbourfront, SG - Tanjung Balai, ID ferry
 Toll road


 1 hr 47 min (55.2 km)
-  24. Take the Belawan - Tj. Balai Karimun/Belawan - Tj. Priok/Tanjung Balai Karimun - Belawan/Tj. Priok - Belawan ferry
 Toll road
 Entering Indonesia

 32 hr (635 km)

Take Jl. Raya Pelabuhan Belawan to Jl. Pelabuhan/Jl. Tol Belmera




- 7 min (3.6 km)
-  25. Continue straight



 350 m
-  26. Turn right

 400 m
-  27. Continue onto Jl. Raya Pelabuhan Belawan

 2.8 km


Continue on Jl. Tol Belmera. Take Jl. Tol Medan - Kuala Namu - Tebing Tinggi, Jl. Lintas Sumatra and Jl. Tol Pekanbaru - Dumai to Jl. Kuini in Pekanbaru


- 13 hr 13 min (663 km)
-  28. At the roundabout, take the 1st exit onto Jl. Pelabuhan/Jl. Tol Belmera
 Continue to follow Jl. Tol Belmera
 Toll road



 14.7 km
-  29. Keep right at the fork to stay on Jl. Tol Belmera
 Toll road


 19.4 km


- 30. Keep right to continue on Jl. Tol Medan - Kuala Namu - Tebing Tinggi, follow signs for Serdang Bedagai/Kualanamu/Tebing Tinggi
⚠ Toll road
9.9 km
- 31. Keep right at the fork to stay on Jl. Tol Medan - Kuala Namu - Tebing Tinggi
⚠ Toll road
44.6 km
- 32. Turn right onto Jl. Lintas Sumatra/Jl. Medan - Pematang Siantar/Jl. Medan - Tebing Tinggi
3.5 km
- 33. Slight left onto Jl. Ahmad Yamin-Tebing Tinggi/Jl. Lintas Sumatra/Jl. Prof. H. M Yamin
1.5 km
- 34. Turn left onto Jl. Lintas Sumatra/Jl. Soekarno - Hatta
📍 Continue to follow Jl. Lintas Sumatra
140 km
- 35. Continue onto Jl. Jenderal Sudirman
3.1 km
- 36. Continue onto Jl. Lintas Sumatra
62.4 km
- 37. Turn right onto Jl. H. Adam Malik
9.9 km
- 38. Turn right onto Jl. H. M. Said/Jl. Lintas Sumatra
📍 Continue to follow Jl. Lintas Sumatra
45.3 km
- 39. Turn left onto Jl. Kalapane
1.1 km
- 40. Turn left onto Jl. Kalapane/Jl. Mesjid Raya
290 m
- 41. Continue onto Jl. Kp. Raja
400 m
- 42. Turn left onto Jl. Jenderal Sudirman/Jl. Lintas Sumatra
📍 Continue to follow Jl. Lintas Sumatra
170 km
- 43. Turn left to stay on Jl. Lintas Sumatra
29 m
- 44. Turn left onto Jl. Duri - Dumai
9.3 km
- 45. Sharp right
1.3 km


-  46. Keep right


6.8 km
-  47. Keep right


1.2 km
-  48. Merge onto Jl. Tol Pekanbaru - Dumai
 Toll road



98.9 km
-  49. Turn left onto Jl. Lintas Sumatra/Jl. Yos Sudarso


5.8 km
-  50. At the roundabout, take the 1st exit onto Jl. Yos Sudarso

3.8 km
-  51. Turn left

1.3 km
-  52. Turn left onto Jl. Paus

1.3 km
-  53. At the roundabout, take the 2nd exit onto Jl. Sembilang


1.6 km
-  54. Turn right onto Jl. Jend. Sudirman
 Pass by Garuda Indonesia (on the left in 4.3 km)


5.7 km
-  55. Use the middle lane to turn right onto Jl. Lintas Sumatra/Jl. Nangka/Jl. Tuanku Tambusai

240 m

Continue on Jl. Kuini. Drive to Jl. Klp.

- 1 min (350 m)

 56. Turn left after Toko Jam Abas Nofi (on the left)

210 m
-  57. Turn right onto Jl. Klp.

120 m

Pekanbaru

Pekanbaru City, Riau, Indonesia

These directions are for planning purposes only. You may find that construction projects, traffic, weather, or other events may cause conditions to differ from the map results, and you should plan your route accordingly. You must obey all signs or notices regarding your route.