

Blackbutt Creek

Orienteering Map


For more information on orienteering, contact
Orienteering NSW Inc. Email: admin@onsw.asn.au;
Phone: 02 8116 9848; Website: www.onsw.asn.au

Please take a mobile phone
Call 000 in emergency

MapRun - Trail Running Circuit

Blackbutt Creek, Gordon





Trail Circuit 4.2 km 130 m

		Start: W side of road junction
1	1	Track and road junction
2	2	Raised Drain on Bare Rock
3	3	W end of track
4	4	Tree trunk (knee high) over track
5	5	Minor creek crossing
6	6	S end of cliff
7	7	Track and road junction
8	8	E bend in track
9	9	Middle track junction
10	10	Stairway
11	11	W side of road junction
12	12	Culvert
13	13	Bend in fence
Navigate 80 m to finish		















Gordon Golf Course
Please do not enter the
purple hashed area

Private Property
Please do not enter

Out of bounds/Forbidden:

Private Property 
Out of bounds 
Out of bounds 
Do not cross or run along 

Legend:

Open land, with trees 
Rough open land, with trees 
Open forest, slow running 
Vegetation: slow, fight 
Watercourses 
Cliffs, rocky ground 
Bare rock, Boulders, Cluster 
Contours, Ditch 
Roads, paved area 
Fire Trail, Track, Indistinct 
Fences: high, low 
Made objects, Bubbler 
Bridge, Pipeline: big, small 
Building, Power line 

Copyright: Bennelong Northside Orienteers 2021
Cartography Richard Pattison 2021
Base Map: NSW Spatial Services (LIDAR, roads/lots)

Scale 1:7,500. Contour Interval 5m

0m 500m



Too dangerous to run
along Lady Game Drive

Killara Golf Course - Please do not enter