



ArcGIS API for Python: Mapping, Visualization, and Analysis

Andrew Chapkowski

2023 ESRI FEDERAL GIS CONFERENCE

What is the ArcGIS API for Python?

- Python library for performing GIS visualization and analysis, spatial data management, and GIS system administration tasks that can run both in an interactive fashion and using scripts.

Parts of the API

- Management
- Analysis
- Visualization
- Data Access and Manipulation



Working with the library

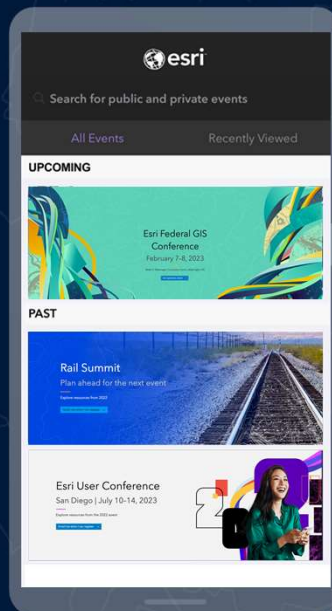


Where to Find Help!

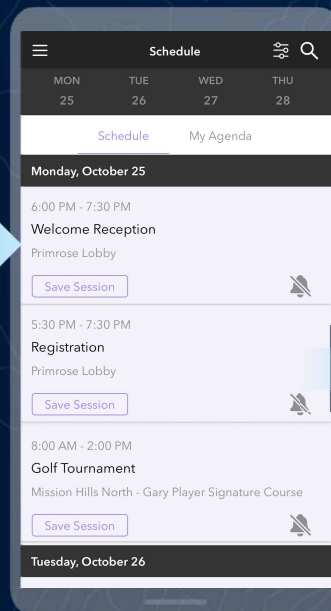
- Official Documentation and Guides: <https://developers.arcgis.com/python/>
 - Samples
 - Guides
 - Tutorials
- Public Github Page: <https://github.com/esri/arcgis-python-api>
 - Submit issues
 - Ask questions

Please Share Your Feedback in the App

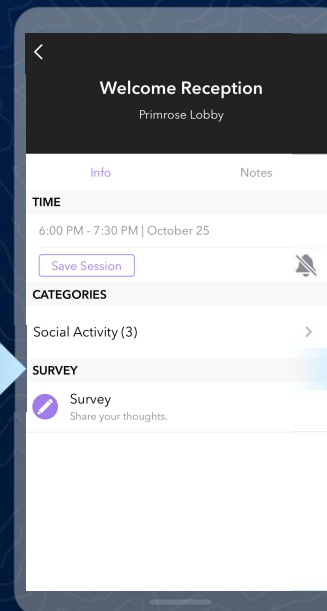
Download the Esri Events app and find your event



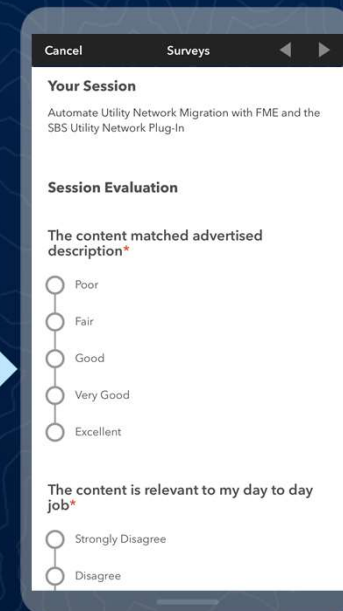
Select the session you attended



Scroll down to "Survey"



Log in to access the survey





esri[®]

**THE
SCIENCE
OF
WHERE[®]**