



TELANGANA FIBER GRID

TELANGANA FIBER GRID

ITE & C GOVERNMENT OF TELANGANA

7th Floor, Splendid Towers, S.P. Road

Opp: Begumpet Police Station,

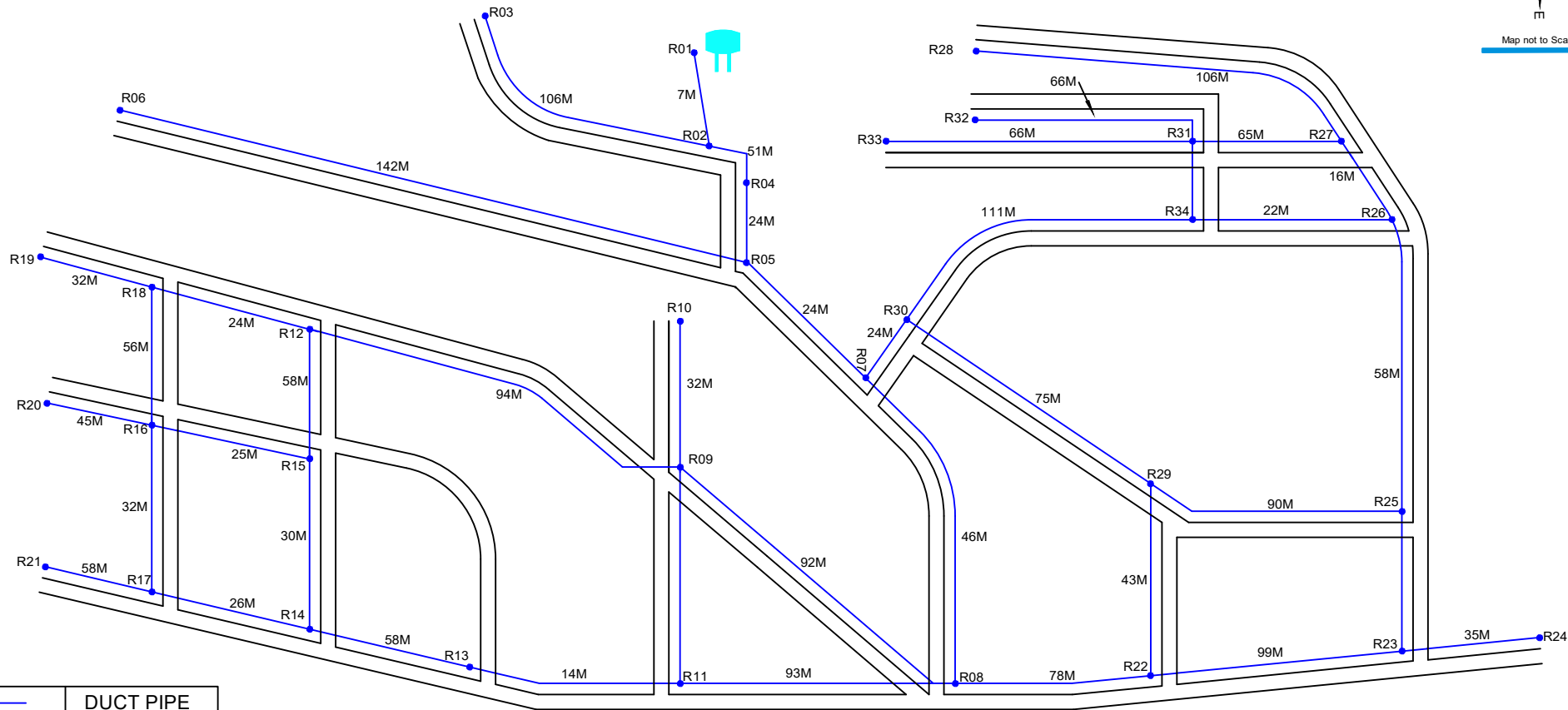
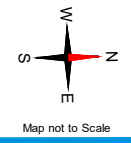
Begumpet, Hyderabad-500016.

AS - BUILT DRAWINGS (ABD)

GOVINDHAPUR

(MOMINPET MANDAL-VIKARABAD DIST.)

SINGLELINE LOOP DIAGRAM FOR GOVINDHAPUR (MOMINPET)

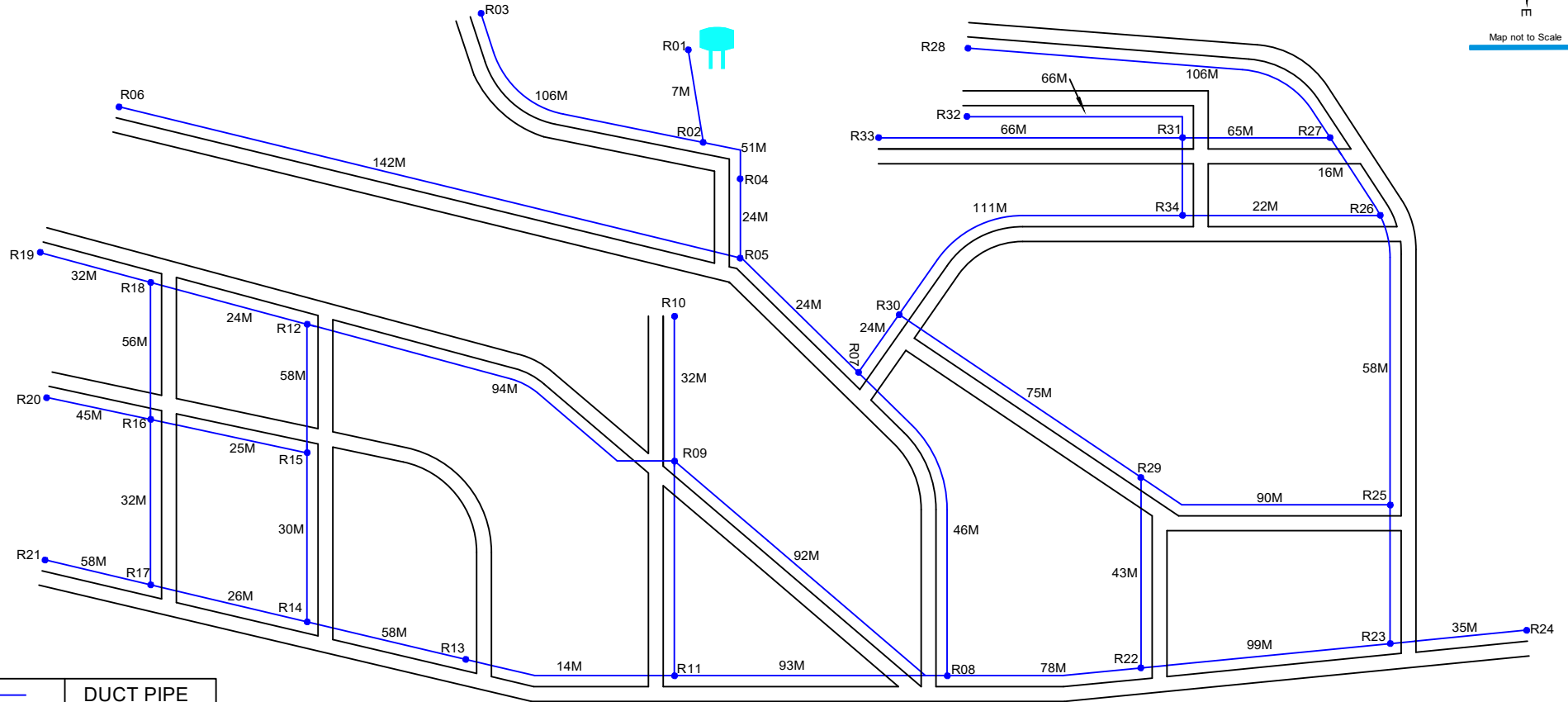
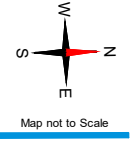


	DUCT PIPE
	ROAD
	G.P OFFICE
	TEMPLE
	HOSPITAL
	SCHOOL
	DUCT GAP

Checked	Designation	Signature

Sheet No. 01
Route Distance : 2310 M

DUCTLAYING ROUTE DIAGRAM FOR GOVINDHAPUR (MOMINPET)



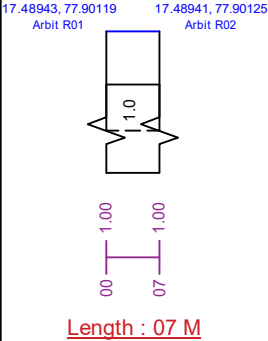
	DUCT PIPE
	ROAD
	OHSR
	G.P. OFFICE
	TEMPLE
	HOSPITAL
	SCHOOL
	DUCT GAP

Checked	Designation	Signature

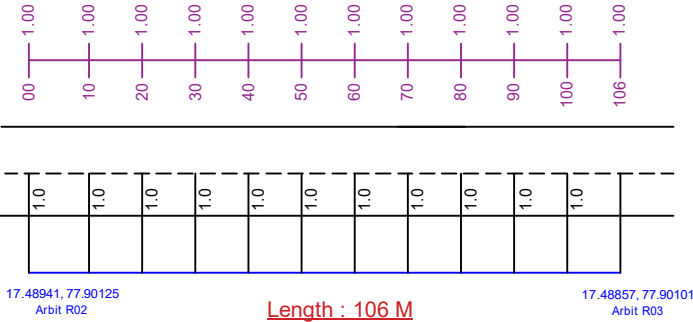
Sheet No. 01
Route Distance : 2310 M

ROAD OFFSET DETAILING FOR GOVINDHAPUR (MOMINPET)

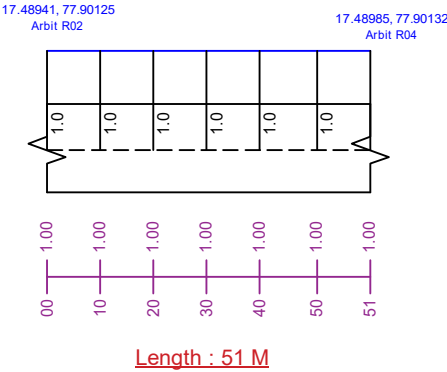
Arb : R01-R02



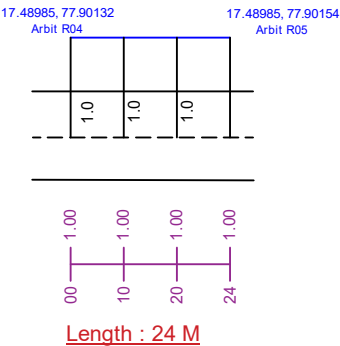
Arb : R02-R03



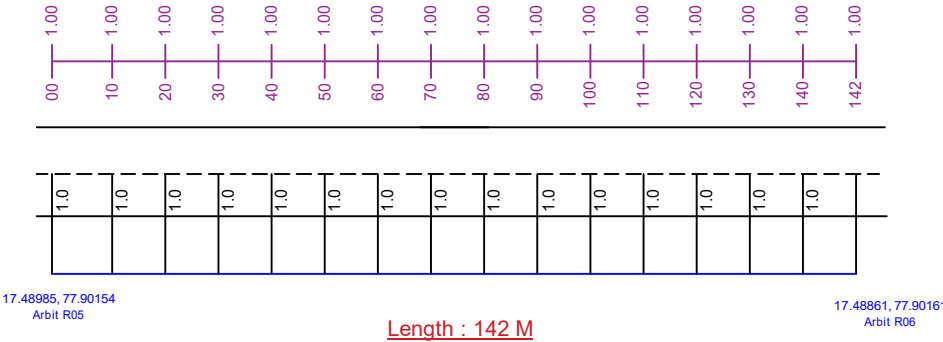
Arb : R02-R04



Arb : R04-R05



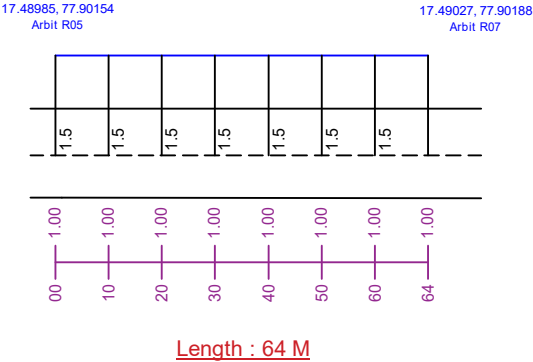
Arb : R05-R06



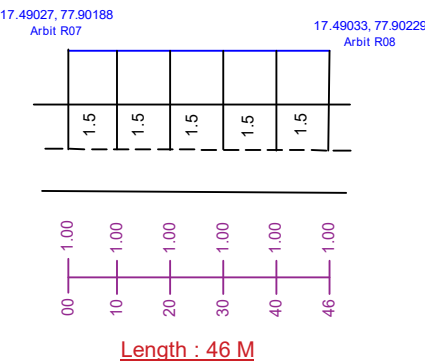
Checked	Designation	Signature

ROAD OFFSET DETAILING FOR GOVINDHAPUR (MOMINPET)

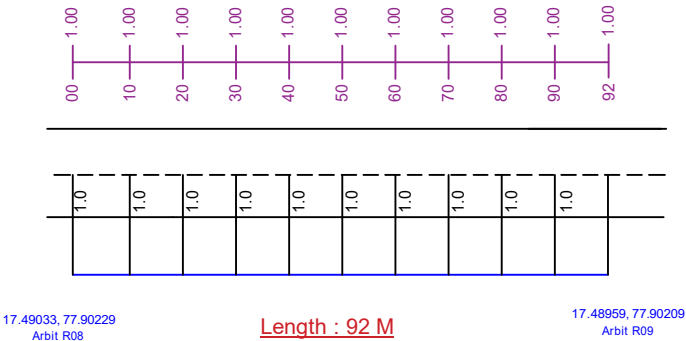
Arb : R05-R07



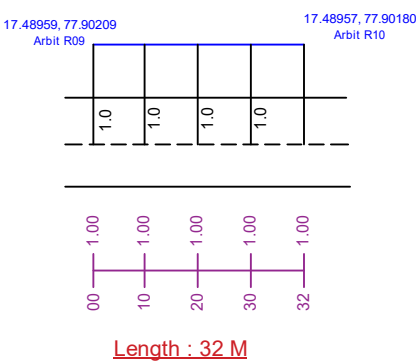
Arb : R07-R08



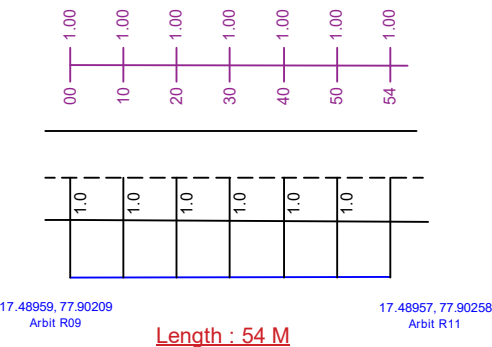
Arb : R08-R09



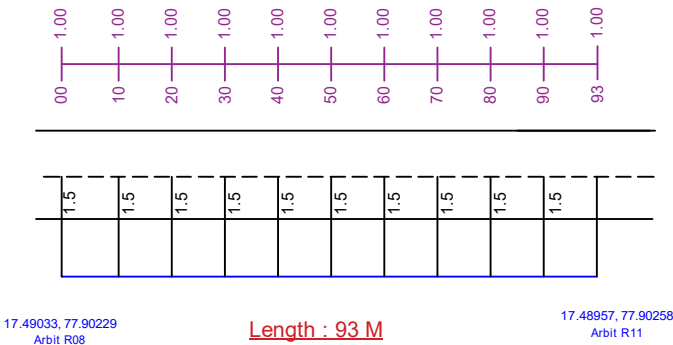
Arb : R09-R10



Arb : R09-R11



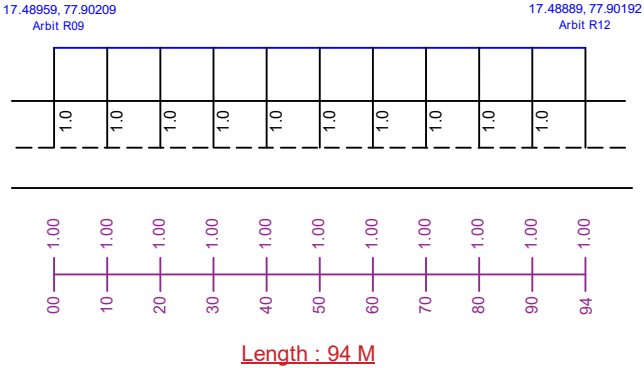
Arb : R08-R11



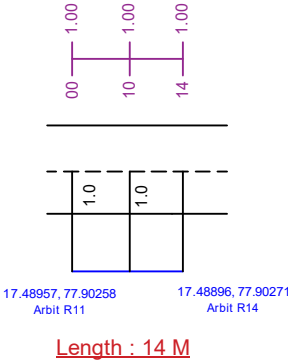
Checked	Designation	Signature

ROAD OFFSET DETAILING FOR GOVINDHAPUR (MOMINPET)

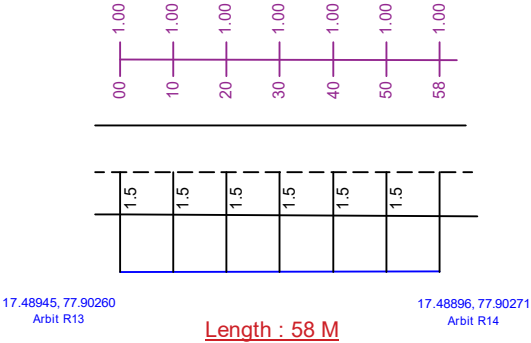
Arb : R09-R12



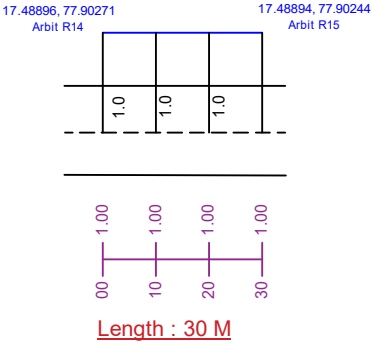
Arb : R11-R14



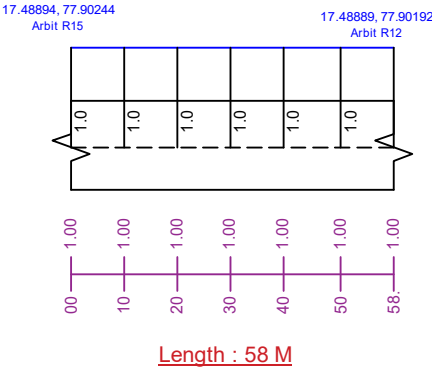
Arb : R13-R14



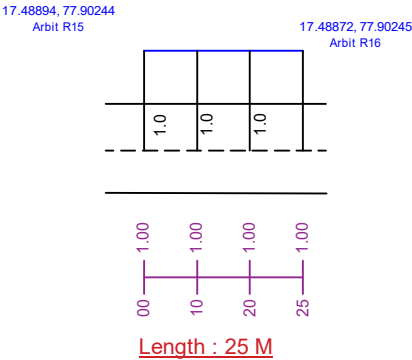
Arb : R14-R15



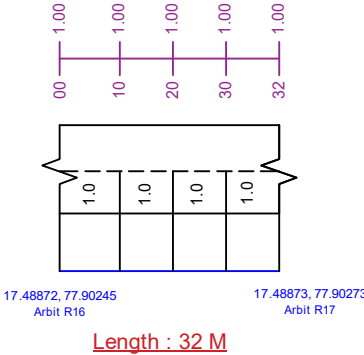
Arb : R15-R12



Arb : R15-R16



Arb : R16-R17



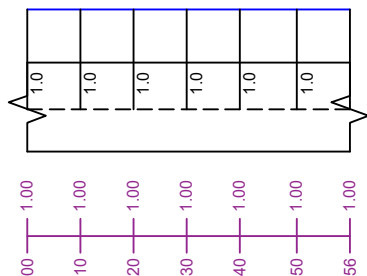
Checked	Designation	Signature

ROAD OFFSET DETAILING FOR GOVINDHAPUR (MOMINPET)

Arb : R16-R18

17.48872, 77.90245
Arbit R16

17.48869, 77.90193
Arbit R18

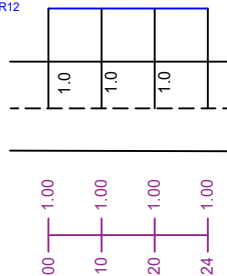


Length : 56 M

Arb : R12-R18

17.48889, 77.90192
Arbit R12

17.48869, 77.90193
Arbit R18

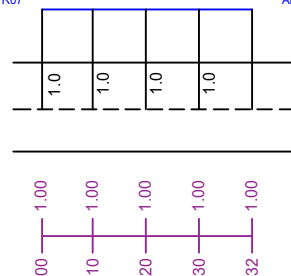


Length : 24 M

Arb : R18-R19

17.26520, 77.46922
Arbit R07

17.26520, 77.46922
Arbit R07

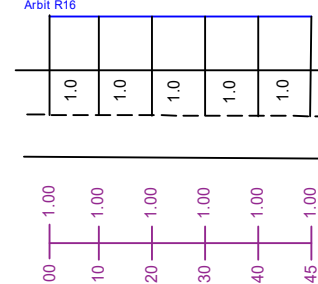


Length : 32 M

Arb : R16-R20

17.48872, 77.90245
Arbit R16

17.48833, 77.90247
Arbit R20

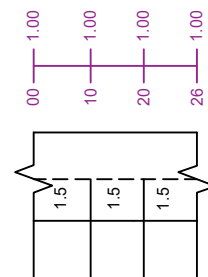


Length : 45 M

Arb : R14-R17

17.48896, 77.90271
Arbit R14

17.48873, 77.90273
Arbit R17

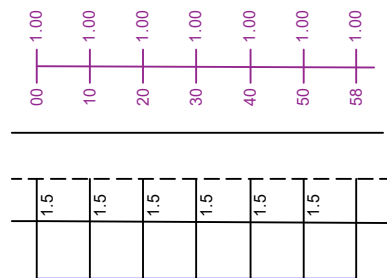


Length : 26 M

Arb : R17-R21

17.48873, 77.90273
Arbit R17

17.48823, 77.90273
Arbit R21

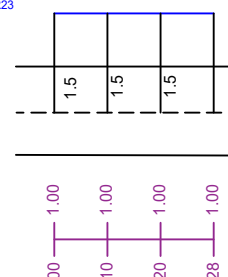


Length : 58 M

Arb : R23-R25

17.49187, 77.90201
Arbit R23

17.49182, 77.90178
Arbit R25

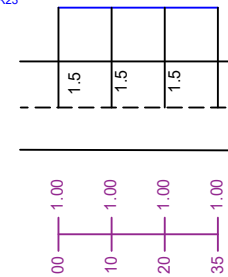


Length : 28 M

Arb : R23-R24

17.49187, 77.90201
Arbit R23

17.49219, 77.90203
Arbit R24



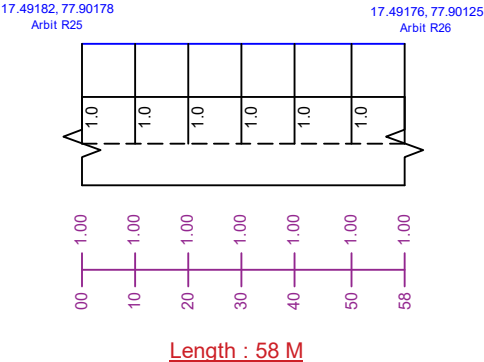
Length : 35 M

Sheet No. 04
Route Distance : 2310 M

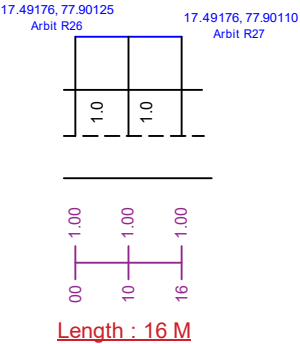
Checked	Designation	Signature

ROAD OFFSET DETAILING FOR GOVINDHAPUR (MOMINPET)

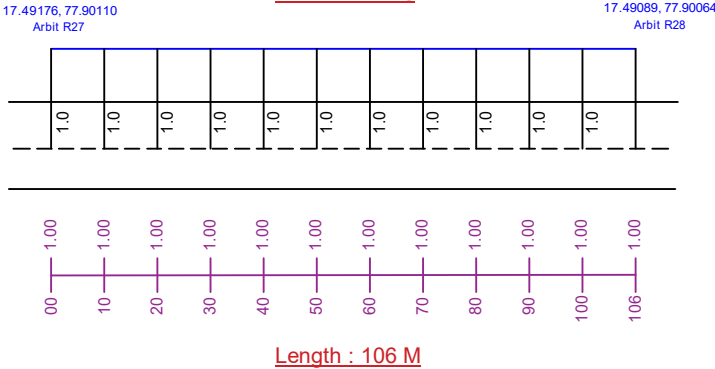
Arb : R25-R26



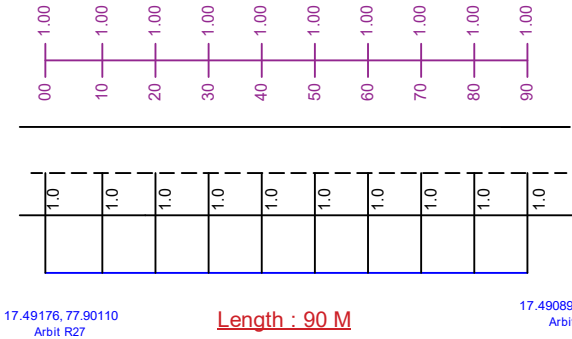
Arb : R26-R27



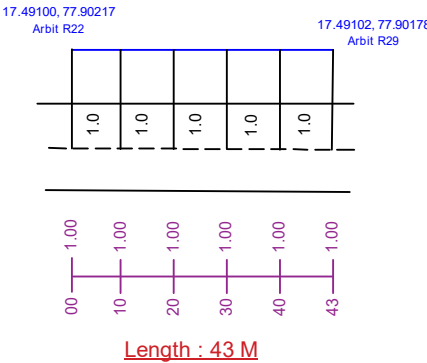
Arb : R27-R28



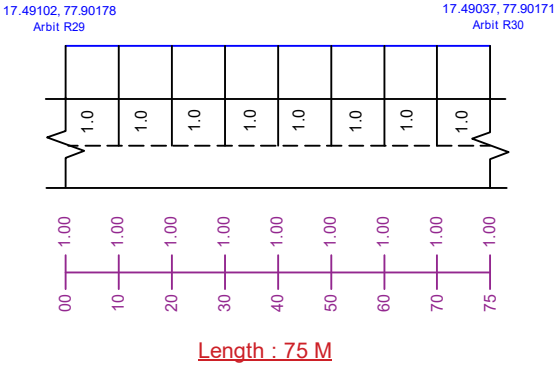
Arb : R27-R28



Arb : R22-R29



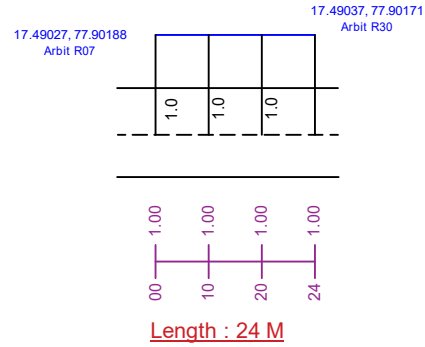
Arb : R29-R30



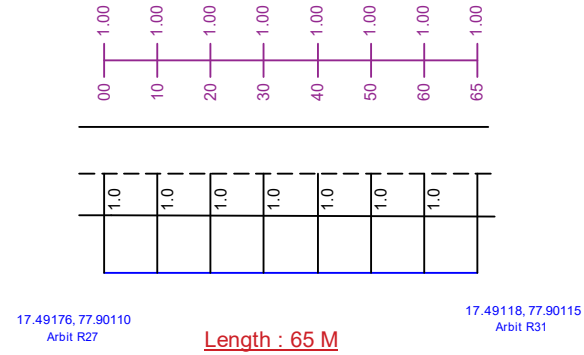
Checked	Designation	Signature

ROAD OFFSET DETAILING FOR GOVINDHAPUR (MOMINPET)

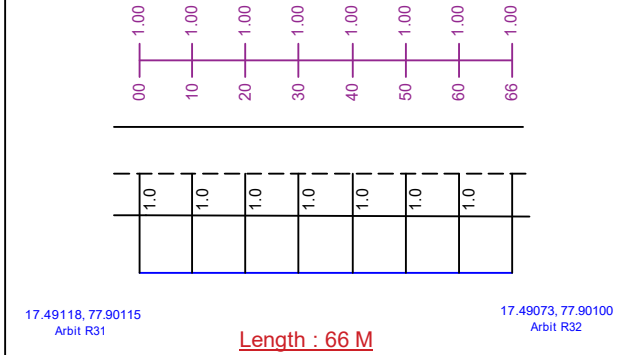
Arb : R07-R30



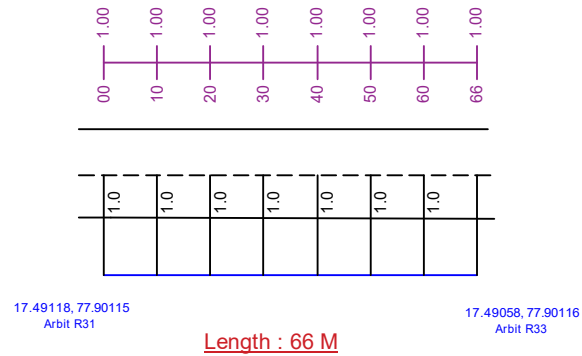
Arb : R27-R31



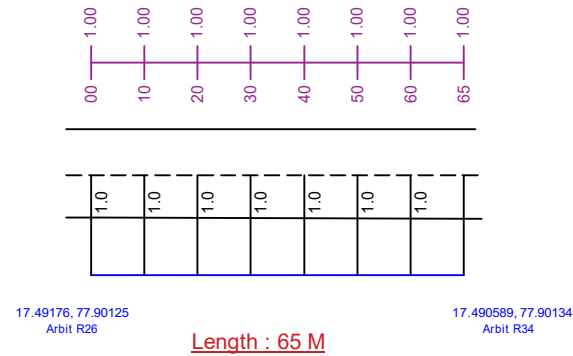
Arb : R31-R32



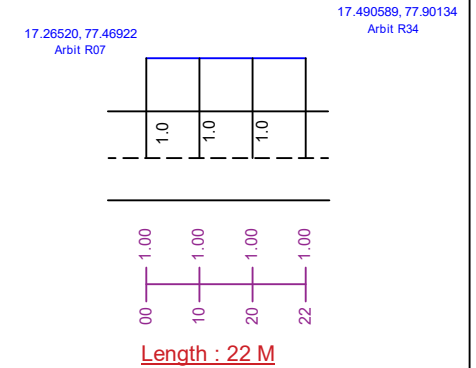
Arb : R31-R33



Arb : R26-R34



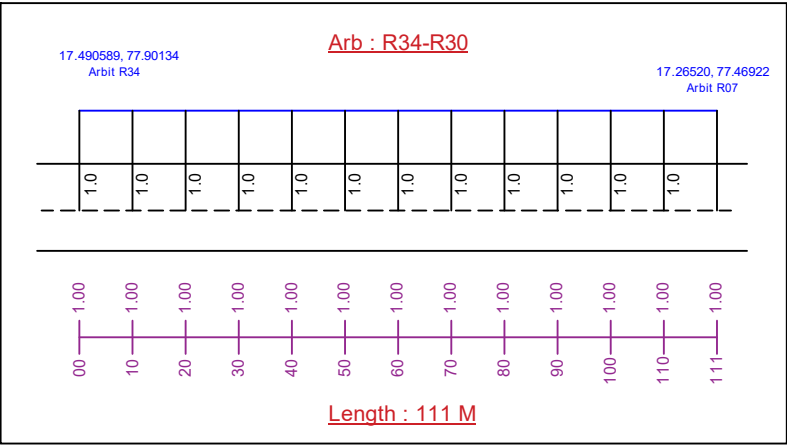
Arb : R31-R34



Checked	Designation	Signature

Sheet No. 06
Route Distance : 2310 M

ROAD OFFSET DETAILING FOR GOVINDHAPUR (MOMINPET)



Sheet No. 07
Route Distance : 2310 M

Checked	Designation	Signature