
	human_indic
123 	parcel_survey_id
123	survey_id
ABC	parcel_survey_type
ABC	parcel_residence_
ABC	parcel_social_clas
ABC	parcel_appearanc
ABC	parcel_orderlines
<input checked="" type="checkbox"/>	presence_of_bird
<input checked="" type="checkbox"/>	presence_of_wate
<input checked="" type="checkbox"/>	presence_of_porc
<input checked="" type="checkbox"/>	presence_of_cats
<input checked="" type="checkbox"/>	presence_of_dogs
<input checked="" type="checkbox"/>	presence_of_pet_
<input checked="" type="checkbox"/>	presence_of_statu
<input checked="" type="checkbox"/>	presence_of_flagr

soil_center_cores	
123	center_core_id
123	soil_sample_id
123	core_height_cm
123	soil_bulkdensity_fw
123	dw_more_2_mm
123	dw_less_2_mm
123	plant_matter
123	conductivity
123	ph_value
123	pan
123	pan_plus_fw
123	pan_plus_dw60
123	pan_plus_dw105
123	soil_texture_fw
123	temperature
123	r05
123	r1
123	t1
123	r90
123	t90
123	r1440
123	t1440
ABC	notes
123	cal_texture_fw
123	cal_temp
123	cal_r05
123	cal_r1
123	cal_t1
123	cal_r90
123	cal_t90
123	cal_r1440
123	cal_t1440

soil_samples	
123	soil_sample_id
123	survey_id
ABC	location_descripor
ABC	sampling_notes
	timestamp_val
ABC	location_description_north
ABC	location_description_south
ABC	location_description_west
ABC	location_description_east
ABC	location_description_center
123	north_utm_lat
123	north_utm_long
123	north_utm_altitude
123	north_utm_accuracy
123	south_utm_lat

	presence_of_hay
	presence_of_cars
	presence_of_pott
	presence_of_play
	presence_of_lawn
	presence_of_furn
	presence_of_river
	presence_of_yard
	presence_of_litter
	presence_of_veg
	presence_of_yard
	presence_of_light
	presence_of_othe
	presence_of_irrig
	presence_of_irrig
	presence_of_irrig
123	cv_landsc_type_id
123	cv_amount_grass
123	cv_weed_grass_id
123	cv_weed_xeric_id
	presence_of_wee
ABC	parcel_pruning_tr
ABC	parcel_pruning_sl
ABC	parcel_grass_patc
123	parcel_percent_liv
123	parcel_percent_ba
123	parcel_percent_de
123	parcel_percent_w
123	parcel_percent_ot
123	parcel_percent_no
123	parcel_percent_lit
123	parcel_percent_sc
123	parcel_percent_m
123	parcel_percent_se
123	cv_lawn_health_id
123	cv_lawn_quality_id
	presence_of_lawn
	presence_of_rece
123	parcel_grass_heig
123	parcel_weed_heig
ABC	parcel_feature_co
	timestamp_val

core
yard
ed_plani
_equip
_ornaments
iture
_bed
_topography
litter
_tools
_posi
r
ation_flooc
ation_drip
ation_hose
ation_sprinklers
_id
ds_other
rees
hrubs
thiness
ving_grass
are
ead
eed
her
o_stress
tle_stress
ome_stress
oderate_stress
evere_stress
c
_trimmed
nt_cut
ght
ght
mmments

cv_parcel_landscape_type
123 cv_landsc_type_id
ABC cv_landsc_type_code
ABC cv_landsc_type_descriptor
timestamp_val

cv_parcel_lawn_health
123 cv_lawn_health_id
ABC cv_lawn_health_code
ABC cv_lawn_health_descriptor
timestamp_val

cv_parcel_lawn_quality
123 cv_lawn_quality_id
ABC cv_lawn_quality_code
ABC cv_lawn_quality_descriptor
timestamp_val

sites_access_info
123 site_access_id
123 site_id
date_updated
first_name
last_name
organization
address_1
address_2
address_3
city
zip
access_code
notes
address_id
major_street1
major_street2
timestamp_val

sites
123 site_id
site_code
research_focus
latitude
longitude
elevation
slope
aspect
usgs_soilmap_mukey1
usgs_soilmap_cokey
census_1990_blk_groupic
census_1990_area_name1990
censu_lter27_survey2000
distance_mukew_center

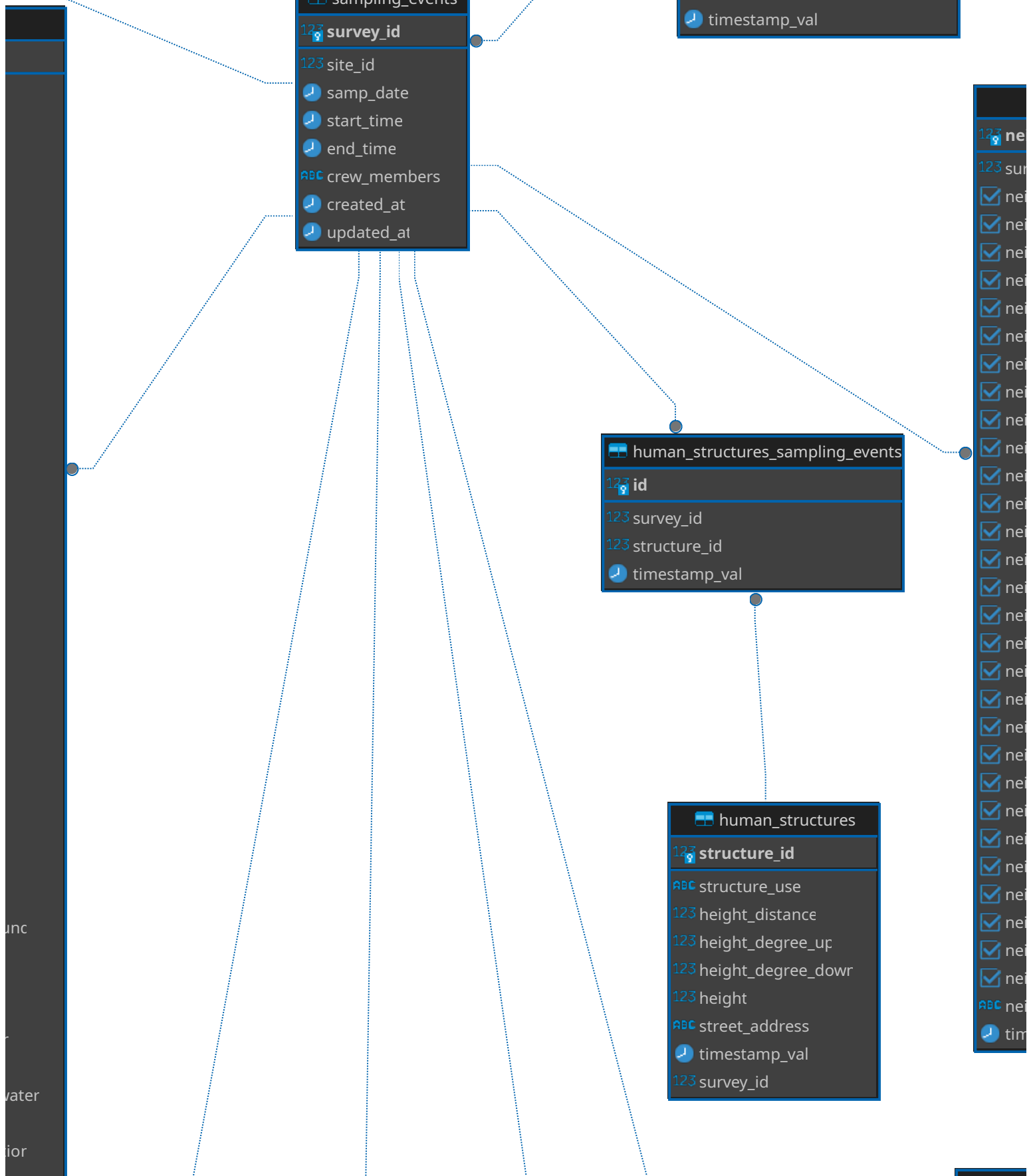
123	cal_run_date
-----	--------------


123	soil_perimeter_cores
123	deep_core_id
123	soil_sample_id
ABC	deep_core_type
123	pan
123	pan_plus_fw
123	pan_plus_dw60
123	pan_plus_aw
123	soil_n_fw
123	n_extract_volume
123	nh4_n
123	no3_n
123	soil_p_fw
123	p_extract_volume
123	po4_p
123	percent_total_c
123	percent_inorg_c
123	percent_total_n

123	south_utm_long
123	south_utm_altitude
123	south_utm_accuracy
123	west_utm_lat
123	west_utm_long
123	west_utm_altitude
123	west_utm_accuracy
123	east_utm_lat
123	east_utm_long
123	east_utm_altitude
123	east_utm_accuracy
123	center_utm_lat
123	center_utm_long
123	center_utm_altitude
123	center_utm_accuracy

	human_indicators
123	human_survey_id
123	survey_id
123	vegetation_rope_length
<input checked="" type="checkbox"/>	human_presence_of_path
ABC	human_footprints
ABC	human_bike_tracks
ABC	human_off_road_vehicle
ABC	human_small_litter
ABC	human_dumped_trash_bags
ABC	human_abandoned_vehicles
ABC	human_graffiti
ABC	human_injured_plants
ABC	human_informal_play
ABC	human_informal_recreation
ABC	human_informal_living
ABC	human_sports_equipment
123	human_number_cars
123	human_number_motorcycles
123	human_number_bicycles
123	human_number_houses
123	human_number_rvs
ABC	human_social_class
ABC	appears_maintained
ABC	appears_professional
ABC	appears_healthy
ABC	appears_injured
<input checked="" type="checkbox"/>	presence_of_open_ground
<input checked="" type="checkbox"/>	presence_of_trees
<input checked="" type="checkbox"/>	presence_of_shrubs
<input checked="" type="checkbox"/>	presence_of_cacti_succ
<input checked="" type="checkbox"/>	presence_of_lawn
<input checked="" type="checkbox"/>	presence_of_herbaceous_ground
<input checked="" type="checkbox"/>	presence_of_other
<input checked="" type="checkbox"/>	presence_of_hand_water
<input checked="" type="checkbox"/>	presence_of_drip_water
<input checked="" type="checkbox"/>	presence_of_overhead_water
<input checked="" type="checkbox"/>	presence_of_flood_water
<input checked="" type="checkbox"/>	presence_of_subterranean_water
<input checked="" type="checkbox"/>	presence_of_no_water
<input checked="" type="checkbox"/>	presence_of_pervious_irrigation
ABC	weather_on_the_day

	insect_taxon_list
123	insect_taxon_id
ABC	insect_taxon_code
ABC	arth_class
ABC	arth_order
ABC	arth_family
ABC	arth_genus_subgenus
ABC	old_name
ABC	insect_scientific_name
	timestamp_val



 human_indicators_neighborhoods

neighborhood_survey_id

survey_id

gh_social_class_poor

gh_social_class_rich

gh_social_class_upper_middle

gh_social_class_working_lower

gh_buildings_residential

gh_buildings_commercial

gh_buildings_institutional

gh_buildings_industrial

gh_residence_apartments

gh_residence_multi_family

gh_residence_single_family

gh_irrigation_drip_trickle

gh_irrigation_flood_hands

gh_irrigation_overhead_spray

gh_yard_upkeep_good

gh_yard_upkeep_poor

gh_yard_upkeep_professionally_maintained

gh_landscape_mesic

gh_landscape_mixed

gh_landscape_xeric

gh_landscape_turf_present

gh_traffic_collector_street

gh_traffic_cul_de_sac

gh_traffic_dirt_road

gh_traffic_freeway_expressway

gh_traffic_highway



gh_traffic_major_city_road




gh_traffic_none





gh_traffic_paved_local_street














gh_notes















timestamp_val














	sweepnet_sample_insect_counts
123	insect_count_id
123	sweepnet_sample_id
123	insect_taxon_ic
123	count_of_insect
	timestamp_val




	weather_recent_rain_notes
	general_description
	timestamp_val





	soil_traacs
123	id
123	soil_sample_id
	deep_core_type
123	sample_sequence
	sample_id
123	sample_set
123	conc_mg_l
123	survey_year
	analyte



	admin_users
123	id
	email
	encrypted_password
	reset_password_token
	reset_password_sent_at
	remember_created_at
123	sign_in_count
	current_sign_in_at
	last_sign_in_at
	current_sign_in_ip
	last_sign_in_ip
	created_at
	updated_at
	username

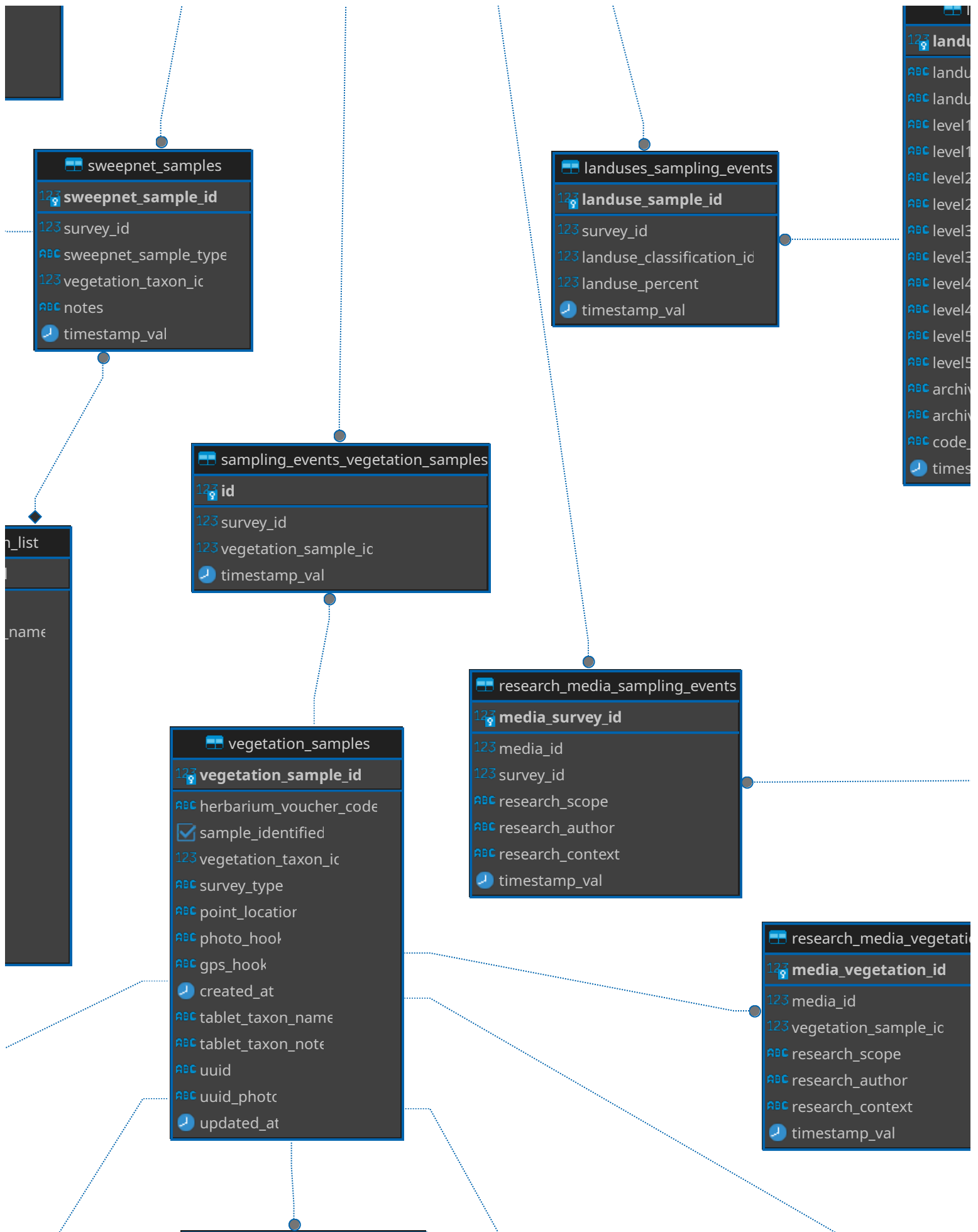
	vegetation_taxon
123	vegetation_taxon_id
	lter_taxon_ic
	vegetation_scientific
	common_name
	taxonomic_family
	genus
	species
	subspecies
	origin
	author
	curname
	type
	native
123	asu_itis
	timestamp_val

	soil_lachat
123	id
123	soil_sample_id
	deep_core_type
	sample_id
	sample_type
123	replicate_number
123	repeat_number
	cup_number
123	manual_dilution_factor
123	auto_dilution_factor
	weight_units
	weight
	units
	detection_date
	detection_time
	user_name
	run_file_name
	description
123	channel_number

	perimeter_cores
123	soil_sample_id
	site_code
	deep_core_type
123	pan_weight
123	pan_fresh_soil
123	pan_dry_soil
123	pan_ashed_soil
123	soil_fresh_weight_r
123	extract_volume_n
123	nitrate_nitroger
123	ammonia
123	soil_fresh_weight_p
123	extract_volume_p
123	phosphate

	cv_plant_count_survey_types
123	plant_count_type_id
	plant_count_type_code
	plant_count_type_description
	timestamp_val

	vegetation_survey_plant_counts
123	plant_count_id
123	vegetation_sample_id
123	plant_count_type_id
123	count_survey_value
	timestamp_val



landuse_classification
use_classification_id
use_code
use_label
_code
_label
2_code
2_label
3_code
3_label
4_code
4_label
5_code
5_label
ved_mag_landuse_code
ved_mag_landuse_label
_source
tamp_val




on_samples






research_media
media_id
category
media_type_ic
mime_type
sort_order
slug
uri
thumbnail_ur
media_title
media_description
accreditation
alt_text
creation_date
json
sha256_hash
file_source
timestamp_val
uuid

ABC	analyte_name
123	peak_concentration
123	determined_conc
ABC	concentration_unit
123	peak_area
123	peak_height
ABC	calibration_equation
123	retention_time
123	inject_to_peak_start
123	conc_x_adf
123	conc_x_mdf
123	conc_x_adf_x_mdf
123	survey_year

123	soil_fresh_weight_cr
123	percent_total_c
123	percent_inorganic_c
123	percent_total_r

timestamp_val

 vegetation_survey_shrub_perennials
123  shrub_perennial_id
123vegetation_sample_ic
123vegetation_shape_ic
123vegetation_classification_ic
123height
123height_distance
123height_degree_up
123height_degree_dowr
123width_ns
123width_ew
123stem_diameter
123distance_ns
ABCdirection_ns
123distance_ew
ABCdirection_ew
 timestamp_val

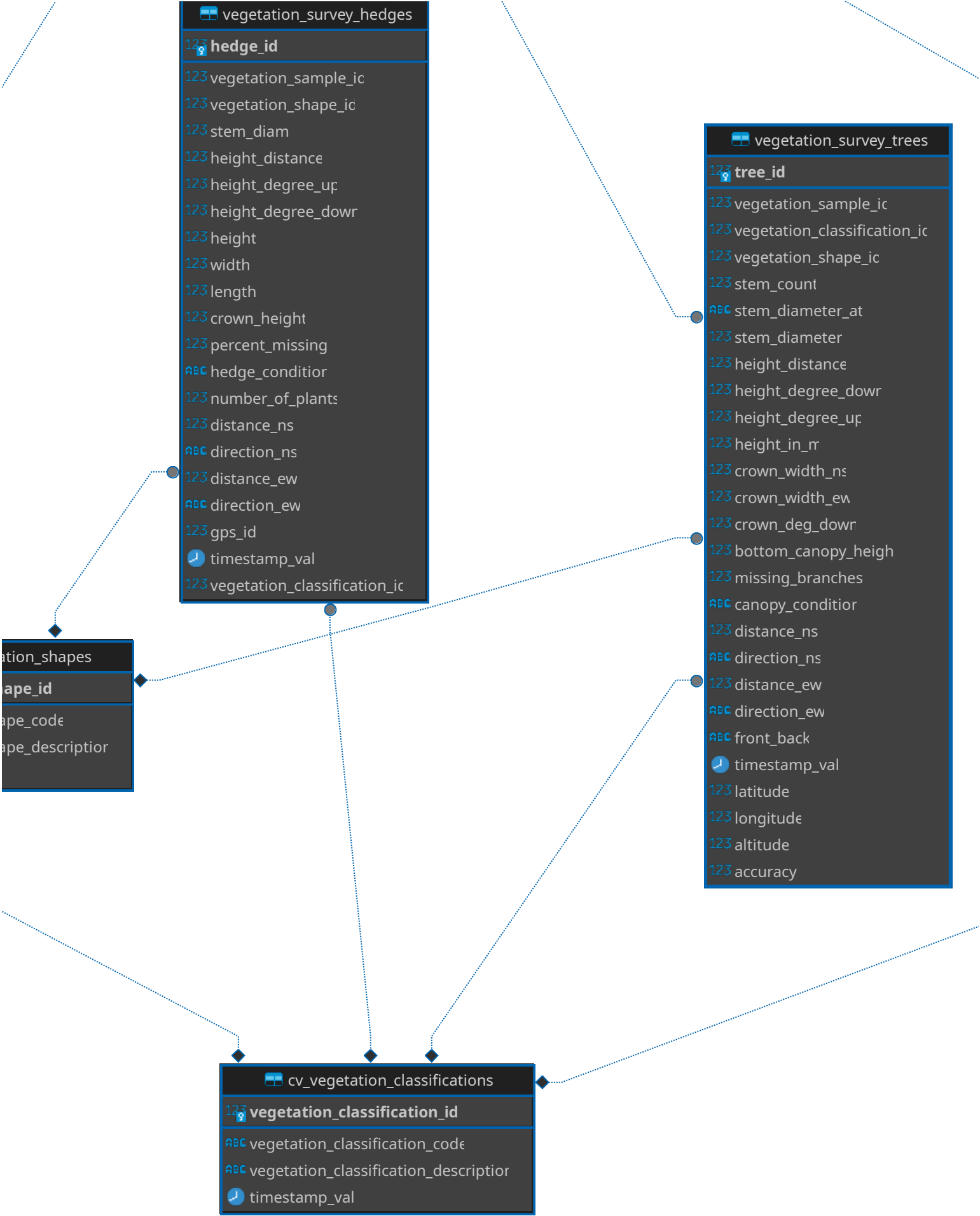
	cv_vegeta
123 	vegetation_sh
	vegetation_sha
	vegetation_sha
	timestamp_val


vegetation_survey_hedges
123 hedge_id
123 vegetation_sample_ic
123 vegetation_shape_ic
123 stem_diam
123 height_distance
123 height_degree_up
123 height_degree_dowr
123 height
123 width
123 length
123 crown_height
123 percent_missing
ABC hedge_conditior
123 number_of_plants
123 distance_ns
ABC direction_ns
123 distance_ew
ABC direction_ew
123 gps_id
timestamp_val
123 vegetation_classification_ic

vegetation_survey_trees
123 tree_id
123 vegetation_sample_ic
123 vegetation_classification_ic
123 vegetation_shape_ic
123 stem_count
ABC stem_diameter_at
123 stem_diameter
123 height_distance
123 height_degree_dowr
123 height_degree_up
123 height_in_r
123 crown_width_ns
123 crown_width_ew
123 crown_deg_dowr
123 bottom_canopy_heigh
123 missing_branches
ABC canopy_conditior
123 distance_ns
ABC direction_ns
123 distance_ew
ABC direction_ew
ABC front_back
timestamp_val
123 latitude
123 longitude
123 altitude
123 accuracy

vegetation_shapes
shape_id
shape_code
shape_descriptor

cv_vegetation_classifications
123 vegetation_classification_id
ABC vegetation_classification_code
ABC vegetation_classification_descriptor
timestamp_val





	vegetation_survey_ca
	cacti_id
123	vegetation_sample_id
123	vegetation_classification
123	height
123	height_distance
123	height_degree_down
123	height_degree_up
123	width_ns
123	width_ew
123	stem_diameter
123	stem_height
123	distance_ns
ABC	direction_ns
123	distance_ew
ABC	direction_ew
	timestamp_val

acti_succ

c
tion_ic

