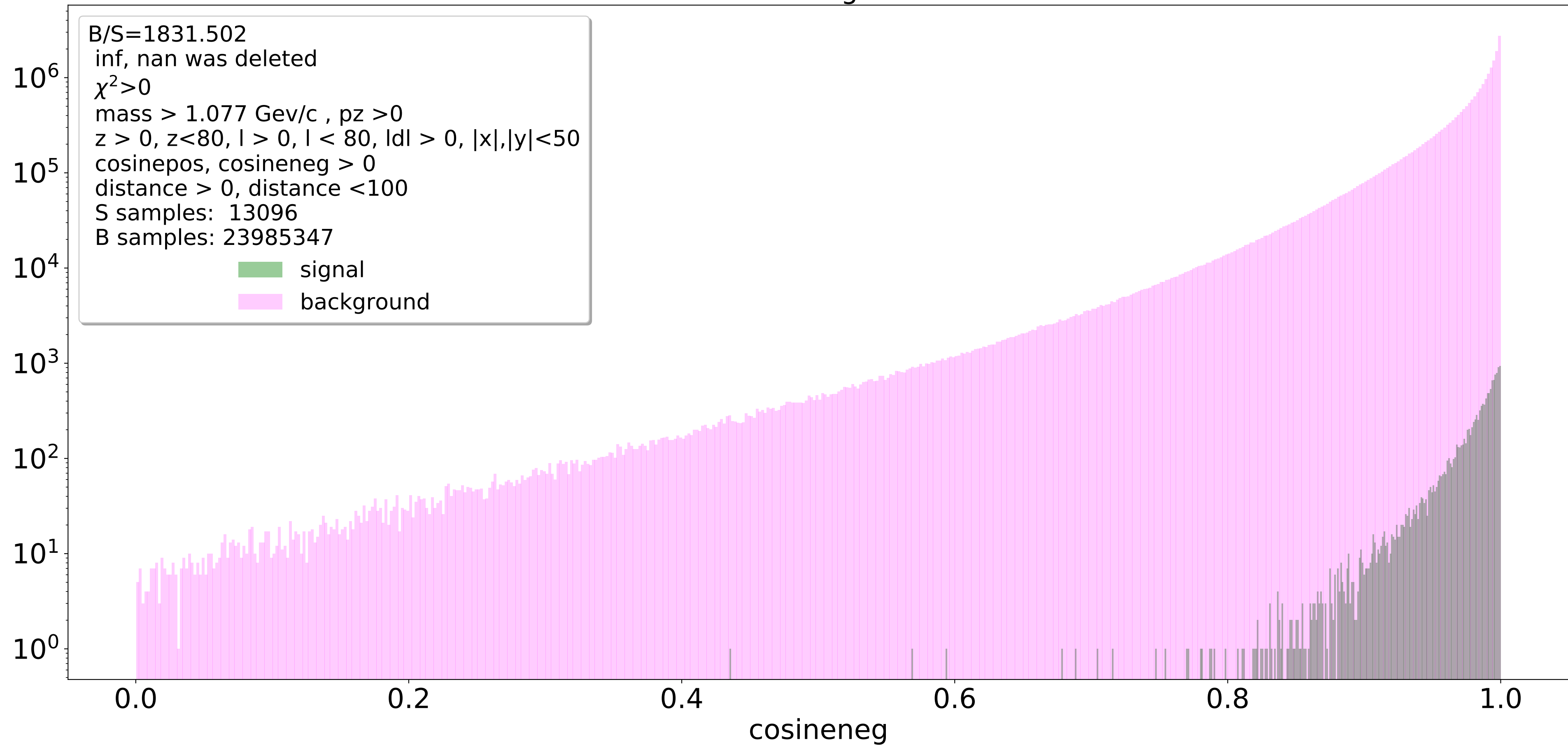
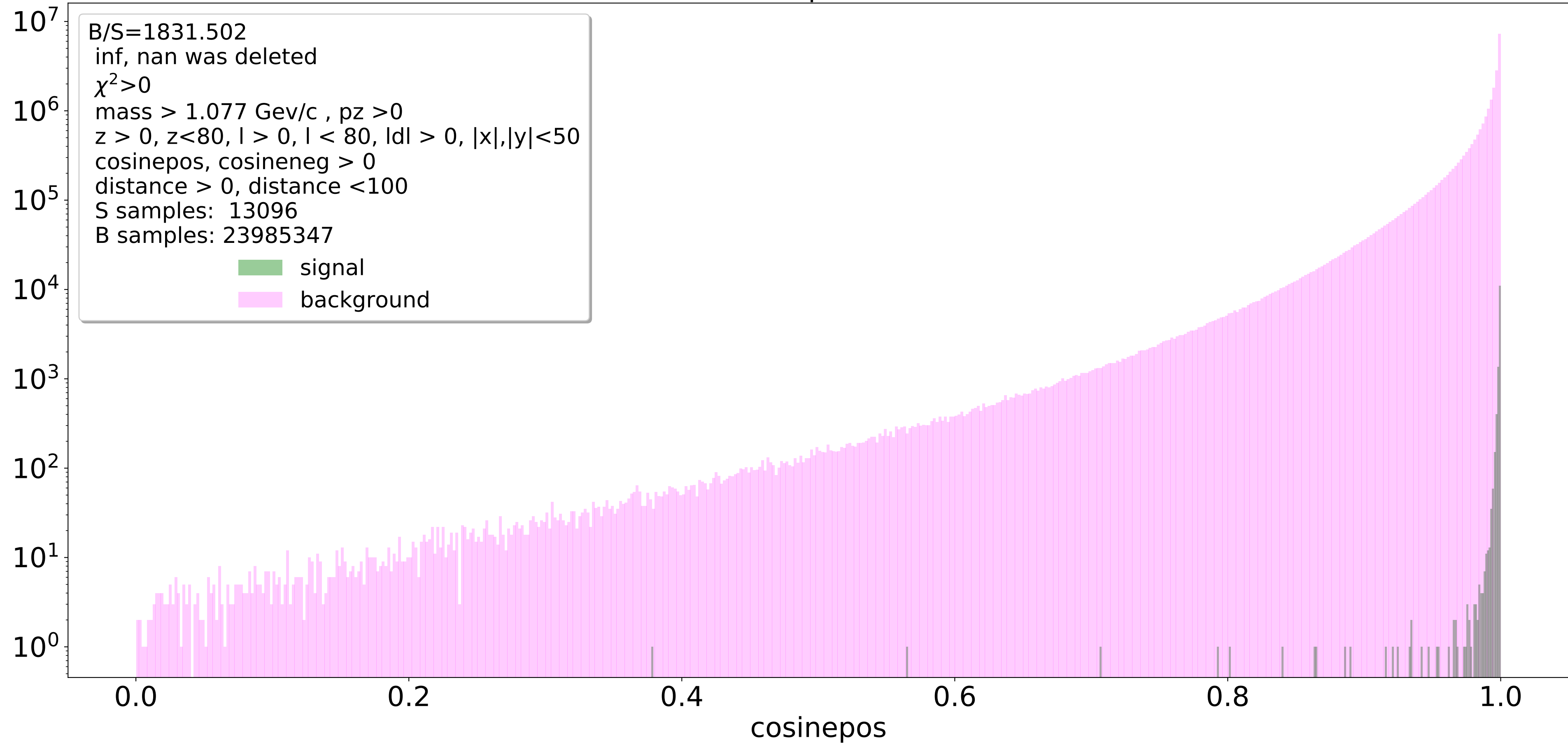


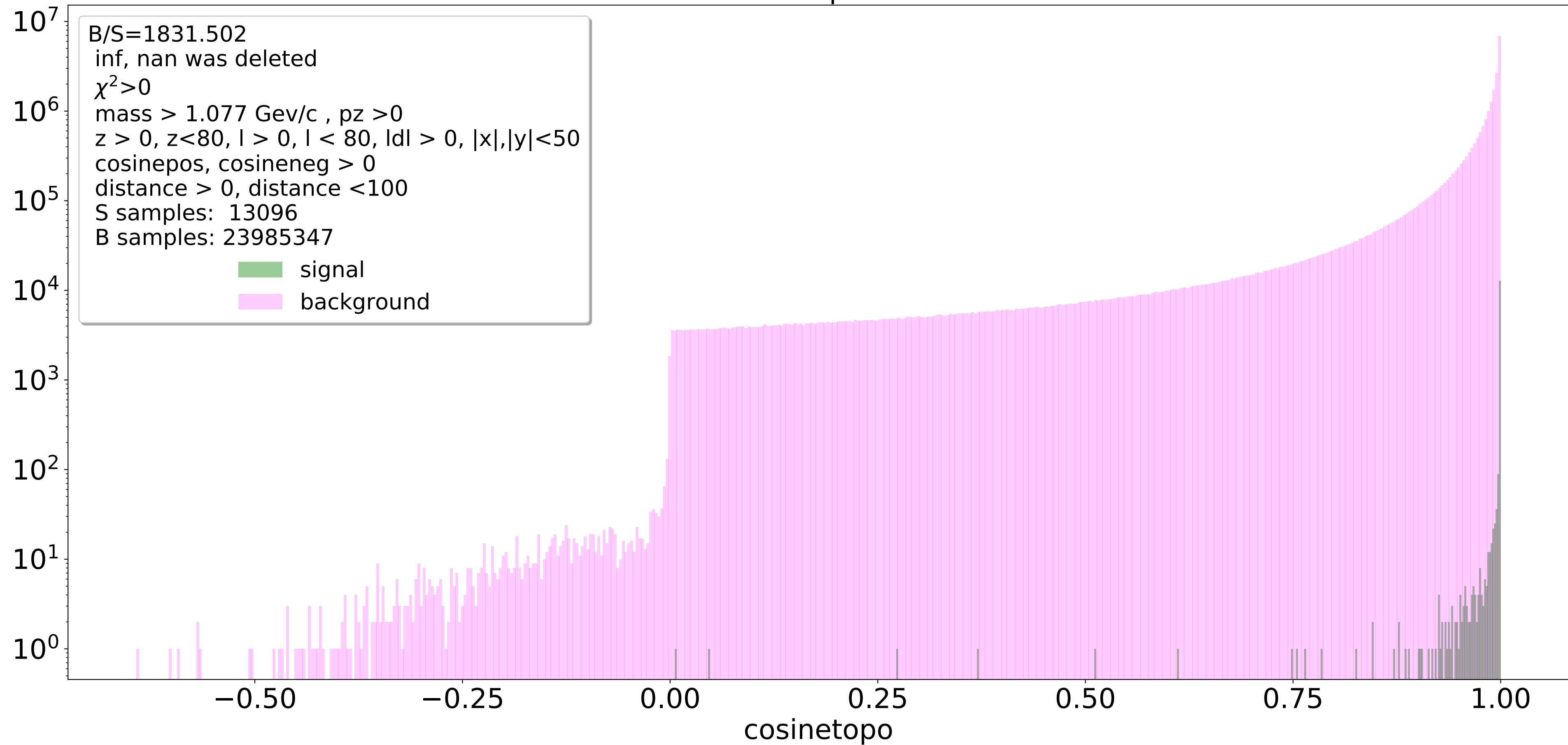
cosineneg MC



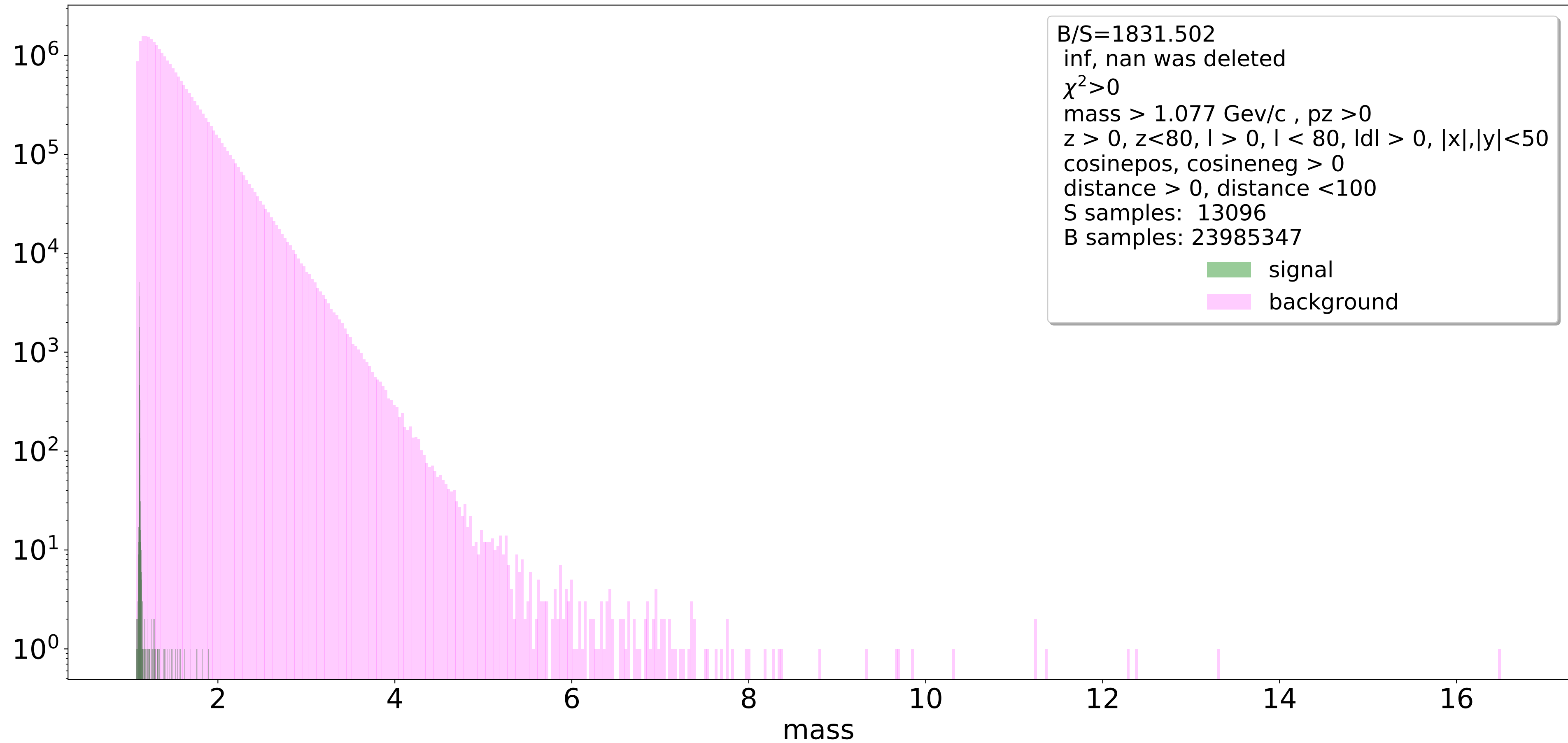
cosinepos MC



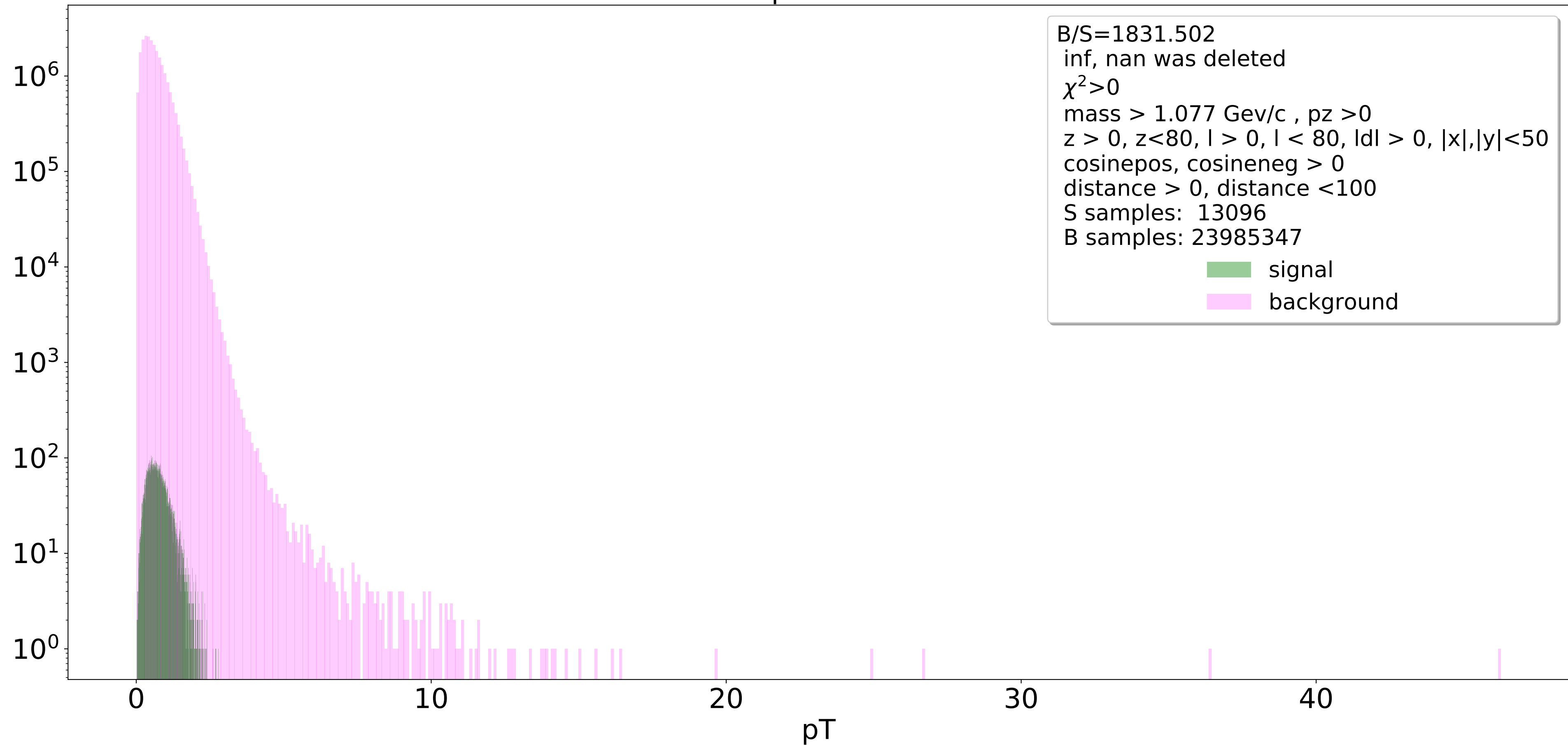
cosinetopo MC



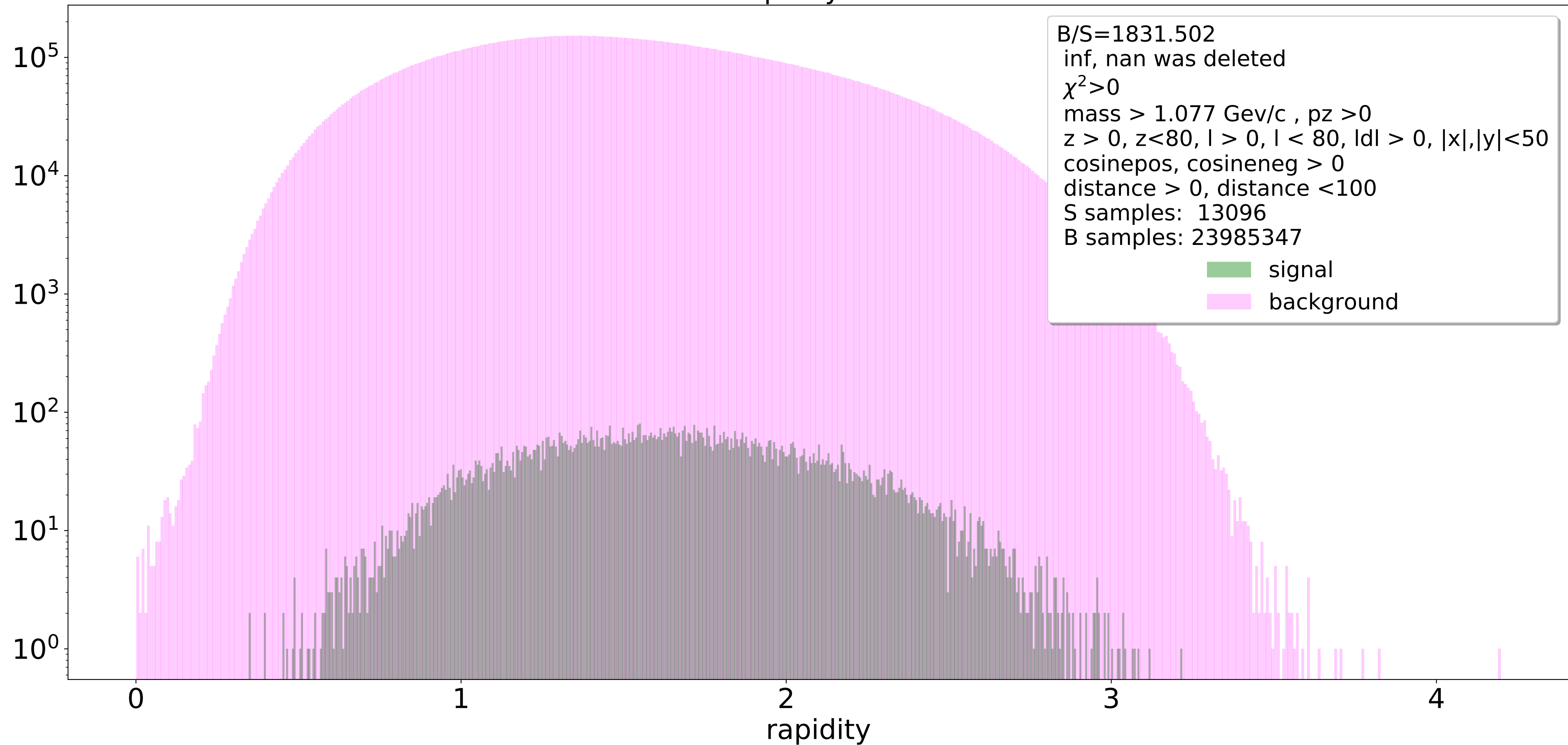
mass MC



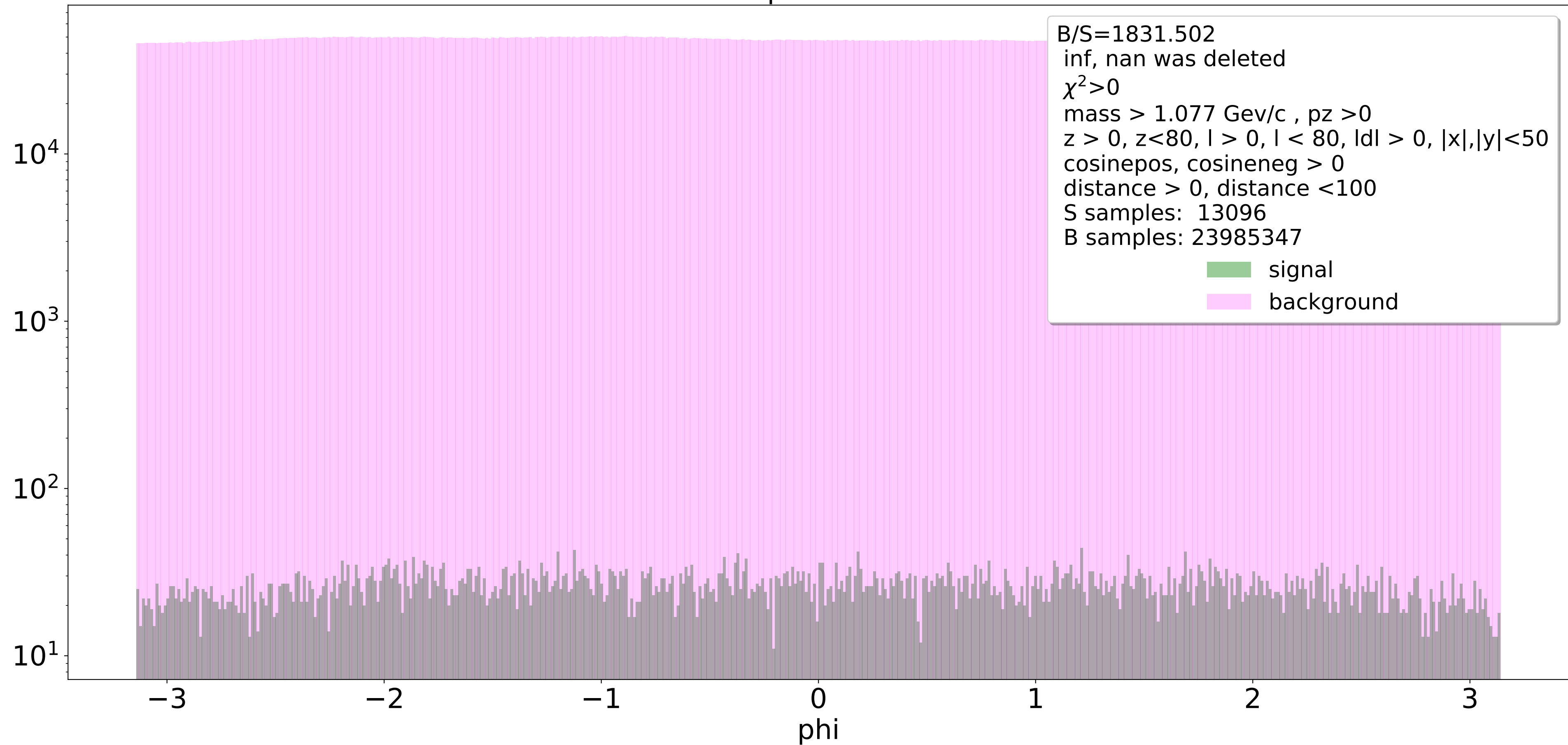
pT MC



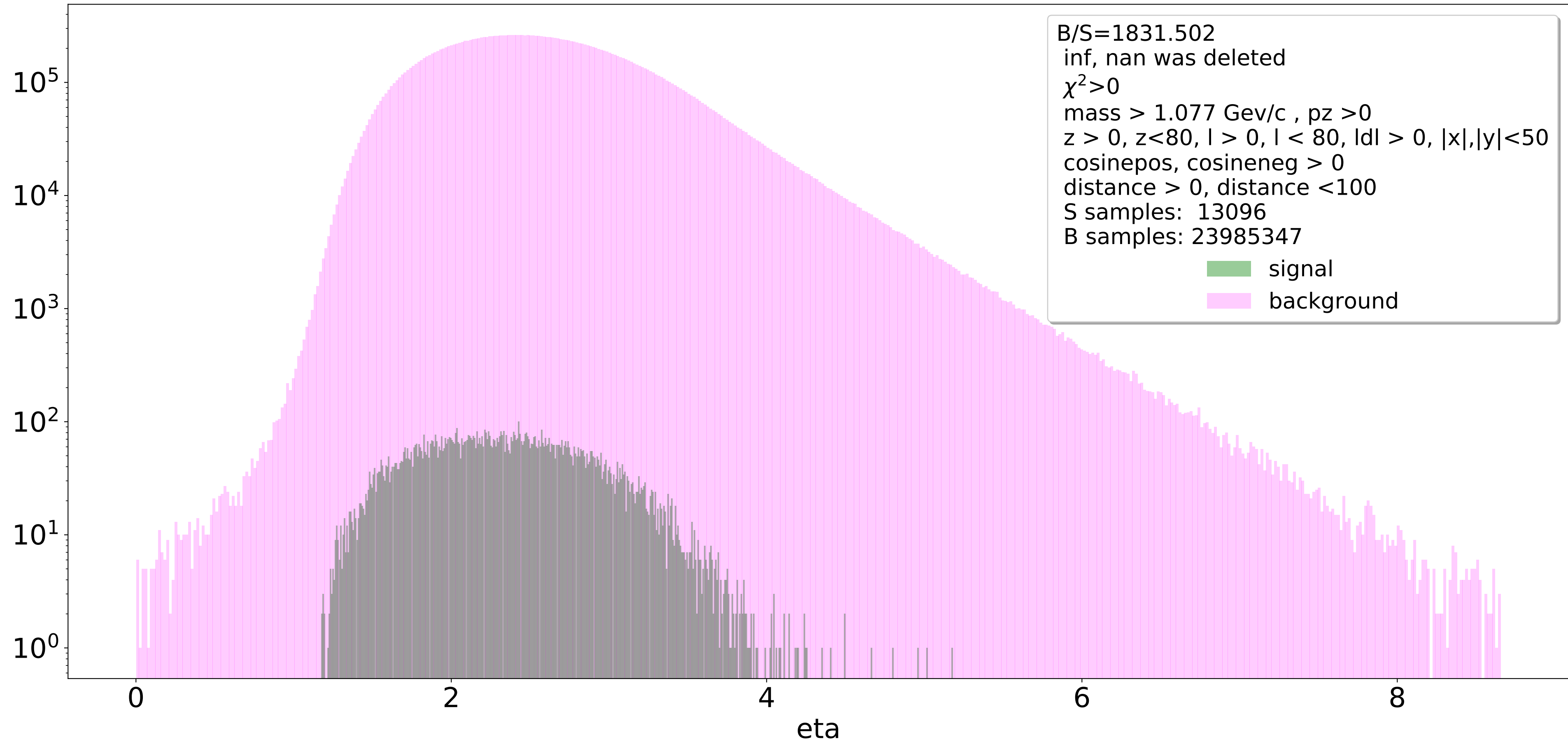
rapidity MC



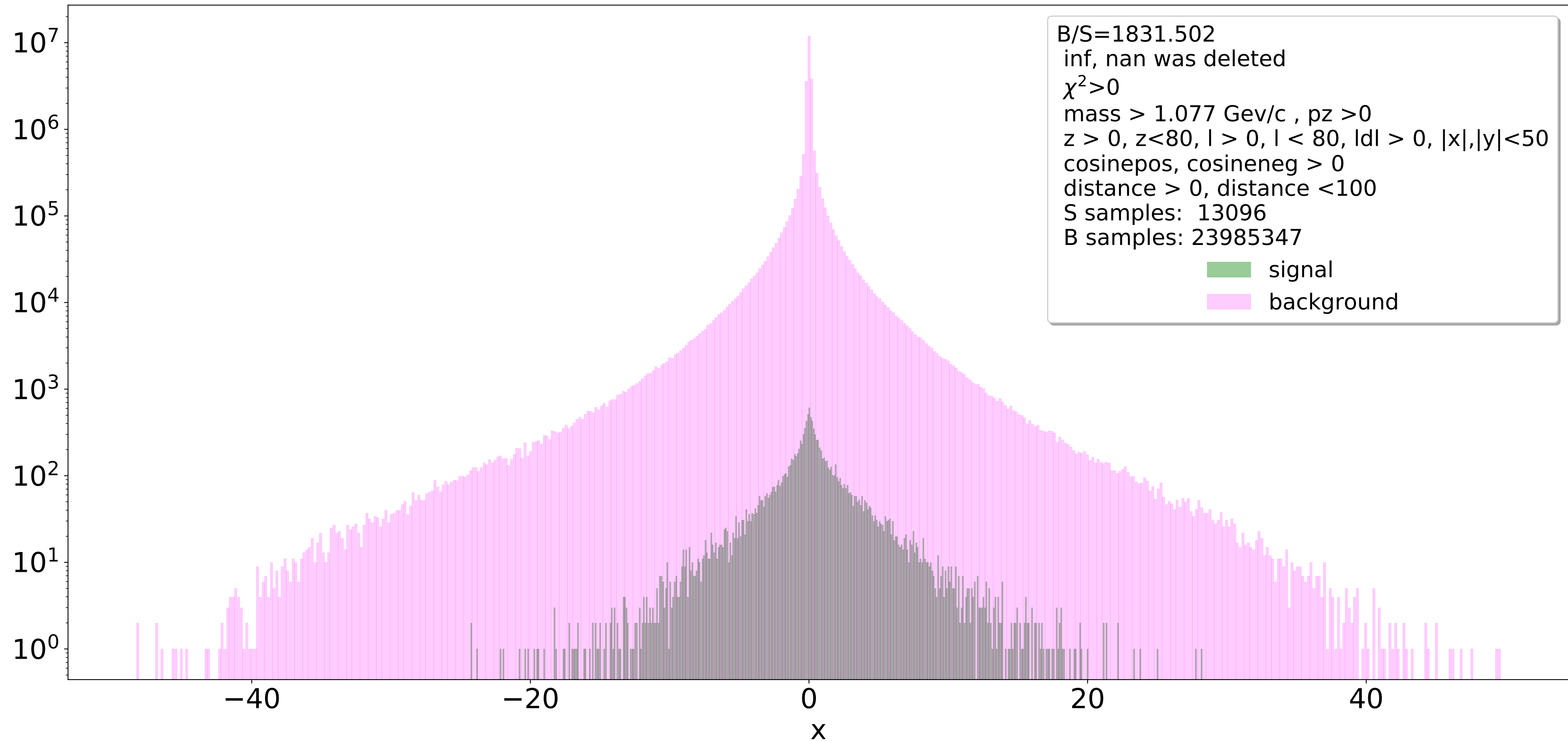
phi MC



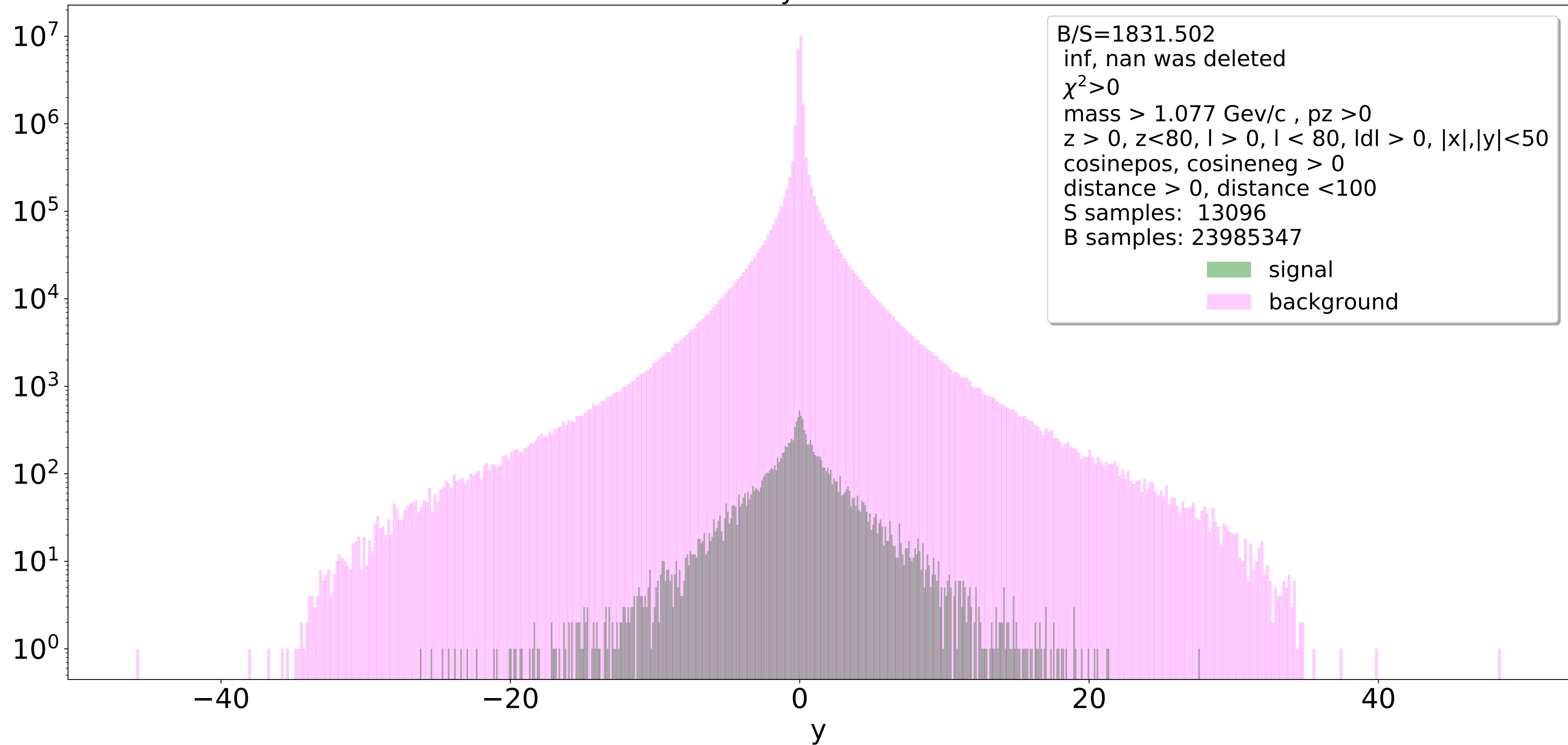
eta MC



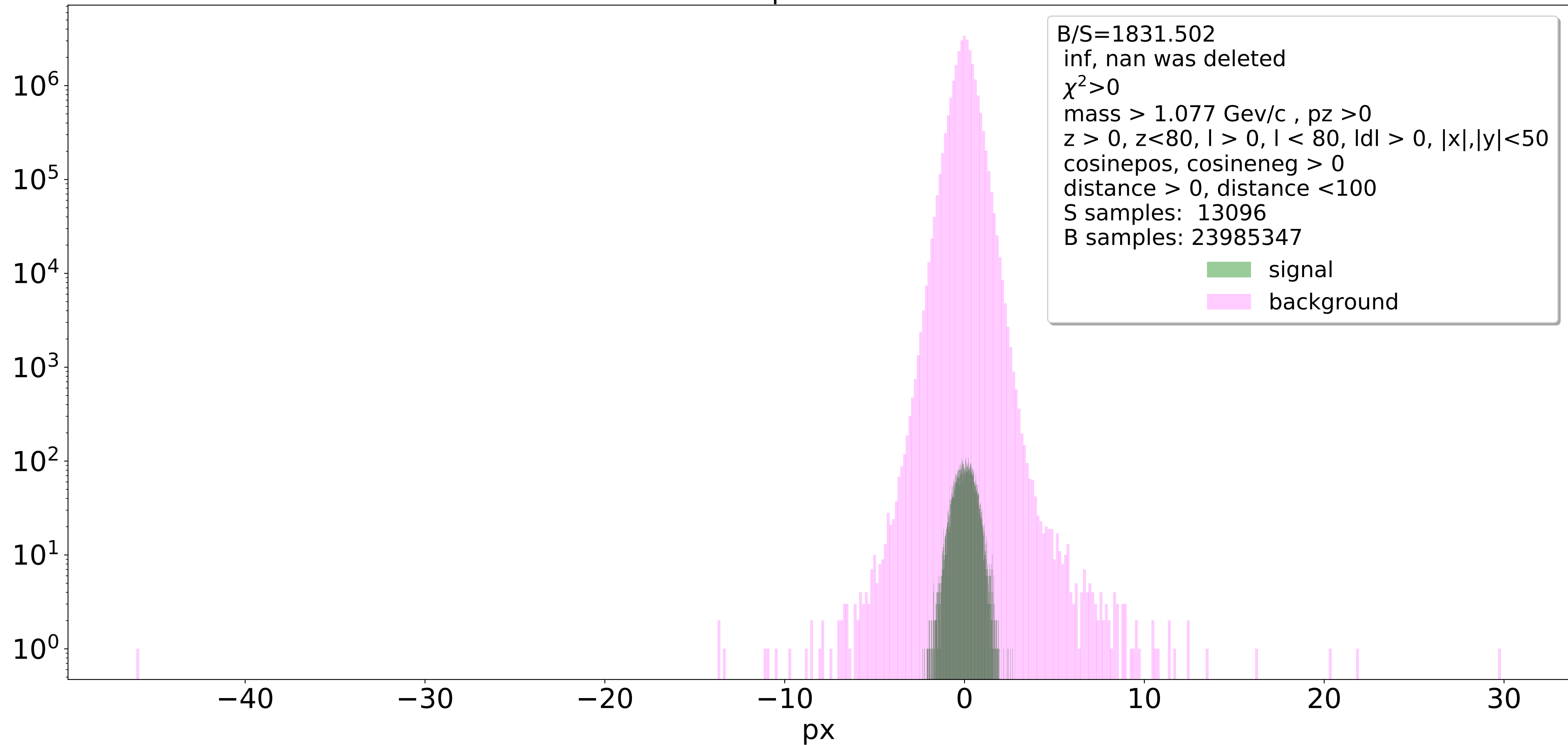
x MC



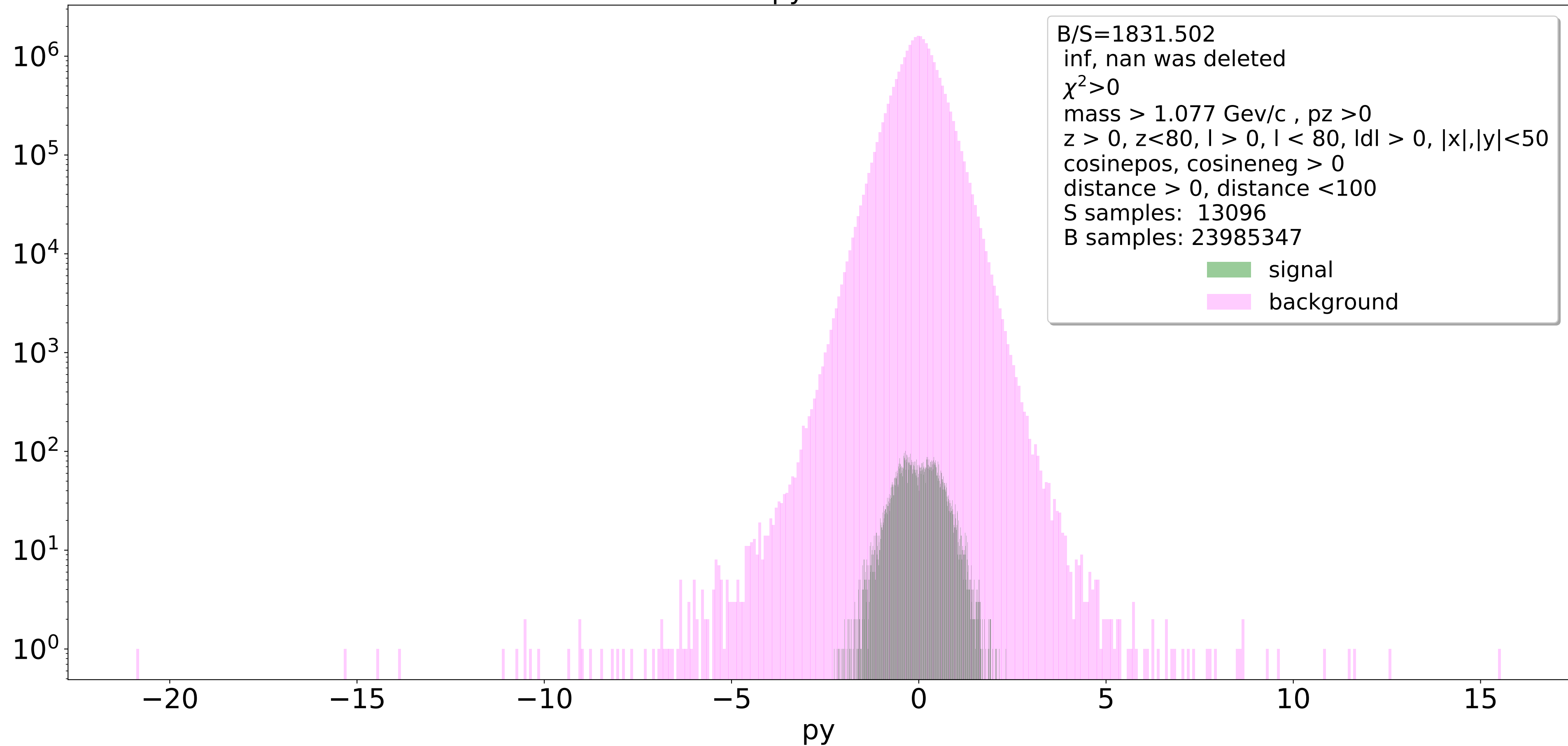
y MC



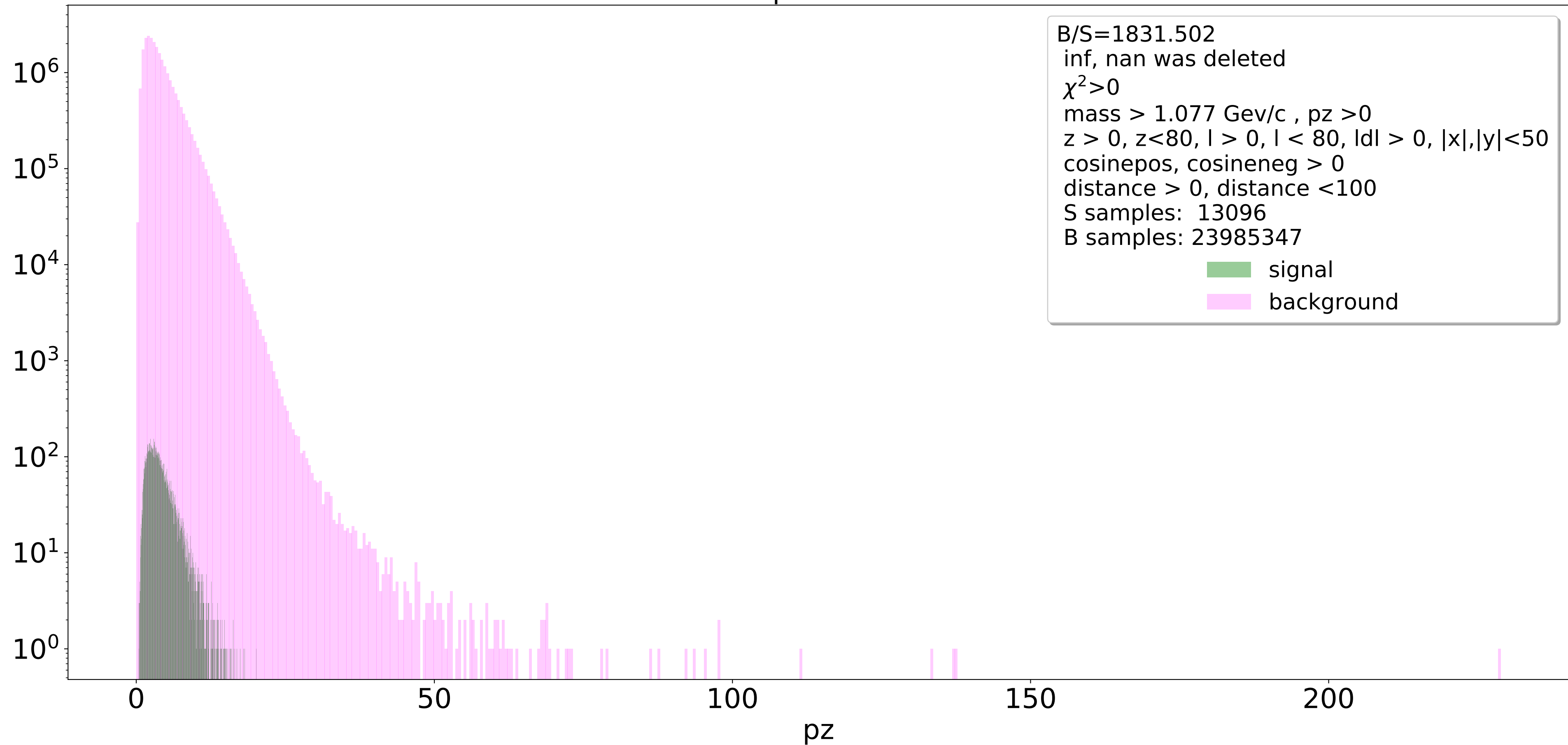
px MC



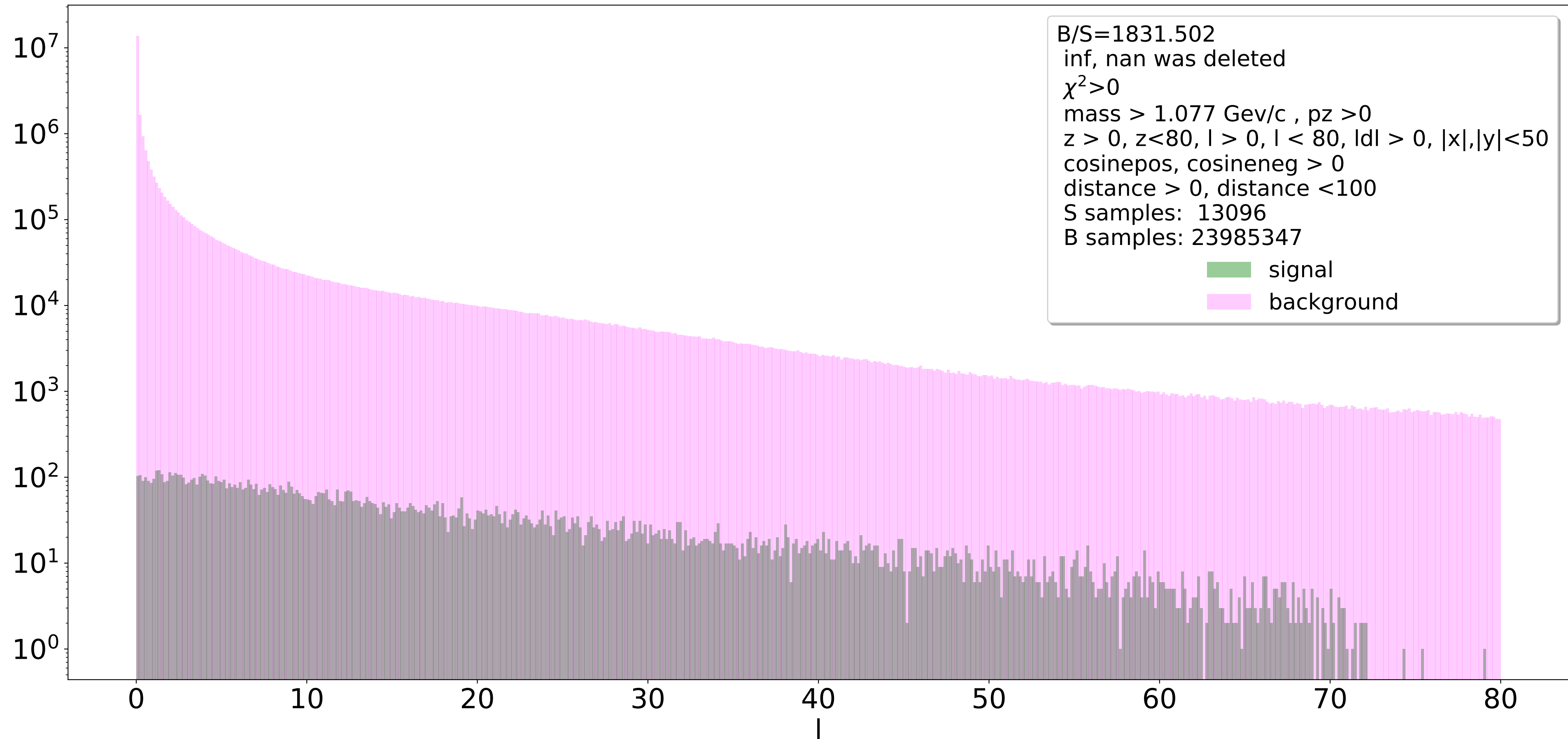
py MC



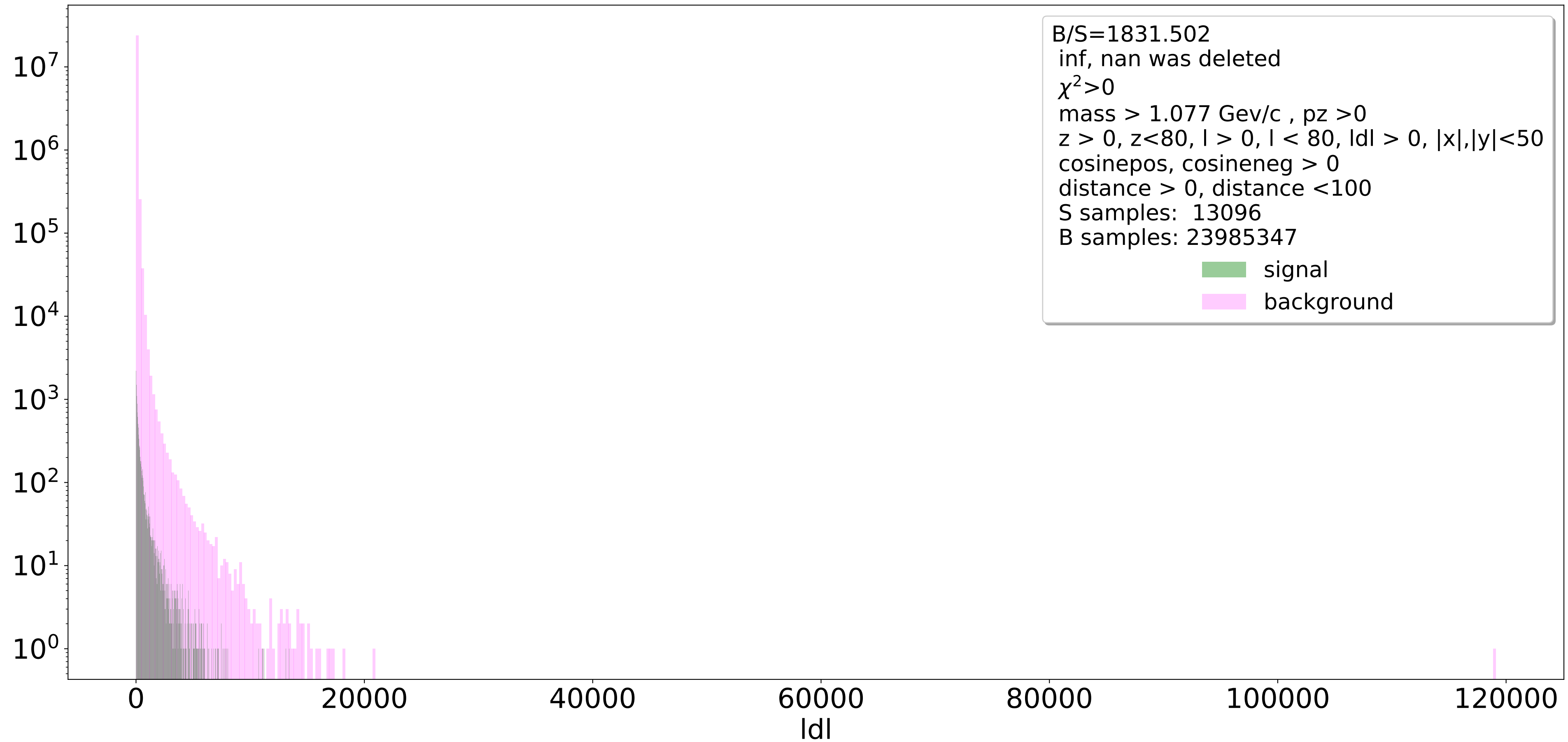
pz MC



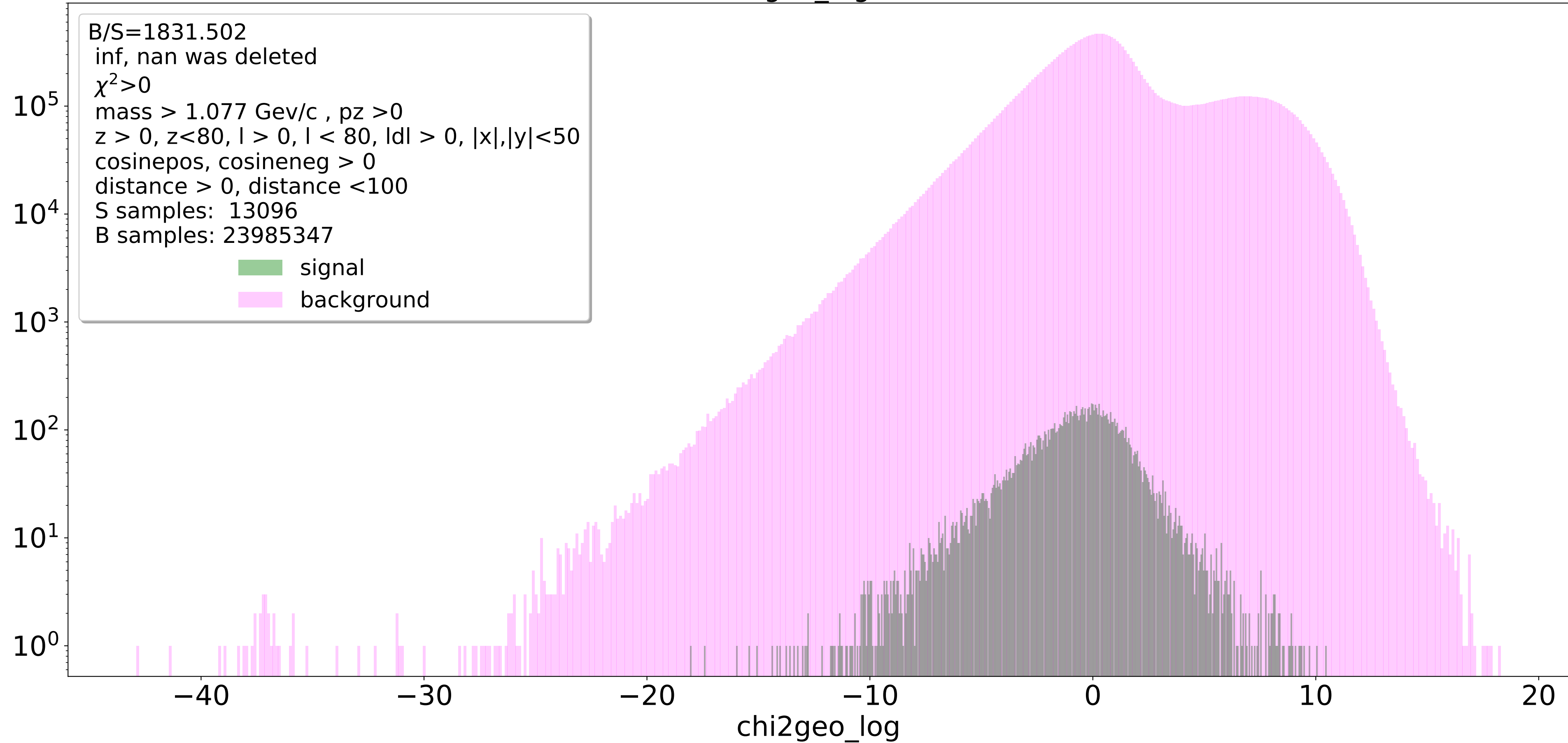
I MC



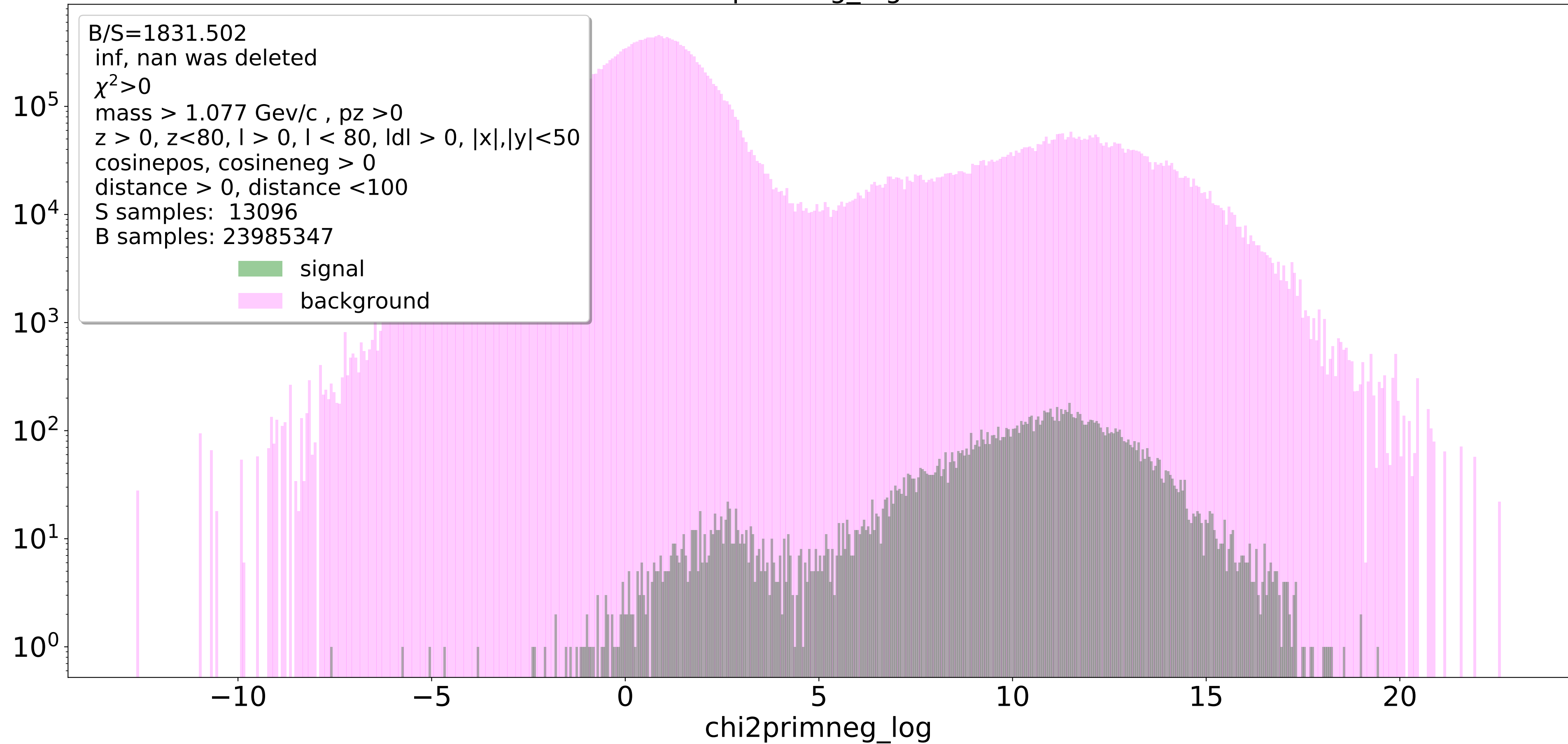
|d| MC



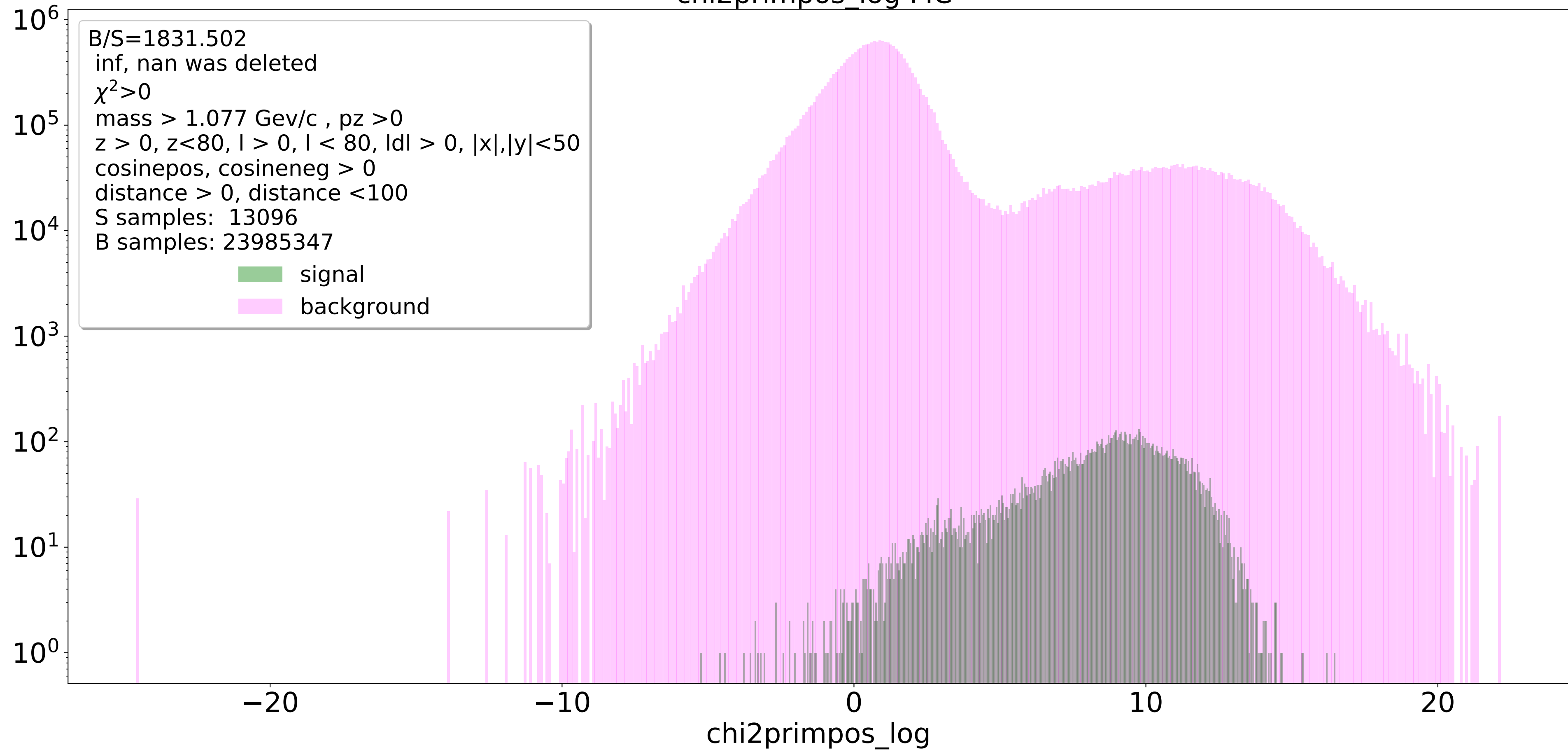
chi2geo_log MC



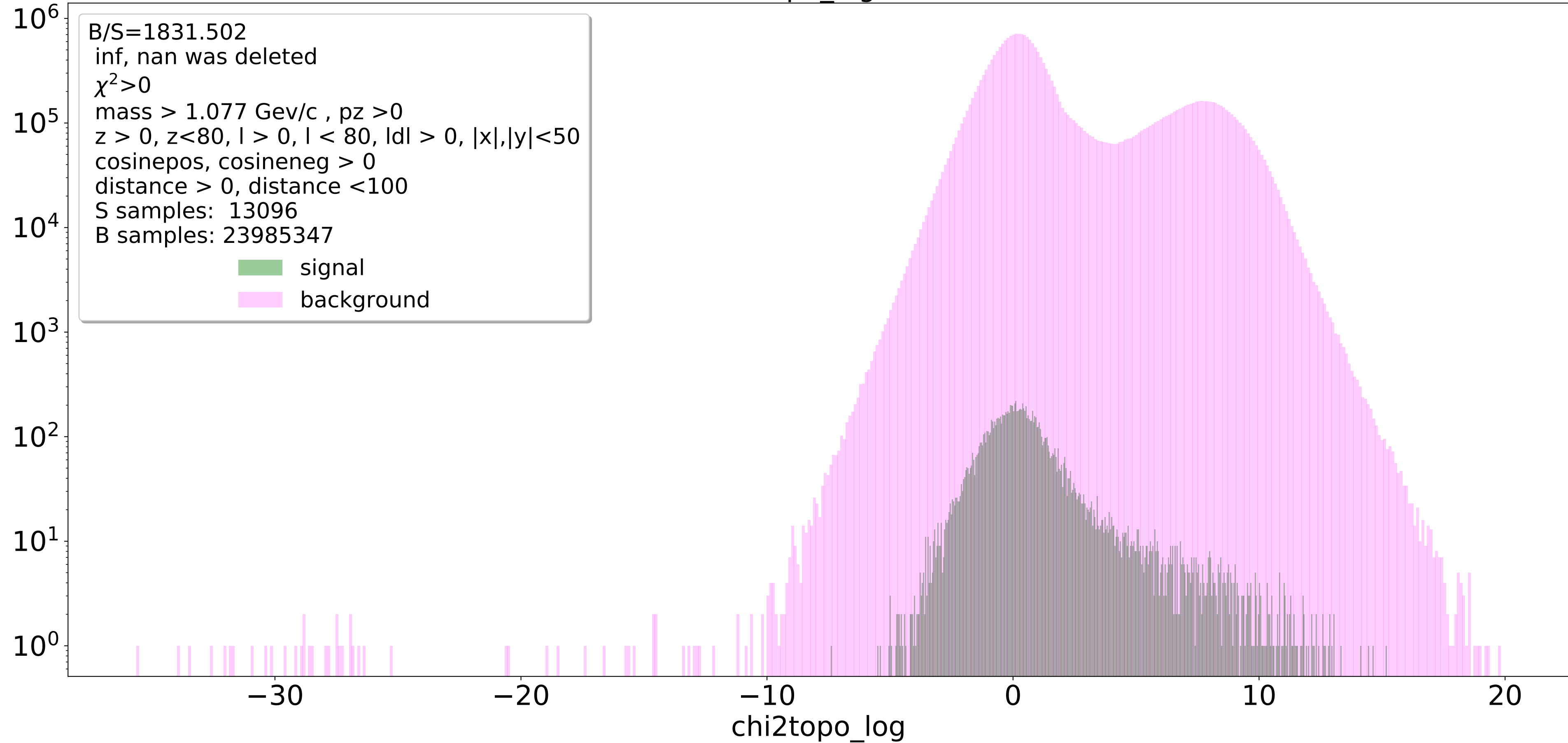
chi2primneg_log MC



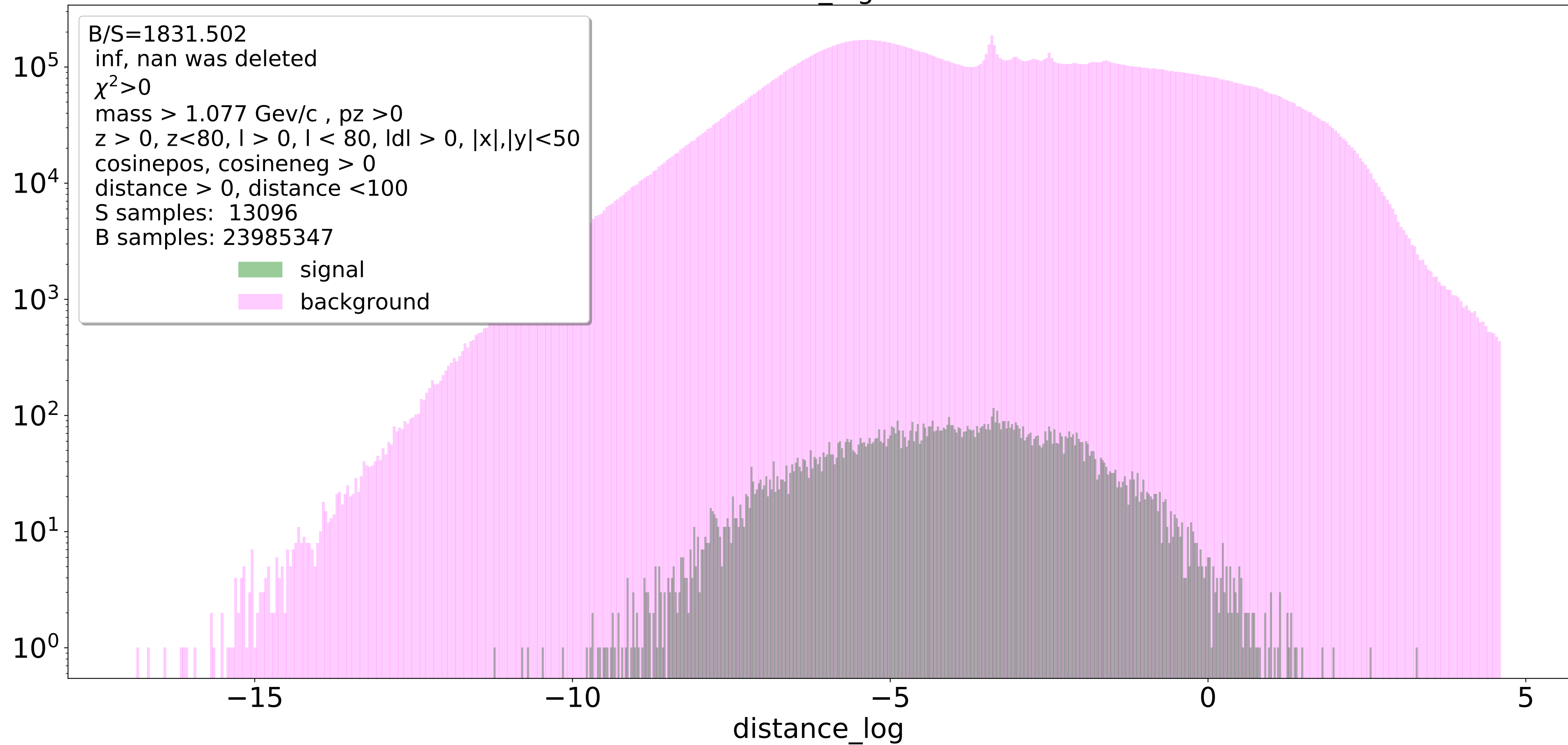
chi2primpos_log MC



chi2topo_log MC



distance_log MC



z_log MC

