


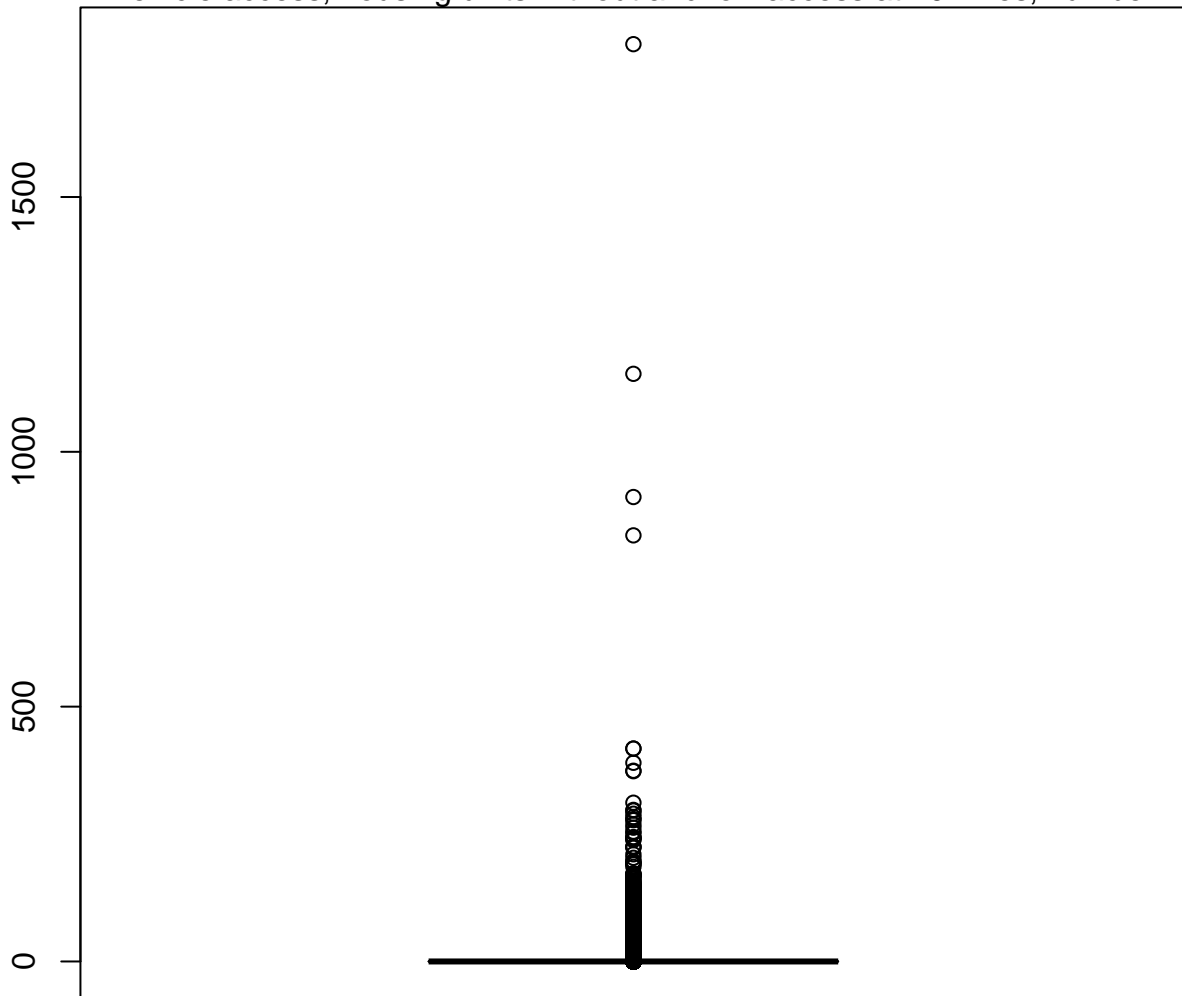
8 lahunv1

Vehicle access, housing units without and low access at 1 mile, number




9 lahunv10

Vehicle access, housing units without and low access at 10 miles, number



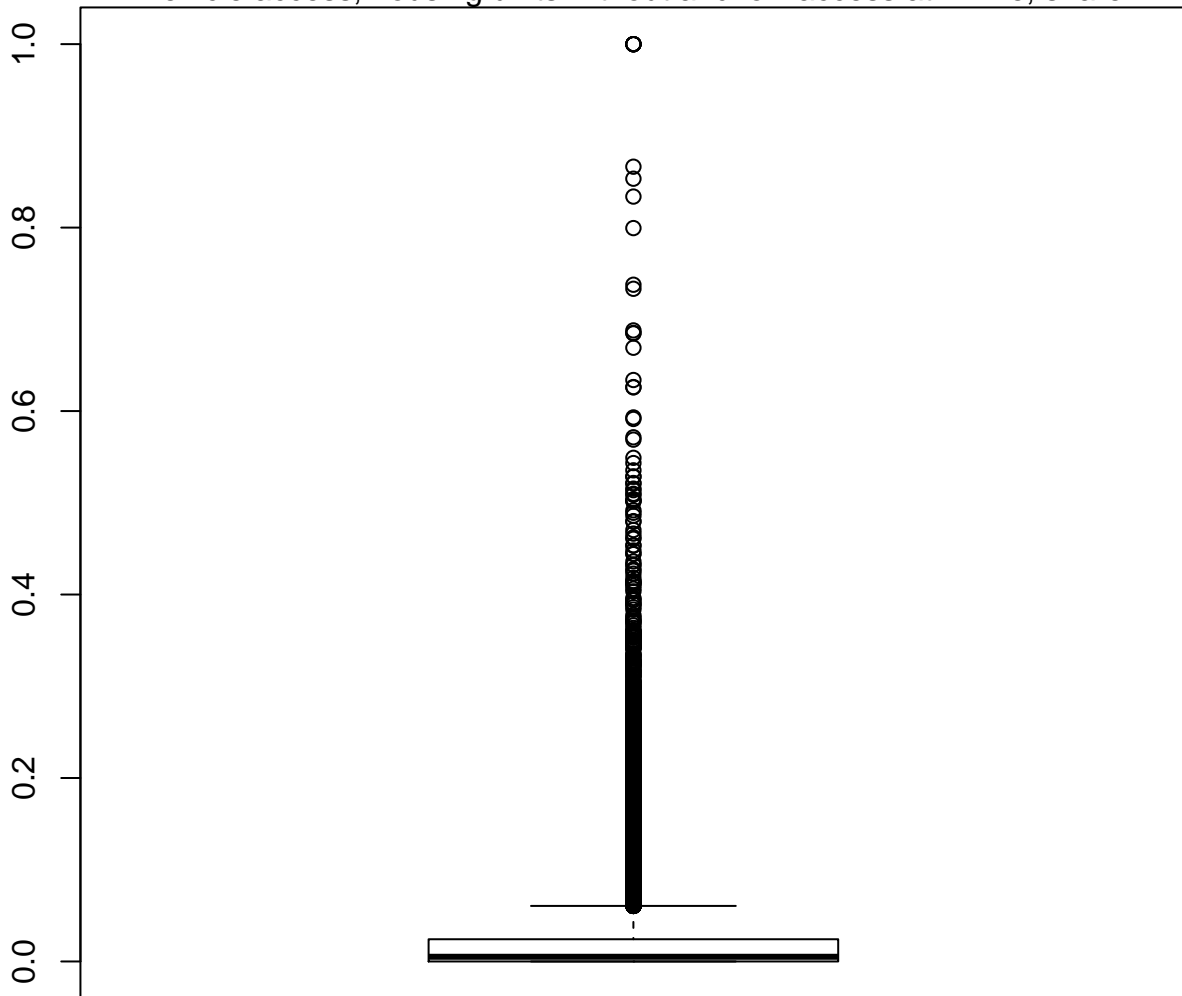
10 lahunv10share

Vehicle access, percentage of housing units without and low access at 10 miles



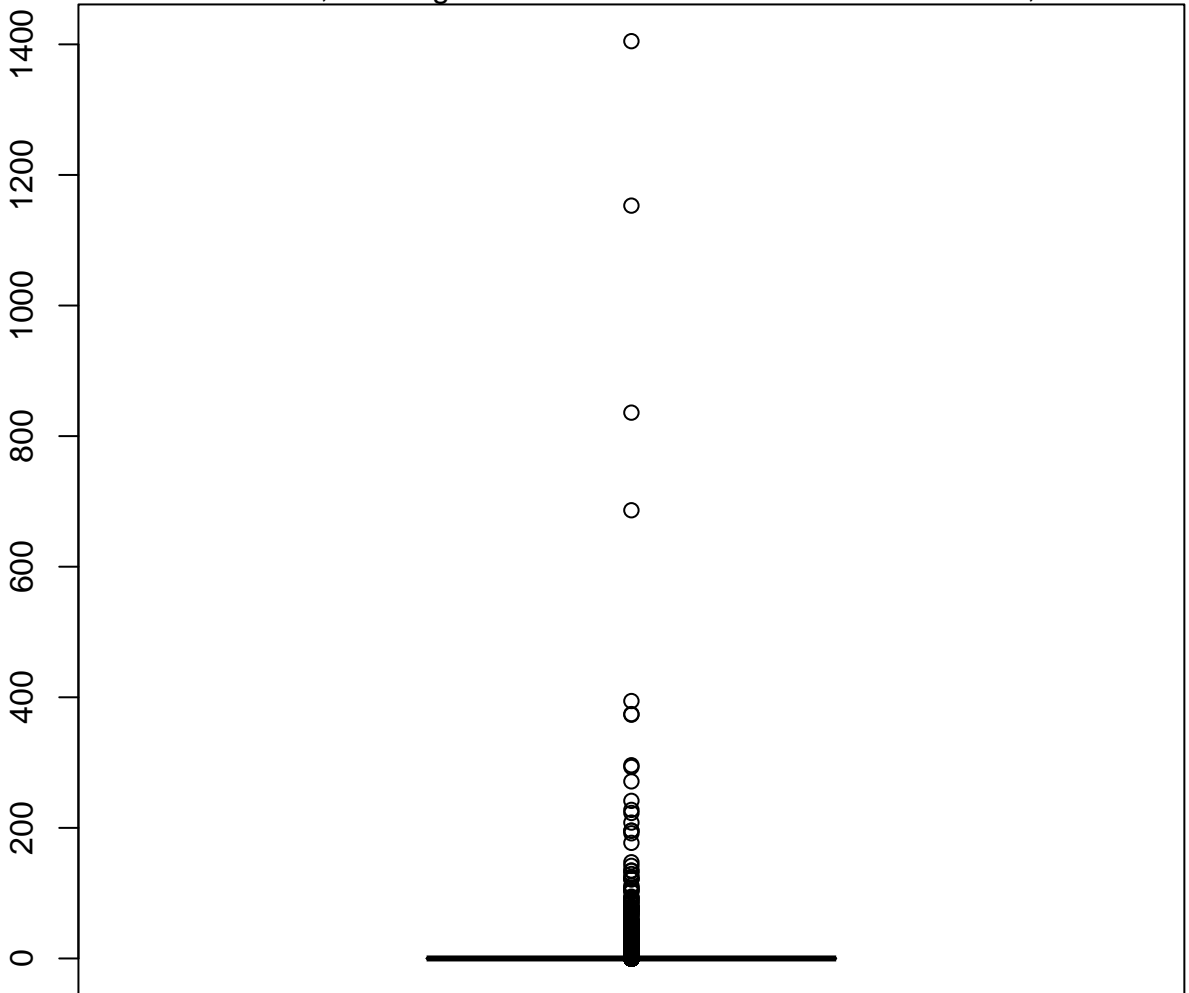
11 lahunv1share

Vehicle access, housing units without and low access at 1 mile, share




12 lahunv20

Vehicle access, housing units without and low access at 20 miles, number



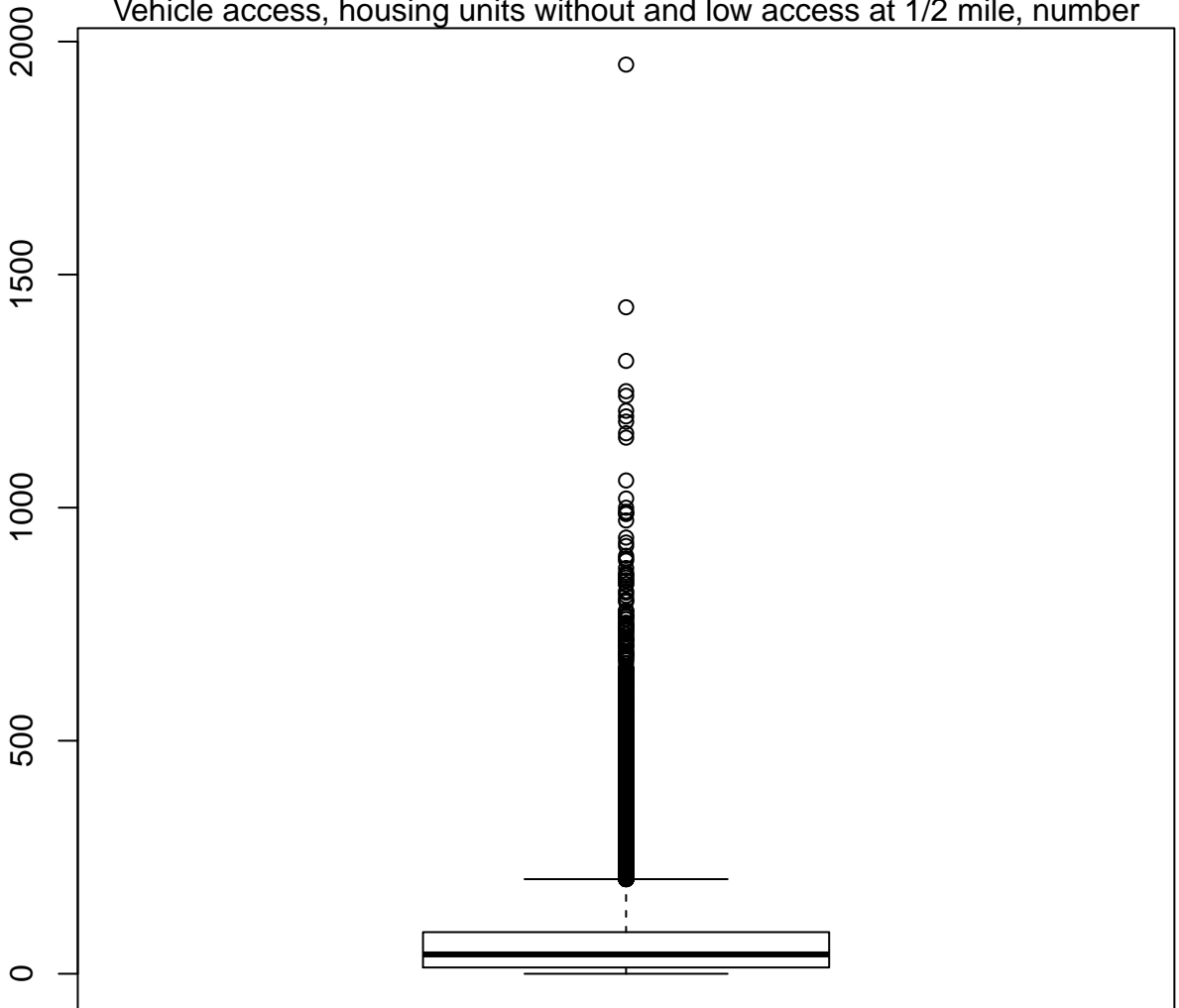
13 lahunv20share

Vehicle access, housing units without and low access at 20 miles, share



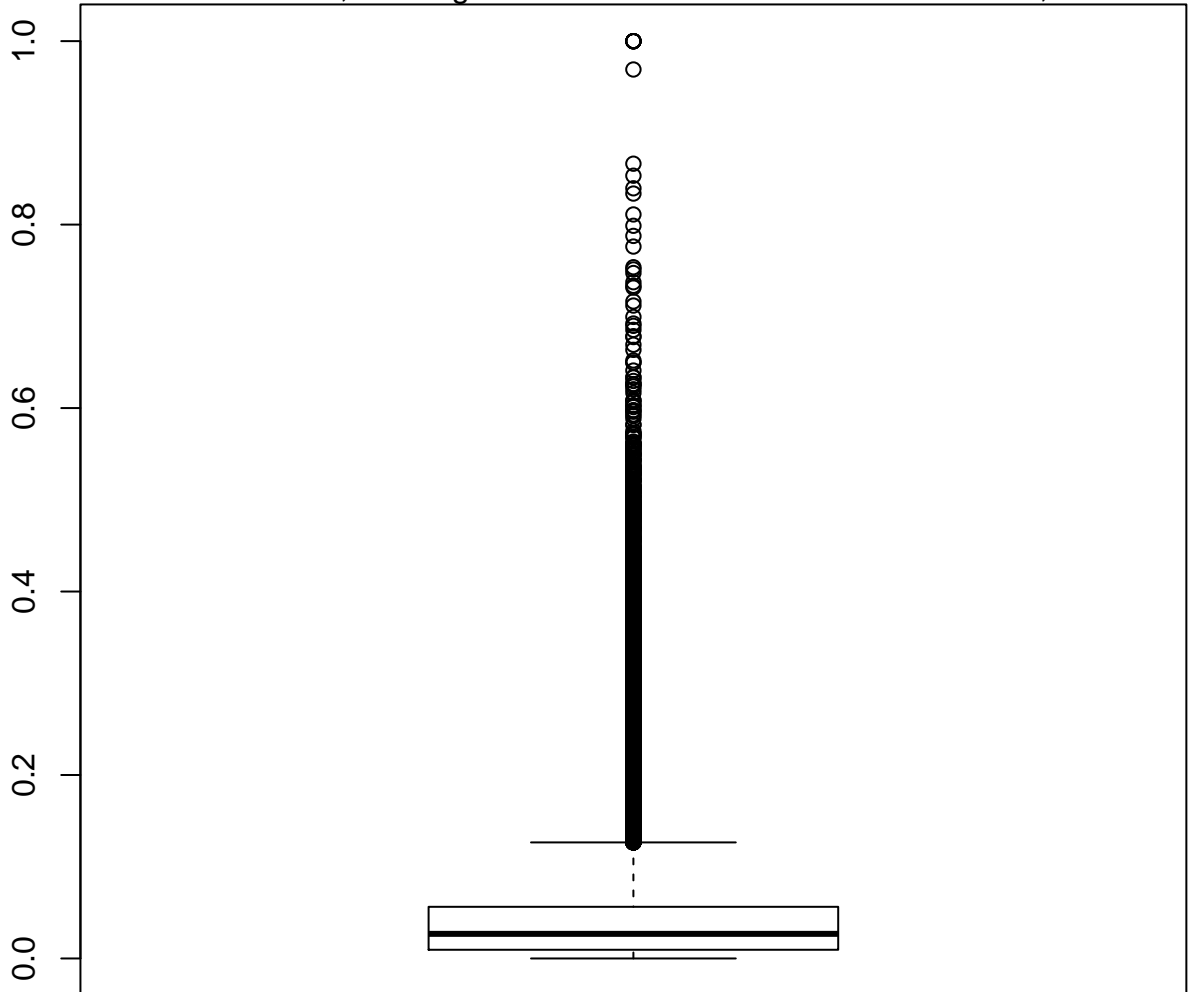
14 lahunvhalf

Vehicle access, housing units without and low access at 1/2 mile, number



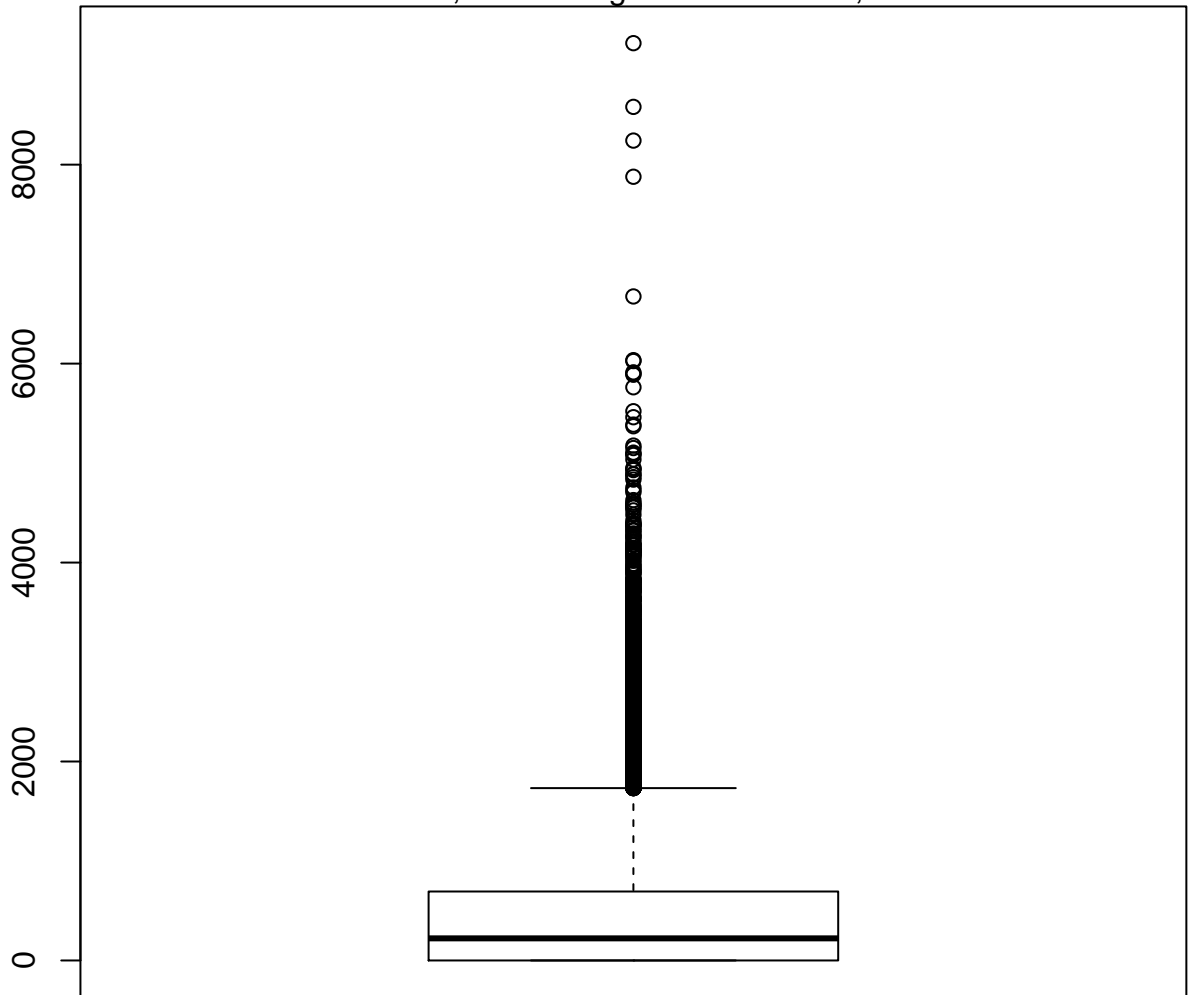
15 lahunvhalfshare

Vehicle access, housing units without and low access at 1/2 mile, share



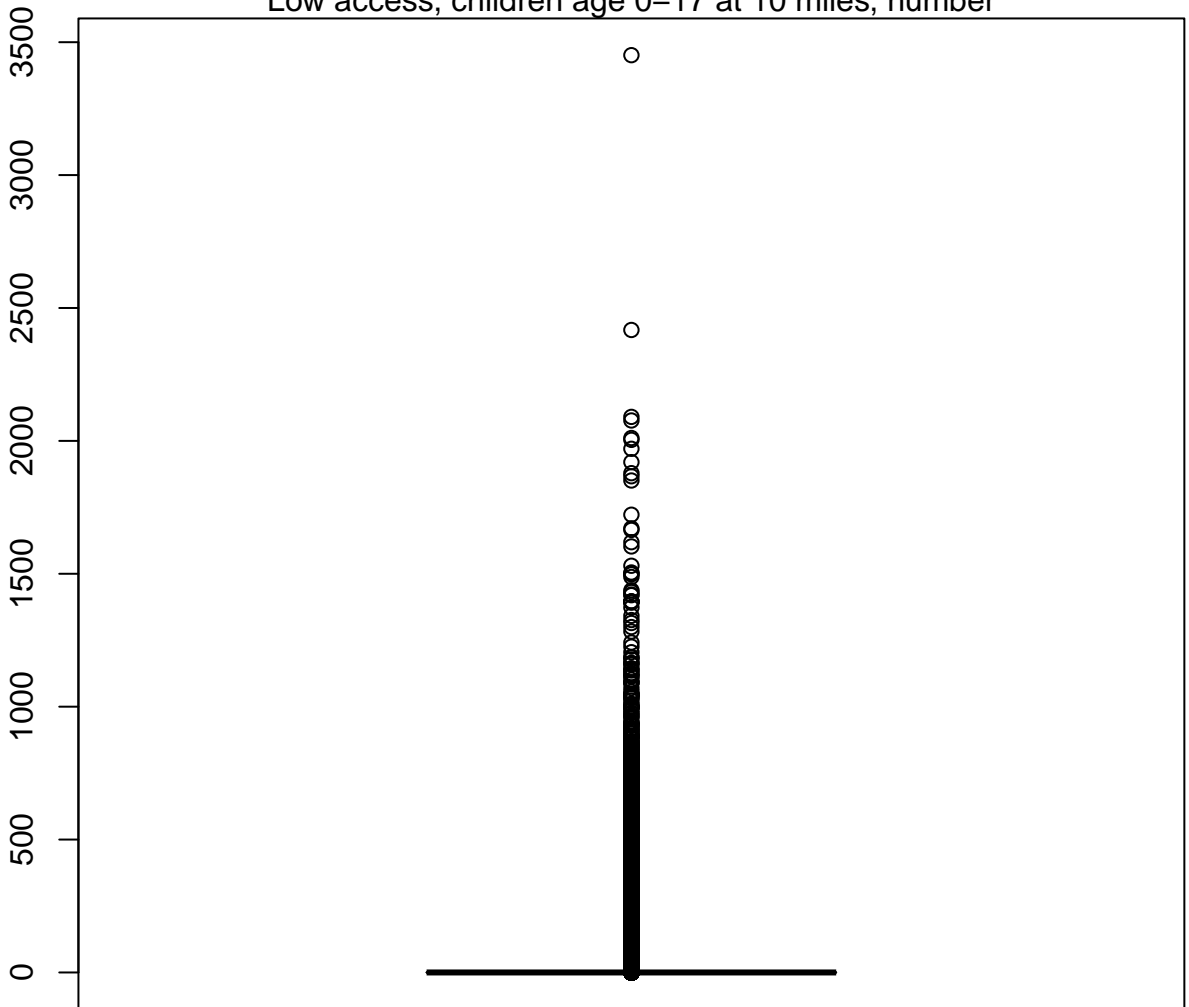
16 lakids1

Low access, children age 0–17 at 1 mile, number



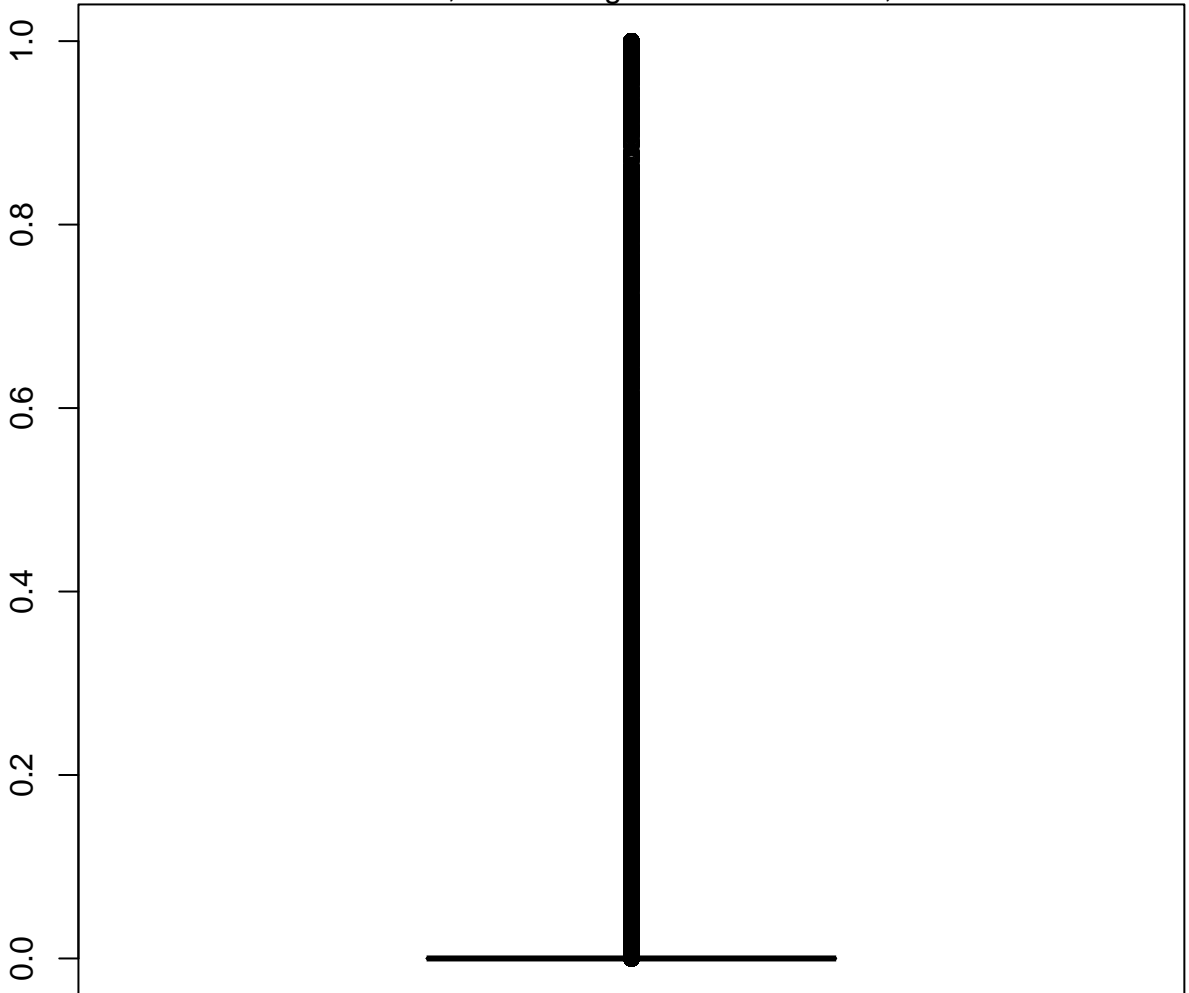
17 lakids10

Low access, children age 0–17 at 10 miles, number



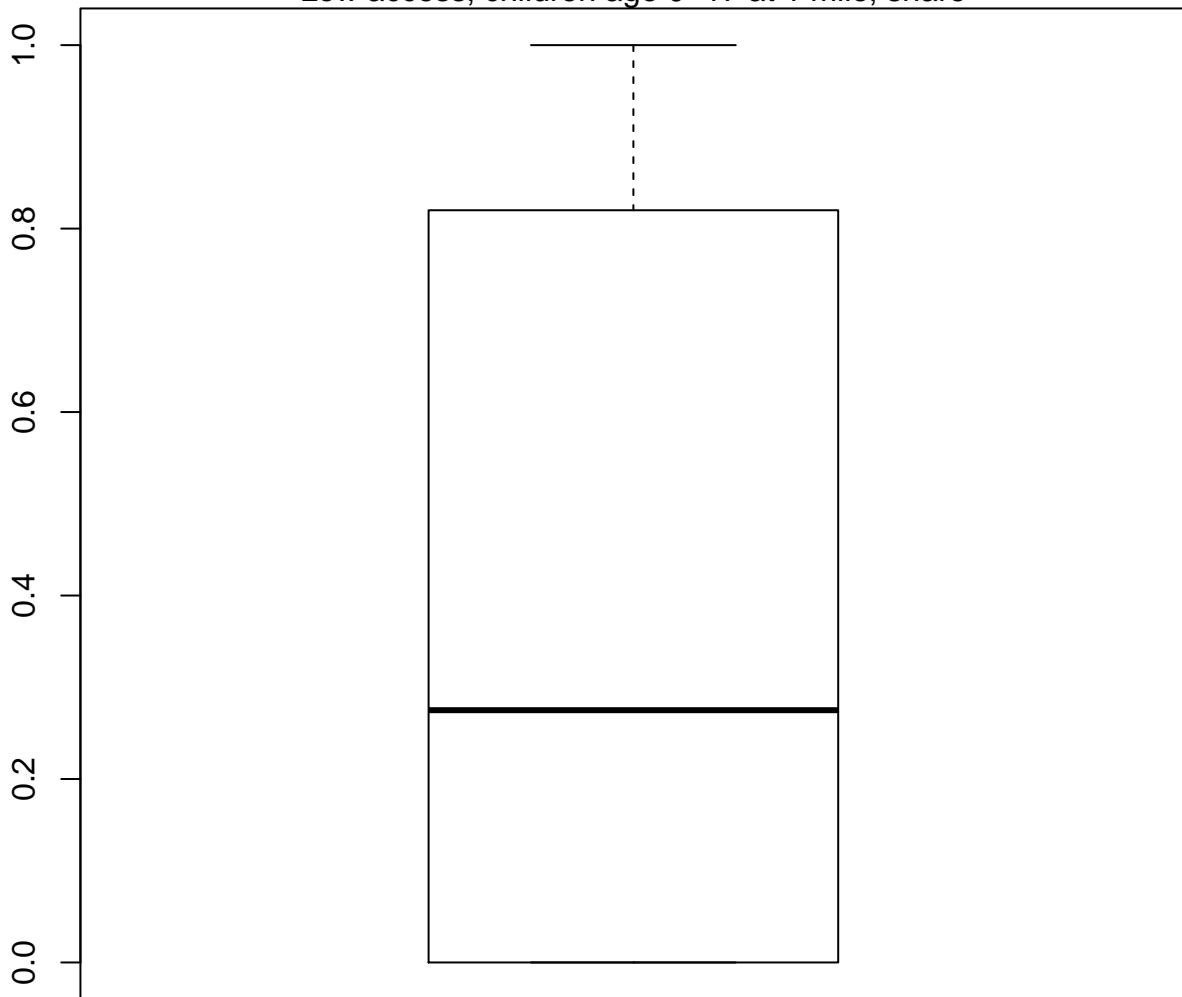
18 lakids10share

Low access, children age 0–17 at 10 miles, share



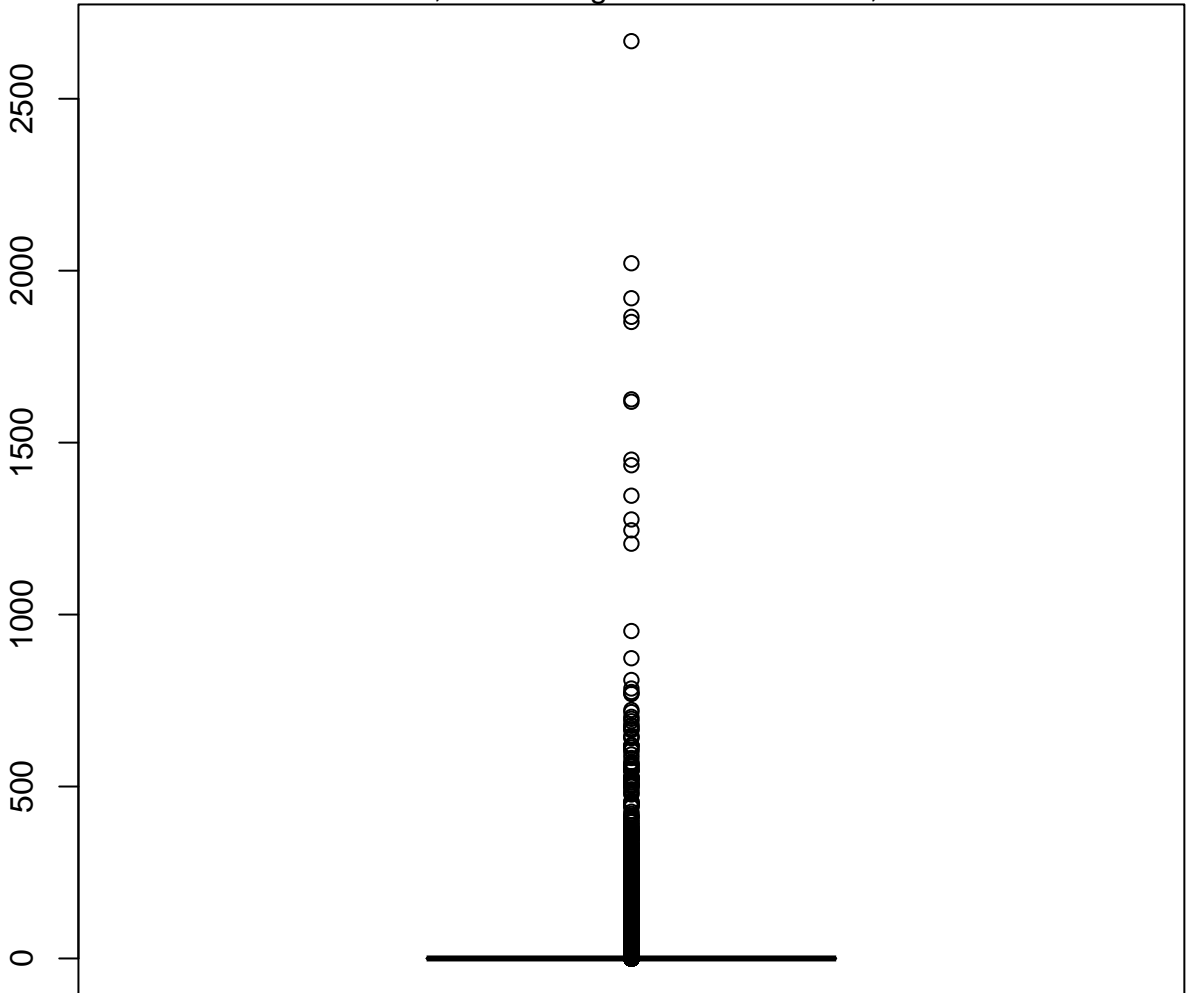
19 lakids1share

Low access, children age 0–17 at 1 mile, share



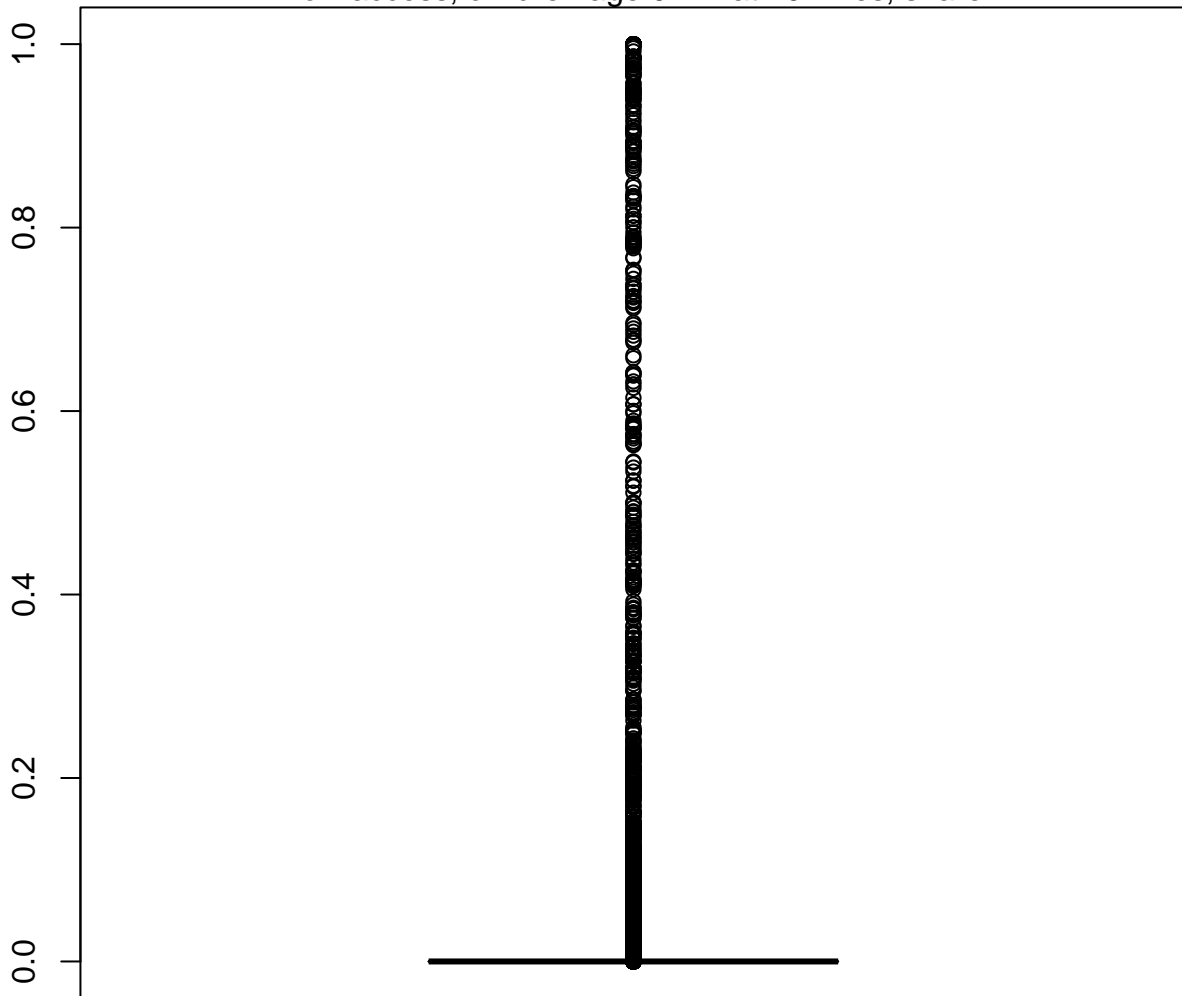
20 lakids20

Low access, children age 0–17 at 20 miles, number



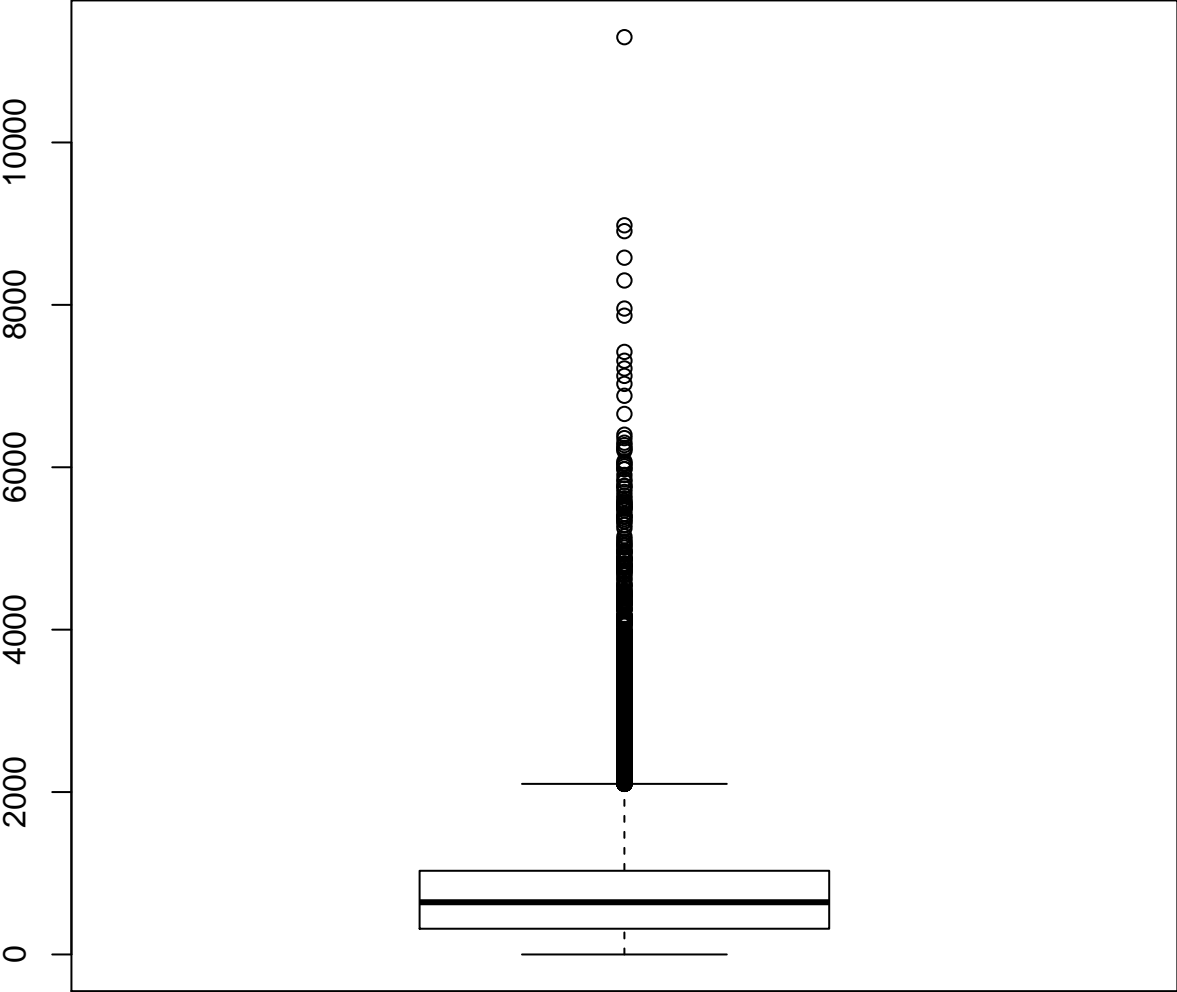
21 lakids20share

Low access, children age 0–17 at 20 miles, share



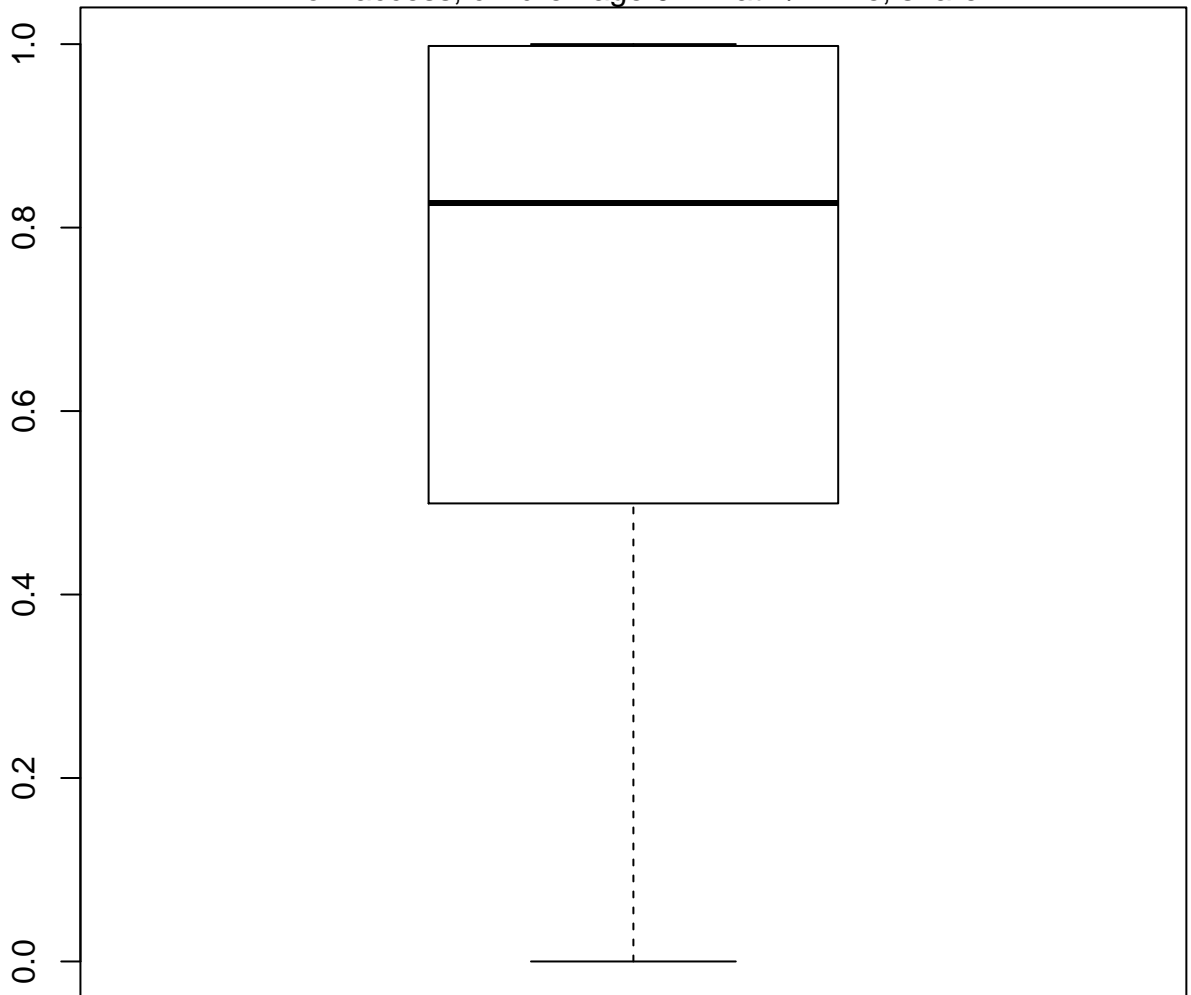
22 lakidshalf

Low access, children age 0–17 at 1/2 mile, number



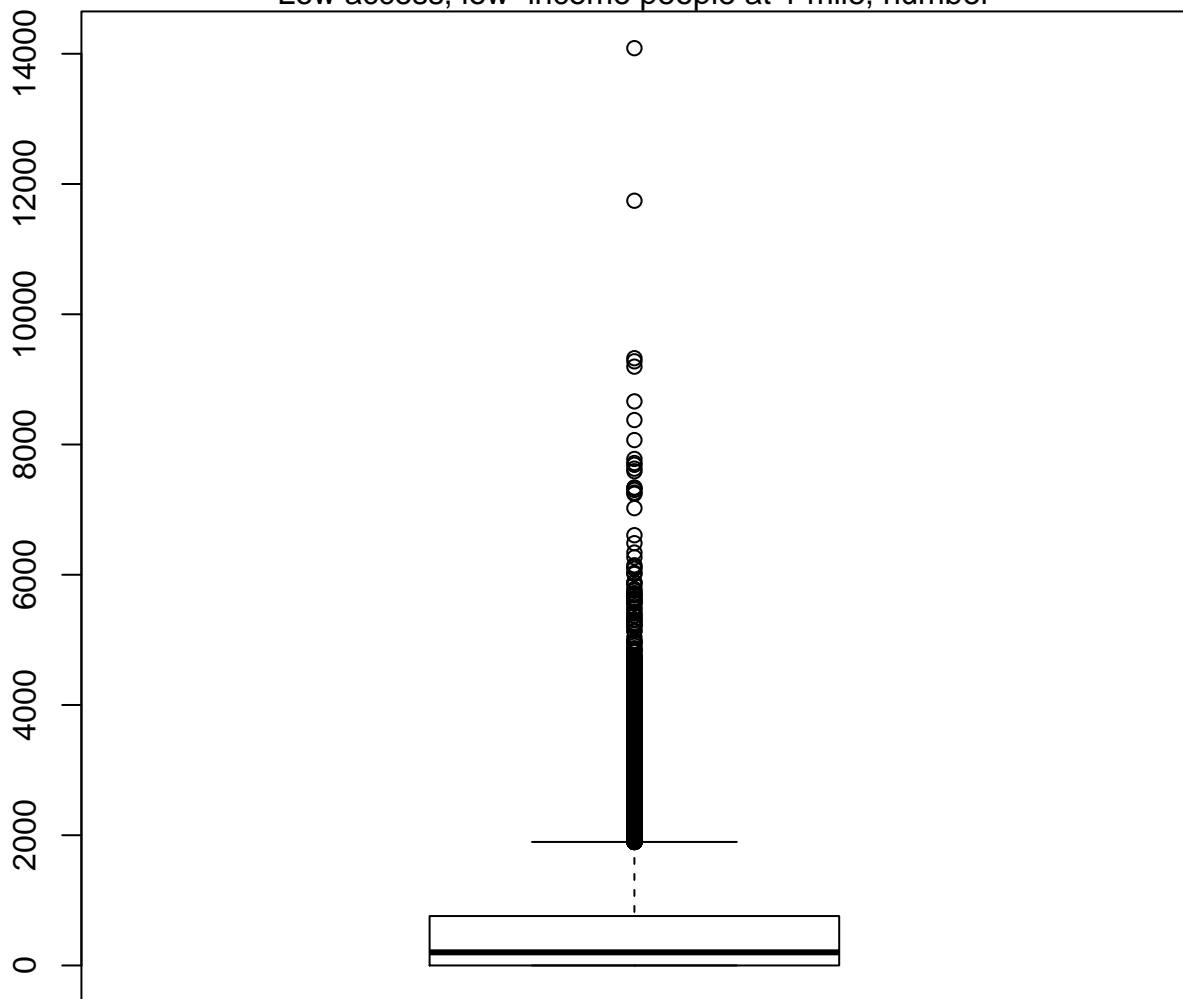
23 lakidshalfshare

Low access, children age 0–17 at 1/2 mile, share



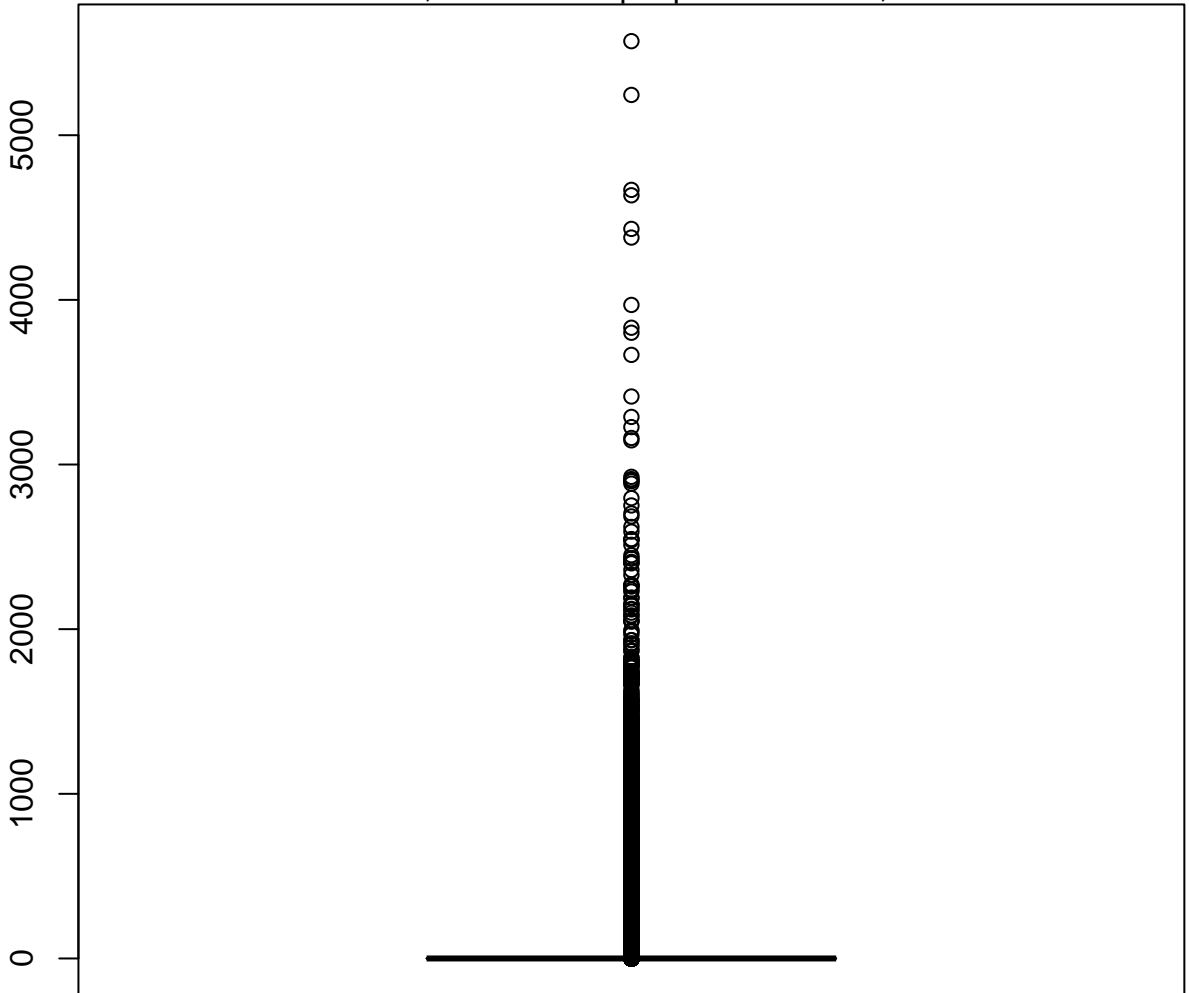
24 lalow1

Low access, low-income people at 1 mile, number



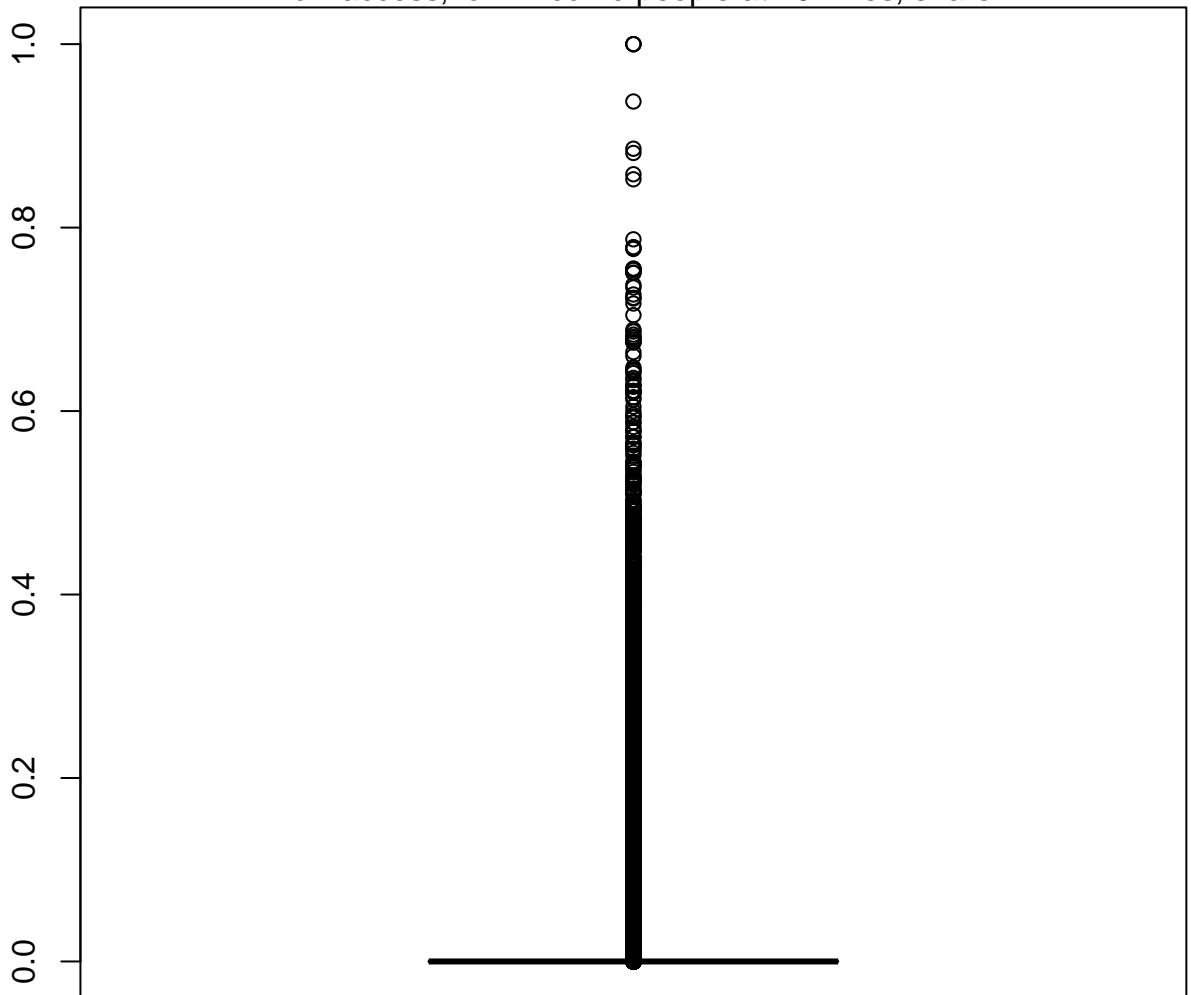
25 lalowi10

Low access, low-income people at 10 miles, number



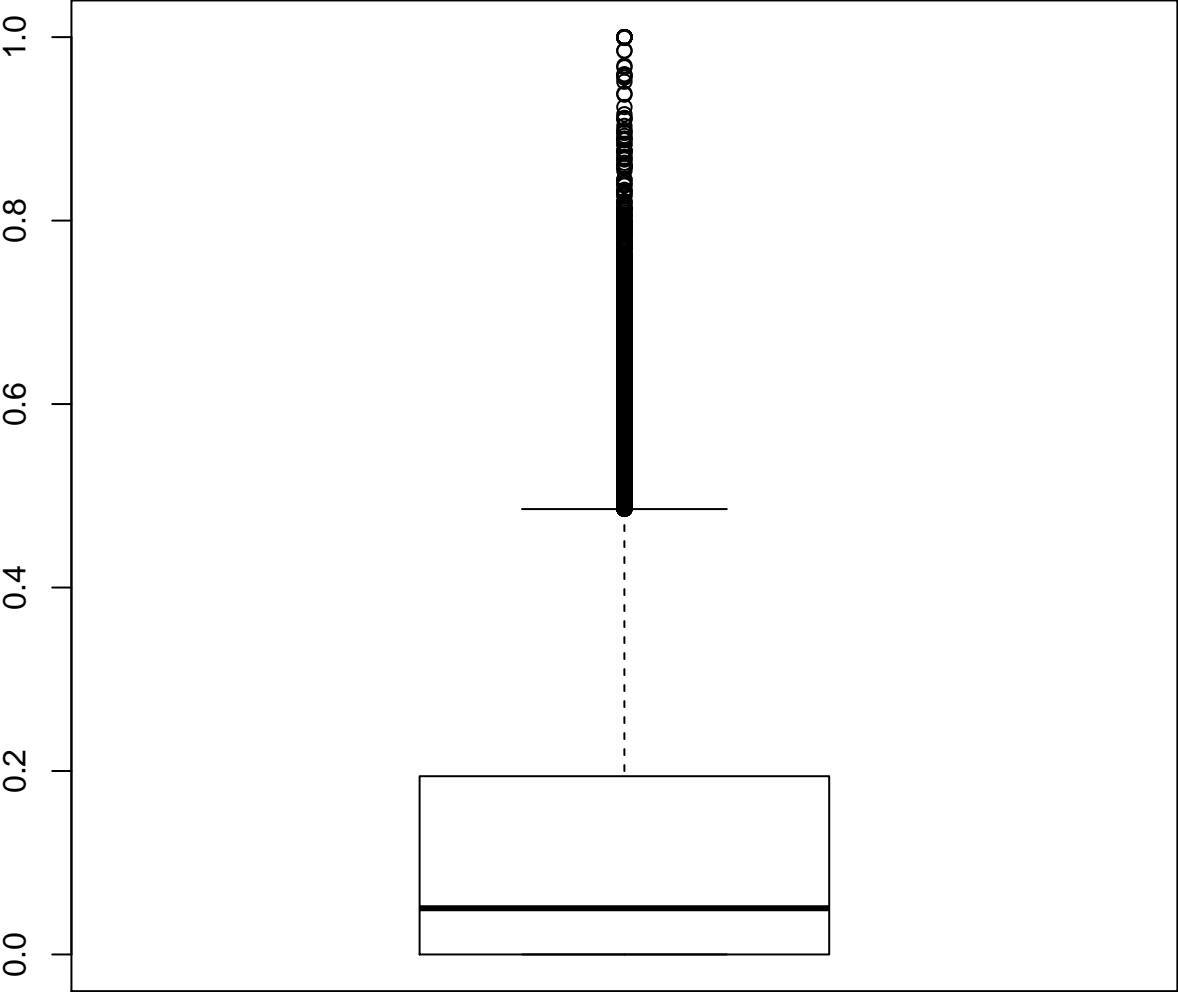
26 lalowi10share

Low access, low-income people at 10 miles, share



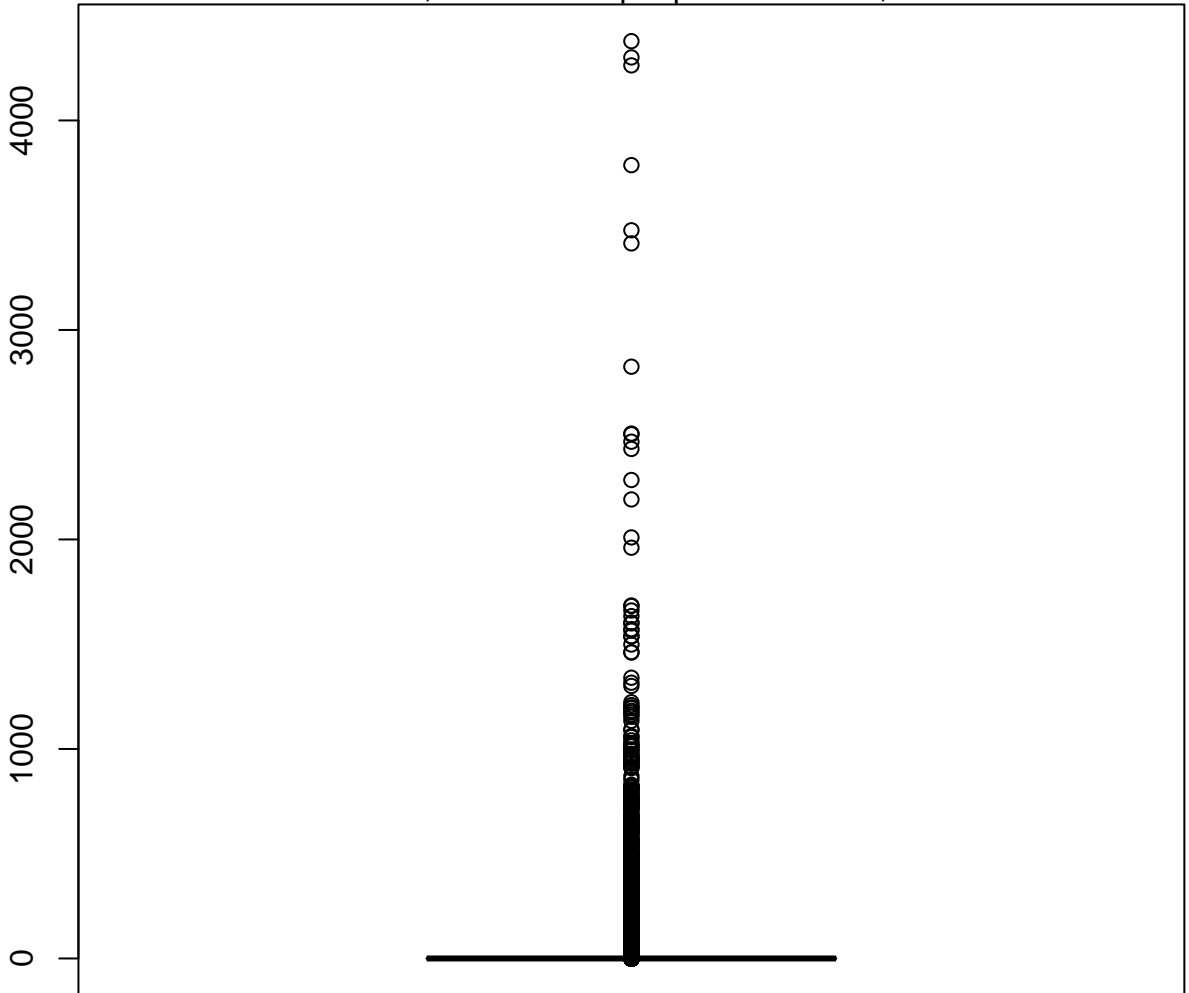
27 lalowi1share

Low access, low-income people at 1 mile, share



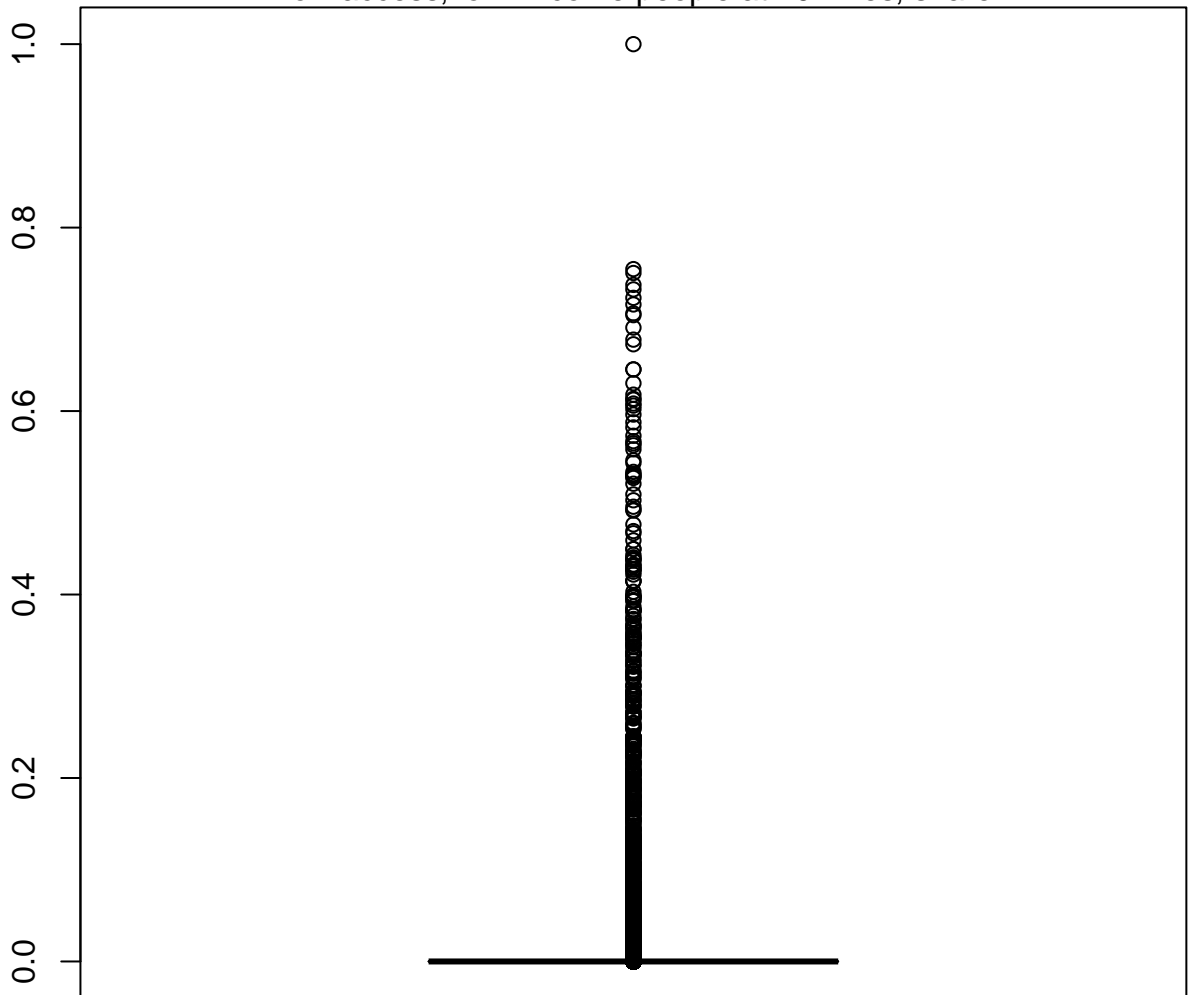
28 lalowi20

Low access, low-income people at 20 miles, number



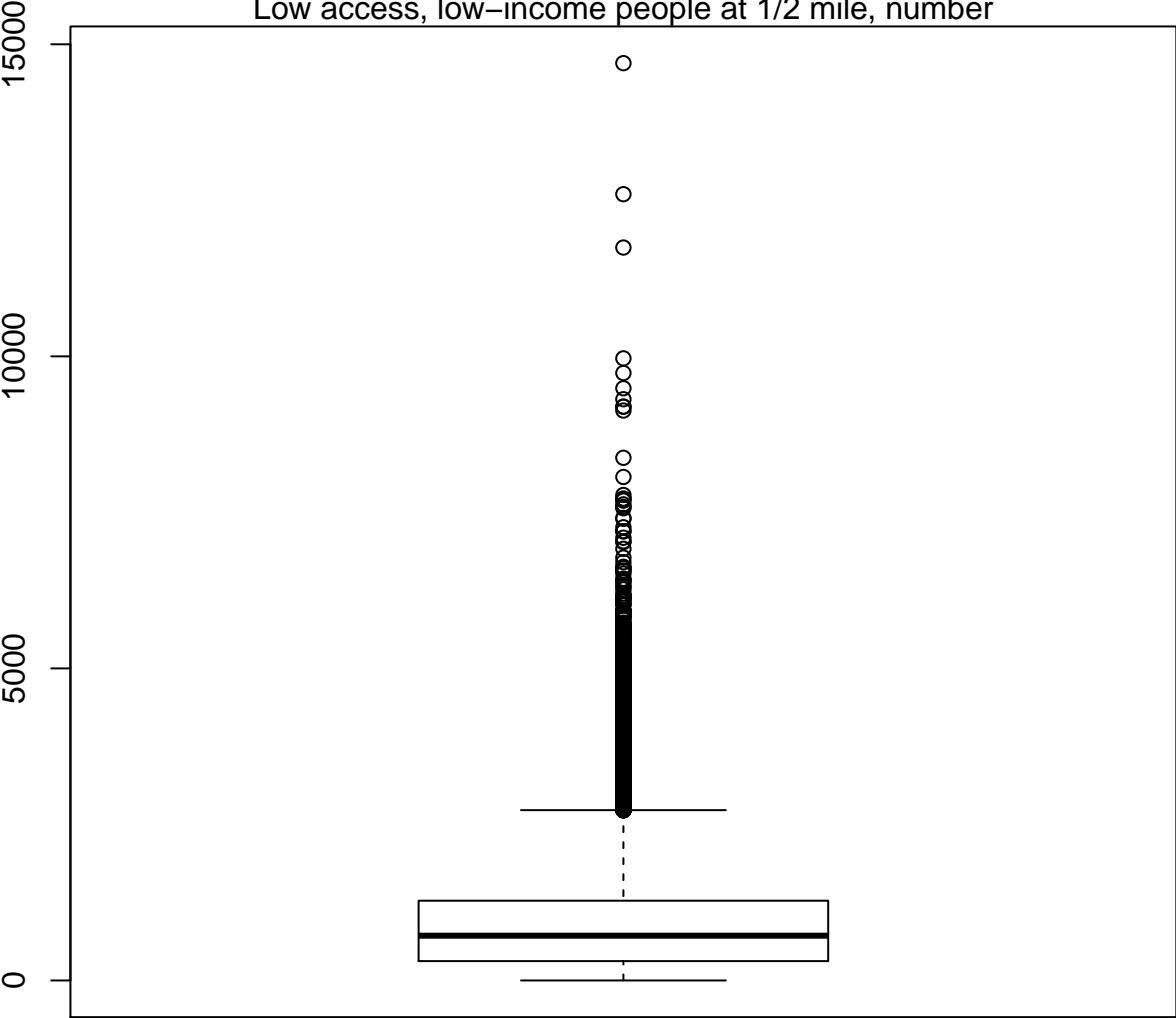
29 lalowi20share

Low access, low-income people at 20 miles, share



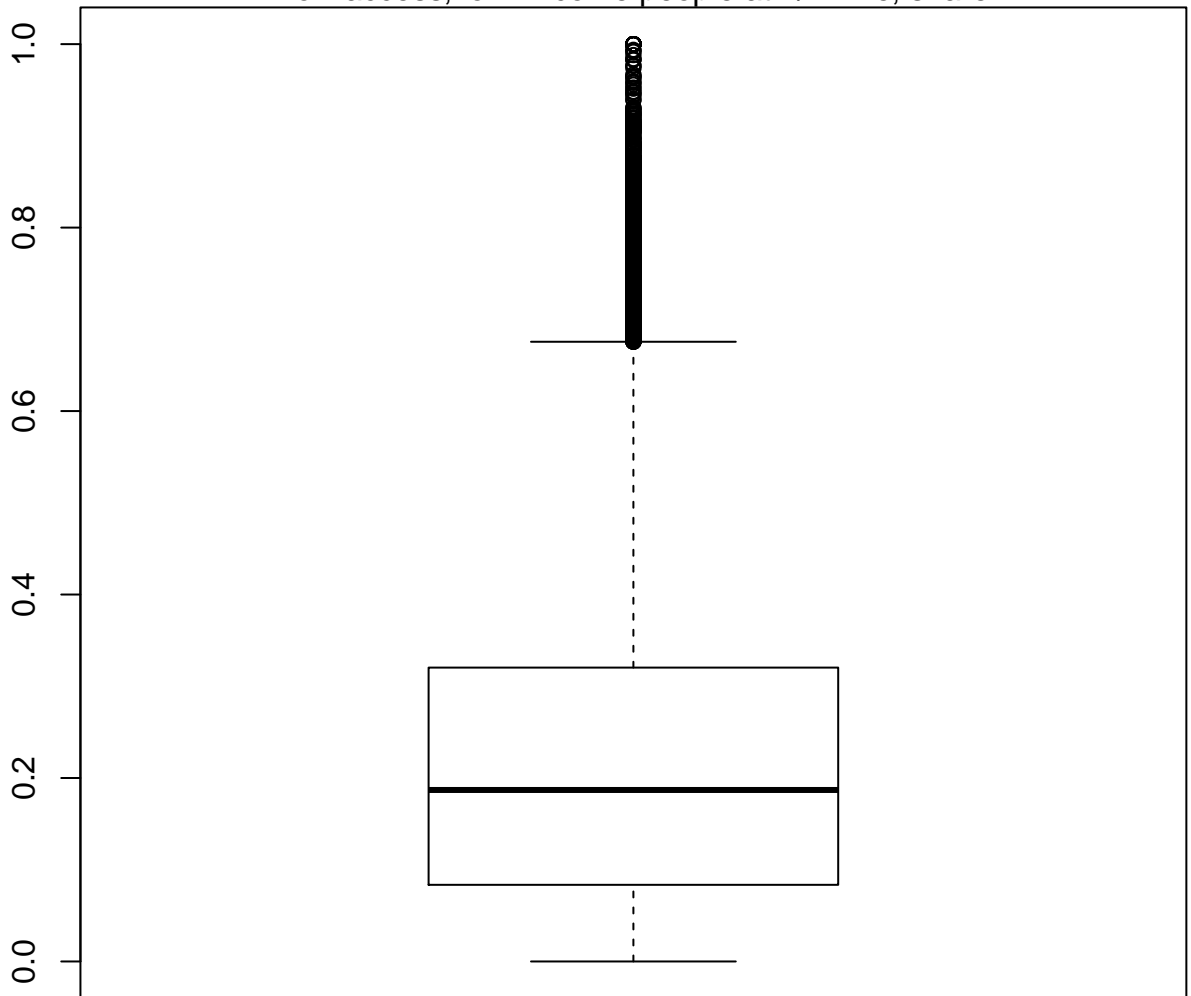
30 lalowihalf

Low access, low-income people at 1/2 mile, number



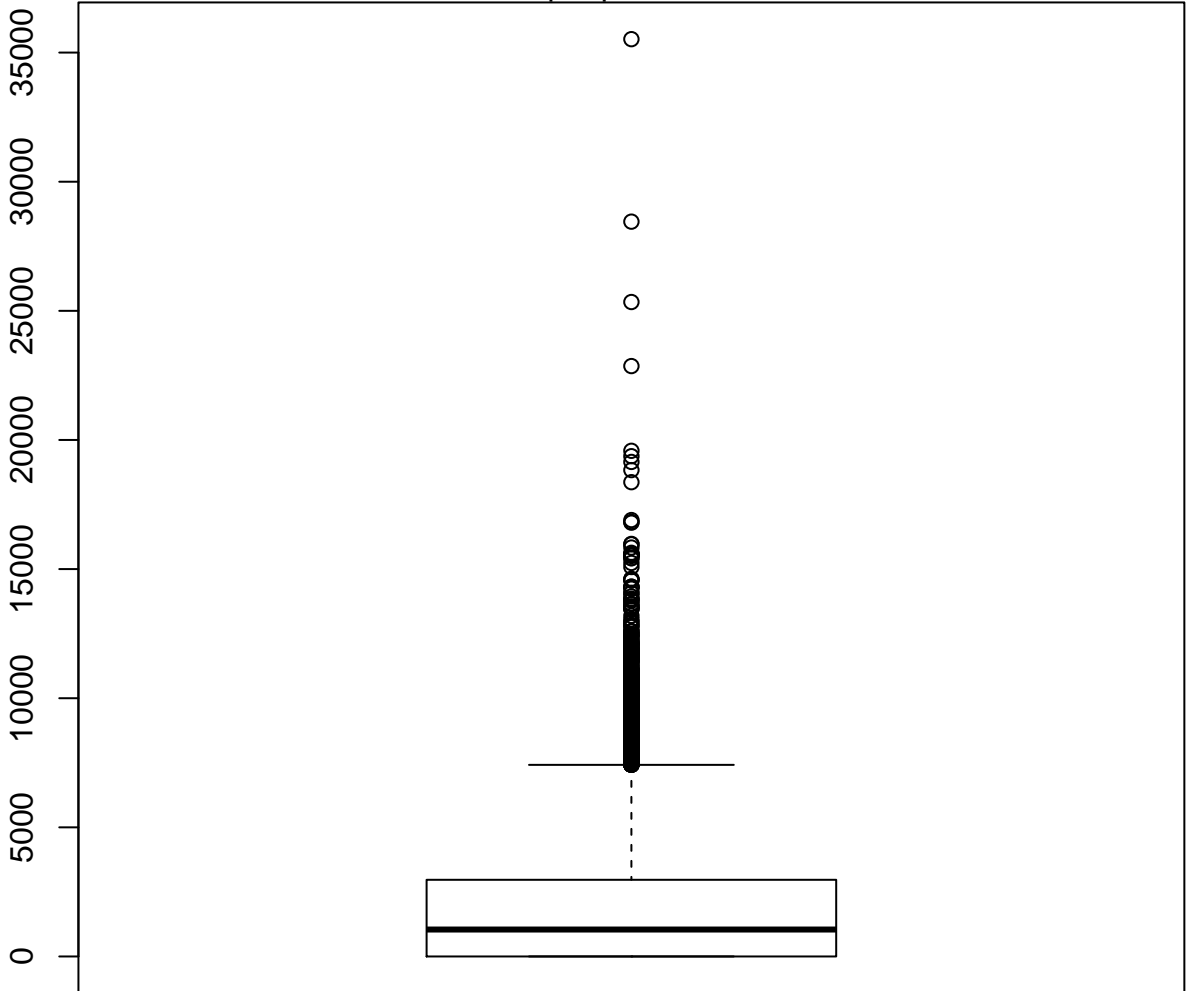
31 lalowihalfshare

Low access, low-income people at 1/2 mile, share



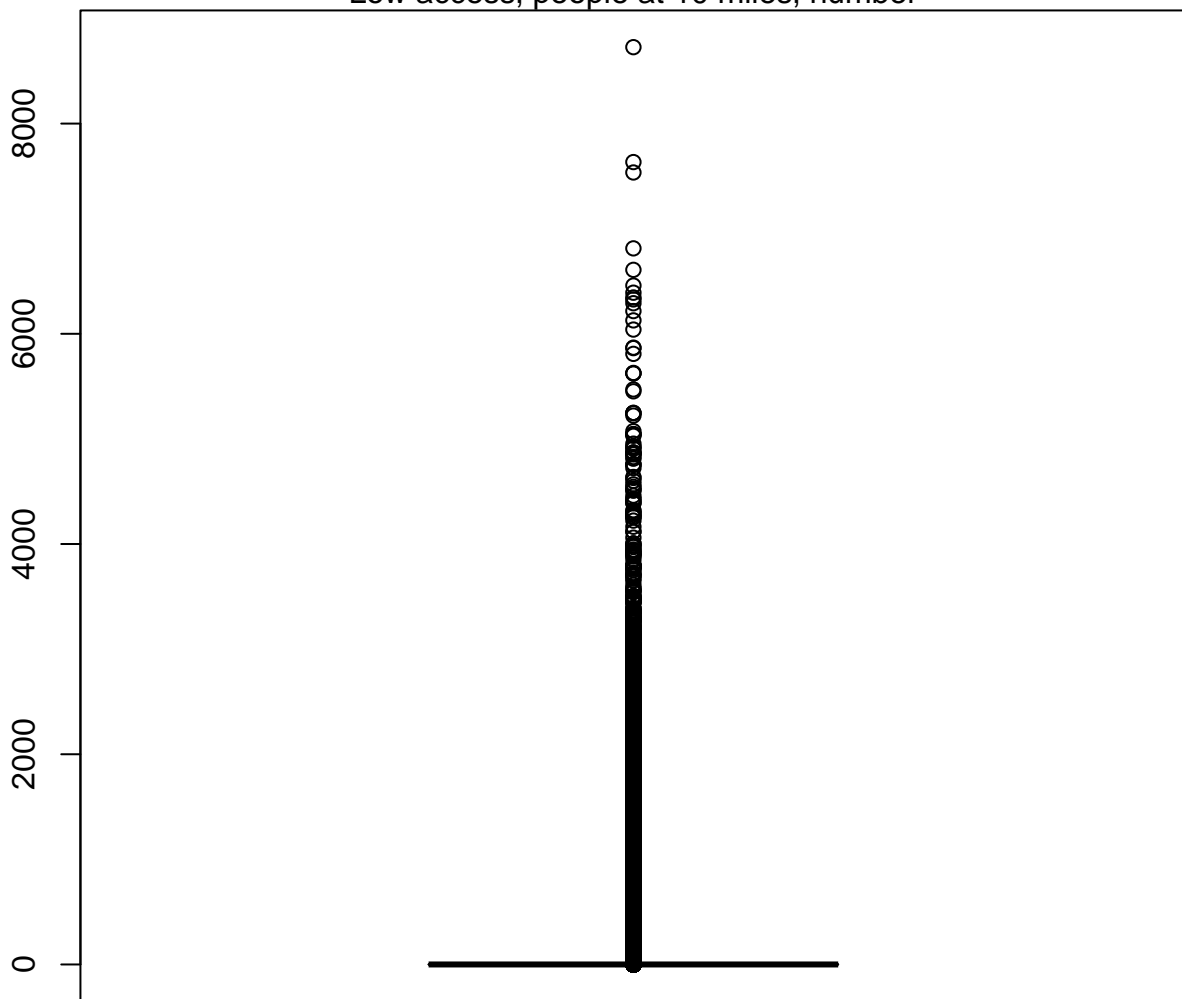
32 lapop1

Low access, people at 1 mile, number



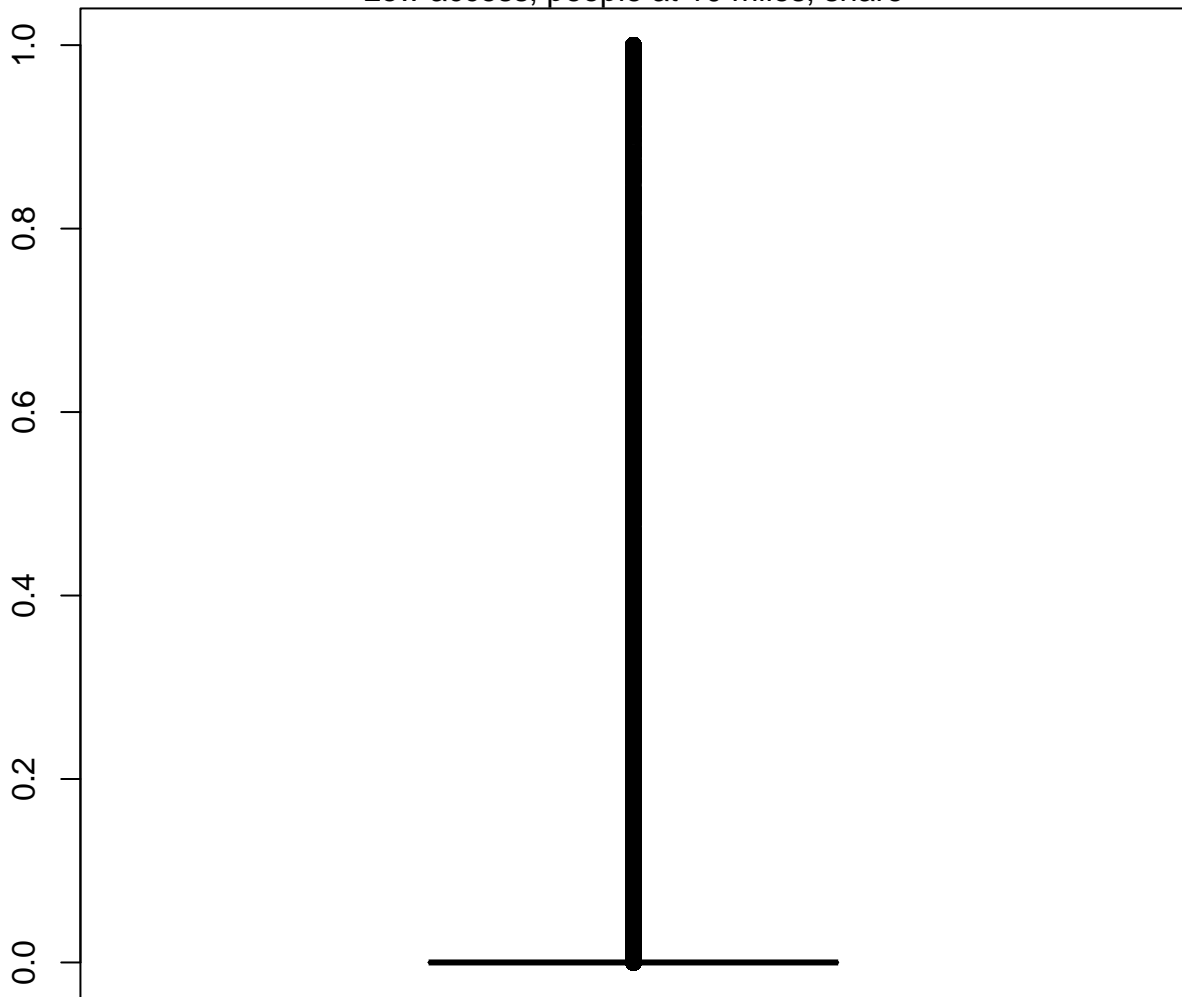
33 lapop10

Low access, people at 10 miles, number



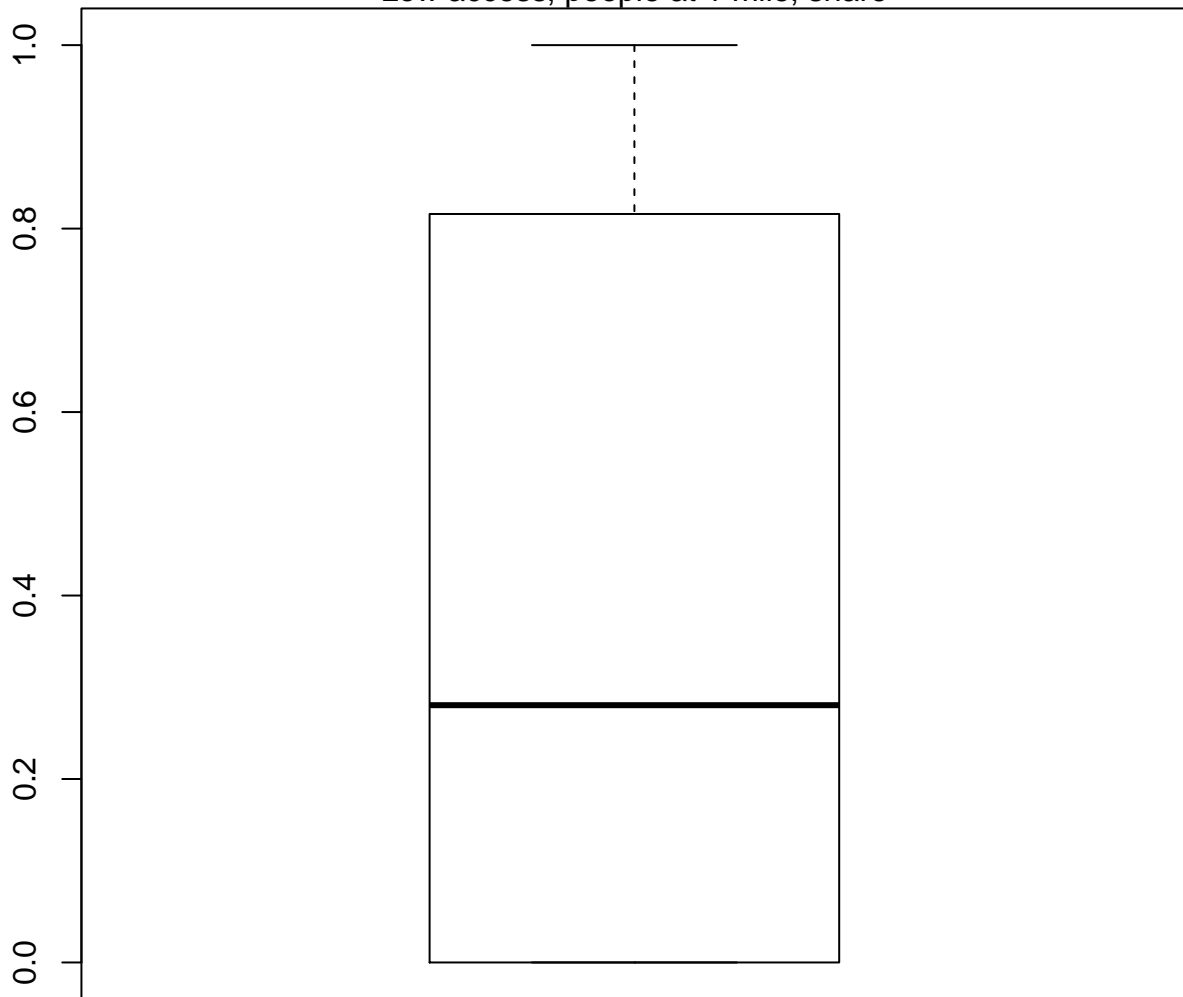
34 lapop10share

Low access, people at 10 miles, share



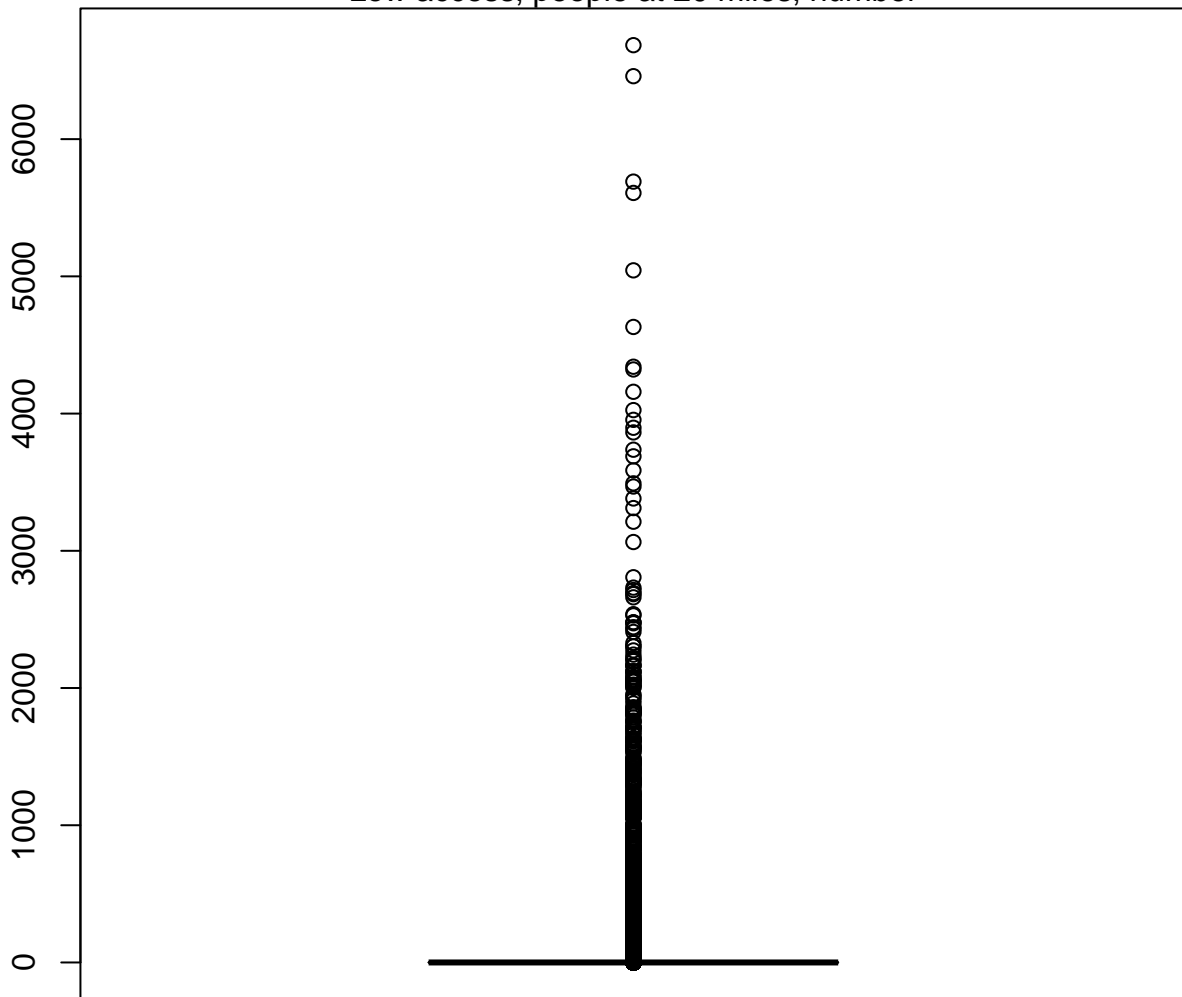
35 lapop1share

Low access, people at 1 mile, share



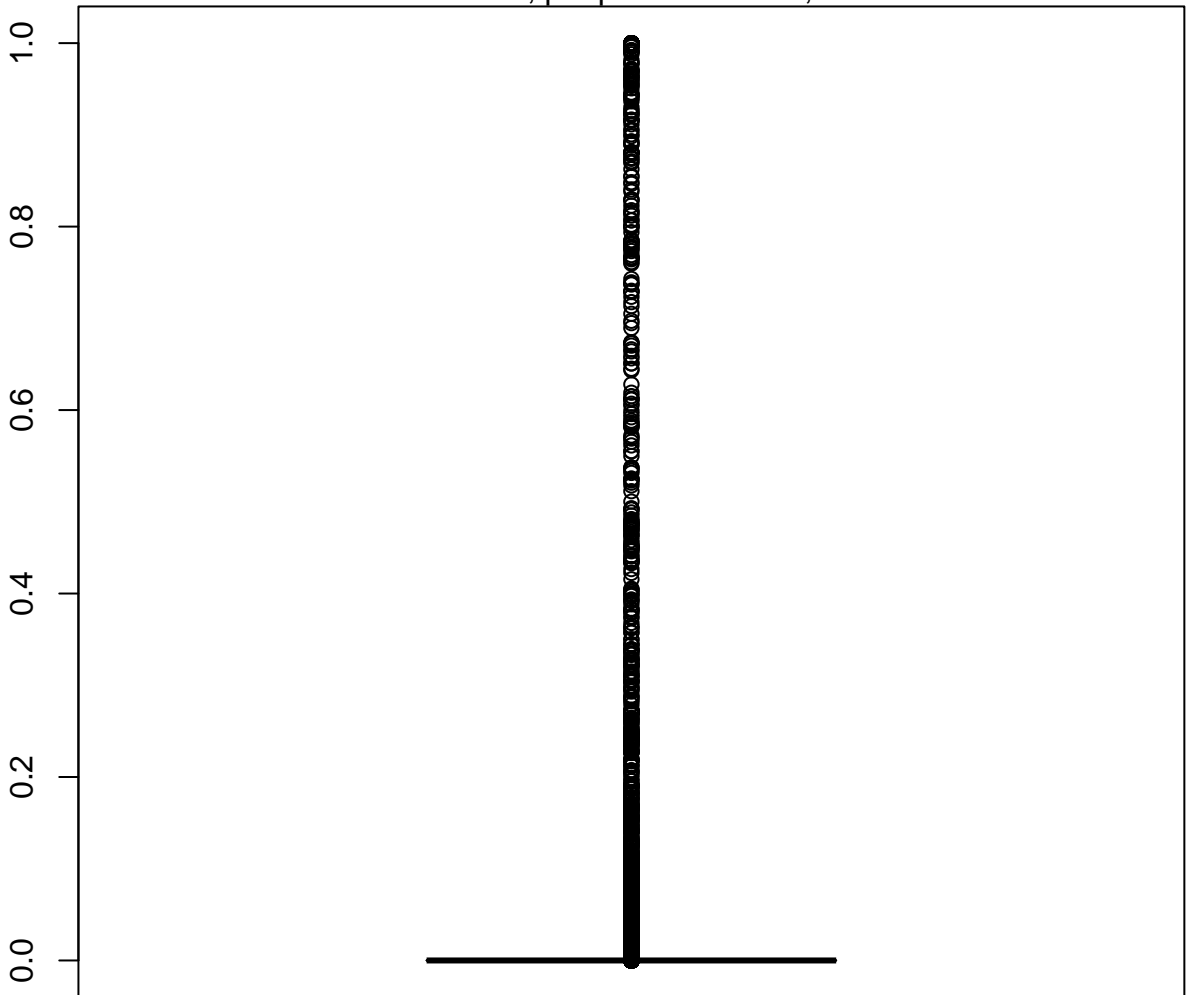
36 lapop20

Low access, people at 20 miles, number



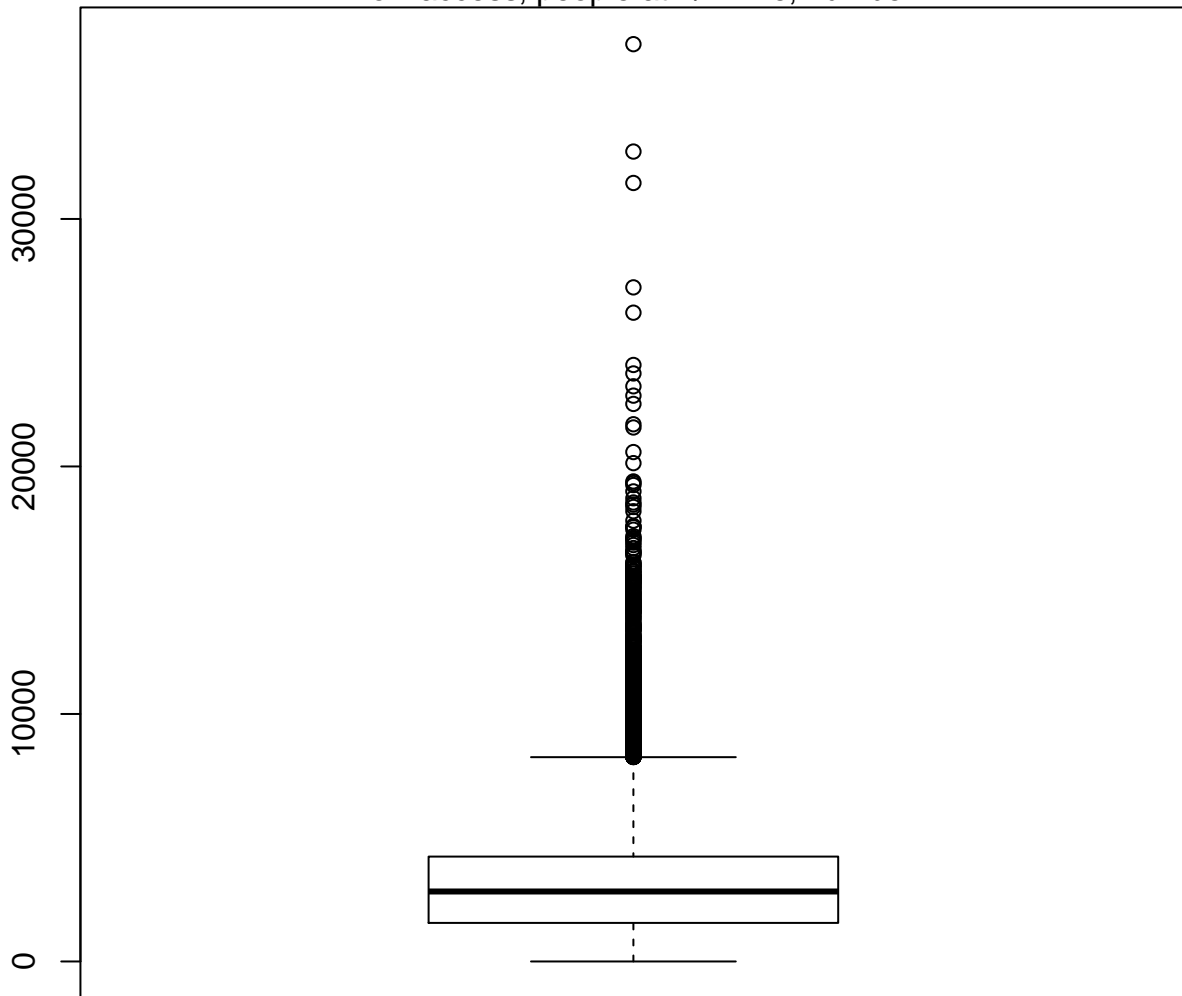
37 lapop20share

Low access, people at 20 miles, share



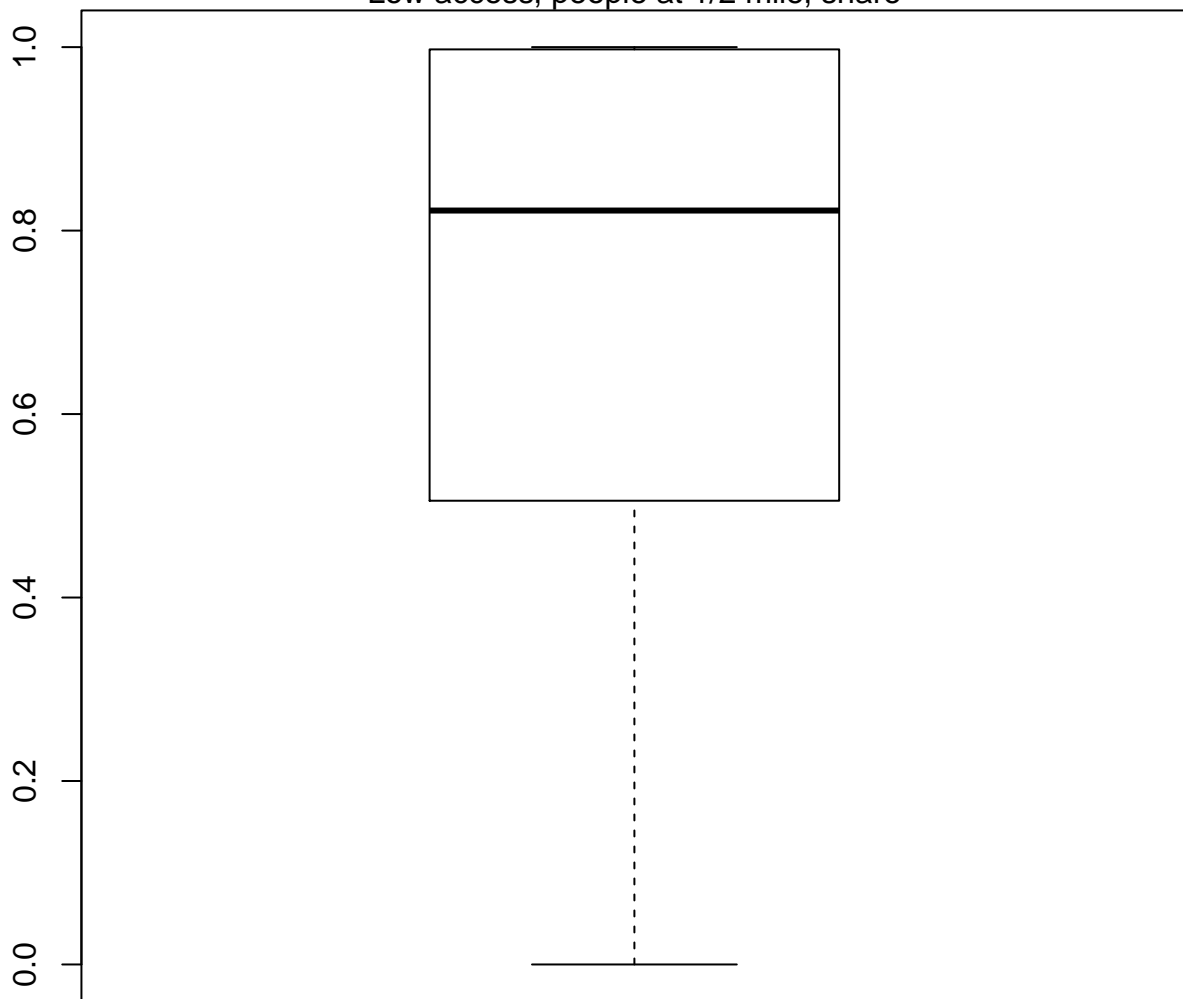
38 lapophalf

Low access, people at 1/2 mile, number



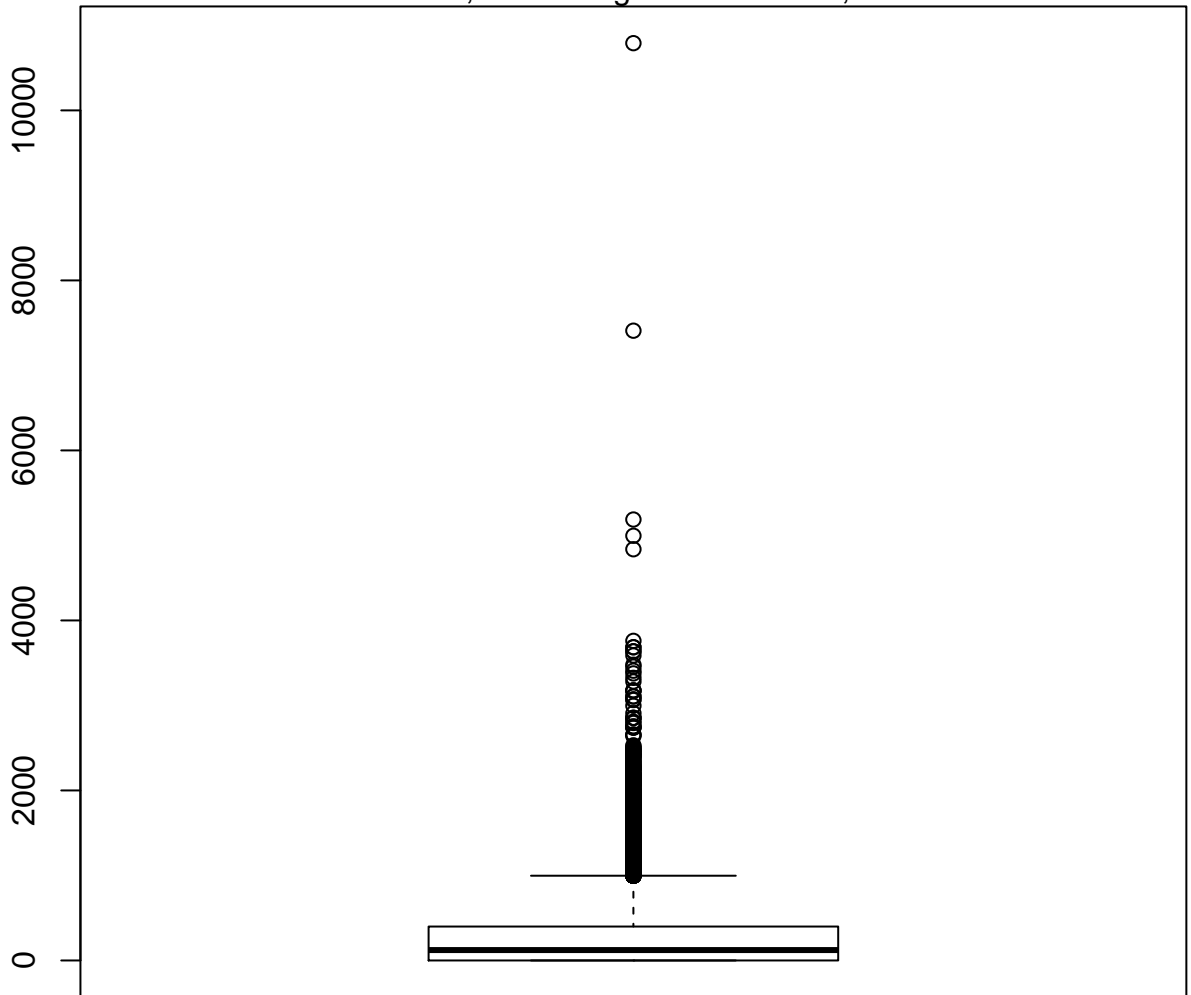
39 lapophalfshare

Low access, people at 1/2 mile, share



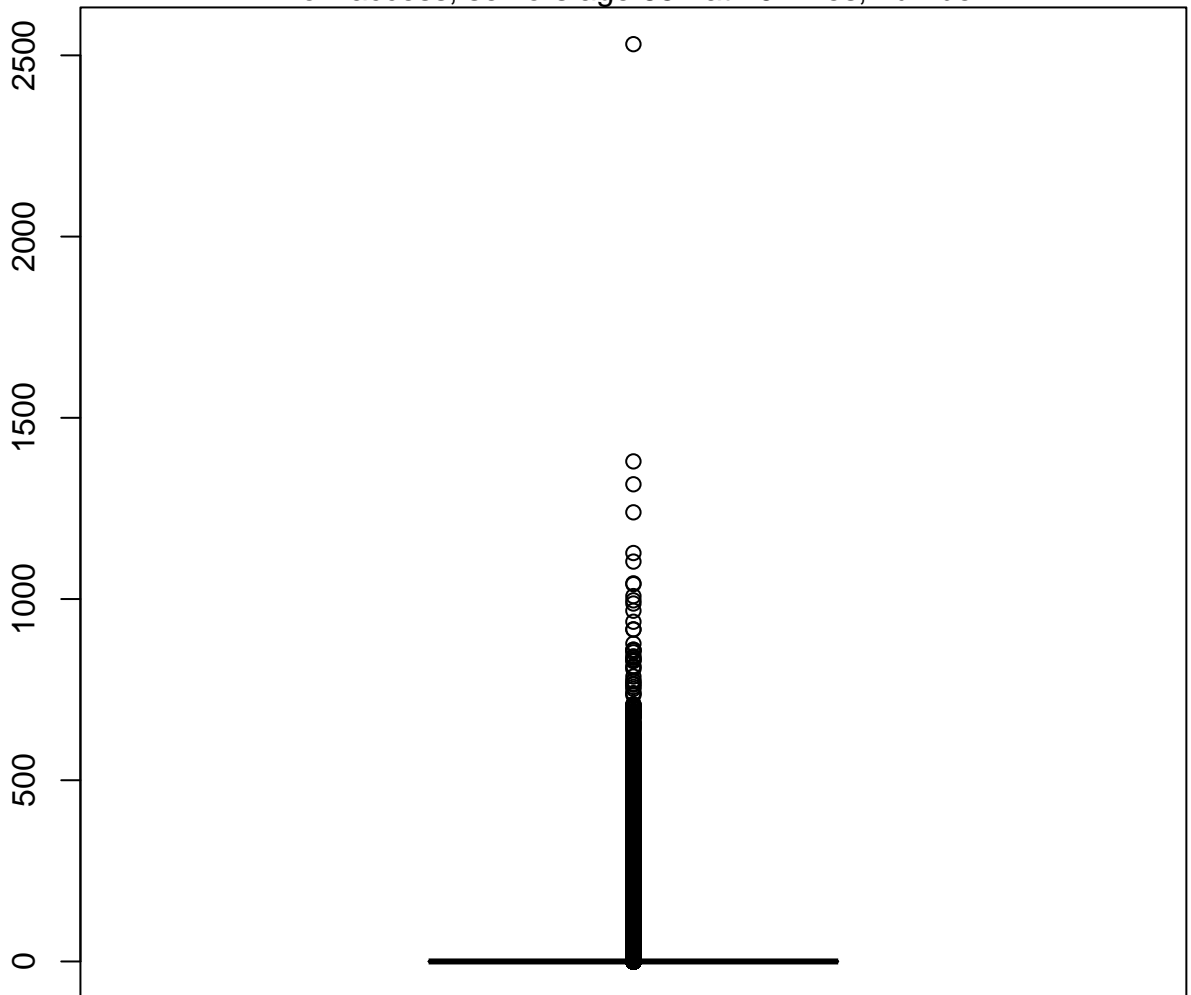
40 laseniors1

Low access, seniors age 65+ at 1 mile, number




41 laseniors10

Low access, seniors age 65+ at 10 miles, number



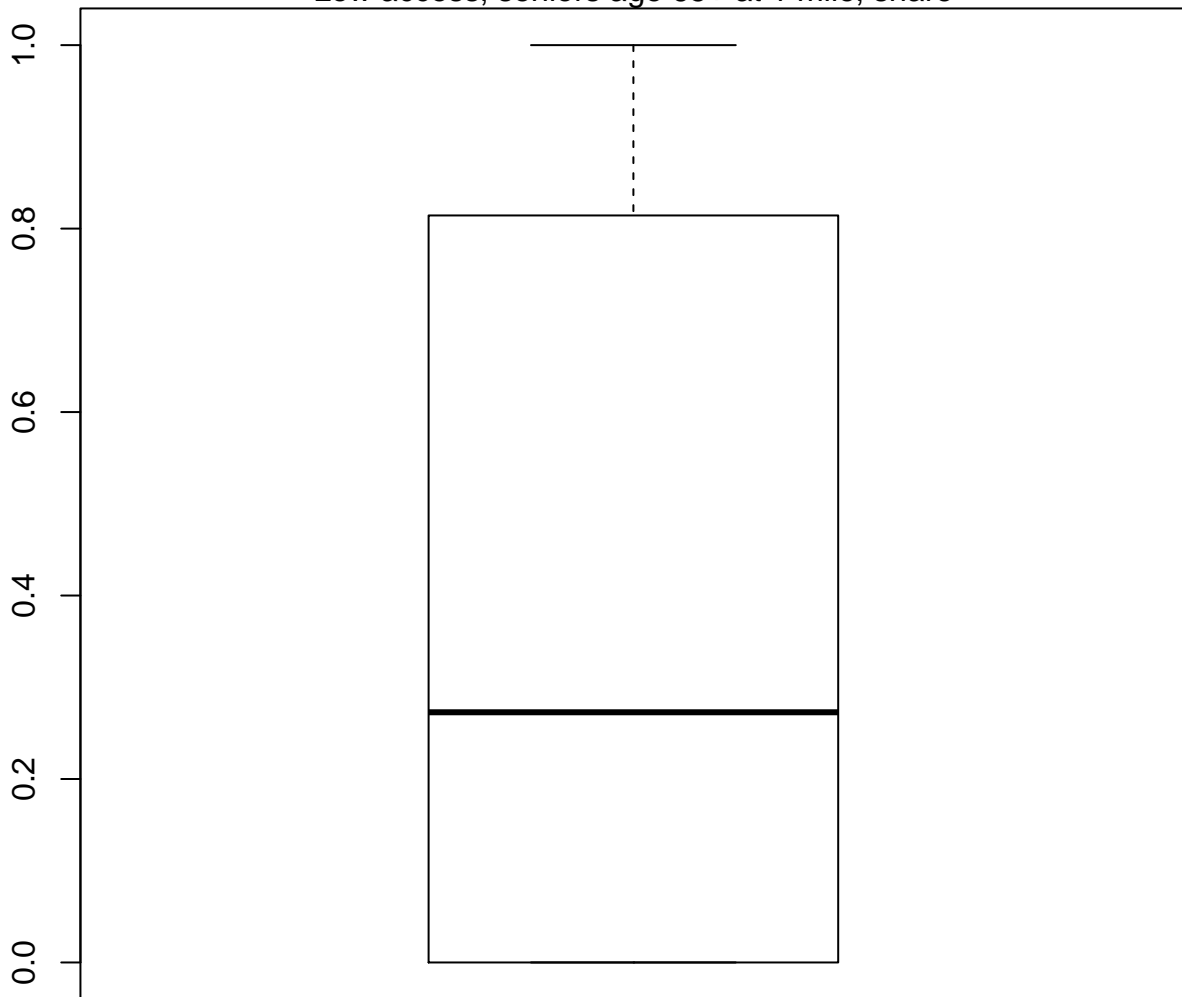
42 laseniors10share

Low access, seniors age 65+ at 10 miles, share



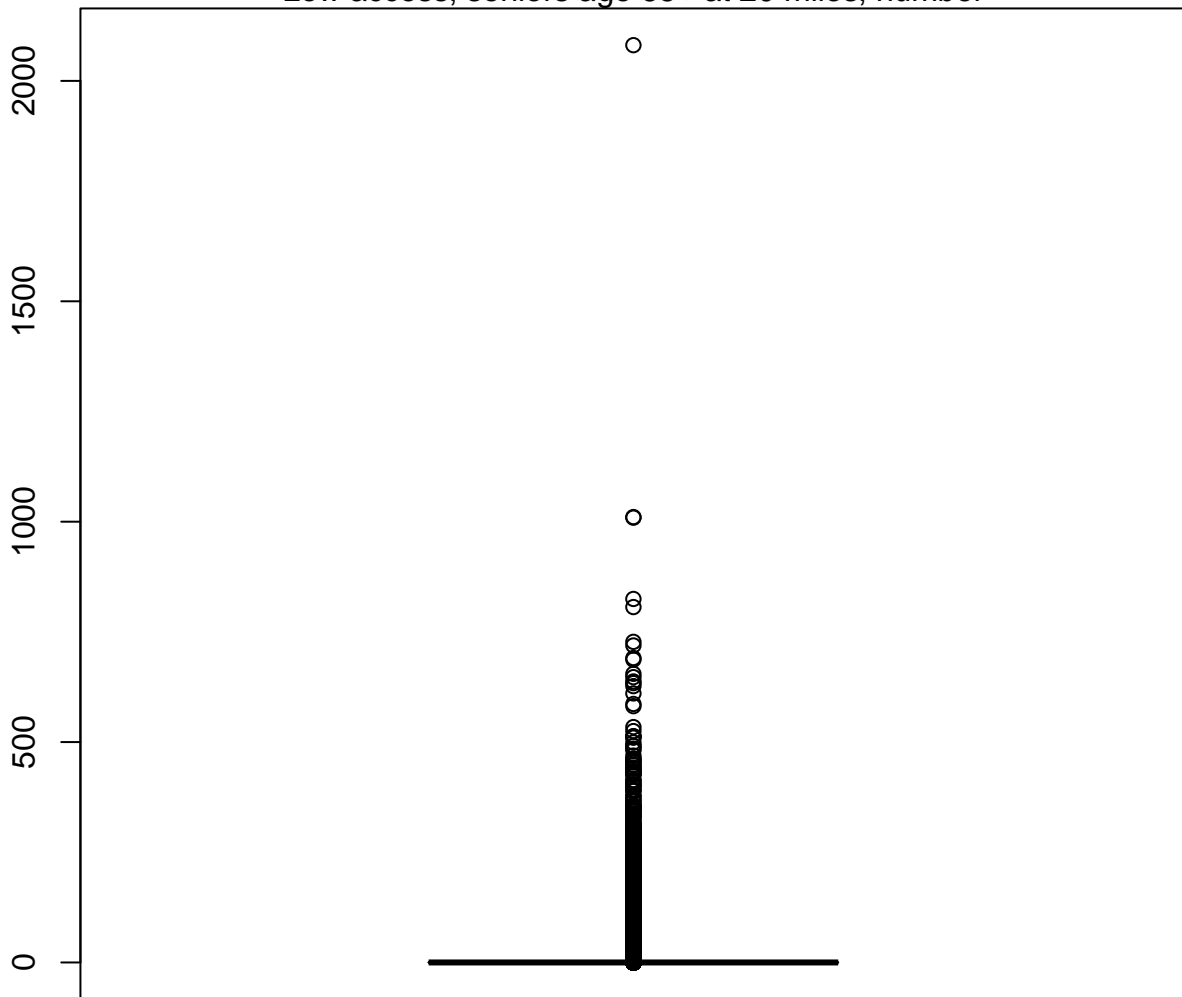
43 laseniors1share

Low access, seniors age 65+ at 1 mile, share



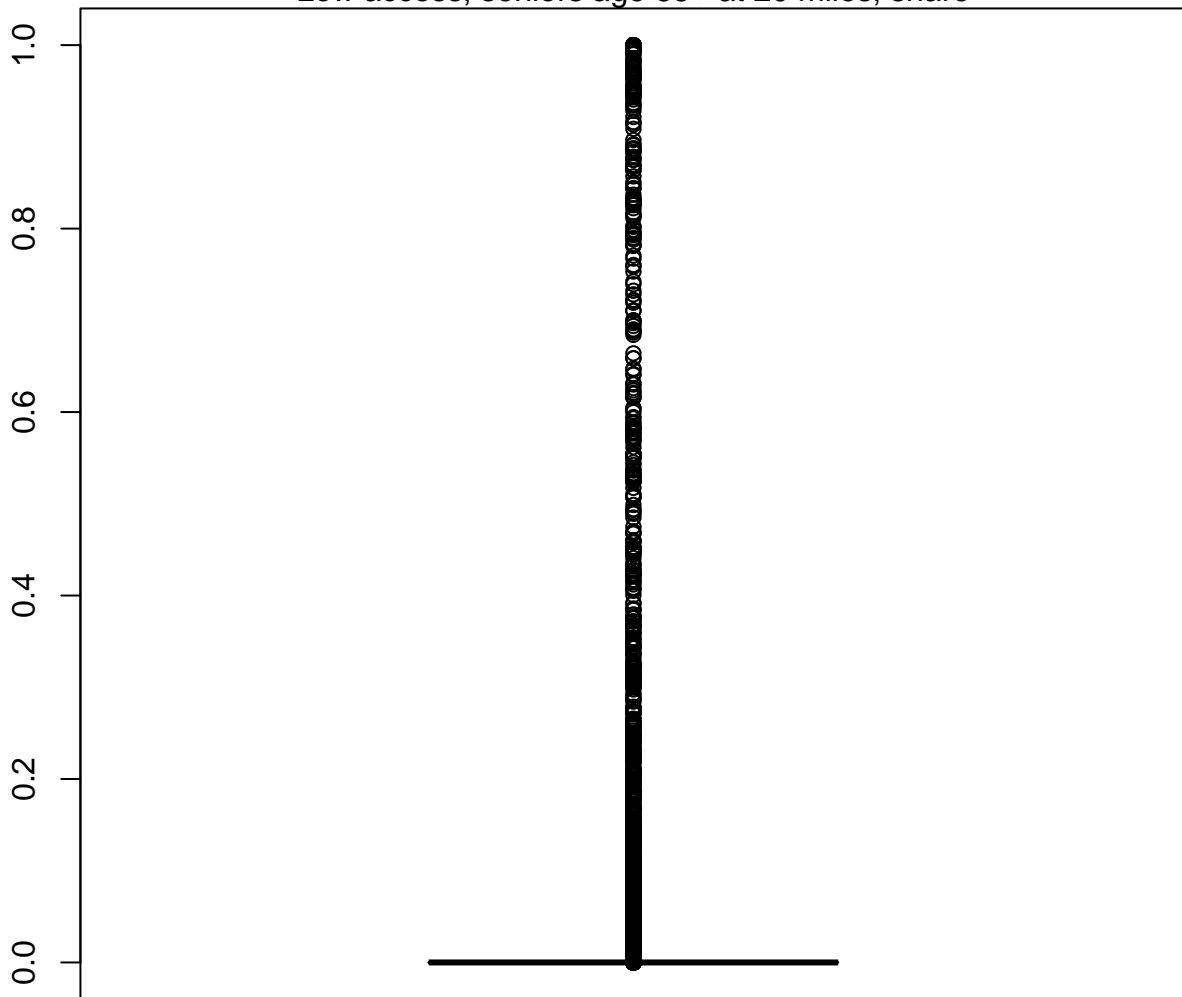
44 laseniors20

Low access, seniors age 65+ at 20 miles, number



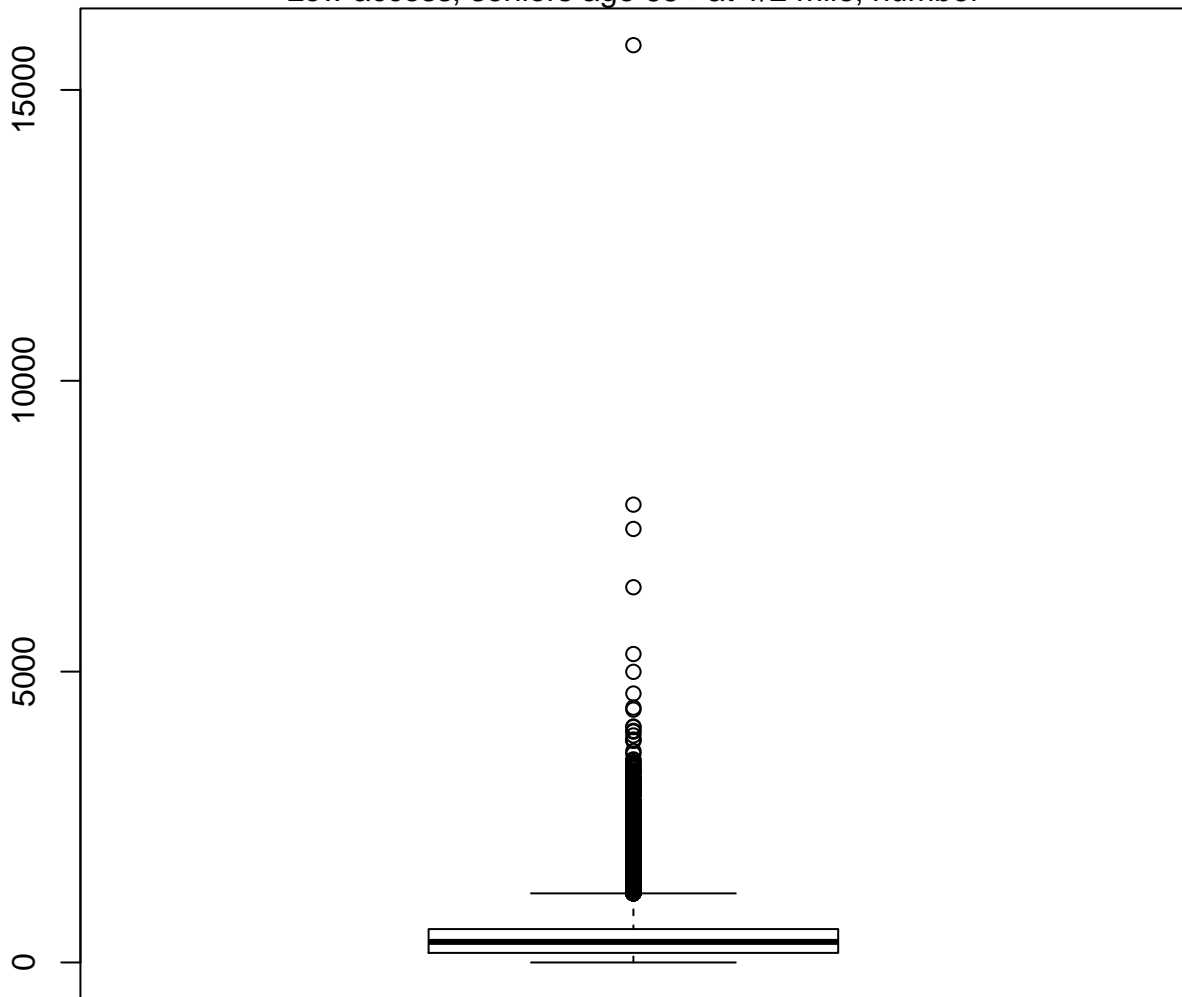
45 laseniors20share

Low access, seniors age 65+ at 20 miles, share



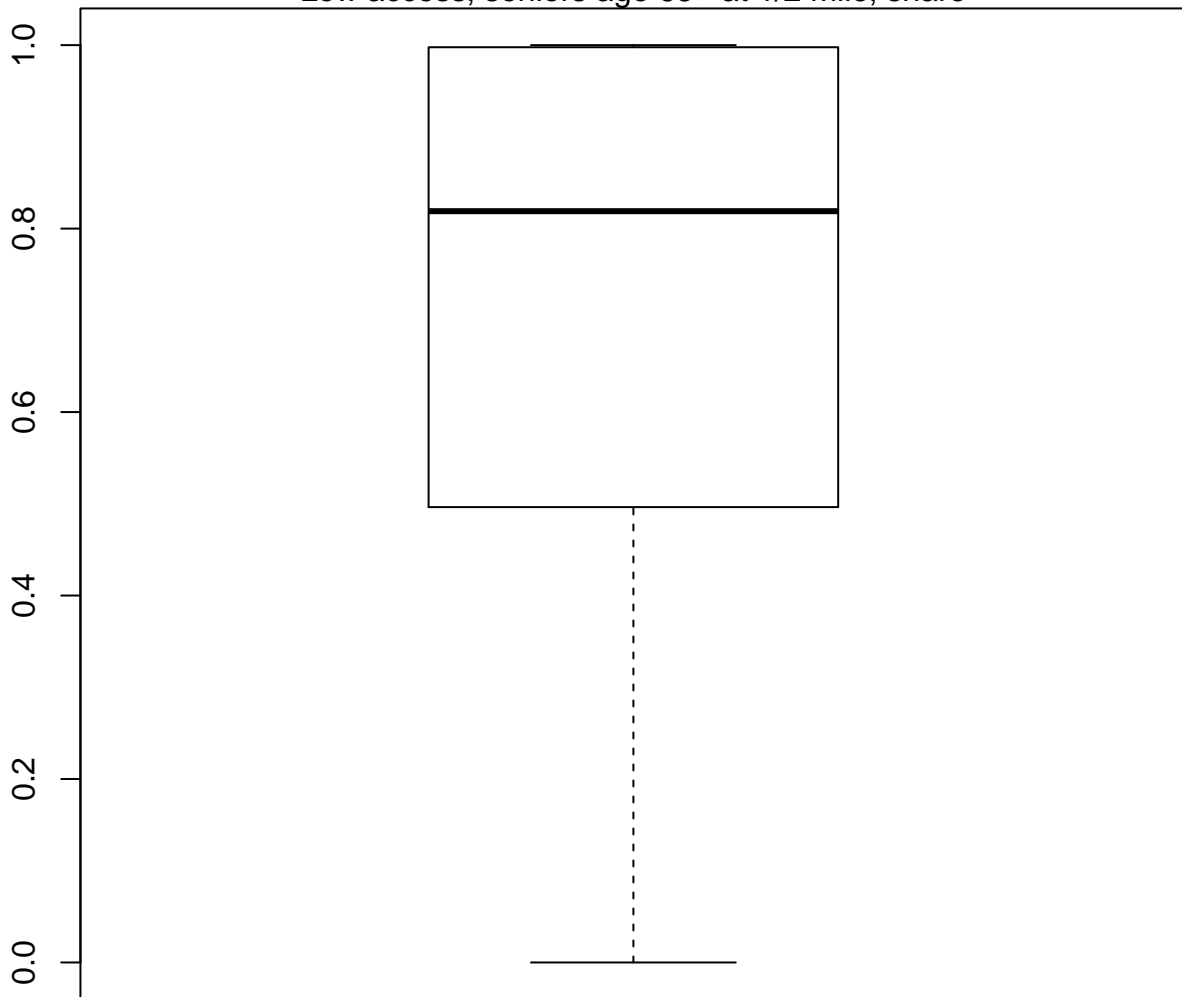
46 laseniorshalf

Low access, seniors age 65+ at 1/2 mile, number



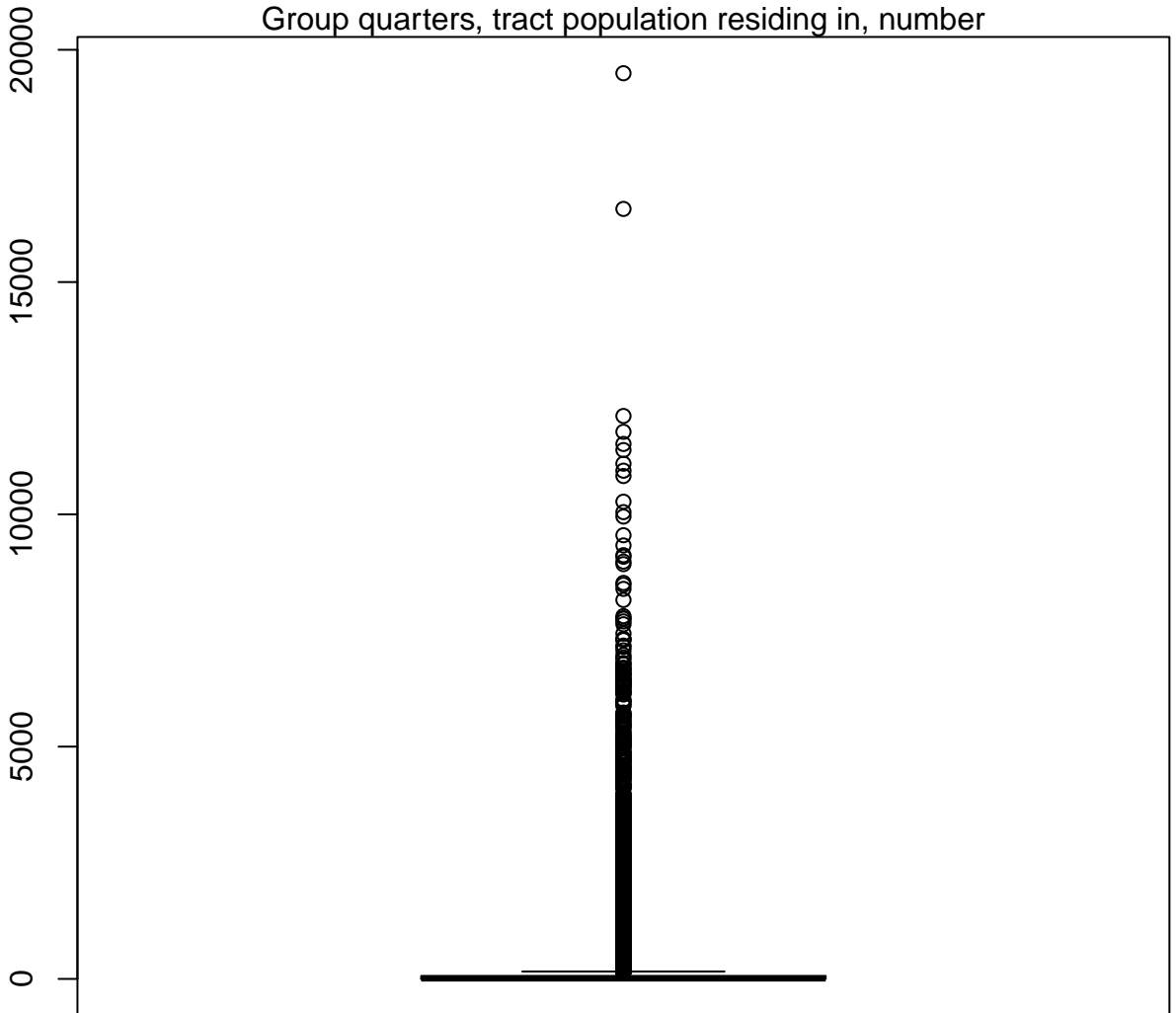
47 laseniorhalfshare

Low access, seniors age 65+ at 1/2 mile, share



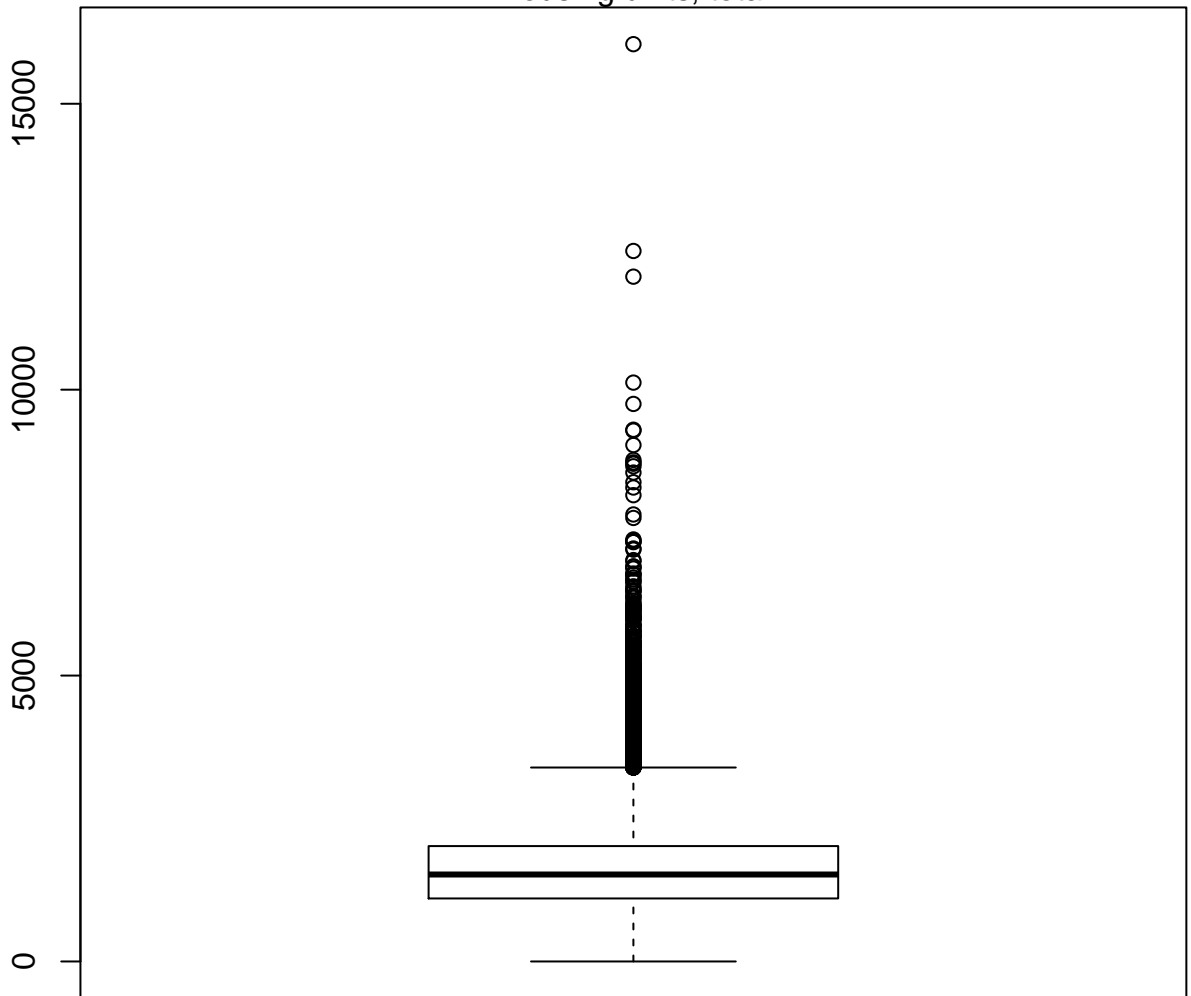
57 NUMGQTRS

Group quarters, tract population residing in, number



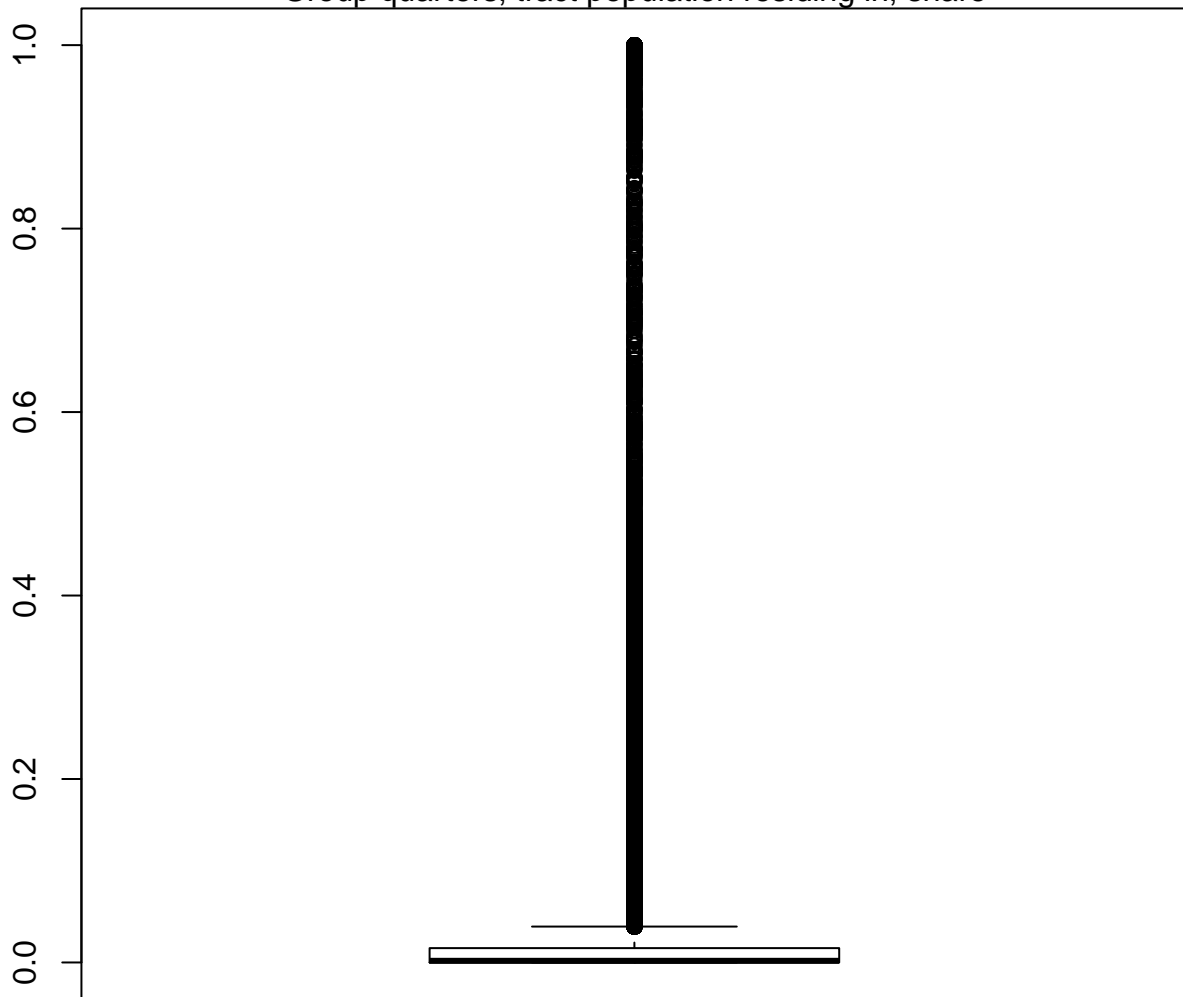
58 OHU2010

Housing units, total



59 PCTGQTRS

Group quarters, tract population residing in, share



60 POP2010

Population, tract total

