

# Layer group

Edit the contents of a layer groups

## osm\_finland:osm-finland

Configure the layers and publishing information for the current layergroup

- [Data](#)
- [Publishing](#)
- [Tile Caching](#)








- Name
- Title

- Abstract
- Workspace
- Bounds
  - Min X
  - Min Y
  - 
  - Max X
  - Max Y
  - 
  - Coordinate Reference System   [EPSG:ETRS89 / TM35FIN\(E,N\)...](#)
- 
- Mode
- ☒ Queryable
-

## • Layers

◦ [Add Layer...](#)◦ [Add Layer Group...](#)

	Drawing order	Layer	Default Style	Style	Remove
1	↓	osm_finland:Sea	<input checked="" type="checkbox"/>		⊖
2	↑ ↓	osm_finland:landuse	<input type="checkbox"/>	<a href="#">osm_landuse</a>	⊖
3	↑ ↓	osm_finland:protected	<input type="checkbox"/>	<a href="#">protected</a>	⊖
4	↑ ↓	osm_finland:waterways	<input type="checkbox"/>	<a href="#">osm_waterways</a>	⊖
5	↑ ↓	osm_finland:lakes	<input type="checkbox"/>	<a href="#">osm_lakes</a>	⊖
6	↑ ↓	osm_finland:admin_boundary	<input type="checkbox"/>	<a href="#">osm_admin_boundary</a>	⊖
7	↑ ↓	osm_finland:roads	<input type="checkbox"/>	<a href="#">osm_roads</a>	⊖
8	↑ ↓	osm_finland:railways	<input type="checkbox"/>	<a href="#">osm_railways</a>	⊖
9	↑ ↓	osm_finland:buildings	<input type="checkbox"/>	<a href="#">osm_buildings</a>	⊖

Drawing order		Layer	Default Style	Style	Remove
10	 	osm_finland:national_boundary	<input type="checkbox"/>	<a href="#">national_boundary</a>	
11	 	osm_finland:places	<input type="checkbox"/>	<a href="#">osm_places</a>	
12		osm_finland:points	<input checked="" type="checkbox"/>		