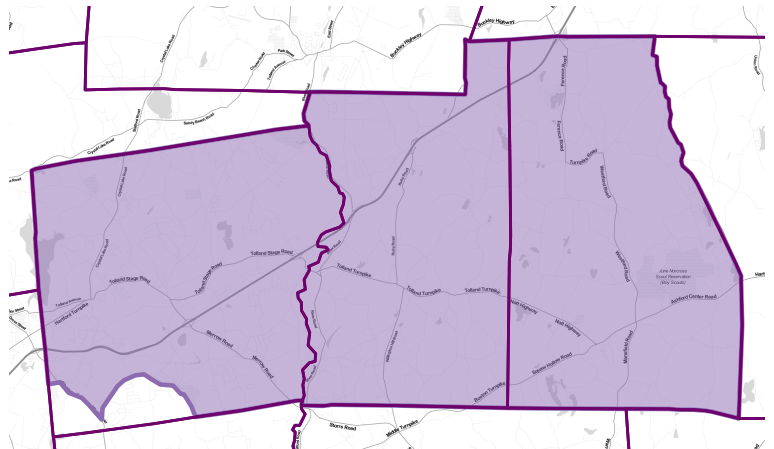
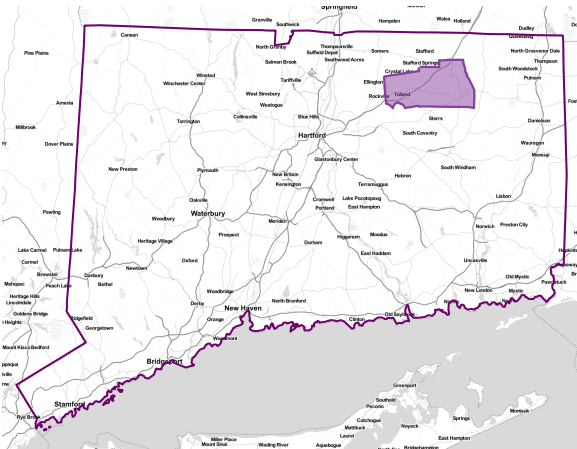


# Connecticut State Legislative Profile, 2020

See data and interactive maps for all state Senate and House districts on DataHaven's Dashboard page (<https://www.ctdatahaven.org/data-dashboard>).

## State House District 53

- Represented by Pat Wilson Pheanious (D)
- Covers all or parts of Ashford, Tolland and Willington
- Total population: 23,926 (9,050 households)



■ Dist. 53    □ Town boundaries

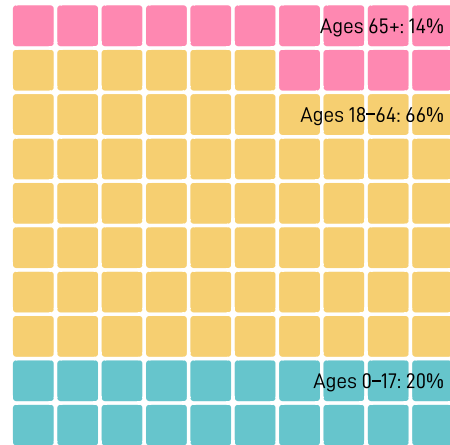
## Demographics

### Population by age, 2018

Connecticut



Dist. 53

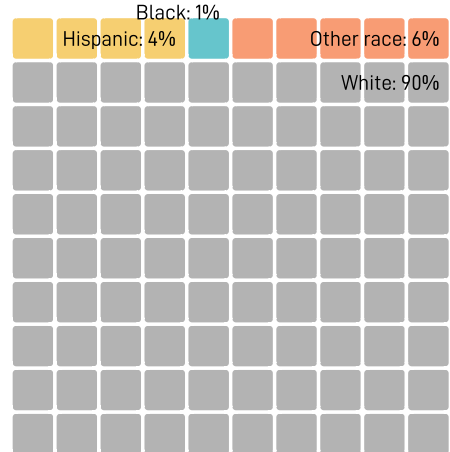


### Population by race, 2018

Connecticut

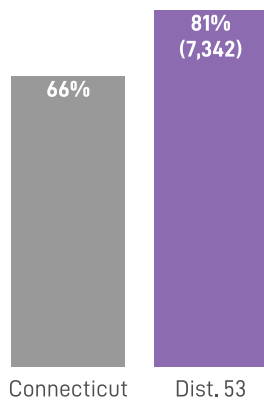


Dist. 53

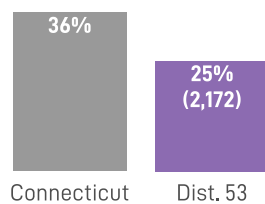


## Households and income

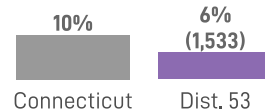
### Homeownership rate



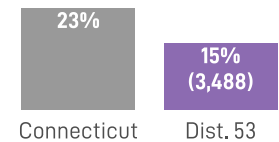
### Cost burden rate



### Poverty rate



### Low-income rate



## Sources

DataHaven analysis (2020) of US Census Bureau. (2018). American Community Survey 2018 5-year estimates.

---

DataHaven

129 Church Street, Suite 605

New Haven, CT 06510

(203) 500-7059 / [info@ctdatahaven.org](mailto:info@ctdatahaven.org)

[ctdatahaven.org](http://ctdatahaven.org)

DataHaven is a non-profit organization with a 25-year history of public service to Greater New Haven and Connecticut. Our mission is to improve quality of life by collecting, sharing, and interpreting public data for effective decision making. DataHaven is a formal partner of the National Neighborhood Indicators Partnership of the Urban Institute in Washington, DC.