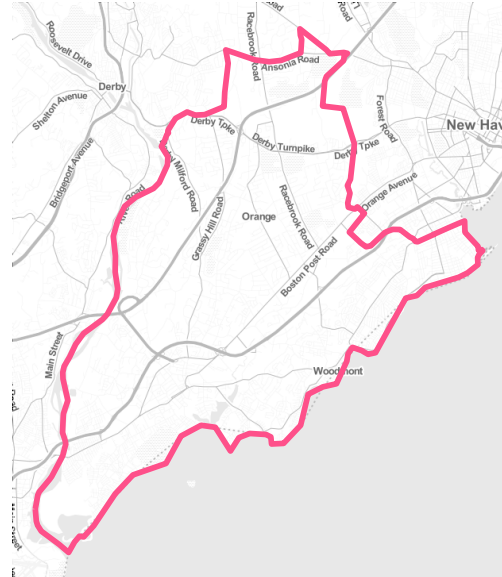
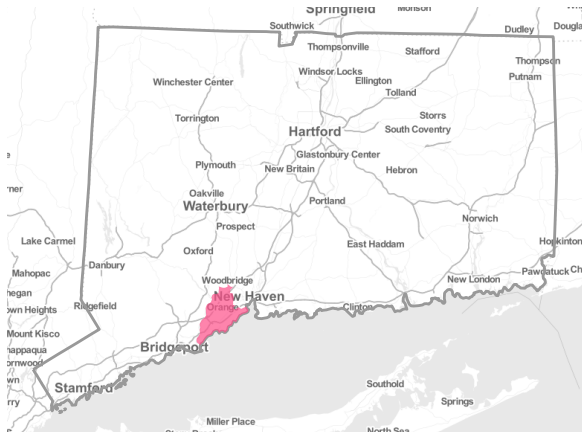


Connecticut State Legislative Profile, 2016

See full dataset and interactive maps for all state Senate and House districts: <https://ct-data-haven.github.io/legis2016/>

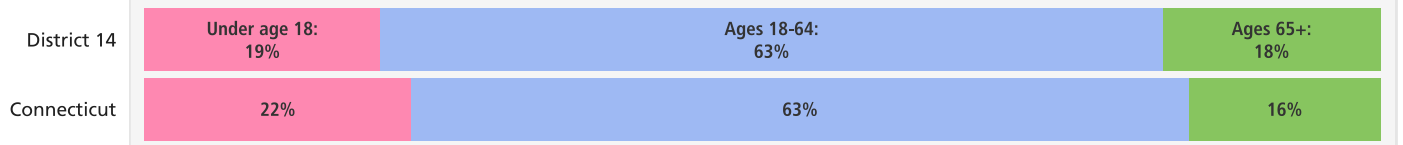
State Senate District 14

- Represented by Sen. Gayle S. Slossberg (D)
- Covers all or parts of Milford, Orange, West Haven, Woodbridge
- Total population: 94,641 (36,977 households)

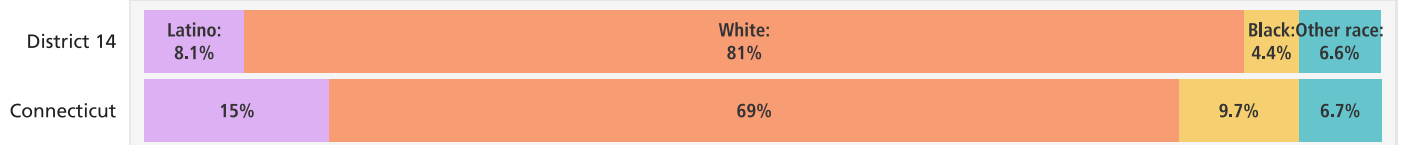


Demographics

Age

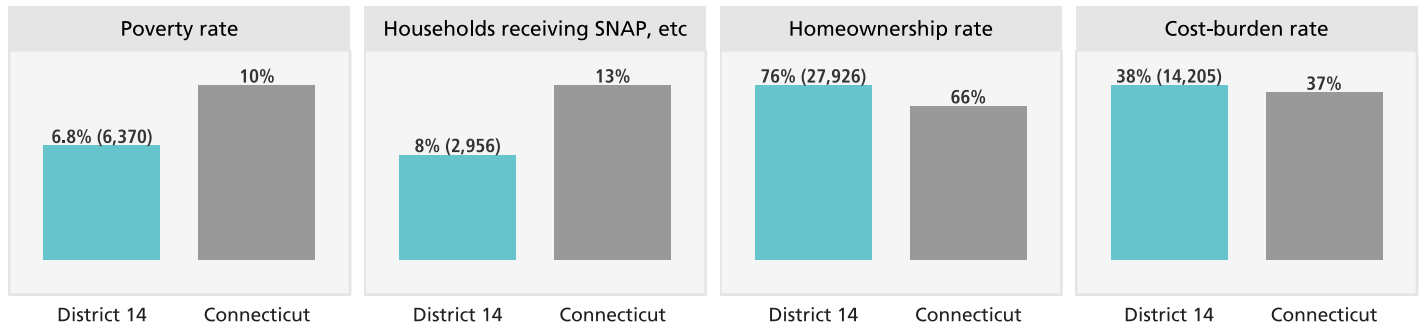


Race and ethnicity



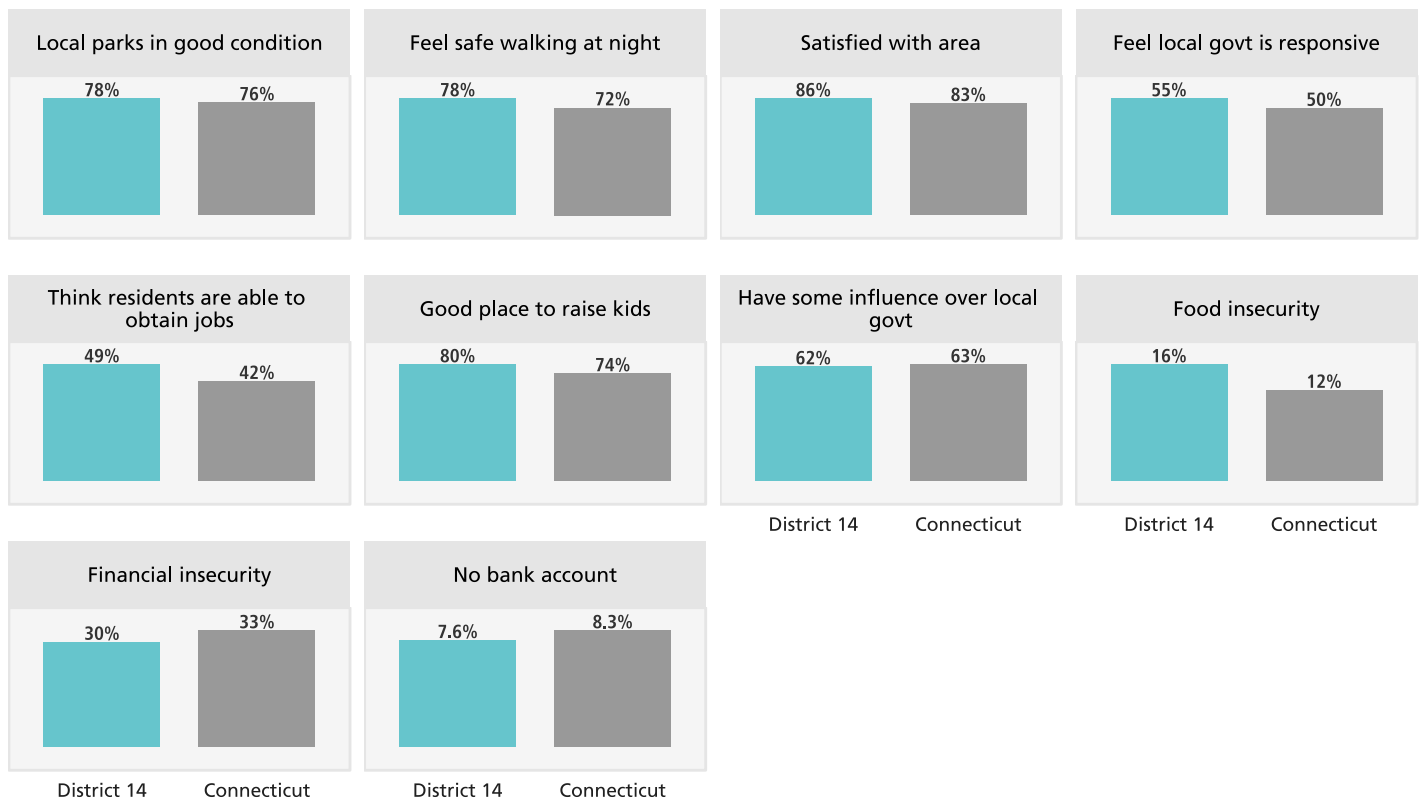
Source: US Census Bureau. American Community Survey 2016 5-year estimates.

Households and income



Source: US Census Bureau. American Community Survey 2016 5-year estimates.

Community wellbeing



Source: 2015 DataHaven Community Wellbeing Survey.

DataHaven

129 Church Street, Suite 605

New Haven, CT 06510

(203) 500-7059 / info@ctdatahaven.org

ctdatahaven.org

DataHaven is a non-profit organization with a 25-year history of public service to Greater New Haven and Connecticut. Our mission is to improve quality of life by collecting, sharing, and interpreting public data for effective decision making. DataHaven is a formal partner of the National Neighborhood Indicators Partnership of the Urban Institute in Washington, DC.