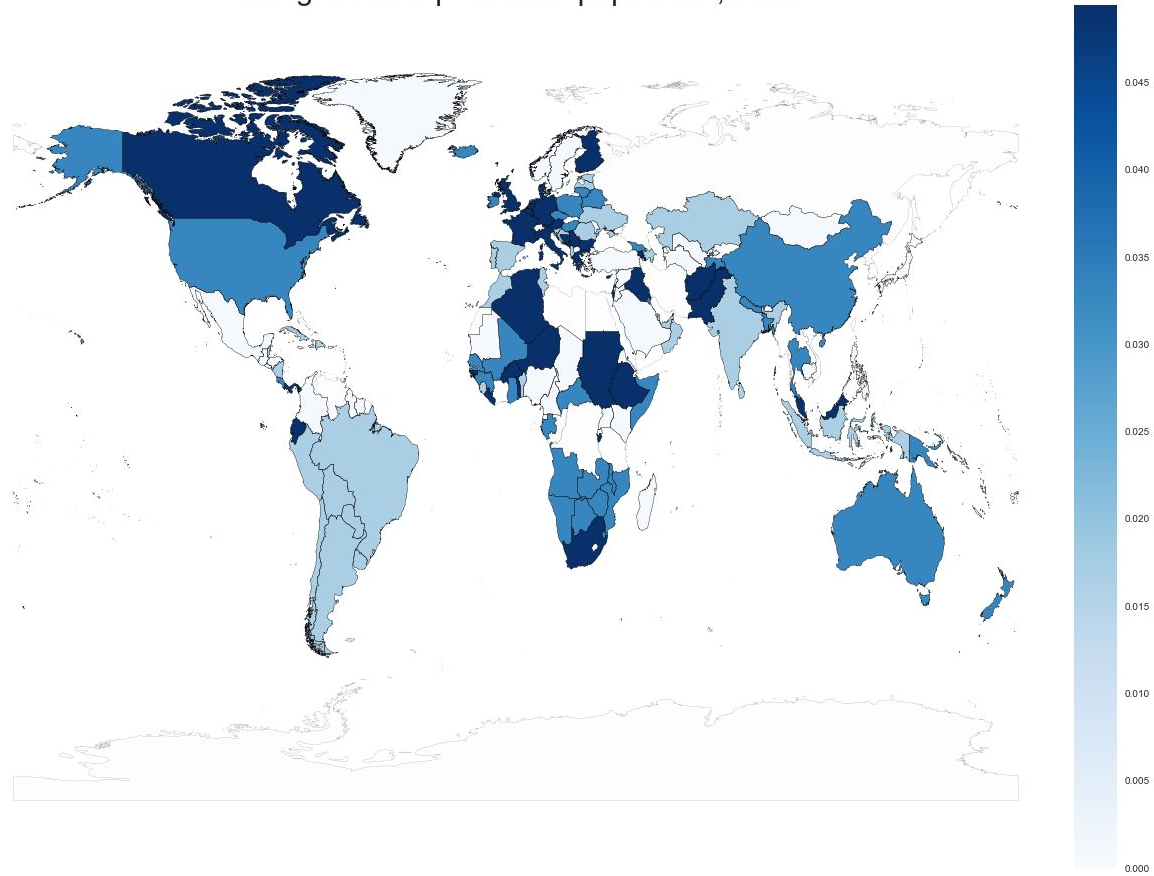


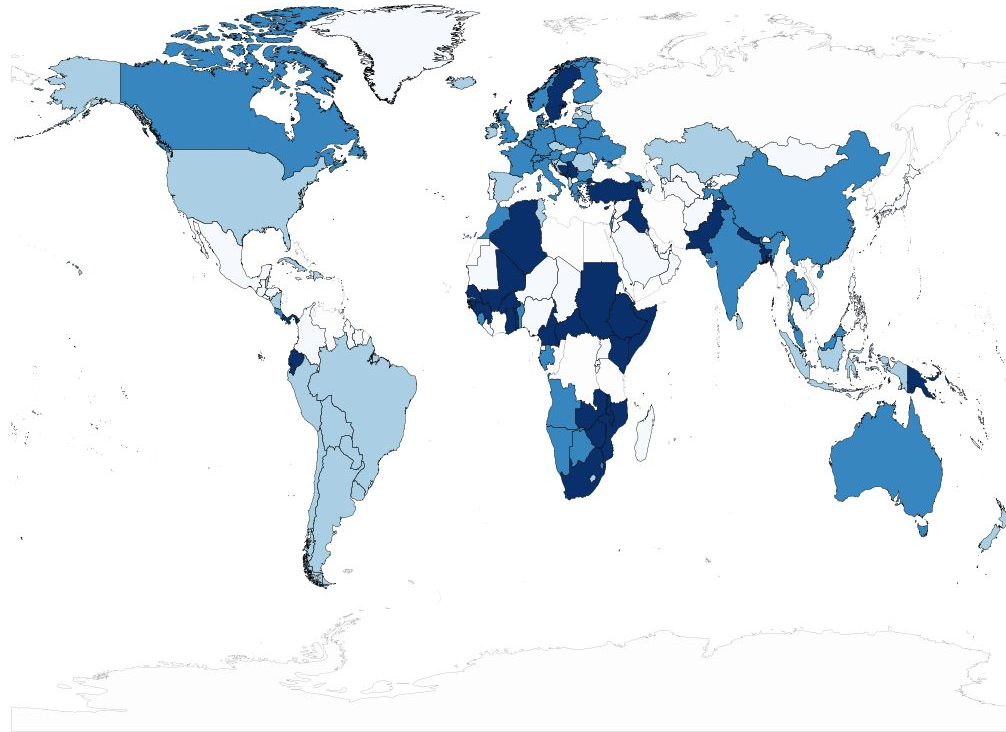
# Refugees in America

- Fernando Melchor, Hrafnkell Hjörleifsson  
& Shay Lehmann

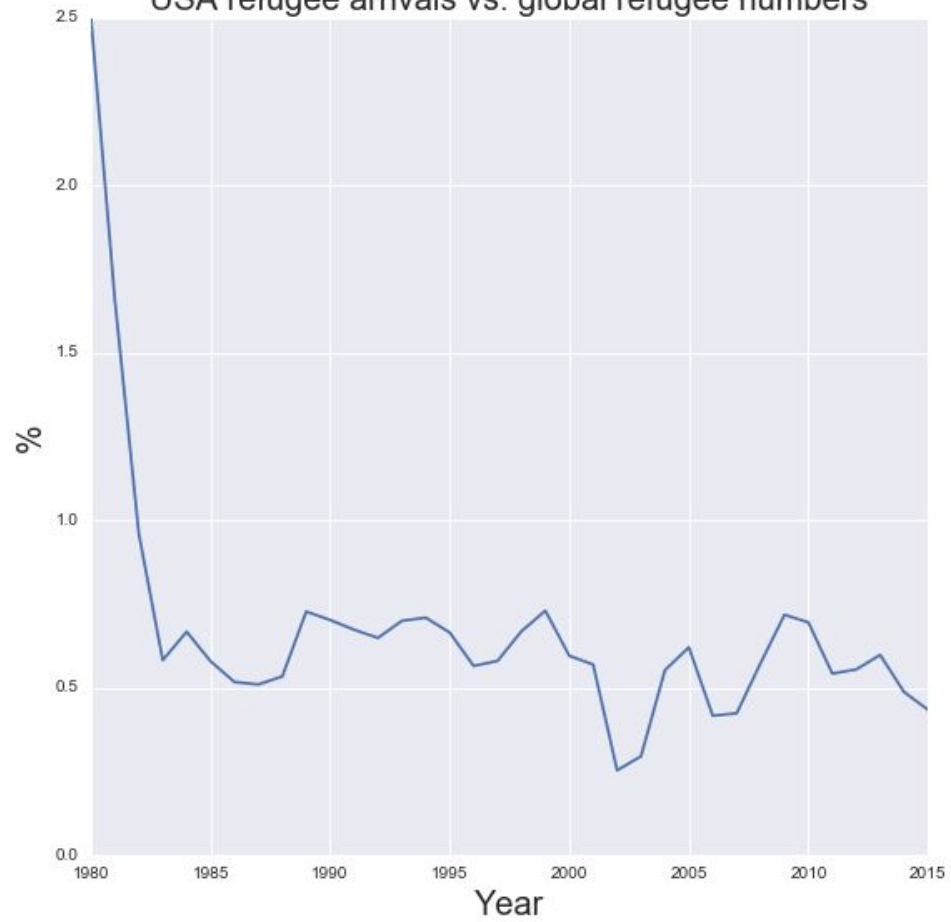
Refugees as a percent of population, 2015

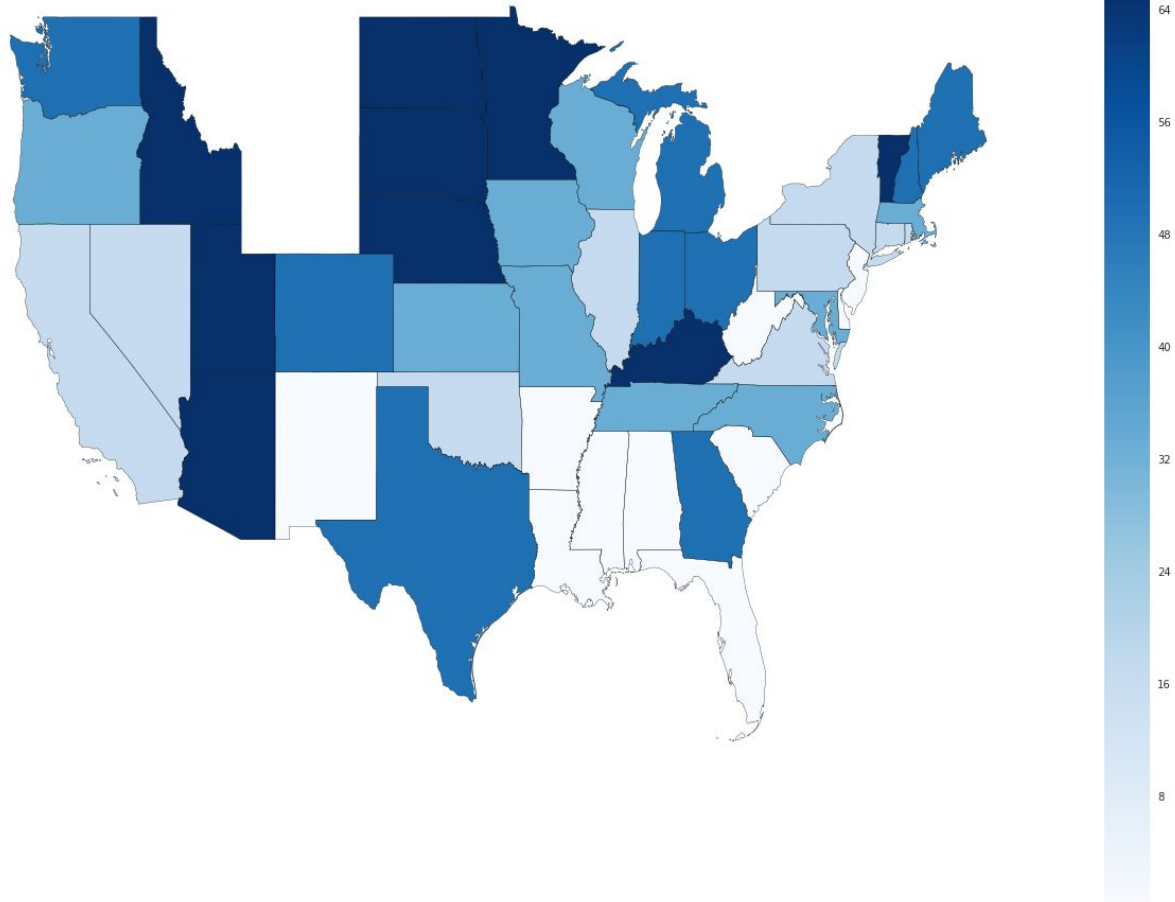


Number of refugees divided by country's GDP, 2015

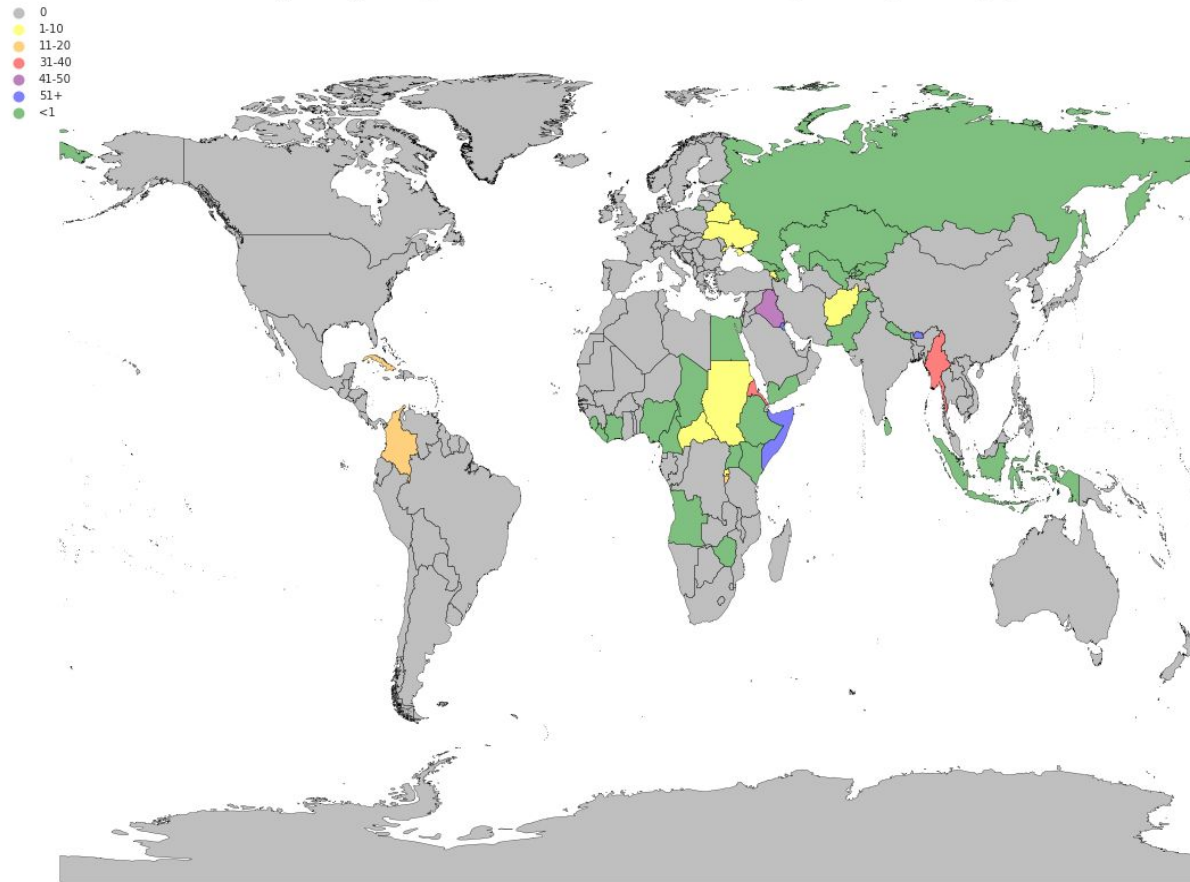


USA refugee arrivals vs. global refugee numbers





Incoming Refugee Population in the Continental US by Country of Origin, 2015



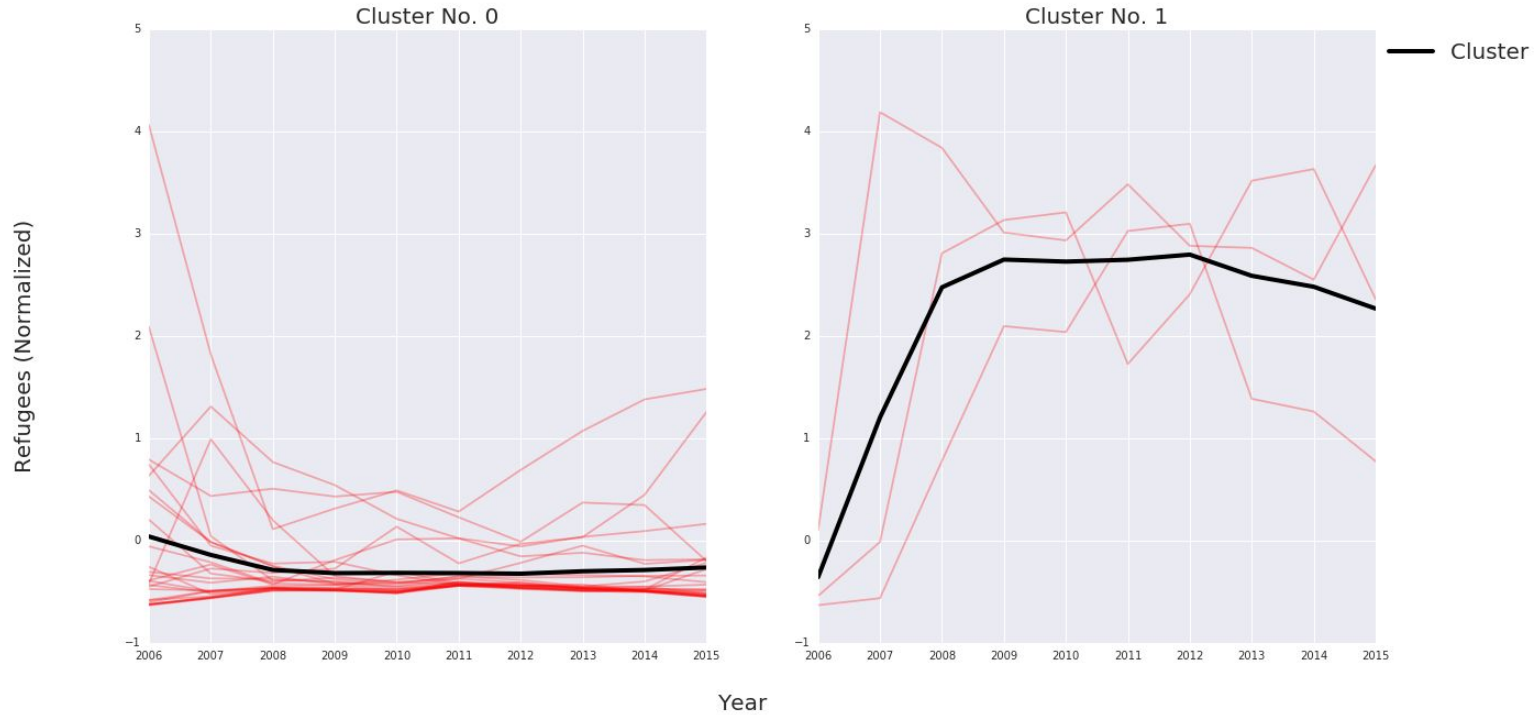
A map of the United States where each state is assigned a specific color. The colors used are blue, green, yellow, red, pink, grey, purple, orange, and black. The distribution is as follows: Blue: California. Green: Washington, Oregon, Arizona, New Mexico, Montana, North Dakota, South Dakota, Nebraska, Kansas, Oklahoma, Texas, Wisconsin, Michigan, Minnesota, Indiana, Kentucky, Tennessee, Mississippi, Alabama, Georgia, South Carolina, North Carolina, Virginia, West Virginia, Maryland, Delaware, Pennsylvania, New Jersey, New York, Connecticut, Rhode Island, Massachusetts, Vermont, New Hampshire, Maine. Yellow: Idaho, Utah, Nevada, Wyoming, Colorado, New Mexico, Texas, Oklahoma, Kansas, Nebraska, South Dakota, North Dakota, Minnesota, Iowa, Missouri, Arkansas, Louisiana, Mississippi, Alabama, Georgia, South Carolina, North Carolina, Virginia, West Virginia, Maryland, Delaware, Pennsylvania, New Jersey, New York, Connecticut, Rhode Island, Massachusetts, Vermont, New Hampshire, Maine. Red: Nevada, Arizona, New Mexico, Texas, Oklahoma, Kansas, Nebraska, South Dakota, North Dakota, Minnesota, Iowa, Missouri, Arkansas, Louisiana, Mississippi, Alabama, Georgia, South Carolina, North Carolina, Virginia, West Virginia, Maryland, Delaware, Pennsylvania, New Jersey, New York, Connecticut, Rhode Island, Massachusetts, Vermont, New Hampshire, Maine. Pink: Montana, North Dakota, South Dakota, Nebraska, Kansas, Oklahoma, Texas, Oklahoma, Kansas, Nebraska, South Dakota, North Dakota, Minnesota, Iowa, Missouri, Arkansas, Louisiana, Mississippi, Alabama, Georgia, South Carolina, North Carolina, Virginia, West Virginia, Maryland, Delaware, Pennsylvania, New Jersey, New York, Connecticut, Rhode Island, Massachusetts, Vermont, New Hampshire, Maine. Grey: Montana, North Dakota, South Dakota, Nebraska, Kansas, Oklahoma, Texas, Oklahoma, Kansas, Nebraska, South Dakota, North Dakota, Minnesota, Iowa, Missouri, Arkansas, Louisiana, Mississippi, Alabama, Georgia, South Carolina, North Carolina, Virginia, West Virginia, Maryland, Delaware, Pennsylvania, New Jersey, New York, Connecticut, Rhode Island, Massachusetts, Vermont, New Hampshire, Maine. Purple: West Virginia, Maryland, Delaware, Pennsylvania, New Jersey, New York, Connecticut, Rhode Island, Massachusetts, Vermont, New Hampshire, Maine. Orange: Florida. Black: New Jersey, New York, Connecticut, Rhode Island, Massachusetts, Vermont, New Hampshire, Maine.



## Rapidly increasing refugee populations:

- Iraq
- Bhutan
- Burma

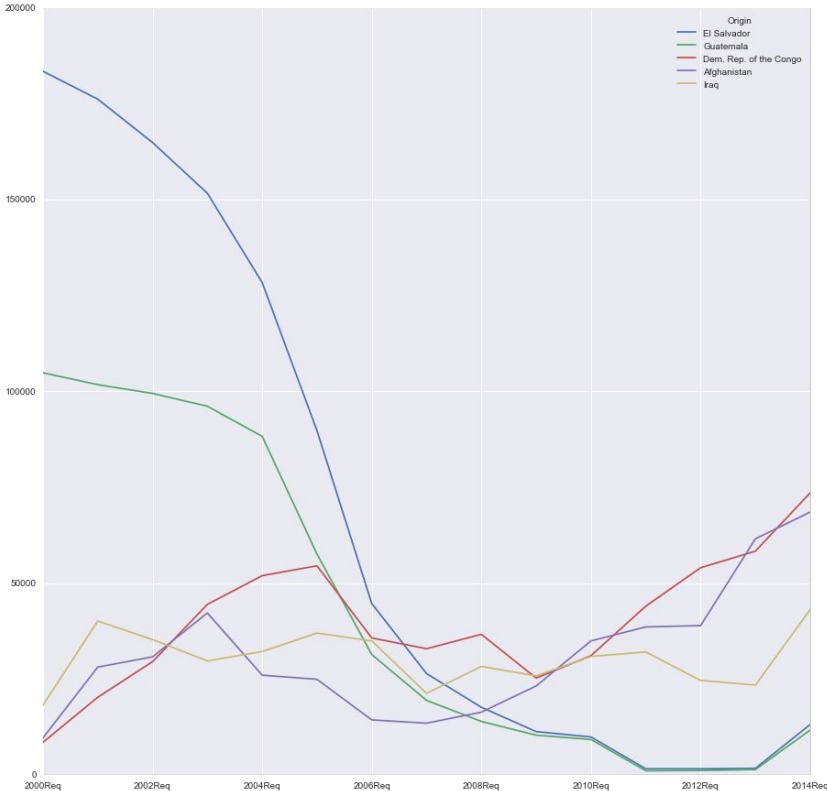
2 Clusters of Refugees (KMeans)



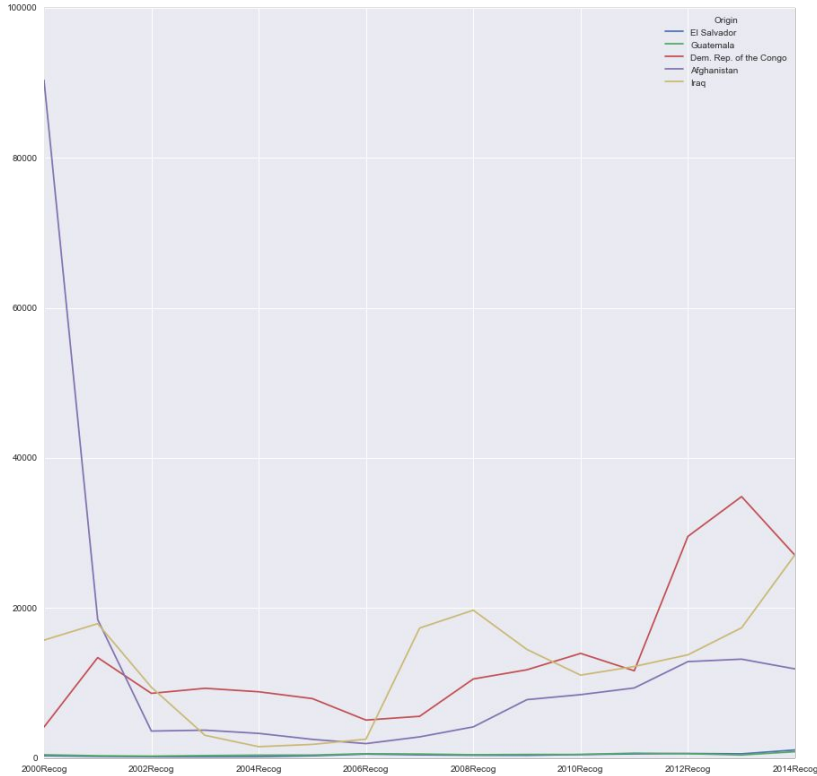


# Top 15 Asylum seekers 2000 to 2014

Request

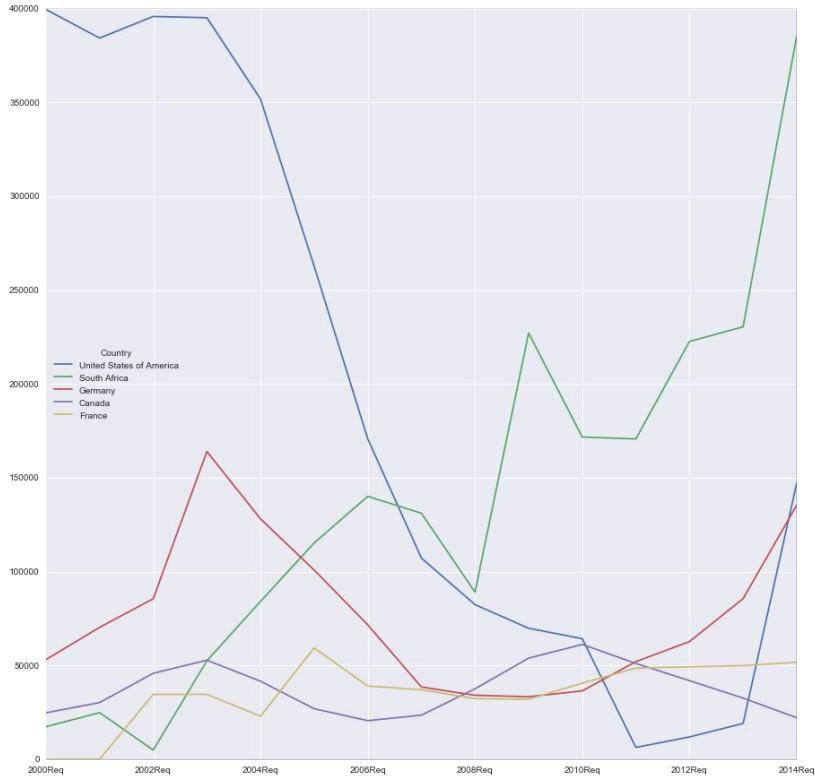


Recognized

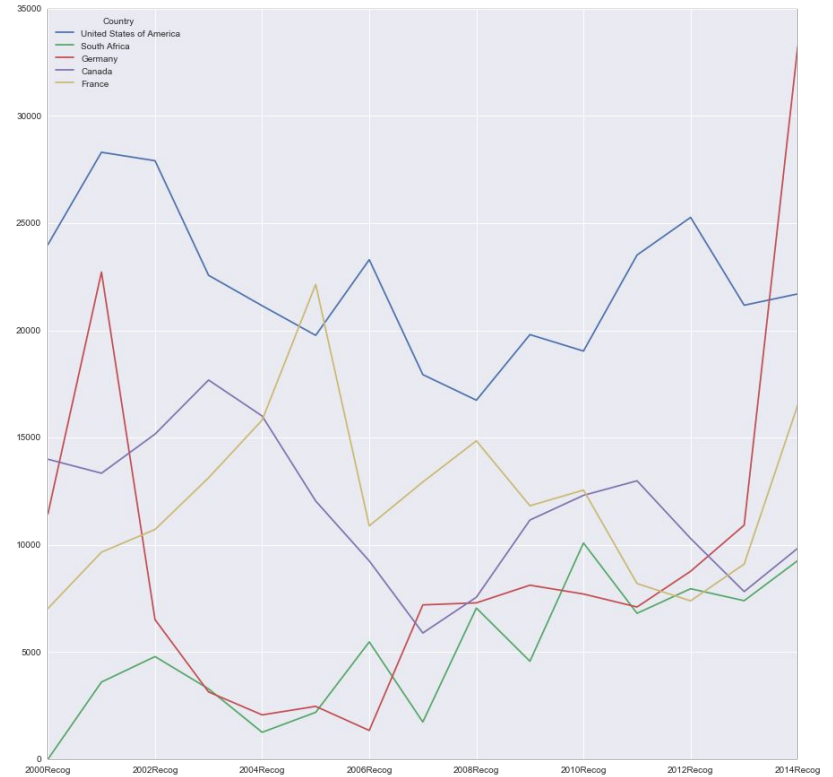


# Top 15 Destinations for Asylum seekers 2000 to 2014

## Requested



## Recognized



# Data

The UN refugee agency: <http://www.unhcr.org/>

Homeland Security: <https://www.dhs.gov/>

The World Bank: <http://www.worldbank.org/>

United States Census: <https://www.census.gov/>