




UAV



Handheld



UGV

For legibility, only 2 axes for each sensor are marked out in the images. The 3rd axis of the coordinate systems can be inferred from right-handed coordinate systems.