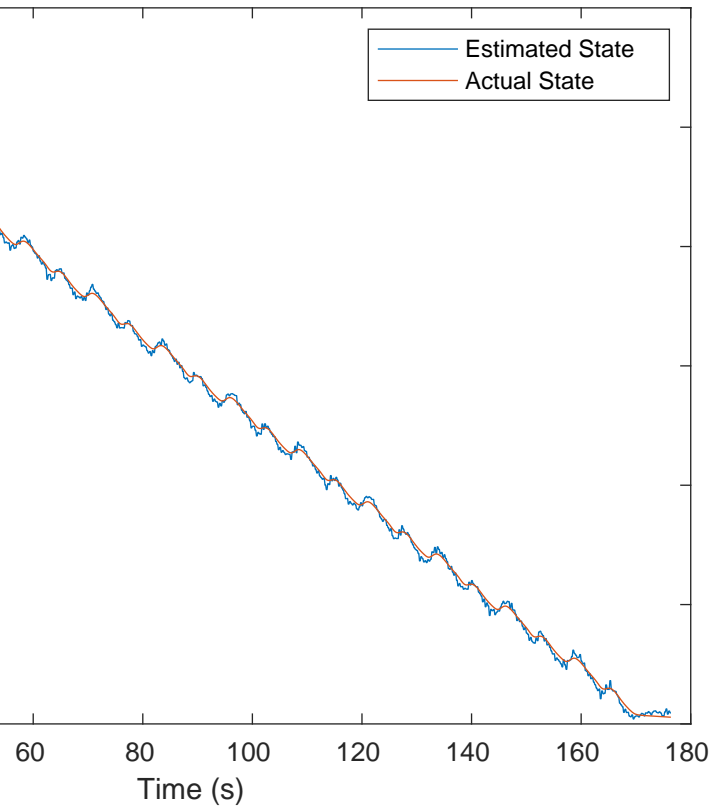
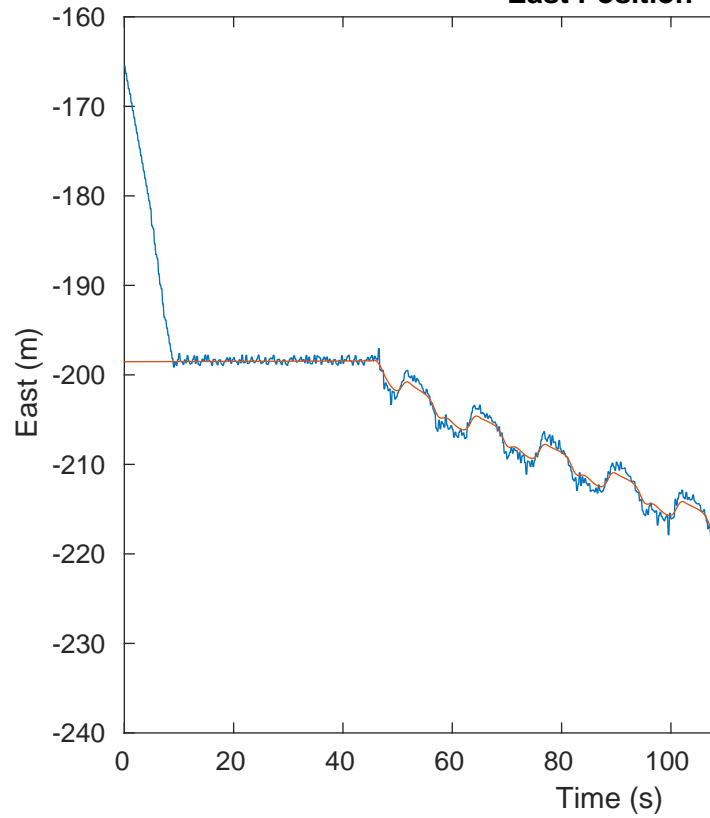


Estimated vs Actual States

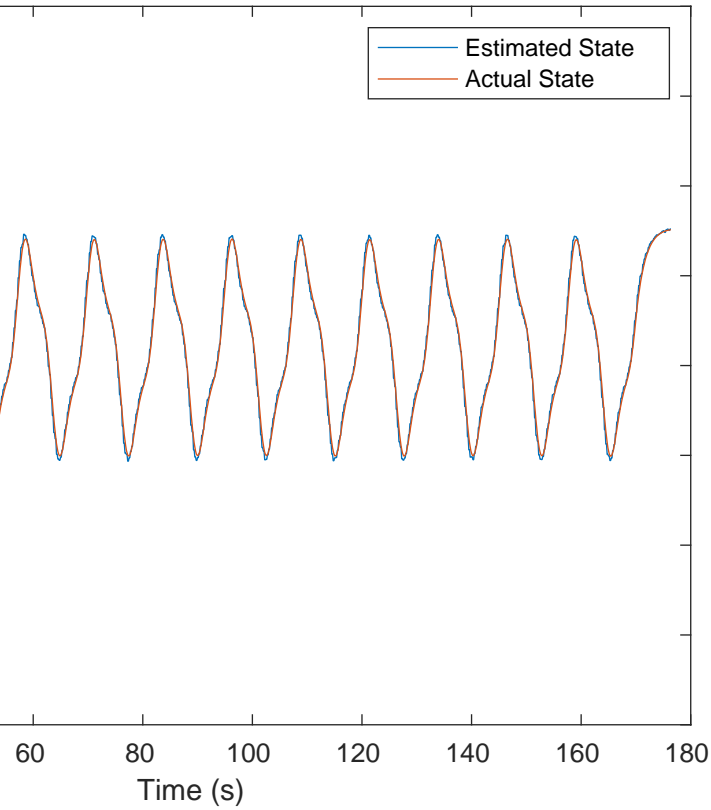
North Position



East Position



Heading Angle



N-E Combined 2D

