

NAME HEADING CANVASS

PRESIDENTIAL PRIMARY ELECTION
MARCH 8, 2016
KALAMAZOO COUNTY, MICHIGAN
STATISTICS

RUN DATE:03/14/16 03:25 PM

REPORT-EL111

PAGE 0001

	R	V	T
	E	O	O
	G	T	T
	I	E	A
	S	R	L
	T	S	
	E		
	R		
	E		
	D		
		S	
			T
0001 Alamo 1	1146	516	45.03
0002 Alamo 2	1894	748	39.49
0003 Brady 1	1776	659	37.11
0004 Brady 2	1431	581	40.60
0005 Charleston 1	1450	590	40.69
0006 Climax 1	1727	644	37.29
0007 Comstock 1	1911	657	34.38
0008 Comstock 2	1647	554	33.64
0009 Comstock 3	934	247	26.45
0010 Comstock 4	1381	589	42.65
0011 Comstock 5	1253	504	40.22
0012 Comstock 6	1749	641	36.65
0013 Comstock 7	1017	276	27.14
0014 Comstock 8	1416	595	42.02
0015 Cooper 1	1041	415	39.87
0016 Cooper 2	1238	523	42.25
0017 Cooper 3	2499	919	36.77
0018 Cooper 4	2232	956	42.83
0019 Cooper 5	593	211	35.58
0020 Kalamazoo Twp 1	680	119	17.50
0021 Kalamazoo Twp 2	1601	328	20.49
0022 Kalamazoo Twp 3	2626	1099	41.85
0023 Kalamazoo Twp 4	950	386	40.63
0024 Kalamazoo Twp 5	2108	734	34.82
0025 Kalamazoo Twp 7	1276	584	45.77
0026 Kalamazoo Twp 8	652	234	35.89
0027 Kalamazoo Twp 9	2296	923	40.20
0028 Kalamazoo Twp 10	2017	484	24.00
0029 Kalamazoo Twp 11	1315	381	28.97
0030 Kalamazoo Twp 12	2238	563	25.16
0031 Oshtemo 1	1211	586	48.39
0032 Oshtemo 2	2341	873	37.29
0033 Oshtemo 3	1486	731	49.19
0034 Oshtemo 4	1857	751	40.44
0035 Oshtemo 5	1818	414	22.77
0036 Oshtemo 6	1647	569	34.55
0037 Oshtemo 7	1700	604	35.53
0038 Oshtemo 8	1156	354	30.62
0039 Oshtemo 9	2399	698	29.10
0040 Oshtemo 10	812	341	42.00
0041 Pavilion 1	1937	738	38.10
0042 Pavilion 2	1052	413	39.26
0043 Pavilion 3	1586	413	26.04
0044 Prairie Ronde 1	1769	695	39.29
0045 Richland 1	2147	907	42.24
0046 Richland 2	1530	586	38.30
0047 Richland 3	2303	930	40.38

R V T
E O O
G T T
I E A B C T V T T
S R L A A O O U O
T S L S T T R T
E L T A E N A
R O L R O L
E T U
D S T

(CONTINUED FROM PREVIOUS PAGE)

0048 Ross 1	2085	808	38.75
0049 Ross 2	1989	902	45.35
0050 Schoolcraft 1	1697	531	31.29
0051 Schoolcraft 2	1132	372	32.86
0052 Schoolcraft 3	2537	795	31.34
0053 Schoolcraft 4	1185	430	36.29
0054 Texas 1	1990	741	37.24
0055 Texas 2	1905	701	36.80
0056 Texas 3	1771	548	30.94
0057 Texas 4	2411	871	36.13
0058 Texas 5	2462	947	38.46
0059 Texas 6	2199	864	39.29
0060 Wakeshma 1	957	325	33.96
0061 Galesburg City 1	1385	336	24.26
0062 Kalamazoo City 1	1617	507	31.35
0063 Kalamazoo City 2	2725	388	14.24
0064 Kalamazoo City 3	1931	717	37.13
0065 Kalamazoo City 4	1479	192	12.98
0066 Kalamazoo City 5	2456	712	28.99
0067 Kalamazoo City 6	1711	680	39.74
0068 Kalamazoo City 7	2356	659	27.97
0069 Kalamazoo City 8	1913	322	16.83
0070 Kalamazoo City 9	1903	370	19.44
0071 Kalamazoo City 10	2301	739	32.12
0072 Kalamazoo City 11	1672	367	21.95
0073 Kalamazoo City 12	1753	716	40.84
0074 Kalamazoo City 13	1522	281	18.46
0075 Kalamazoo City 14	1521	330	21.70
0076 Kalamazoo City 15	2124	492	23.16
0077 Kalamazoo City 16	1866	727	38.96
0078 Kalamazoo City 17	1736	620	35.71
0079 Kalamazoo City 18	1677	567	33.81
0080 Kalamazoo City 19	2449	675	27.56
0081 Kalamazoo City 20	2130	1041	48.87
0082 Kalamazoo City 21	1252	659	52.64
0083 Kalamazoo City 22	2159	751	34.78
0084 Kalamazoo City 23	1212	395	32.59
0085 Kalamazoo City 24	1109	444	40.04
0086 Kalamazoo City 25	1409	721	51.17
0087 Kalamazoo City 26	1674	738	44.09
0088 Kalamazoo City 27	1379	320	23.21
0089 Parchment City 1	1415	464	32.79
0090 Portage City 1	1661	535	32.21
0091 Portage City 2	1787	441	24.68
0092 Portage City 3	1930	677	35.08
0093 Portage City 4	1540	584	37.92
0094 Portage City 5	1563	550	35.19
0095 Portage City 6	1885	779	41.33

NAME HEADING CANVASS

PRESIDENTIAL PRIMARY ELECTION
MARCH 8, 2016
KALAMAZOO COUNTY, MICHIGAN
STATISTICS

RUN DATE:03/14/16 03:25 PM

REPORT-EL111

PAGE 0003

R V T
E O O
G T T
I E A B C T V T T
S R L A A O O U O
T S L S T T R T
E L T A E N A
R O L R O L
E T U
D S T

(CONTINUED FROM PREVIOUS PAGE)

	-----	-----	-----
0096 Portage City 7	2861	922	32.23
0097 Portage City 8	1827	855	46.80
0098 Portage City 9	1476	679	46.00
0099 Portage City 10	2110	764	36.21
0100 Portage City 11	1989	753	37.86
0101 Portage City 12	2114	938	44.37
0102 Portage City 13	2592	1026	39.58
0103 Portage City 14	1664	660	39.66
0104 Portage City 15	1829	685	37.45
0105 Portage City 16	2330	891	38.24
0106 Portage City 17	1783	764	42.85
0107 Portage City 18	1670	657	39.34
0108 Portage City 19	1829	652	35.65
CANDIDATE TOTALS	187441	65840	35.13

NAME HEADING CANVASS

PRESIDENTIAL PRIMARY ELECTION
MARCH 8, 2016
KALAMAZOO COUNTY, MICHIGAN
Republican

RUN DATE:03/14/16 03:25 PM

REPORT-EL111

PAGE 0004

PRESIDENT

Vote for not more than 1

	JB	BC	CC	TC	CF	LG	MH	JRK	GP	RP	MR	RS	
	eu	ea	hh	er	ai	ir	iu	o.a	ea	aa	au	ia	
	bs	nr	rr	ss	ro	na	kc	h	ot	nu	rb	cn	
	h	n	i	du	ly	dh	ek	a	s	ra	ci	kt	
	h	n	e	z	a	y	e	e	h	ei	dl	oo	m
0001 Alamo 1	4	2	1	131	0	0	1	80	0	1	32	0	
0002 Alamo 2	3	6	0	185	1	0	2	114	0	0	73	1	
0003 Brady 1	7	8	5	116	0	0	3	95	0	3	35	0	
0004 Brady 2	6	9	0	152	0	1	0	94	0	2	38	1	
0005 Charleston 1	3	8	0	133	0	0	0	71	0	0	45	0	
0006 Climax 1	5	5	0	148	0	0	1	73	0	1	39	0	
0007 Comstock 1	4	12	1	96	3	0	0	80	0	1	34	2	
0008 Comstock 2	6	6	0	64	0	0	0	46	0	0	17	0	
0009 Comstock 3	2	3	0	26	0	0	0	7	0	0	10	2	
0010 Comstock 4	4	4	1	115	0	1	0	133	0	1	42	1	
0011 Comstock 5	4	10	0	115	0	0	1	74	0	0	28	0	
0012 Comstock 6	3	10	4	95	2	0	0	77	0	0	40	0	
0013 Comstock 7	2	0	0	39	0	0	1	24	0	1	12	1	
0014 Comstock 8	3	9	1	99	0	0	0	82	0	0	36	1	
0015 Cooper 1	1	9	0	64	0	0	0	65	0	0	32	0	
0016 Cooper 2	2	6	3	86	0	0	0	101	0	1	40	0	
0017 Cooper 3	0	12	1	146	1	0	2	110	0	1	55	0	
0018 Cooper 4	9	23	3	201	1	0	4	131	0	1	87	1	
0019 Cooper 5	0	1	0	22	0	0	0	19	0	1	9	0	
0020 Kalamazoo Twp 1	2	0	0	15	0	0	0	8	0	0	3	0	
0021 Kalamazoo Twp 2	1	2	0	37	0	0	0	19	0	1	12	0	
0022 Kalamazoo Twp 3	3	17	1	129	1	0	3	130	1	3	72	2	
0023 Kalamazoo Twp 4	1	2	0	26	0	0	1	25	0	0	11	0	
0024 Kalamazoo Twp 5	3	2	0	70	0	0	0	76	0	0	40	2	
0025 Kalamazoo Twp 7	6	3	0	72	1	0	1	56	0	1	27	0	
0026 Kalamazoo Twp 8	1	0	2	15	0	0	0	25	0	0	7	0	
0027 Kalamazoo Twp 9	10	7	2	151	0	0	1	114	0	3	59	0	
0028 Kalamazoo Twp 10	1	1	0	42	0	0	0	30	0	0	12	0	
0029 Kalamazoo Twp 11	1	1	0	34	0	0	2	22	0	1	2	0	
0030 Kalamazoo Twp 12	1	6	0	49	0	0	1	44	0	1	16	0	
0031 Oshtemo 1	3	6	1	130	1	0	0	105	1	1	35	0	
0032 Oshtemo 2	3	3	0	157	2	0	1	160	0	1	57	0	
0033 Oshtemo 3	3	3	1	74	0	0	0	157	1	0	55	0	
0034 Oshtemo 4	8	8	1	98	1	0	0	80	0	1	53	1	
0035 Oshtemo 5	2	8	1	25	0	0	1	15	0	3	18	1	
0036 Oshtemo 6	6	10	2	66	0	0	1	69	0	1	43	0	
0037 Oshtemo 7	7	11	1	74	0	0	1	73	0	1	40	0	
0038 Oshtemo 8	3	5	0	35	0	0	0	37	0	0	17	0	
0039 Oshtemo 9	3	5	1	74	0	0	0	96	1	1	47	0	
0040 Oshtemo 10	4	3	1	48	0	0	0	52	0	0	14	0	
0041 Pavilion 1	4	18	3	145	0	0	2	114	0	1	41	1	
0042 Pavilion 2	2	3	0	78	1	0	0	69	0	0	22	0	
0043 Pavilion 3	1	3	0	59	0	0	0	57	1	0	13	1	
0044 Prairie Ronde 1	6	11	3	146	0	0	2	122	2	1	48	0	
0045 Richland 1	6	7	1	172	0	0	2	143	1	3	68	0	
0046 Richland 2	0	5	1	102	1	0	2	114	0	1	51	0	
0047 Richland 3	1	4	4	148	0	0	0	205	0	2	44	0	
0048 Ross 1	4	11	3	148	0	1	1	117	0	2	59	0	

MARCH 8, 2016

KALAMAZOO COUNTY, MICHIGAN

Republican

RUN DATE:03/14/16 03:25 PM

REPORT-EL111

PAGE 0005

PRESIDENT

Vote for not more than 1

(CONTINUED FROM PREVIOUS PAGE)

	J B	B C	C C	C F	L G	M H	J R K	G P	R S			
	e u	e a	h h	a i	i r	i u	o . a	e a	i a			
	b s	n r	r r	r o	r n a	k c	a h s	o t	c n			
	h	s	i i	l r	d h	e k	b n i	r a	k t			
	e u	s	t	e r	y i	s a	e b n	c i	r			
	b s	o	i	d u	n	e m	e	c	g k			
	h	n	e	z	a	y	e	h	e i			
	-----	-----	-----	-----	-----	-----	-----	-----	-----	-----	-----	-----
0049 Ross 2	8	19	2	145	2	0	0	187	0	1	89	2
0050 Schoolcraft 1	1	6	0	92	0	0	0	87	0	1	42	0
0051 Schoolcraft 2	0	1	1	68	0	0	1	58	0	0	28	0
0052 Schoolcraft 3	1	7	1	135	0	0	2	129	0	1	54	1
0053 Schoolcraft 4	3	6	0	101	0	0	1	86	0	2	32	0
0054 Texas 1	5	14	1	152	2	0	0	146	0	0	53	0
0055 Texas 2	2	5	1	120	1	0	0	183	1	1	50	0
0056 Texas 3	5	4	2	92	1	0	2	83	0	0	35	0
0057 Texas 4	0	7	1	169	0	0	0	179	0	0	64	0
0058 Texas 5	4	6	3	155	1	1	2	239	0	0	77	1
0059 Texas 6	4	11	1	162	1	0	0	203	0	1	84	0
0060 Wakeshma 1	0	3	0	87	0	0	2	41	1	2	16	0
0061 Galesburg City 1	3	2	2	42	0	0	1	23	0	1	12	0
0062 Kalamazoo City 1	1	2	0	8	0	0	0	30	0	1	11	0
0063 Kalamazoo City 2	0	0	0	18	0	0	0	15	1	1	5	0
0064 Kalamazoo City 3	0	0	0	12	0	0	0	23	2	0	3	1
0065 Kalamazoo City 4	0	1	0	6	0	0	0	11	0	0	7	0
0066 Kalamazoo City 5	1	0	1	40	0	0	0	66	2	1	29	0
0067 Kalamazoo City 6	8	2	1	60	0	1	0	90	0	1	39	1
0068 Kalamazoo City 7	1	1	2	19	0	0	0	27	0	0	13	0
0069 Kalamazoo City 8	0	2	1	3	0	0	0	5	0	0	3	0
0070 Kalamazoo City 9	0	0	0	2	0	0	0	1	0	0	2	0
0071 Kalamazoo City 10	1	7	2	82	0	1	2	55	0	0	34	0
0072 Kalamazoo City 11	0	0	0	5	0	1	0	4	0	0	3	0
0073 Kalamazoo City 12	7	2	0	49	0	0	0	87	0	0	27	0
0074 Kalamazoo City 13	0	1	0	13	0	0	0	12	0	0	4	0
0075 Kalamazoo City 14	0	2	1	21	1	0	0	14	0	0	9	1
0076 Kalamazoo City 15	0	5	0	33	0	0	0	24	0	1	9	0
0077 Kalamazoo City 16	0	4	1	78	0	0	2	58	0	3	41	1
0078 Kalamazoo City 17	6	4	2	68	0	0	1	67	0	1	36	0
0079 Kalamazoo City 18	1	5	0	49	0	0	0	51	0	0	21	0
0080 Kalamazoo City 19	5	3	2	63	1	0	0	49	0	2	18	0
0081 Kalamazoo City 20	1	5	0	62	1	0	1	128	0	0	33	1
0082 Kalamazoo City 21	2	1	1	31	0	0	1	102	0	0	28	0
0083 Kalamazoo City 22	1	2	2	55	0	0	1	103	0	0	39	0
0084 Kalamazoo City 23	3	2	2	26	1	0	0	48	0	0	16	1
0085 Kalamazoo City 24	2	4	0	25	0	0	2	31	0	0	11	0
0086 Kalamazoo City 25	2	5	3	56	0	0	0	142	0	0	39	0
0087 Kalamazoo City 26	8	2	2	38	0	0	0	108	0	1	18	3
0088 Kalamazoo City 27	0	0	0	4	0	0	0	12	0	0	7	0
0089 Parchment City 1	1	4	1	67	1	1	1	57	0	1	27	0
0090 Portage City 1	7	11	1	67	0	0	1	54	0	0	24	3
0091 Portage City 2	2	2	0	50	0	0	4	38	0	0	19	0
0092 Portage City 3	7	11	4	109	0	0	1	89	0	0	32	0
0093 Portage City 4	2	5	1	80	1	0	0	102	0	1	42	1
0094 Portage City 5	2	2	0	80	1	0	1	82	0	2	23	0
0095 Portage City 6	3	9	0	125	0	0	2	134	0	0	52	0
0096 Portage City 7	5	7	0	121	1	0	3	99	0	5	55	0
0097 Portage City 8	3	6	0	120	0	0	0	176	0	1	61	0

RUN DATE:03/14/16 03:25 PM

REPORT-EL111 PAGE 0006

PRESIDENT

Vote for not more than 1

(CONTINUED FROM PREVIOUS PAGE)

CC			MH			RS					
hh			iu			ia					
rr			kc			cn					
ii			ek			kt					
ss			ot			or					
TC			RP			MR					
er			aa			au					
ly			nu			rb					
dh			ci			oo					
sa			um								
ab											
en											
hs											
ot											
ra											
gk											
ei											
dl											
oo											
um											
3	6	0	95	4	1	0	120	0	2	51	0
2	10	0	105	1	0	1	102	0	0	71	0
2	7	0	111	0	0	0	118	0	3	59	1
11	9	1	133	2	0	1	185	0	0	59	1
7	17	2	112	2	0	1	170	1	0	78	0
6	8	0	91	0	0	2	108	0	1	55	1
5	7	0	83	0	0	0	88	1	1	43	0
2	8	0	141	2	1	0	168	1	0	55	1
6	16	1	111	1	0	1	147	0	0	50	0
1	6	2	78	1	0	1	154	0	0	53	0
3	13	0	101	0	0	0	97	0	1	55	0
330	625	100	8878	45	10	78	9105	18	83	3795	39
1.01	1.92	.30	27.37	.13	.03	.24	28.07	.05	.25	11.70	.12

PRESIDENT

Vote for not more than 1

U
n
c
o
m
W
R
D J T m I T
o . r i T
n u t E
a m t .
l p e I
d d N

0001 Alamo 1	92	4	0
0002 Alamo 2	115	12	0
0003 Brady 1	136	12	0
0004 Brady 2	134	7	1
0005 Charleston 1	126	10	0
0006 Climax 1	177	10	0
0007 Comstock 1	158	4	0
0008 Comstock 2	119	5	0
0009 Comstock 3	58	4	0
0010 Comstock 4	97	3	0
0011 Comstock 5	100	5	0
0012 Comstock 6	93	7	0
0013 Comstock 7	24	0	0
0014 Comstock 8	97	13	0
0015 Cooper 1	73	6	1
0016 Cooper 2	105	6	0
0017 Cooper 3	124	11	0
0018 Cooper 4	175	17	0
0019 Cooper 5	24	2	1

RUN DATE:03/14/16 03:25 PM

REPORT-EL111

PAGE 0007

PRESIDENT

Vote for not more than 1

U
n
c
o
m
W
R
D J T m I
o . r i T
n u t E
a m t -
l p e I
d d N

(CONTINUED FROM PREVIOUS PAGE)

0020 Kalamazoo Twp 1	19	0	0
0021 Kalamazoo Twp 2	40	1	0
0022 Kalamazoo Twp 3	109	15	0
0023 Kalamazoo Twp 4	29	3	0
0024 Kalamazoo Twp 5	45	1	0
0025 Kalamazoo Twp 7	42	2	0
0026 Kalamazoo Twp 8	24	1	0
0027 Kalamazoo Twp 9	118	10	0
0028 Kalamazoo Twp 10	56	3	0
0029 Kalamazoo Twp 11	45	4	0
0030 Kalamazoo Twp 12	59	3	0
0031 Oshtemo 1	101	5	0
0032 Oshtemo 2	109	17	3
0033 Oshtemo 3	72	13	0
0034 Oshtemo 4	90	8	0
0035 Oshtemo 5	27	8	0
0036 Oshtemo 6	56	9	0
0037 Oshtemo 7	78	6	0
0038 Oshtemo 8	55	4	1
0039 Oshtemo 9	73	2	0
0040 Oshtemo 10	60	2	0
0041 Pavilion 1	142	4	1
0042 Pavilion 2	108	3	0
0043 Pavilion 3	74	5	0
0044 Prairie Ronde 1	139	11	2
0045 Richland 1	162	18	0
0046 Richland 2	113	7	0
0047 Richland 3	141	14	0
0048 Ross 1	166	12	0
0049 Ross 2	166	13	0
0050 Schoolcraft 1	98	7	0
0051 Schoolcraft 2	62	3	0
0052 Schoolcraft 3	140	4	0
0053 Schoolcraft 4	80	4	0
0054 Texas 1	124	2	0
0055 Texas 2	125	7	0
0056 Texas 3	64	3	0
0057 Texas 4	122	9	0
0058 Texas 5	138	8	0
0059 Texas 6	116	6	0
0060 Wakeshma 1	96	6	0
0061 Galesburg City 1	80	4	0
0062 Kalamazoo City 1	22	2	0
0063 Kalamazoo City 2	17	2	0
0064 Kalamazoo City 3	27	0	0
0065 Kalamazoo City 4	12	0	0

MARCH 8, 2016

KALAMAZOO COUNTY, MICHIGAN

Republican

RUN DATE:03/14/16 03:25 PM

REPORT-EL111

PAGE 0008

PRESIDENT

Vote for not more than 1

U
n
c
o
m
W
R
D J T m I
o . r i T
n u t E
a m t .
l p e I
d d N

(CONTINUED FROM PREVIOUS PAGE)

0066 Kalamazoo City 5	35	4	0
0067 Kalamazoo City 6	47	8	0
0068 Kalamazoo City 7	15	0	0
0069 Kalamazoo City 8	8	0	0
0070 Kalamazoo City 9	4	1	1
0071 Kalamazoo City 10	78	4	0
0072 Kalamazoo City 11	9	0	0
0073 Kalamazoo City 12	61	8	0
0074 Kalamazoo City 13	28	2	0
0075 Kalamazoo City 14	21	0	0
0076 Kalamazoo City 15	40	1	2
0077 Kalamazoo City 16	51	6	1
0078 Kalamazoo City 17	50	5	0
0079 Kalamazoo City 18	59	5	0
0080 Kalamazoo City 19	48	4	0
0081 Kalamazoo City 20	54	5	0
0082 Kalamazoo City 21	37	1	0
0083 Kalamazoo City 22	45	2	0
0084 Kalamazoo City 23	30	2	1
0085 Kalamazoo City 24	19	1	0
0086 Kalamazoo City 25	80	5	0
0087 Kalamazoo City 26	70	3	0
0088 Kalamazoo City 27	8	2	0
0089 Parchment City 1	53	2	0
0090 Portage City 1	55	8	0
0091 Portage City 2	47	2	1
0092 Portage City 3	93	15	0
0093 Portage City 4	116	6	0
0094 Portage City 5	81	8	2
0095 Portage City 6	128	4	0
0096 Portage City 7	97	14	0
0097 Portage City 8	115	15	0
0098 Portage City 9	70	3	0
0099 Portage City 10	148	13	0
0100 Portage City 11	88	8	2
0101 Portage City 12	118	20	2
0102 Portage City 13	121	8	0
0103 Portage City 14	70	3	0
0104 Portage City 15	96	14	1
0105 Portage City 16	113	7	0
0106 Portage City 17	135	6	0
0107 Portage City 18	90	7	1
0108 Portage City 19	56	3	0
CANDIDATE TOTALS	8655	644	24
CANDIDATE PERCENT	13.34	.99	.03

RUN DATE:03/14/16 03:25 PM

REPORT-EL111

PAGE 0009

PRESIDENT

Vote for not more than 1

	R R F	U			
	o o u	n			
	q c e	c			
	u k n	M J O	o	W	
H C	e y t	a .	B S	m	R
i l	e r	M	e a	m	I
l i	D	t a	r n	i	T
l n	e	i l	n d	t	E
a t	n	l	i e	t	.
r o	L	e	r	e	I
y n	a	y	s	d	N

0001 Alamo 1	60	0	0	94	0
0002 Alamo 2	99	1	0	114	6
0003 Brady 1	100	0	1	132	5
0004 Brady 2	39	0	0	93	2
0005 Charleston 1	74	0	1	108	11
0006 Climax 1	65	1	2	108	8
0007 Comstock 1	106	0	2	147	6
0008 Comstock 2	113	0	0	176	2
0009 Comstock 3	60	0	0	71	3
0010 Comstock 4	88	0	0	98	1
0011 Comstock 5	66	0	0	96	3
0012 Comstock 6	126	0	0	175	6
0013 Comstock 7	51	0	0	120	0
0014 Comstock 8	123	0	1	119	8
0015 Cooper 1	57	1	0	104	2
0016 Cooper 2	64	0	0	104	3
0017 Cooper 3	174	0	1	267	10
0018 Cooper 4	116	1	0	178	7
0019 Cooper 5	35	0	0	97	0
0020 Kalamazoo Twp 1	30	0	0	41	1
0021 Kalamazoo Twp 2	78	0	0	134	1
0022 Kalamazoo Twp 3	278	1	1	324	8
0023 Kalamazoo Twp 4	80	0	2	206	0
0024 Kalamazoo Twp 5	173	0	0	319	2
0025 Kalamazoo Twp 7	141	0	1	227	3
0026 Kalamazoo Twp 8	69	0	0	89	1
0027 Kalamazoo Twp 9	205	0	1	239	3
0028 Kalamazoo Twp 10	154	0	0	179	4
0029 Kalamazoo Twp 11	94	1	0	171	3
0030 Kalamazoo Twp 12	148	0	0	228	6
0031 Oshtemo 1	82	0	0	94	6
0032 Oshtemo 2	126	0	1	230	3
0033 Oshtemo 3	191	0	0	155	6
0034 Oshtemo 4	184	0	0	208	9
0035 Oshtemo 5	101	0	0	201	2
0036 Oshtemo 6	132	0	0	165	5
0037 Oshtemo 7	133	1	0	167	9
0038 Oshtemo 8	74	0	0	116	5
0039 Oshtemo 9	156	0	0	235	4
0040 Oshtemo 10	72	1	0	82	2
0041 Pavilion 1	111	0	0	149	1
0042 Pavilion 2	53	0	1	68	5
0043 Pavilion 3	83	0	1	111	4
0044 Prairie Ronde 1	77	0	1	120	1
0045 Richland 1	113	0	2	198	6
0046 Richland 2	81	0	0	107	1

RUN DATE:03/14/16 03:25 PM

REPORT-EL111

PAGE 0010

PRESIDENT

Vote for not more than 1

R R F U
 o o u n
 q c e c
 u k n M J O o W
 H C e y t a . B S m R
 i l e r M e a m l
 l i D t a r n i T
 l n e i l n d i t E
 a t n l i e t .
 r o L e e r e I
 y n a y s d N

(CONTINUED FROM PREVIOUS PAGE)

0047 Richland 3	163	0	1	198	3	0
0048 Ross 1	86	0	0	190	7	0
0049 Ross 2	103	0	0	149	13	0
0050 Schoolcraft 1	87	0	2	105	2	0
0051 Schoolcraft 2	48	0	2	98	2	0
0052 Schoolcraft 3	104	0	0	210	1	0
0053 Schoolcraft 4	41	0	1	65	3	0
0054 Texas 1	87	0	0	152	3	0
0055 Texas 2	94	0	0	108	1	1
0056 Texas 3	118	0	0	135	3	0
0057 Texas 4	116	0	0	200	3	0
0058 Texas 5	153	0	1	153	5	0
0059 Texas 6	103	1	0	167	3	0
0060 Wakeshma 1	25	0	1	45	0	0
0061 Galesburg City 1	59	0	0	102	4	1
0062 Kalamazoo City 1	113	0	0	315	2	0
0063 Kalamazoo City 2	56	0	0	272	0	0
0064 Kalamazoo City 3	82	0	0	564	1	0
0065 Kalamazoo City 4	18	0	0	137	0	0
0066 Kalamazoo City 5	167	0	0	362	2	2
0067 Kalamazoo City 6	187	1	1	231	1	0
0068 Kalamazoo City 7	154	0	0	424	2	1
0069 Kalamazoo City 8	167	0	1	132	0	0
0070 Kalamazoo City 9	230	0	0	127	2	0
0071 Kalamazoo City 10	210	0	1	260	0	0
0072 Kalamazoo City 11	161	0	1	181	2	0
0073 Kalamazoo City 12	184	0	0	288	3	0
0074 Kalamazoo City 13	81	0	1	138	0	0
0075 Kalamazoo City 14	95	0	0	163	2	0
0076 Kalamazoo City 15	134	0	0	239	4	0
0077 Kalamazoo City 16	149	0	0	329	3	0
0078 Kalamazoo City 17	135	0	1	237	5	0
0079 Kalamazoo City 18	133	0	0	239	4	0
0080 Kalamazoo City 19	137	2	0	336	3	0
0081 Kalamazoo City 20	274	1	0	472	3	0
0082 Kalamazoo City 21	198	0	0	255	2	0
0083 Kalamazoo City 22	186	3	1	310	1	0
0084 Kalamazoo City 23	108	0	0	149	3	0
0085 Kalamazoo City 24	88	1	1	256	3	0
0086 Kalamazoo City 25	175	0	0	211	2	0
0087 Kalamazoo City 26	215	1	3	263	3	0
0088 Kalamazoo City 27	58	0	0	229	0	0
0089 Parchment City 1	91	0	0	151	4	0
0090 Portage City 1	104	2	0	186	10	0
0091 Portage City 2	91	0	1	180	4	0
0092 Portage City 3	133	0	0	173	8	0

RUN DATE:03/14/16 03:25 PM

REPORT-EL111 PAGE 0011

PRESIDENT

Vote for not more than 1

R R F			U		
o o u			n		
q c e			c		
u k n	M J O		o	W	
H C	e y t	a . '	B S	m	R
i l	e r	M	e a	m	I
l i	D	t a	r n	i	T
l n	e	i l	n d	t	E
a t		n l	i e	t	-
r o	L		e r	e	I
y n	a	y	s	d	N

(CONTINUED FROM PREVIOUS PAGE)

0093 Portage City 4	97	0	1	125	3	0
0094 Portage City 5	76	1	1	172	14	0
0095 Portage City 6	119	0	1	199	3	0
0096 Portage City 7	152	0	1	355	4	0
0097 Portage City 8	160	0	0	190	8	0
0098 Portage City 9	129	0	0	190	5	0
0099 Portage City 10	105	0	2	198	6	0
0100 Portage City 11	136	0	1	214	2	0
0101 Portage City 12	203	1	1	175	14	0
0102 Portage City 13	171	0	2	328	5	0
0103 Portage City 14	123	1	1	184	6	0
0104 Portage City 15	112	0	2	227	4	0
0105 Portage City 16	143	0	0	247	2	0
0106 Portage City 17	112	0	0	171	6	0
0107 Portage City 18	119	0	0	142	1	0
0108 Portage City 19	118	0	0	195	9	0
CANDIDATE TOTALS	12611	23	52	20162	408	9
CANDIDATE PERCENT	37.91	.06	.15	60.61	1.22	.02

RUN DATE:03/14/16 03:25 PM

REPORT-EL111 PAGE 0012

OTSEGO PUBLIC SCHOOLS

Vote for not more than 1

	Y E S	N O
0001 Alamo 1	246	262
0002 Alamo 2	250	298
0018 Cooper 4	14	17
0031 Oshtemo 1	259	304
CANDIDATE TOTALS	769	881
CANDIDATE PERCENT	46.60	53.39

SCHOOLCRAFT TOWNSHIP

Vote for not more than 1

	Y E S	N O
0050 Schoolcraft 1	231	198
CANDIDATE TOTALS	231	198
CANDIDATE PERCENT	53.84	46.15

SCHOOLCRAFT TOWNSHIP

Vote for not more than 1

	Y E S	N O
0052 Schoolcraft 3	101	103
CANDIDATE TOTALS	101	103
CANDIDATE PERCENT	49.50	50.49

SCHOOLCRAFT TOWNSHIP

Vote for not more than 1

	Y E S	N O
0053 Schoolcraft 4	182	175
CANDIDATE TOTALS	182	175
CANDIDATE PERCENT	50.98	49.01

Kalkaska County 3-8-16 Chaffin

BUSH
CARSON
CHRISTIE
CRUZ
FLORINA
GRAHAM
HUCKABEE
KASICH
PATAKI
PAUL
RUBIO
SANTORUM
TRUMP
CLINTON
DE LA FUENTE
OMALLEY
SANDERS

	BEAR LAKE	BLUE LAKE	BOARDMAN	CLEARWATER	COLDSPRINGS	EXCELSIOR	GARFIELD	KALKASKA 1	KALKASKA 2	OLIVER	ORANGE	RAPID RIVER	SPRINGFIELD
JEB	1	0	1	1	2	0	1	2	6	3	2	1	2
BEN	3	5	5	9	8	3	3	11	10	0	1	0	2
CHRIS	0	0	1	2	0	0	1	1	0	1	1	0	2
TED	22	19	80	146	65	33	55	116	106	14	41	45	1
CARLY	0	0	0	2	0	0	0	0	1	0	0	0	48
LINDSAY	0	0	0	0	0	1	0	0	0	0	1	0	0
MIKE	0	0	0	0	0	0	0	0	0	0	0	0	0
JOHN R	36	37	25	94	42	34	18	83	55	11	34	34	20
GEORGE	0	0	0	1	0	0	0	1	0	0	0	0	0
RAND	0	0	1	0	0	0	0	1	6	1	1	0	1
MARCO	19	14	18	31	23	11	18	44	43	5	15	10	14
RICK	0	0	1	0	1	0	0	3	4	0	0	0	0
DONALD	94	46	128	253	178	102	81	254	191	33	147	113	104

HILLARY	35	36	47	102	72	31	37	63	69	10	36	26	26
ROCKY	0	0	0	0	1	0	0	1	1	0	0	0	0
MARTIN	1	2	0	1	0	0	0	0	1	0	0	0	0
BERNIE	40	22	78	161	80	45	54	141	144	16	64	81	61

KALKASKA SCHOOLS
MANCERONA SCHOOLS
MANCERONA BLDG FUND
SPRINGFIELD AMBUL
SPRINGFIELD FIRE
SPRINGFIELD GENERAL

YES	80	79	N/A	368	152	79	103	484	460	53	134	155	2148 YES
NO	118	118	N/A	417	196	90	148	289	219	44	135	120	1898 NO
YES	N/A	N/A	N/A		82	N/A	N/A	N/A	N/A	N/A		28	110 YES
NO	N/A	N/A	N/A		31	36	N/A	N/A	N/A	N/A		7	37 NO
YES					79							29	108 YES
NO					42							6	48 NO
YES												216	216 YES
NO												64	64 NO
YES												218	218 YES
NO												61	61 NO
YES												181	181 YES
NO												97	97 NO

Handwritten notes and signatures at the bottom of the page, including "Kalkaska County" and "3-8-16 Chaffin".

SUMMARY REPORT

PRESIDENTIAL PRIMARY
MARCH 8, 2016
KENT COUNTY, MICHIGAN
STATISTICS

OFFICIAL RESULTS

RUN DATE:03/15/16 10:10 AM

VOTES PERCENT

PRECINCTS COUNTED (OF 249)	249	100.00
REGISTERED VOTERS - TOTAL	436,181	
BALLOTS CAST - TOTAL	171,454	
BALLOTS CAST - REPUBLICAN	100,536	58.64
BALLOTS CAST - DEMOCRATIC	70,722	41.25
BALLOTS CAST - NONPARTISAN	175	.10
VOTER TURNOUT - TOTAL		39.31

RECEIVED/FILED
MICHIGAN DEPT OF STATE
2016 MAR 16 PM 3:09
ELECTIONS/GREAT SEAL

SUMMARY REPORT

PRESIDENTIAL PRIMARY
MARCH 8, 2016
KENT COUNTY, MICHIGAN
Republican

OFFICIAL RESULTS

RUN DATE:03/15/16 10:10 AM

VOTES PERCENT

PRESIDENT OF THE UNITED STATES

Vote for not more than 1

Jeb Bush.	853	.85
Ben Carson	1,855	1.85
Chris Christie.	211	.21
Ted Cruz.	35,233	35.07
Carly Fiorina	102	.10
Lindsey Graham.	25	.02
Mike Huckabee	210	.21
John R. Kasich.	25,599	25.48
George Pataki	46	.05
Rand Paul	253	.25
Marco Rubio.	11,572	11.52
Rick Santorum	90	.09
Donald J. Trump	22,798	22.69
Uncommitted.	1,560	1.55
Write-In.	51	.05

SUMMARY REPORT

PRESIDENTIAL PRIMARY
MARCH 8, 2016
KENT COUNTY, MICHIGAN
Democratic

OFFICIAL RESULTS

RUN DATE:03/15/16 10:10 AM

VOTES PERCENT

PRESIDENT OF THE UNITED STATES

Vote for not more than 1		
Hillary Clinton	26,032	36.85
Roque Rocky De La Fuente	44	.06
Martin J. O'Malley	113	.16
Bernie Sanders.	43,444	61.49
Uncommitted.	985	1.39
Write-In.	31	.04

OFFICIAL RESULTS

RUN DATE:03/15/16 09:01 AM

PRESIDENTIAL PRIMARY
MARCH 8, 2016
KENT COUNTY, MICHIGAN
STATISTICS

OFFICIAL RESULTS

REPORT-EL52

PAGE 0001

01 = REGISTERED VOTERS - TOTAL
02 = BALLOTS CAST - TOTAL
03 = BALLOTS CAST - REPUBLICAN

TOTAL PERCENT

436,181

171,454

100,536 58.64

04 = BALLOTS CAST - DEMOCRATIC
05 = BALLOTS CAST - NONPARTISAN
06 = VOTER TURNOUT - TOTAL

TOTAL PERCENT
70,722 41.25
175 .10
39.31

	01	02	03	04	05	06
0101 Ada Township Pct 1	1182	532	373	159	0	45.01
0102 Ada Township Pct 2	2128	892	611	281	0	41.92
0103 Ada Township Pct 3	1262	519	367	152	0	41.13
0104 Ada Township Pct 4	1028	506	388	118	0	49.22
0105 Ada Township Pct 5	1763	831	631	200	0	47.14
0106 Ada Township Pct 6	859	338	235	103	0	39.35
0107 Ada Township Pct 7	1051	505	347	158	0	48.05
0108 Ada Township Pct 8	1035	477	336	141	0	46.09
0201 Algoma Township Pct 1	1195	492	368	124	0	41.17
0202 Algoma Township Pct 2	1440	617	479	138	0	42.85
0203 Algoma Township Pct 3	1435	627	451	176	0	43.69
0204 Algoma Township Pct 4	1663	598	391	207	0	35.96
0205 Algoma Township Pct 5	1734	740	552	188	0	42.68
0301 Alpine Township Pct 1	1038	428	278	150	0	41.23
0302 Alpine Township Pct 2	1340	497	269	228	0	37.09
0303 Alpine Township Pct 3	2160	921	543	378	0	42.64
0304 Alpine Township Pct 4	2126	668	431	237	0	31.42
0305 Alpine Township Pct 5	947	407	277	130	0	42.98
0306 Alpine Township Pct 6	1920	351	93	258	0	18.28
0401 Bowne Township Pct 1	2255	1029	841	188	0	45.63
0501 Byron Township Pct 1	2292	1150	984	166	0	50.17
0502 Byron Township Pct 2	2390	1191	974	217	0	49.83
0503 Byron Township Pct 3	2231	596	373	223	0	26.71
0504 Byron Township Pct 4 - 2	77	32	26	6	0	41.56
0505 Byron Township Pct 4 - 3	1726	922	787	135	0	53.42
0506 Byron Township Pct 5	2171	1030	919	111	0	47.44
0507 Byron Township Pct 6	1404	653	526	127	0	46.51
0508 Byron Township Pct 7	1859	799	622	177	0	42.98
0509 Byron Township Pct 8	2085	997	715	282	0	47.82
0601 Caledonia Township Pct 1	1098	435	305	130	0	39.62
0602 Caledonia Township Pct 2	2805	1099	830	269	0	39.18
0603 Caledonia Township Pct 3	2726	1227	958	269	0	45.01
0604 Caledonia Township Pct 4	1253	631	482	149	0	50.36
0605 Caledonia Township Pct 5	2042	861	679	182	0	42.16
0701 Cannon Township Pct 1	1915	877	648	229	0	45.80
0702 Cannon Township Pct 2	1834	792	558	234	0	43.18
0703 Cannon Township Pct 3	1548	735	531	204	0	47.48
0704 Cannon Township Pct 4	2098	1001	745	256	0	47.71
0705 Cannon Township Pct 5	1531	741	554	187	0	48.40
0706 Cannon Township Pct 6	1732	787	584	203	0	45.44
0801 Cascade Township Pct 1	1355	617	476	141	0	45.54
0802 Cascade Township Pct 2	2166	1009	756	253	0	46.58
0803 Cascade Township Pct 3	2667	1204	879	325	0	45.14
0804 Cascade Township Pct 4	2440	1068	714	354	0	43.77
0805 Cascade Township Pct 5	1256	587	447	140	0	46.74
0806 Cascade Township Pct 6	1387	721	496	225	0	51.98
0807 Cascade Township Pct 7	1321	671	439	232	0	50.79
0808 Cascade Township Pct 8	1577	727	538	189	0	46.10
0901 Cedar Springs Precinct 1	2204	605	369	236	0	27.45
1001 Courtland Township Pct 1	1817	815	584	231	0	44.85
1002 Courtland Township Pct 2	1950	791	591	200	0	40.56
1003 Courtland Township Pct 3	2183	851	635	216	0	38.98
1111 EGR Ward 1 Pct 1	1467	780	397	372	11	53.17
1112 EGR Ward 1 Pct 2	1474	782	450	326	6	53.05

OFFICIAL RESULTS

RUN DATE:03/15/16 09:01 AM

PRESIDENTIAL PRIMARY
MARCH 8, 2016
KENT COUNTY, MICHIGAN
STATISTICS

OFFICIAL RESULTS

REPORT-EL52

PAGE 0002

01 = REGISTERED VOTERS - TOTAL
02 = BALLOTS CAST - TOTAL
03 = BALLOTS CAST - REPUBLICAN

TOTAL PERCENT
436,181
171,454
100,536 58.64

04 = BALLOTS CAST - DEMOCRATIC
05 = BALLOTS CAST - NONPARTISAN
06 = VOTER TURNOUT - TOTAL

TOTAL PERCENT
70,722 41.25
175 .10
39.31

(CONTINUED FROM PREVIOUS PAGE)

	01	02	03	04	05	06
1123 EGR Ward 2 Pct 3	1481	766	443	314	9	51.72
1124 EGR Ward 2 Pct 4	1389	751	412	336	3	54.07
1135 EGR Ward 3 Pct 5	1427	786	441	338	7	55.08
1136 EGR Ward 3 Pct 6	1443	788	363	418	7	54.61
1201 Gaines Township Pct 1	1764	873	725	148	0	49.49
1202 Gaines Township Pct 2	1394	632	445	187	0	45.34
1203 Gaines Township Pct 3	1984	835	621	214	0	42.09
1204 Gaines Township Pct 4	2611	674	354	320	0	25.81
1205 Gaines Township Pct 5	1831	548	242	306	0	29.93
1206 Gaines Township Pct 6	1778	918	770	148	0	51.63
1207 Gaines Township Pct 7	2151	1123	900	223	0	52.21
1208 Gaines Township Pct 8	1993	867	650	217	0	43.50
1209 Gaines Township Pct 9	1638	677	437	240	0	41.33
1301 Grand Rapids W1 P1	2296	636	203	430	3	27.70
1302 Grand Rapids W1 P2	1191	279	71	208	0	23.43
1303 Grand Rapids W1 P3	1900	865	419	446	0	45.53
1304 Grand Rapids W1 P4	1698	758	283	467	8	44.64
1305 Grand Rapids W1 P5	1292	461	135	325	1	35.68
1306 Grand Rapids W1 P6	2136	935	515	420	0	43.77
1307 Grand Rapids W1 P7	860	411	232	179	0	47.79
1308 Grand Rapids W1 P8	1281	667	318	343	6	52.07
1309 Grand Rapids W1 P9	2270	444	120	318	6	19.56
1310 Grand Rapids W1 P10	1711	692	283	401	8	40.44
1311 Grand Rapids W1 P11	813	462	261	201	0	56.83
1312 Grand Rapids W1 P12	1734	408	117	289	2	23.53
1313 Grand Rapids W1 P13	1914	474	183	285	6	24.76
1314 Grand Rapids W1 P14	2018	765	347	418	0	37.91
1315 Grand Rapids W1 P15	1873	304	48	254	2	16.23
1316 Grand Rapids W1 P16	1963	333	60	271	2	16.96
1317 Grand Rapids W1 P17	2229	693	257	430	6	31.09
1318 Grand Rapids W1 P18	1036	181	18	162	1	17.47
1319 Grand Rapids W1 P19	2082	598	229	369	0	28.72
1320 Grand Rapids W1 P20	2176	1127	655	472	0	51.79
1321 Grand Rapids W1 P21	1768	853	555	298	0	48.25
1322 Grand Rapids W1 P22	688	117	22	94	1	17.01
1323 Grand Rapids W1 P23	1761	836	541	295	0	47.47
1324 Grand Rapids W1 P24	1633	252	26	225	1	15.43
1325 Grand Rapids W2 P25	1217	519	95	423	1	42.65
1326 Grand Rapids W2 P26	1692	629	257	372	0	37.17
1327 Grand Rapids W2 P27	1231	538	173	357	8	43.70
1328 Grand Rapids W2 P28	1953	747	283	464	0	38.25
1329 Grand Rapids W2 P29	1744	449	135	310	4	25.75
1330 Grand Rapids W2 P30	1584	861	332	523	6	54.36
1331 Grand Rapids W2 P31	2209	754	259	495	0	34.13
1332 Grand Rapids W2 P32	1295	416	123	292	1	32.12
1333 Grand Rapids W2 P33	962	523	147	376	0	54.37
1334 Grand Rapids W2 P34	2128	800	290	500	10	37.59
1335 Grand Rapids W2 P35	1968	920	463	457	0	46.75
1336 Grand Rapids W2 P36	986	341	134	206	1	34.58
1337 Grand Rapids W2 P37	2447	1068	487	581	0	43.65
1338 Grand Rapids W2 P38	2326	780	274	502	4	33.53
1339 Grand Rapids W2 P39	934	415	97	317	1	44.43
1340 Grand Rapids W2 P40	1676	830	173	657	0	49.52
1341 Grand Rapids W2 P41	2423	908	450	458	0	37.47
1342 Grand Rapids W2 P42	1847	907	402	505	0	49.11

OFFICIAL RESULTS

RUN DATE:03/15/16 09:01 AM

PRESIDENTIAL PRIMARY
MARCH 8, 2016
KENT COUNTY, MICHIGAN
STATISTICS

OFFICIAL RESULTS

REPORT-EL52

PAGE 0003

01 = REGISTERED VOTERS - TOTAL
02 = BALLOTS CAST - TOTAL
03 = BALLOTS CAST - REPUBLICAN

TOTAL PERCENT
436,181
171,454
100,536 58.64

04 = BALLOTS CAST - DEMOCRATIC
05 = BALLOTS CAST - NONPARTISAN
06 = VOTER TURNOUT - TOTAL

TOTAL PERCENT
70,722 41.25
175 .10
39.31

(CONTINUED FROM PREVIOUS PAGE)

	01	02	03	04	05	06
1343 Grand Rapids W2 P43	1583	683	342	341	0	43.15
1344 Grand Rapids W2 P44	1785	825	457	368	0	46.22
1345 Grand Rapids W2 P45	2027	1017	592	425	0	50.17
1346 Grand Rapids W2 P46	2114	780	391	389	0	36.90
1347 Grand Rapids W2 P47	1612	886	446	440	0	54.96
1348 Grand Rapids W2 P48	1352	522	126	392	4	38.61
1349 Grand Rapids W2 P49	1902	739	173	564	2	38.85
1350 Grand Rapids W2 P50	2227	974	195	776	3	43.74
1351 Grand Rapids W3 P51	1660	509	194	315	0	30.66
1352 Grand Rapids W3 P52	929	333	44	289	0	35.84
1353 Grand Rapids W3 P53	2402	1098	708	390	0	45.71
1354 Grand Rapids W3 P54	1509	654	389	265	0	43.34
1355 Grand Rapids W3 P55	2141	985	537	448	0	46.01
1356 Grand Rapids W3 P56	1989	904	505	399	0	45.45
1357 Grand Rapids W3 P57	1178	497	230	267	0	42.19
1358 Grand Rapids W3 P58	1701	726	437	289	0	42.68
1359 Grand Rapids W3 P59	2213	977	412	565	0	44.15
1360 Grand Rapids W3 P60	2295	862	137	724	1	37.56
1361 Grand Rapids W3 P61	913	461	150	311	0	50.49
1362 Grand Rapids W3 P62	1764	483	82	400	1	27.38
1363 Grand Rapids W3 P63	1786	447	78	365	4	25.03
1364 Grand Rapids W3 P64	1811	450	127	323	0	24.85
1365 Grand Rapids W3 P65	1917	540	233	307	0	28.17
1366 Grand Rapids W3 P66	2219	419	34	384	1	18.88
1367 Grand Rapids W3 P67	2662	523	42	475	6	19.65
1368 Grand Rapids W3 P68	1571	750	260	490	0	47.74
1369 Grand Rapids W3 P69	1385	707	447	260	0	51.05
1370 Grand Rapids W3 P70	1709	308	18	287	3	18.02
1371 Grand Rapids W3 P71	1593	574	154	420	0	36.03
1372 Grand Rapids W3 P72	864	397	157	240	0	45.95
1373 Grand Rapids W3 P73	1114	524	238	286	0	47.04
1374 Grand Rapids W3 P74	1300	495	202	293	0	38.08
1375 Grand Rapids W3 P75	1161	386	81	302	3	33.25
1376 Grand Rapids W3 P76	1468	381	35	344	2	25.95
1377 Grand Rapids W3 P77	1270	625	290	335	0	49.21
1401 Grand Rapids Twp Pct 1	1466	696	525	171	0	47.48
1402 Grand Rapids Twp Pct 2	1704	833	541	292	0	48.88
1403 Grand Rapids Twp Pct 3	1763	955	654	301	0	54.17
1404 Grand Rapids Twp Pct 4	650	347	220	127	0	53.38
1405 Grand Rapids Twp Pct 5	1174	607	388	219	0	51.70
1406 Grand Rapids Twp Pct 6	1688	856	585	271	0	50.71
1407 Grand Rapids Twp Pct 7	1001	434	258	176	0	43.36
1408 Grand Rapids Twp Pct 8	1729	832	607	225	0	48.12
1409 Grand Rapids Twp Pct 9	1884	855	609	246	0	45.38
1501 Grandville Precinct 1	1516	653	427	226	0	43.07
1502 Grandville Precinct 2	1887	733	477	256	0	38.84
1503 Grandville Precinct 3	2158	901	654	247	0	41.75
1504 Grandville Precinct 4	2004	1032	758	274	0	51.50
1505 Grandville Precinct 5	2146	974	721	253	0	45.39
1506 Grandville Precinct 6	1710	834	605	229	0	48.77
1601 Grattan Township Pct 1	1491	596	435	157	4	39.97
1602 Grattan Township Pct 2	1507	644	433	202	9	42.73
1701 Kentwood Ward 1 Pct 1	1947	645	332	293	0	33.13
1702 Kentwood Ward 1 Pct 2	2723	1028	570	458	0	37.75
1703 Kentwood Ward 1 Pct 3	1484	585	347	238	0	39.42

OFFICIAL RESULTS

RUN DATE:03/15/16 09:01 AM

PRESIDENTIAL PRIMARY
MARCH 8, 2016
KENT COUNTY, MICHIGAN
STATISTICS

OFFICIAL RESULTS

REPORT-EL52

PAGE 0004

01 = REGISTERED VOTERS - TOTAL
02 = BALLOTS CAST - TOTAL
03 = BALLOTS CAST - REPUBLICAN

TOTAL PERCENT

436,181

171,454

100,536 58.64

04 = BALLOTS CAST - DEMOCRATIC
05 = BALLOTS CAST - NONPARTISAN
06 = VOTER TURNOUT - TOTAL

TOTAL PERCENT

70,722 41.25

175 .10

39.31

(CONTINUED FROM PREVIOUS PAGE)

	01	02	03	04	05	06
1704 Kentwood Ward 1 Pct 4	1305	340	157	183	0	26.05
1705 Kentwood Ward 1 Pct 5	1185	347	188	159	0	29.28
1706 Kentwood Ward 1 Pct 6	2240	609	331	278	0	27.19
1707 Kentwood Ward 1 Pct 7	1865	640	302	338	0	34.32
1708 Kentwood Ward 1 Pct 8	2251	1013	640	373	0	45.00
1709 Kentwood Ward 1 Pct 9	2071	667	303	364	0	32.21
1710 Kentwood Ward 2 Pct 10	2245	1024	549	475	0	45.61
1711 Kentwood Ward 2 Pct 11	2659	1105	677	428	0	41.56
1712 Kentwood Ward 2 Pct 12	2892	887	370	517	0	30.67
1713 Kentwood Ward 2 Pct 13	1923	764	496	268	0	39.73
1714 Kentwood Ward 2 Pct 14	2780	994	473	521	0	35.76
1715 Kentwood Ward 2 Pct 15	2496	655	262	393	0	26.24
1716 Kentwood Ward 2 Pct 16	2535	1149	722	427	0	45.33
1801 Lowell Precinct 1	1508	560	305	255	0	37.14
1802 Lowell Precinct 2	1373	441	270	171	0	32.12
1901 Lowell Township Pct 1	2406	1047	737	310	0	43.52
1902 Lowell Township Pct 2	2193	789	485	304	0	35.98
2001 Nelson Township Pct 1	1545	522	335	187	0	33.79
2002 Nelson Township Pct 2	1519	483	348	135	0	31.80
2003 Nelson Township Pct 3	336	104	70	34	0	30.95
2101 Oakfield Township Pct 1	1441	582	395	187	0	40.39
2102 Oakfield Township Pct 2	1675	578	412	166	0	34.51
2103 Oakfield Township Pct 3	1249	421	272	149	0	33.71
2201 Plainfield Twp Pct 1	2519	1153	796	357	0	45.77
2202 Plainfield Twp Pct 2	2166	780	518	262	0	36.01
2203 Plainfield Twp Pct 3	2041	743	400	343	0	36.40
2204 Plainfield Twp Pct 4	2319	880	515	365	0	37.95
2205 Plainfield Twp Pct 5	2093	876	509	367	0	41.85
2206 Plainfield Twp Pct 6	2727	1117	772	345	0	40.96
2207 Plainfield Twp Pct 7	2388	1102	776	325	0	46.15
2208 Plainfield Twp Pct 8	2781	1224	730	494	0	44.01
2209 Plainfield Twp Pct 9	2331	890	586	304	0	38.18
2210 Plainfield Twp Pct 10	1669	812	546	266	0	48.65
2211 Plainfield Twp Pct 11	1685	900	643	257	0	53.41
2301 Rockford Precinct 1	1845	799	457	342	0	43.31
2302 Rockford Precinct 2	2309	1036	640	396	0	44.87
2401 Solon Township Pct 1	1767	628	466	162	0	35.54
2402 Solon Township Pct 2	2626	861	628	233	0	32.79
2501 Sparta Township Pct 1	2793	1010	601	409	0	36.16
2502 Sparta Township Pct 2	1452	499	344	155	0	34.37
2503 Sparta Township Pct 3	1907	667	466	201	0	34.98
2601 Spencer Township Pct 1	2672	1046	703	343	0	39.15
2701 Tyrone Township Pct 1	1766	629	441	188	0	35.62
2702 Tyrone Township Pct 2	1328	461	337	124	0	34.71
2801 Vergennes Township Pct 1	1797	791	607	184	0	44.02
2802 Vergennes Township Pct 2	1582	652	444	208	0	41.21
2911 Walker Ward 1 Pct 1	2053	599	263	336	0	29.18
2912 Walker Ward 1 Pct 2	1707	744	443	301	0	43.59
2913 Walker Ward 1 Pct 3	1947	840	488	352	0	43.14
2924 Walker Ward 2 Pct 4	2165	926	647	279	0	42.77
2925 Walker Ward 2 Pct 5	1899	882	566	316	0	46.45
2926 Walker Ward 2 Pct 6	1667	694	426	268	0	41.63
2937 Walker Ward 3 Pct 7	1899	783	477	306	0	41.23
2938 Walker Ward 3 Pct 8	1745	797	579	218	0	45.67
2939 Walker Ward 3 Pct 9	1938	845	501	344	0	43.60

OFFICIAL RESULTS

RUN DATE:03/15/16 09:01 AM

PRESIDENTIAL PRIMARY
MARCH 8, 2016
KENT COUNTY, MICHIGAN
STATISTICS

OFFICIAL RESULTS

REPORT-EL52

PAGE 0005

01 = REGISTERED VOTERS - TOTAL
02 = BALLOTS CAST - TOTAL
03 = BALLOTS CAST - REPUBLICAN

TOTAL PERCENT
436,181
171,454
100,536 58.64

04 = BALLOTS CAST - DEMOCRATIC
05 = BALLOTS CAST - NONPARTISAN
06 = VOTER TURNOUT - TOTAL

TOTAL PERCENT
70,722 41.25
175 .10
39.31

(CONTINUED FROM PREVIOUS PAGE)

	01	02	03	04	05	06
3101 Wyoming Ward 1 Pct 1	1817	457	206	251	0	25.15
3102 Wyoming Ward 1 Pct 2	1252	234	97	137	0	18.69
3103 Wyoming Ward 1 Pct 3	2041	504	225	279	0	24.69
3104 Wyoming Ward 1 Pct 4	1945	643	349	294	0	33.06
3105 Wyoming Ward 1 Pct 5	2071	565	283	282	0	27.28
3106 Wyoming Ward 1 Pct 6	1426	385	187	198	0	27.00
3107 Wyoming Ward 1 Pct 7	1812	677	442	235	0	37.36
3108 Wyoming Ward 1 Pct 8	1255	344	181	163	0	27.41
3109 Wyoming Ward 1 Pct 9	2183	545	241	304	0	24.97
3210 Wyoming Ward 2 Pct 10	1433	354	166	188	0	24.70
3211 Wyoming Ward 2 Pct 11	1241	287	109	178	0	23.13
3212 Wyoming Ward 2 Pct 12	1268	306	123	183	0	24.13
3213 Wyoming Ward 2 Pct 13	1597	506	286	220	0	31.68
3214 Wyoming Ward 2 Pct 14	1137	412	265	147	0	36.24
3215 Wyoming Ward 2 Pct 15	955	358	201	157	0	37.49
3216 Wyoming Ward 2 Pct 16	1284	447	274	173	0	34.81
3217 Wyoming Ward 2 Pct 17	1925	433	180	253	0	22.49
3218 Wyoming Ward 2 Pct 18	1219	391	214	177	0	32.08
3219 Wyoming Ward 2 Pct 19	1866	609	277	332	0	32.64
3220 Wyoming Ward 2 Pct 20	1900	588	303	285	0	30.95
3321 Wyoming Ward 3 Pct 21	2224	787	482	305	0	35.39
3322 Wyoming Ward 3 Pct 22	1335	501	282	219	0	37.53
3323 Wyoming Ward 3 Pct 23	2187	704	356	348	0	32.19
3324 Wyoming Ward 3 Pct 24	2203	746	423	323	0	33.86
3325 Wyoming Ward 3 Pct 25	1609	701	518	183	0	43.57
3326 Wyoming Ward 3 Pct 26	1205	536	347	189	0	44.48
3327 Wyoming Ward 3 Pct 27	1172	426	285	141	0	36.35
3328 Wyoming Ward 3 Pct 28	1909	821	589	232	0	43.01
3329 Wyoming Ward 3 Pct 29	1474	607	431	176	0	41.18
3330 Wyoming Ward 3 Pct 30	1732	759	604	155	0	43.82

OFFICIAL RESULTS

RUN DATE:03/15/16 09:01 AM

PRESIDENTIAL PRIMARY
MARCH 8, 2016
KENT COUNTY, MICHIGAN
Republican

OFFICIAL RESULTS

REPORT-EL52

PAGE 0006

PRESIDENT OF THE UNITED STATES

VOTES PERCENT

VOTES PERCENT

Vote for not more than 1

01 = Jeb Bush 853 .85
02 = Ben Carson 1,855 1.85
03 = Chris Christie 211 .21
04 = Ted Cruz 35,233 35.07
05 = Carly Fiorina 102 .10
06 = Lindsey Graham 25 .02
07 = Mike Huckabee 210 .21
08 = John R. Kasich 25,599 25.48

09 = George Pataki 46 .05
10 = Rand Paul 253 .25
11 = Marco Rubio 11,572 11.52
12 = Rick Santorum 90 .09
13 = Donald J. Trump 22,798 22.69
14 = Uncommitted 1,560 1.55
15 = Write-In 51 .05

	01	02	03	04	05	06	07	08	09	10	11	12	13	14	15
0101 Ada Township Pct 1	2	5	2	87	0	0	0	118	1	0	66	0	85	7	0
0102 Ada Township Pct 2	2	5	3	167	0	0	0	236	0	2	64	0	127	3	0
0103 Ada Township Pct 3	0	3	1	106	1	0	0	115	0	0	50	0	81	10	0
0104 Ada Township Pct 4	6	4	0	130	0	0	0	116	0	0	53	0	72	6	0
0105 Ada Township Pct 5	2	2	1	230	0	0	0	192	0	1	61	0	137	5	0
0106 Ada Township Pct 6	2	1	0	59	1	1	0	83	0	0	34	1	53	0	0
0107 Ada Township Pct 7	0	2	0	106	0	0	0	126	0	1	42	0	65	5	0
0108 Ada Township Pct 8	2	0	0	122	0	0	0	101	1	1	28	0	75	6	0
0201 Algoma Township Pct 1	3	12	0	143	1	0	0	53	1	0	35	0	111	8	0
0202 Algoma Township Pct 2	7	9	0	189	0	0	1	92	0	1	52	0	120	8	0
0203 Algoma Township Pct 3	4	9	0	177	0	1	1	65	0	2	46	0	134	11	1
0204 Algoma Township Pct 4	3	4	2	147	0	0	0	88	0	1	50	0	92	4	0
0205 Algoma Township Pct 5	5	11	0	218	0	0	0	127	0	1	61	0	116	12	1
0301 Alpine Township Pct 1	3	5	1	96	0	0	0	69	0	1	23	1	77	2	0
0302 Alpine Township Pct 2	3	5	1	91	0	0	0	46	1	1	27	0	81	10	1
0303 Alpine Township Pct 3	7	1	1	194	2	0	1	120	0	2	46	0	148	21	0
0304 Alpine Township Pct 4	2	8	0	147	0	0	0	72	0	0	50	0	143	9	0
0305 Alpine Township Pct 5	0	6	2	110	0	0	0	49	0	0	25	1	76	8	0
0306 Alpine Township Pct 6	2	1	0	32	0	0	0	7	0	2	8	0	39	1	1
0401 Bowne Township Pct 1	3	14	0	320	0	0	0	194	0	3	79	0	223	3	1
0501 Byron Township Pct 1	7	18	1	413	2	0	2	197	0	3	122	0	204	14	0
0502 Byron Township Pct 2	5	20	0	393	1	0	0	223	0	4	137	0	179	12	0
0503 Byron Township Pct 3	2	9	1	150	0	0	2	60	0	1	39	0	104	5	0
0504 Byron Township Pct 4 - 2	0	1	0	9	0	0	0	6	0	0	6	0	4	0	0
0505 Byron Township Pct 4 - 3	4	10	2	407	1	0	0	143	0	0	81	1	130	7	0
0506 Byron Township Pct 5	8	14	4	463	1	0	0	174	0	5	92	1	151	6	0
0507 Byron Township Pct 6	3	3	0	224	0	0	1	132	0	2	51	0	109	1	0
0508 Byron Township Pct 7	8	17	0	265	1	0	2	117	0	1	63	0	140	8	0
0509 Byron Township Pct 8	7	27	6	245	0	0	2	159	1	3	90	0	148	25	1
0601 Caledonia Township Pct 1	3	4	2	130	0	0	1	67	0	1	23	0	61	13	0
0602 Caledonia Township Pct 2	1	13	0	297	0	0	3	196	0	3	95	0	205	17	0
0603 Caledonia Township Pct 3	6	13	2	377	1	1	1	224	0	4	89	0	227	12	1
0604 Caledonia Township Pct 4	2	6	1	184	1	1	2	126	0	3	43	0	109	4	0
0605 Caledonia Township Pct 5	6	8	0	261	1	0	2	158	0	0	59	1	178	5	0
0701 Cannon Township Pct 1	1	10	0	260	0	0	0	168	0	1	70	0	131	6	0
0702 Cannon Township Pct 2	0	11	0	200	0	0	1	131	0	2	55	0	150	6	0
0703 Cannon Township Pct 3	1	5	0	186	2	0	0	148	0	1	57	2	124	4	1
0704 Cannon Township Pct 4	4	11	0	232	1	0	2	195	0	3	101	1	184	10	0
0705 Cannon Township Pct 5	7	5	1	162	0	0	0	159	0	1	57	0	145	16	0
0706 Cannon Township Pct 6	2	9	6	190	1	0	1	162	0	5	66	0	138	4	0
0801 Cascade Township Pct 1	4	8	3	107	0	0	0	182	2	0	70	0	87	11	0
0802 Cascade Township Pct 2	1	9	1	222	1	0	1	267	0	0	83	0	165	5	1
0803 Cascade Township Pct 3	7	14	2	224	2	0	0	345	1	2	113	0	157	11	1
0804 Cascade Township Pct 4	5	7	4	175	1	0	1	258	0	0	90	1	158	14	0
0805 Cascade Township Pct 5	1	2	0	161	0	0	0	112	0	2	50	2	113	3	0
0806 Cascade Township Pct 6	0	8	0	124	1	0	0	200	1	1	52	0	100	9	0
0807 Cascade Township Pct 7	0	7	2	132	0	0	1	155	0	0	61	0	77	4	0

OFFICIAL RESULTS

RUN DATE:03/15/16 09:01 AM

PRESIDENTIAL PRIMARY
MARCH 8, 2016
KENT COUNTY, MICHIGAN
Republican

OFFICIAL RESULTS

REPORT-EL52

PAGE 0007

PRESIDENT OF THE UNITED STATES

VOTES PERCENT

VOTES PERCENT

Vote for not more than 1

01 = Jeb Bush 853 .85
02 = Ben Carson 1,855 1.85
03 = Chris Christie 211 .21
04 = Ted Cruz 35,233 35.07
05 = Carly Fiorina 102 .10
06 = Lindsey Graham 25 .02
07 = Mike Huckabee 210 .21
08 = John R. Kasich 25,599 25.48

09 = George Pataki 46 .05
10 = Rand Paul 253 .25
11 = Marco Rubio 11,572 11.52
12 = Rick Santorum 90 .09
13 = Donald J. Trump 22,798 22.69
14 = Uncommitted 1,560 1.55
15 = Write-In 51 .05

(CONTINUED FROM PREVIOUS PAGE)

	01	02	03	04	05	06	07	08	09	10	11	12	13	14	15
0808 Cascade Township Pct 8	4	2	1	135	1	0	1	216	0	1	66	0	106	5	0
0901 Cedar Springs Precinct 1	2	7	1	147	0	1	1	48	0	2	36	0	109	14	0
1001 Courtland Township Pct 1	4	12	0	197	0	0	2	152	2	1	55	0	152	6	0
1002 Courtland Township Pct 2	1	12	0	243	1	0	3	113	0	1	63	1	149	4	0
1003 Courtland Township Pct 3	3	9	0	248	1	0	2	140	0	0	65	1	162	4	0
1111 EGR Ward 1 Pct 1	3	2	1	57	2	0	1	182	0	0	53	1	89	4	0
1112 EGR Ward 1 Pct 2	5	3	2	86	0	0	0	211	0	0	56	0	82	4	1
1123 EGR Ward 2 Pct 3	4	3	0	84	2	0	0	202	1	0	54	1	87	4	0
1124 EGR Ward 2 Pct 4	3	2	1	95	0	0	0	207	0	0	44	1	52	7	0
1135 EGR Ward 3 Pct 5	6	3	0	65	2	0	1	243	1	1	61	1	54	3	0
1136 EGR Ward 3 Pct 6	1	3	1	52	1	0	0	198	0	0	41	0	63	3	0
1201 Gaines Township Pct 1	3	15	1	326	1	0	1	132	0	0	67	1	174	4	0
1202 Gaines Township Pct 2	3	5	2	141	1	0	0	112	0	1	71	0	101	7	0
1203 Gaines Township Pct 3	7	12	1	311	1	0	2	125	1	0	62	0	91	6	0
1204 Gaines Township Pct 4	2	15	0	142	0	0	0	52	0	1	41	0	93	8	0
1205 Gaines Township Pct 5	1	9	1	89	0	0	1	51	0	2	21	0	66	1	0
1206 Gaines Township Pct 6	2	12	0	323	1	0	0	203	0	0	94	0	128	6	0
1207 Gaines Township Pct 7	4	21	1	389	0	1	0	196	0	0	103	3	165	16	0
1208 Gaines Township Pct 8	5	24	5	273	3	0	0	98	0	0	71	0	156	15	0
1209 Gaines Township Pct 9	2	12	0	194	0	0	0	94	0	0	47	0	86	2	0
1301 Grand Rapids W1 P1	2	7	0	60	0	0	1	47	0	1	20	0	63	1	1
1302 Grand Rapids W1 P2	1	0	1	15	0	0	0	22	0	0	8	0	22	2	0
1303 Grand Rapids W1 P3	1	5	0	147	1	1	1	156	0	0	47	1	52	6	1
1304 Grand Rapids W1 P4	1	3	1	74	0	0	0	118	0	2	50	0	30	4	0
1305 Grand Rapids W1 P5	2	4	0	41	0	0	0	38	0	0	17	1	32	0	0
1306 Grand Rapids W1 P6	9	10	1	145	1	0	2	120	1	0	66	0	150	10	0
1307 Grand Rapids W1 P7	3	10	1	70	1	0	0	48	0	1	29	2	63	4	0
1308 Grand Rapids W1 P8	1	7	0	95	0	0	0	82	1	0	38	0	90	2	2
1309 Grand Rapids W1 P9	0	0	1	30	0	0	0	40	1	0	20	0	27	1	0
1310 Grand Rapids W1 P10	7	4	1	92	0	0	0	62	0	0	30	2	77	7	1
1311 Grand Rapids W1 P11	3	9	1	81	0	0	1	72	0	0	33	0	60	1	0
1312 Grand Rapids W1 P12	3	3	0	41	0	0	1	23	1	0	15	0	29	1	0
1313 Grand Rapids W1 P13	1	4	1	38	0	1	0	64	0	0	24	0	50	0	0
1314 Grand Rapids W1 P14	4	11	1	132	1	0	0	73	0	0	47	0	71	7	0
1315 Grand Rapids W1 P15	1	0	2	17	0	0	0	5	0	1	6	0	15	0	0
1316 Grand Rapids W1 P16	2	1	0	22	0	0	0	6	0	0	9	0	20	0	0
1317 Grand Rapids W1 P17	2	5	0	91	0	0	6	39	0	0	30	0	78	6	0
1318 Grand Rapids W1 P18	0	1	0	3	0	0	0	6	0	1	1	0	5	1	0
1319 Grand Rapids W1 P19	2	4	1	68	0	0	0	44	0	2	27	0	81	0	0
1320 Grand Rapids W1 P20	15	21	2	188	3	0	3	172	0	4	94	1	138	13	0
1321 Grand Rapids W1 P21	3	10	1	182	1	0	2	133	0	2	76	1	135	9	0
1322 Grand Rapids W1 P22	0	1	0	7	0	0	0	6	0	1	2	0	5	0	0
1323 Grand Rapids W1 P23	6	10	1	159	0	0	1	126	0	0	78	0	156	4	0
1324 Grand Rapids W1 P24	0	1	0	13	0	0	0	5	0	0	1	0	5	0	0
1325 Grand Rapids W2 P25	0	1	0	25	0	0	0	31	0	0	15	0	21	1	0
1326 Grand Rapids W2 P26	2	4	0	87	0	0	0	64	0	2	39	0	56	3	0
1327 Grand Rapids W2 P27	2	3	0	59	0	0	0	44	0	2	16	0	43	3	1
1328 Grand Rapids W2 P28	2	7	1	100	0	0	0	76	0	2	33	1	59	2	0

OFFICIAL RESULTS

RUN DATE:03/15/16 09:01 AM

PRESIDENTIAL PRIMARY
MARCH 8, 2016
KENT COUNTY, MICHIGAN
Republican

OFFICIAL RESULTS

REPORT-EL52

PAGE 0008

PRESIDENT OF THE UNITED STATES

Vote for not more than 1

01 = Jeb Bush	853	.85
02 = Ben Carson	1,855	1.85
03 = Chris Christie	211	.21
04 = Ted Cruz	35,233	35.07
05 = Carly Fiorina	102	.10
06 = Lindsey Graham	25	.02
07 = Mike Huckabee	210	.21
08 = John R. Kasich	25,599	25.48

09 = George Pataki	46	.05
10 = Rand Paul	253	.25
11 = Marco Rubio	11,572	11.52
12 = Rick Santorum	90	.09
13 = Donald J. Trump	22,798	22.69
14 = Uncommitted	1,560	1.55
15 = Write-In	51	.05

(CONTINUED FROM PREVIOUS PAGE)

	01	02	03	04	05	06	07	08	09	10	11	12	13	14	15
1329 Grand Rapids W2 P29	0	4	0	67	0	0	0	16	0	0	11	1	32	4	0
1330 Grand Rapids W2 P30	3	7	1	101	0	0	0	116	0	2	47	0	48	6	1
1331 Grand Rapids W2 P31	3	3	0	98	0	0	1	52	0	1	21	0	79	1	0
1332 Grand Rapids W2 P32	3	1	0	37	0	0	0	34	0	1	19	0	28	0	0
1333 Grand Rapids W2 P33	4	5	0	39	0	0	2	50	0	1	28	0	18	0	0
1334 Grand Rapids W2 P34	2	4	2	99	0	0	0	64	0	2	38	0	75	4	0
1335 Grand Rapids W2 P35	3	5	3	155	0	0	1	137	0	2	51	1	97	7	0
1336 Grand Rapids W2 P36	1	5	1	45	0	0	1	21	0	1	16	1	37	5	0
1337 Grand Rapids W2 P37	3	10	0	174	0	0	2	127	0	0	55	3	102	9	1
1338 Grand Rapids W2 P38	1	5	0	74	0	0	0	106	0	1	29	0	58	0	0
1339 Grand Rapids W2 P39	2	0	0	19	0	0	0	36	0	0	22	0	16	2	0
1340 Grand Rapids W2 P40	0	3	0	50	0	0	0	80	1	0	20	1	18	0	0
1341 Grand Rapids W2 P41	5	7	0	178	1	0	0	88	0	2	41	0	119	9	0
1342 Grand Rapids W2 P42	0	8	0	153	1	0	0	107	0	0	38	0	90	5	0
1343 Grand Rapids W2 P43	2	11	0	102	0	0	3	109	1	1	26	0	84	3	0
1344 Grand Rapids W2 P44	8	13	6	152	0	0	1	111	1	0	54	1	93	17	0
1345 Grand Rapids W2 P45	4	10	0	191	1	0	0	182	0	3	81	0	110	10	0
1346 Grand Rapids W2 P46	11	8	2	118	0	0	3	110	0	2	58	0	73	6	0
1347 Grand Rapids W2 P47	10	7	3	100	0	0	2	158	0	2	56	1	98	9	0
1348 Grand Rapids W2 P48	0	4	0	42	0	0	0	42	0	1	14	0	23	0	0
1349 Grand Rapids W2 P49	1	2	0	38	0	1	1	89	0	0	18	0	23	0	0
1350 Grand Rapids W2 P50	1	1	1	40	0	0	0	85	0	0	34	0	32	1	0
1351 Grand Rapids W3 P51	2	3	0	74	0	0	1	45	0	1	17	0	47	4	0
1352 Grand Rapids W3 P52	0	0	0	11	0	0	0	20	0	2	8	0	2	0	1
1353 Grand Rapids W3 P53	21	65	1	157	0	0	3	222	0	3	136	1	77	21	1
1354 Grand Rapids W3 P54	2	2	0	114	0	0	0	166	0	0	58	0	41	6	0
1355 Grand Rapids W3 P55	4	7	0	179	0	0	2	213	0	1	56	0	69	6	0
1356 Grand Rapids W3 P56	22	11	1	149	0	0	1	159	2	1	63	0	89	6	0
1357 Grand Rapids W3 P57	1	4	0	77	0	1	2	62	1	0	41	0	38	3	0
1358 Grand Rapids W3 P58	4	5	1	123	0	0	2	153	1	0	66	0	74	8	0
1359 Grand Rapids W3 P59	17	17	0	109	2	0	1	156	0	3	49	0	53	5	0
1360 Grand Rapids W3 P60	0	3	0	39	0	1	0	57	0	0	21	0	14	2	0
1361 Grand Rapids W3 P61	8	7	2	33	3	0	2	50	0	1	21	0	16	6	0
1362 Grand Rapids W3 P62	0	2	0	43	0	0	1	11	0	1	10	0	11	3	0
1363 Grand Rapids W3 P63	1	1	1	39	0	0	0	7	0	0	13	0	15	1	0
1364 Grand Rapids W3 P64	3	2	0	52	1	1	0	27	0	1	11	0	24	4	0
1365 Grand Rapids W3 P65	2	3	1	74	0	0	0	65	0	0	36	0	47	4	1
1366 Grand Rapids W3 P66	0	3	0	15	0	0	0	6	0	0	4	0	5	0	0
1367 Grand Rapids W3 P67	0	1	0	16	0	0	0	8	0	2	4	0	8	1	1
1368 Grand Rapids W3 P68	1	4	0	61	0	0	0	121	0	1	51	1	19	0	1
1369 Grand Rapids W3 P69	7	17	1	115	0	0	2	181	0	0	62	1	57	3	0
1370 Grand Rapids W3 P70	0	0	0	3	0	0	0	10	0	0	2	0	2	0	1
1371 Grand Rapids W3 P71	1	7	0	42	0	1	1	53	0	0	17	0	29	2	1
1372 Grand Rapids W3 P72	1	5	0	62	0	0	1	50	1	1	17	0	18	1	0
1373 Grand Rapids W3 P73	1	1	1	81	0	0	0	73	0	2	33	2	39	5	0
1374 Grand Rapids W3 P74	0	3	1	78	0	0	0	57	1	0	23	1	34	4	0
1375 Grand Rapids W3 P75	1	4	0	22	0	0	0	29	0	1	12	0	10	1	0
1376 Grand Rapids W3 P76	0	1	0	15	0	0	0	7	0	0	4	0	8	0	0

OFFICIAL RESULTS

RUN DATE:03/15/16 09:01 AM

PRESIDENTIAL PRIMARY
MARCH 8, 2016
KENT COUNTY, MICHIGAN
Republican

OFFICIAL RESULTS

REPORT -EL52

PAGE 0009

PRESIDENT OF THE UNITED STATES

VOTES PERCENT

VOTES PERCENT

Vote for not more than 1

01 = Jeb Bush 853 .85
02 = Ben Carson 1,855 1.85
03 = Chris Christie 211 .21
04 = Ted Cruz 35,233 35.07
05 = Carly Fiorina 102 .10
06 = Lindsey Graham 25 .02
07 = Mike Huckabee 210 .21
08 = John R. Kasich 25,599 25.48

09 = George Pataki 46 .05
10 = Rand Paul 253 .25
11 = Marco Rubio 11,572 11.52
12 = Rick Santorum 90 .09
13 = Donald J. Trump 22,798 22.69
14 = Uncommitted 1,560 1.55
15 = Write-In 51 .05

(CONTINUED FROM PREVIOUS PAGE)

	01	02	03	04	05	06	07	08	09	10	11	12	13	14	15
1377 Grand Rapids W3 P77	7	3	0	91	0	0	0	112	0	0	31	0	43	3	0
1401 Grand Rapids Twp Pct 1	5	4	1	150	0	1	0	184	0	0	77	1	91	10	0
1402 Grand Rapids Twp Pct 2	1	4	0	209	0	0	1	140	0	0	75	0	108	3	0
1403 Grand Rapids Twp Pct 3	24	12	3	108	0	0	1	276	1	1	97	0	113	17	0
1404 Grand Rapids Twp Pct 4	3	4	1	71	0	0	1	63	0	0	21	0	55	1	0
1405 Grand Rapids Twp Pct 5	1	3	0	111	1	0	1	145	0	0	47	1	75	3	0
1406 Grand Rapids Twp Pct 6	4	10	2	202	0	0	3	158	1	2	74	2	120	7	0
1407 Grand Rapids Twp Pct 7	1	5	2	102	2	0	0	53	0	1	19	0	71	2	0
1408 Grand Rapids Twp Pct 8	5	11	1	149	0	0	0	237	0	0	81	0	117	6	0
1409 Grand Rapids Twp Pct 9	2	10	2	232	1	0	1	174	0	1	78	0	105	3	0
1501 Grandville Precinct 1	6	14	0	165	0	0	2	73	0	4	53	1	102	6	0
1502 Grandville Precinct 2	8	9	2	204	0	0	1	93	0	3	55	1	99	2	0
1503 Grandville Precinct 3	10	11	3	291	0	0	3	151	2	0	69	2	100	12	0
1504 Grandville Precinct 4	13	9	3	252	2	0	0	236	0	0	89	0	132	20	1
1505 Grandville Precinct 5	5	16	2	293	0	0	1	185	0	1	80	0	125	12	0
1506 Grandville Precinct 6	0	13	3	239	2	0	0	169	2	0	62	1	99	13	1
1601 Grattan Township Pct 1	7	5	3	147	0	0	0	83	0	1	37	1	140	11	0
1602 Grattan Township Pct 2	2	7	0	141	2	0	2	100	1	0	45	1	125	7	0
1701 Kentwood Ward 1 Pct 1	4	7	1	105	1	2	1	60	0	2	45	0	94	9	1
1702 Kentwood Ward 1 Pct 2	0	7	1	210	0	0	1	141	0	2	61	1	135	11	0
1703 Kentwood Ward 1 Pct 3	2	10	0	129	1	0	1	87	0	2	32	0	77	5	1
1704 Kentwood Ward 1 Pct 4	2	5	0	54	0	0	2	21	0	0	14	0	55	4	0
1705 Kentwood Ward 1 Pct 5	1	6	0	83	0	0	2	31	0	0	18	0	47	0	0
1706 Kentwood Ward 1 Pct 6	1	8	2	104	1	0	1	58	0	0	41	1	96	17	1
1707 Kentwood Ward 1 Pct 7	3	12	1	118	0	0	0	58	0	1	33	0	74	2	0
1708 Kentwood Ward 1 Pct 8	6	14	0	226	0	0	1	159	0	0	81	1	147	5	0
1709 Kentwood Ward 1 Pct 9	5	10	0	102	0	0	2	66	1	1	28	0	82	5	1
1710 Kentwood Ward 2 Pct 10	1	6	0	193	0	0	1	145	0	0	64	1	127	11	0
1711 Kentwood Ward 2 Pct 11	4	10	2	213	1	0	1	200	0	3	103	0	134	5	0
1712 Kentwood Ward 2 Pct 12	2	6	1	140	1	1	0	74	0	1	47	0	91	6	0
1713 Kentwood Ward 2 Pct 13	9	26	3	131	3	1	1	125	1	1	98	0	71	23	0
1714 Kentwood Ward 2 Pct 14	6	13	1	163	0	0	2	123	0	0	51	0	103	11	0
1715 Kentwood Ward 2 Pct 15	6	6	0	97	0	0	0	63	0	0	40	0	43	6	0
1716 Kentwood Ward 2 Pct 16	5	11	2	184	1	0	2	253	0	1	108	1	140	13	0
1801 Lowell Precinct 1	1	9	1	114	1	0	0	66	0	3	24	1	80	5	0
1802 Lowell Precinct 2	5	11	0	94	0	0	1	47	0	0	28	0	71	12	0
1901 Lowell Township Pct 1	3	13	4	285	0	0	2	164	0	4	78	1	174	9	0
1902 Lowell Township Pct 2	6	9	2	173	0	0	0	101	0	3	65	1	118	6	1
2001 Nelson Township Pct 1	1	5	0	142	0	0	0	50	1	0	23	0	112	1	0
2002 Nelson Township Pct 2	3	10	0	159	1	0	2	37	0	0	36	0	97	3	0
2003 Nelson Township Pct 3	0	2	0	35	0	0	0	11	0	0	4	0	17	1	0
2101 Oakfield Township Pct 1	4	4	0	146	2	0	1	69	0	1	44	1	118	5	0
2102 Oakfield Township Pct 2	0	2	3	173	0	0	2	65	0	2	22	0	137	5	1
2103 Oakfield Township Pct 3	0	2	1	115	0	0	0	56	0	1	17	0	74	6	0
2201 Plainfield Twp Pct 1	2	12	4	288	0	0	1	182	0	2	87	1	204	11	0
2202 Plainfield Twp Pct 2	8	15	0	187	0	0	1	112	0	2	58	0	128	7	0
2203 Plainfield Twp Pct 3	0	4	1	142	0	0	1	75	0	0	49	0	112	13	1
2204 Plainfield Twp Pct 4	3	4	0	157	1	1	0	134	0	4	68	1	126	14	1

OFFICIAL RESULTS

RUN DATE:03/15/16 09:01 AM

PRESIDENTIAL PRIMARY
MARCH 8, 2016
KENT COUNTY, MICHIGAN
Republican

OFFICIAL RESULTS

REPORT-EL52

PAGE 0010

PRESIDENT OF THE UNITED STATES

VOTES PERCENT

VOTES PERCENT

Vote for not more than 1

01 = Jeb Bush	853	.85		
02 = Ben Carson	1,855	1.85	09 = George Pataki	46 .05
03 = Chris Christie	211	.21	10 = Rand Paul	253 .25
04 = Ted Cruz	35,233	35.07	11 = Marco Rubio	11,572 11.52
05 = Carly Fiorina	102	.10	12 = Rick Santorum	90 .09
06 = Lindsey Graham	25	.02	13 = Donald J. Trump	22,798 22.69
07 = Mike Huckabee	210	.21	14 = Uncommitted	1,560 1.55
08 = John R. Kasich	25,599	25.48	15 = Write-In	51 .05

(CONTINUED FROM PREVIOUS PAGE)

	01	02	03	04	05	06	07	08	09	10	11	12	13	14	15
2205 Plainfield Twp Pct 5	3	13	0	162	0	0	1	106	1	0	66	0	143	14	0
2206 Plainfield Twp Pct 6	6	15	0	275	3	0	1	158	0	5	104	1	176	28	0
2207 Plainfield Twp Pct 7	9	10	1	252	0	1	0	214	0	1	113	1	159	13	0
2208 Plainfield Twp Pct 8	6	20	0	247	0	0	1	173	0	6	86	2	176	11	1
2209 Plainfield Twp Pct 9	9	12	3	229	1	0	4	121	0	0	56	1	144	6	0
2210 Plainfield Twp Pct 10	1	10	2	215	0	0	2	108	0	1	63	0	134	10	0
2211 Plainfield Twp Pct 11	3	9	2	232	2	0	3	177	0	1	80	1	121	10	1
2301 Rockford Precinct 1	6	10	1	161	0	0	3	97	0	0	52	0	109	16	2
2302 Rockford Precinct 2	2	10	0	202	0	0	0	168	0	3	71	0	175	8	1
2401 Solon Township Pct 1	6	9	3	163	1	0	0	82	0	0	32	0	160	9	0
2402 Solon Township Pct 2	4	10	1	268	0	0	2	98	1	1	48	2	187	6	0
2501 Sparta Township Pct 1	9	12	0	222	1	0	7	101	0	1	59	0	165	20	0
2502 Sparta Township Pct 2	5	15	1	136	0	0	2	50	0	0	29	0	100	6	0
2503 Sparta Township Pct 3	4	9	1	166	0	0	1	85	0	0	53	1	139	6	1
2601 Spencer Township Pct 1	9	11	0	268	0	1	2	98	0	1	65	0	245	1	0
2701 Tyrone Township Pct 1	2	8	1	199	2	0	0	68	0	1	36	1	114	9	0
2702 Tyrone Township Pct 2	4	4	3	149	1	0	1	58	1	0	23	0	88	5	0
2801 Vergennes Township Pct 1	3	8	1	241	0	0	4	140	0	1	48	0	156	5	0
2802 Vergennes Township Pct 2	1	6	0	182	0	1	1	104	0	1	35	0	112	1	0
2911 Walker Ward 1 Pct 1	6	4	0	97	0	0	0	53	0	0	32	0	62	8	1
2912 Walker Ward 1 Pct 2	5	6	1	151	2	0	1	83	0	1	51	0	127	14	0
2913 Walker Ward 1 Pct 3	6	10	0	155	1	0	1	102	0	3	54	0	147	9	0
2924 Walker Ward 2 Pct 4	7	10	0	221	1	0	3	122	0	2	75	0	174	31	1
2925 Walker Ward 2 Pct 5	4	12	1	205	0	0	1	140	0	2	67	0	126	8	0
2926 Walker Ward 2 Pct 6	6	15	2	119	1	0	2	87	0	0	52	1	128	13	0
2937 Walker Ward 3 Pct 7	3	8	2	160	0	0	0	116	0	1	42	0	131	13	0
2938 Walker Ward 3 Pct 8	4	12	0	290	0	1	0	79	1	0	52	1	128	9	0
2939 Walker Ward 3 Pct 9	1	4	0	190	0	0	2	117	0	0	52	0	132	3	0
3101 Wyoming Ward 1 Pct 1	1	8	0	75	0	0	1	33	0	0	23	0	65	0	0
3102 Wyoming Ward 1 Pct 2	2	4	1	37	0	0	0	13	0	1	11	1	27	0	0
3103 Wyoming Ward 1 Pct 3	2	2	0	88	0	0	1	38	1	1	10	0	80	2	0
3104 Wyoming Ward 1 Pct 4	4	6	0	148	1	0	1	65	0	0	26	0	93	5	0
3105 Wyoming Ward 1 Pct 5	2	8	1	91	0	0	0	57	0	0	35	0	87	2	0
3106 Wyoming Ward 1 Pct 6	0	4	0	62	0	0	1	38	0	0	11	0	65	5	1
3107 Wyoming Ward 1 Pct 7	5	8	0	166	1	0	1	94	1	2	48	1	110	5	0
3108 Wyoming Ward 1 Pct 8	1	4	0	77	0	0	0	19	0	0	12	0	65	3	0
3109 Wyoming Ward 1 Pct 9	0	5	0	99	0	0	1	34	0	1	25	0	69	5	1
3210 Wyoming Ward 2 Pct 10	1	4	0	53	0	0	0	42	0	0	19	0	44	3	0
3211 Wyoming Ward 2 Pct 11	2	5	0	39	0	0	0	25	0	2	12	0	24	0	0
3212 Wyoming Ward 2 Pct 12	3	4	0	44	1	0	1	17	0	0	8	0	42	3	0
3213 Wyoming Ward 2 Pct 13	3	9	0	112	0	0	0	56	0	1	28	1	74	2	0
3214 Wyoming Ward 2 Pct 14	3	6	0	136	0	0	0	40	0	0	24	1	52	2	1
3215 Wyoming Ward 2 Pct 15	1	4	1	82	0	0	0	48	0	0	17	1	42	4	1
3216 Wyoming Ward 2 Pct 16	0	6	0	120	0	0	1	41	0	2	35	0	63	6	0
3217 Wyoming Ward 2 Pct 17	1	5	0	65	0	0	0	44	0	2	20	0	39	4	0
3218 Wyoming Ward 2 Pct 18	0	2	0	81	0	1	1	35	0	2	23	1	63	5	0
3219 Wyoming Ward 2 Pct 19	3	2	0	112	1	0	4	53	0	0	20	0	79	3	0
3220 Wyoming Ward 2 Pct 20	2	9	0	97	0	0	2	58	0	0	33	1	96	5	0

OFFICIAL RESULTS

RUN DATE:03/15/16 09:01 AM

PRESIDENTIAL PRIMARY

MARCH 8, 2016

KENT COUNTY, MICHIGAN
Republican

OFFICIAL RESULTS

REPORT-EL52

PAGE 0011

PRESIDENT OF THE UNITED STATES

VOTES PERCENT

VOTES PERCENT

Vote for not more than 1

01 = Jeb Bush	853	.85
02 = Ben Carson	1,855	1.85
03 = Chris Christie	211	.21
04 = Ted Cruz	35,233	35.07
05 = Carly Fiorina	102	.10
06 = Lindsey Graham	25	.02
07 = Mike Huckabee	210	.21
08 = John R. Kasich	25,599	25.48

09 = George Pataki	46	.05
10 = Rand Paul	253	.25
11 = Marco Rubio	11,572	11.52
12 = Rick Santorum	90	.09
13 = Donald J. Trump	22,798	22.69
14 = Uncommitted	1,560	1.55
15 = Write-In	51	.05

(CONTINUED FROM PREVIOUS PAGE)

	01	02	03	04	05	06	07	08	09	10	11	12	13	14	15
3321 Wyoming Ward 3 Pct 21	1	7	0	190	0	0	1	98	1	1	44	0	133	6	0
3322 Wyoming Ward 3 Pct 22	3	8	0	115	0	0	1	58	1	1	38	1	49	7	0
3323 Wyoming Ward 3 Pct 23	0	4	0	133	0	0	2	76	0	2	48	1	84	6	0
3324 Wyoming Ward 3 Pct 24	0	7	1	159	0	0	0	89	0	3	41	0	114	8	1
3325 Wyoming Ward 3 Pct 25	12	6	1	181	0	0	0	144	0	4	59	0	106	4	1
3326 Wyoming Ward 3 Pct 26	2	4	0	121	1	0	0	93	1	2	55	0	65	1	0
3327 Wyoming Ward 3 Pct 27	0	2	0	112	0	0	0	76	0	1	33	0	57	4	0
3328 Wyoming Ward 3 Pct 28	5	6	0	234	0	1	3	152	0	0	75	0	106	6	1
3329 Wyoming Ward 3 Pct 29	4	0	3	178	0	0	0	97	0	0	42	0	99	8	0
3330 Wyoming Ward 3 Pct 30	0	9	3	252	0	0	0	138	0	2	75	1	114	9	0

OFFICIAL RESULTS

RUN DATE:03/15/16 09:01 AM

PRESIDENTIAL PRIMARY
MARCH 8, 2016
KENT COUNTY, MICHIGAN
Democratic

OFFICIAL RESULTS

REPORT-EL52

PAGE 0012

PRESIDENT OF THE UNITED STATES

VOTES PERCENT

VOTES PERCENT

Vote for not more than 1

01 = Hillary Clinton

02 = Roque Rocky De La Fuente

03 = Martin J. O'Malley

26,032 36.85

44 .06

113 .16

04 = Bernie Sanders

05 = Uncommitted

06 = Write-In

43,444 61.49

985 1.39

31 .04

	01	02	03	04	05	06
0101 Ada Township Pct 1	52	0	0	102	5	0
0102 Ada Township Pct 2	114	0	1	159	6	0
0103 Ada Township Pct 3	76	0	1	72	3	0
0104 Ada Township Pct 4	43	0	1	74	0	0
0105 Ada Township Pct 5	90	0	0	109	1	0
0106 Ada Township Pct 6	38	0	0	64	1	0
0107 Ada Township Pct 7	52	0	1	102	2	1
0108 Ada Township Pct 8	42	0	0	99	0	0
0201 Algoma Township Pct 1	34	0	0	82	8	0
0202 Algoma Township Pct 2	52	0	0	79	6	0
0203 Algoma Township Pct 3	58	0	1	108	9	0
0204 Algoma Township Pct 4	57	0	0	147	3	0
0205 Algoma Township Pct 5	53	0	0	132	3	0
0301 Alpine Township Pct 1	64	0	0	85	1	0
0302 Alpine Township Pct 2	79	0	1	141	7	0
0303 Alpine Township Pct 3	108	0	0	259	9	0
0304 Alpine Township Pct 4	76	0	0	155	6	0
0305 Alpine Township Pct 5	48	0	0	78	3	0
0306 Alpine Township Pct 6	69	0	1	188	0	0
0401 Bowne Township Pct 1	41	0	0	146	1	0
0501 Byron Township Pct 1	60	0	0	105	1	0
0502 Byron Township Pct 2	95	0	0	116	5	0
0503 Byron Township Pct 3	73	0	2	144	3	0
0504 Byron Township Pct 4 - 2	1	0	0	5	0	0
0505 Byron Township Pct 4 - 3	49	0	0	85	1	0
0506 Byron Township Pct 5	37	0	0	72	1	0
0507 Byron Township Pct 6	44	0	1	78	4	0
0508 Byron Township Pct 7	65	0	0	108	4	0
0509 Byron Township Pct 8	109	0	4	157	12	0
0601 Caledonia Township Pct 1	35	1	0	90	4	0
0602 Caledonia Township Pct 2	86	0	1	175	5	0
0603 Caledonia Township Pct 3	96	0	2	166	5	0
0604 Caledonia Township Pct 4	53	0	1	95	0	0
0605 Caledonia Township Pct 5	72	0	1	101	8	0
0701 Cannon Township Pct 1	45	1	1	182	0	0
0702 Cannon Township Pct 2	66	0	2	162	4	0
0703 Cannon Township Pct 3	66	0	0	137	1	0
0704 Cannon Township Pct 4	95	0	0	153	8	0
0705 Cannon Township Pct 5	69	0	1	115	2	0
0706 Cannon Township Pct 6	49	0	0	151	3	0
0801 Cascade Township Pct 1	65	1	0	73	2	0
0802 Cascade Township Pct 2	105	0	0	145	3	0
0803 Cascade Township Pct 3	154	0	0	167	4	0
0804 Cascade Township Pct 4	176	1	1	174	2	0
0805 Cascade Township Pct 5	55	0	0	85	0	0
0806 Cascade Township Pct 6	93	0	0	132	0	0
0807 Cascade Township Pct 7	93	0	0	138	0	1
0808 Cascade Township Pct 8	93	0	0	95	1	0
0901 Cedar Springs Precinct 1	70	0	1	157	8	0
1001 Courtland Township Pct 1	84	0	2	143	2	0
1002 Courtland Township Pct 2	61	0	0	134	5	0
1003 Courtland Township Pct 3	66	0	0	145	5	0
1111 EGR Ward 1 Pct 1	165	1	0	205	1	0

01

02

03

04

05

06

0101 Ada Township Pct 1 52 0 0 102 5 0

0102 Ada Township Pct 2 114 0 1 159 6 0

0103 Ada Township Pct 3 76 0 1 72 3 0

0104 Ada Township Pct 4 43 0 1 74 0 0

0105 Ada Township Pct 5 90 0 0 109 1 0

0106 Ada Township Pct 6 38 0 0 64 1 0

0107 Ada Township Pct 7 52 0 1 102 2 1

0108 Ada Township Pct 8 42 0 0 99 0 0

0201 Algoma Township Pct 1 34 0 0 82 8 0

0202 Algoma Township Pct 2 52 0 0 79 6 0

0203 Algoma Township Pct 3 58 0 1 108 9 0

0204 Algoma Township Pct 4 57 0 0 147 3 0

0205 Algoma Township Pct 5 53 0 0 132 3 0

0301 Alpine Township Pct 1 64 0 0 85 1 0

0302 Alpine Township Pct 2 79 0 1 141 7 0

0303 Alpine Township Pct 3 108 0 0 259 9 0

0304 Alpine Township Pct 4 76 0 0 155 6 0

0305 Alpine Township Pct 5 48 0 0 78 3 0

0306 Alpine Township Pct 6 69 0 1 188 0 0

0401 Bowne Township Pct 1 41 0 0 146 1 0

0501 Byron Township Pct 1 60 0 0 105 1 0

0502 Byron Township Pct 2 95 0 0 116 5 0

0503 Byron Township Pct 3 73 0 2 144 3 0

0504 Byron Township Pct 4 - 2 1 0 0 5 0 0

0505 Byron Township Pct 4 - 3 49 0 0 85 1 0

0506 Byron Township Pct 5 37 0 0 72 1 0

0507 Byron Township Pct 6 44 0 1 78 4 0

0508 Byron Township Pct 7 65 0 0 108 4 0

0509 Byron Township Pct 8 109 0 4 157 12 0

0601 Caledonia Township Pct 1 35 1 0 90 4 0

0602 Caledonia Township Pct 2 86 0 1 175 5 0

0603 Caledonia Township Pct 3 96 0 2 166 5 0

0604 Caledonia Township Pct 4 53 0 1 95 0 0

0605 Caledonia Township Pct 5 72 0 1 101 8 0

0701 Cannon Township Pct 1 45 1 1 182 0 0

0702 Cannon Township Pct 2 66 0 2 162 4 0

0703 Cannon Township Pct 3 66 0 0 137 1 0

0704 Cannon Township Pct 4 95 0 0 153 8 0

0705 Cannon Township Pct 5 69 0 1 115 2 0

0706 Cannon Township Pct 6 49 0 0 151 3 0

0801 Cascade Township Pct 1 65 1 0 73 2 0

0802 Cascade Township Pct 2 105 0 0 145 3 0

0803 Cascade Township Pct 3 154 0 0 167 4 0

0804 Cascade Township Pct 4 176 1 1 174 2 0

0805 Cascade Township Pct 5 55 0 0 85 0 0

0806 Cascade Township Pct 6 93 0 0 132 0 0

0807 Cascade Township Pct 7 93 0 0 138 0 1

0808 Cascade Township Pct 8 93 0 0 95 1 0

0901 Cedar Springs Precinct 1 70 0 1 157 8 0

1001 Courtland Township Pct 1 84 0 2 143 2 0

1002 Courtland Township Pct 2 61 0 0 134 5 0

1003 Courtland Township Pct 3 66 0 0 145 5 0

1111 EGR Ward 1 Pct 1 165 1 0 205 1 0

OFFICIAL RESULTS

RUN DATE:03/15/16 09:01 AM

PRESIDENTIAL PRIMARY
MARCH 8, 2016
KENT COUNTY, MICHIGAN
Democratic

OFFICIAL RESULTS

REPORT-EL52 PAGE 0013

PRESIDENT OF THE UNITED STATES

Vote for not more than 1

01 = Hillary Clinton

02 = Roque Rocky De La Fuente

03 = Martin J. O'Malley

VOTES PERCENT

26.032 36.85 04 = Bernie Sanders

44 .06 05 = Uncommitted

113 .16 06 = Write-In

VOTES PERCENT

43,444 61.49

985 1.39

31 .04

(CONTINUED FROM PREVIOUS PAGE)

	01	02	03	04	05	06
1112 EGR Ward 1 Pct 2	146	1	0	175	4	0
1123 EGR Ward 2 Pct 3	159	0	0	152	2	0
1124 EGR Ward 2 Pct 4	155	0	0	177	4	0
1135 EGR Ward 3 Pct 5	161	0	0	176	1	0
1136 EGR Ward 3 Pct 6	198	0	0	218	2	0
1201 Gaines Township Pct 1	52	0	1	94	1	0
1202 Gaines Township Pct 2	99	0	0	85	3	0
1203 Gaines Township Pct 3	65	1	1	146	1	0
1204 Gaines Township Pct 4	134	0	0	183	2	0
1205 Gaines Township Pct 5	112	1	1	189	1	1
1206 Gaines Township Pct 6	53	0	1	92	2	0
1207 Gaines Township Pct 7	71	0	0	151	0	0
1208 Gaines Township Pct 8	68	1	1	141	6	0
1209 Gaines Township Pct 9	120	0	1	118	1	0
1301 Grand Rapids W1 P1	92	0	0	336	0	1
1302 Grand Rapids W1 P2	66	0	0	140	2	0
1303 Grand Rapids W1 P3	184	0	1	253	8	0
1304 Grand Rapids W1 P4	200	0	0	263	3	0
1305 Grand Rapids W1 P5	65	0	1	257	2	0
1306 Grand Rapids W1 P6	164	0	0	243	12	0
1307 Grand Rapids W1 P7	60	0	0	115	3	1
1308 Grand Rapids W1 P8	104	0	0	237	2	0
1309 Grand Rapids W1 P9	97	0	1	217	3	0
1310 Grand Rapids W1 P10	125	1	1	263	8	0
1311 Grand Rapids W1 P11	65	0	0	135	1	0
1312 Grand Rapids W1 P12	84	0	1	199	5	0
1313 Grand Rapids W1 P13	82	0	0	203	0	0
1314 Grand Rapids W1 P14	77	1	1	333	6	0
1315 Grand Rapids W1 P15	115	1	0	135	3	0
1316 Grand Rapids W1 P16	130	0	0	139	2	0
1317 Grand Rapids W1 P17	132	1	1	291	5	0
1318 Grand Rapids W1 P18	88	0	0	70	2	0
1319 Grand Rapids W1 P19	93	0	1	266	9	0
1320 Grand Rapids W1 P20	178	0	0	281	13	0
1321 Grand Rapids W1 P21	104	0	0	184	10	0
1322 Grand Rapids W1 P22	43	0	0	51	0	0
1323 Grand Rapids W1 P23	106	0	0	177	12	0
1324 Grand Rapids W1 P24	126	1	1	95	2	0
1325 Grand Rapids W2 P25	72	1	0	348	2	0
1326 Grand Rapids W2 P26	93	0	0	272	4	0
1327 Grand Rapids W2 P27	98	0	0	249	10	0
1328 Grand Rapids W2 P28	112	0	1	350	0	1
1329 Grand Rapids W2 P29	74	0	2	231	3	0
1330 Grand Rapids W2 P30	166	0	0	355	2	0
1331 Grand Rapids W2 P31	102	0	1	384	7	0
1332 Grand Rapids W2 P32	86	0	1	203	2	0
1333 Grand Rapids W2 P33	92	0	1	279	4	0
1334 Grand Rapids W2 P34	242	2	1	248	4	0
1335 Grand Rapids W2 P35	165	0	0	284	5	1
1336 Grand Rapids W2 P36	67	0	0	136	3	0
1337 Grand Rapids W2 P37	144	0	0	430	7	0
1338 Grand Rapids W2 P38	127	0	0	375	0	0
1339 Grand Rapids W2 P39	80	0	0	237	0	0

OFFICIAL RESULTS

RUN DATE:03/15/16 09:01 AM

PRESIDENTIAL PRIMARY
MARCH 8, 2016
KENT COUNTY, MICHIGAN
Democratic

OFFICIAL RESULTS

REPORT-EL52

PAGE 0014

PRESIDENT OF THE UNITED STATES

Vote for not more than 1

01 = Hillary Clinton

02 = Roque Rocky De La Fuente

03 = Martin J. O'Malley

VOTES PERCENT

26,032 36.85 04 = Bernie Sanders

44 .06 05 = Uncommitted

113 .16 06 = Write-In

VOTES PERCENT

43,444 61.49

985 1.39

31 .04

(CONTINUED FROM PREVIOUS PAGE)

	01	02	03	04	05	06
1340 Grand Rapids W2 P40	181	0	0	471	3	0
1341 Grand Rapids W2 P41	141	0	0	310	7	0
1342 Grand Rapids W2 P42	141	0	0	358	5	0
1343 Grand Rapids W2 P43	108	0	1	224	8	0
1344 Grand Rapids W2 P44	141	0	1	209	17	0
1345 Grand Rapids W2 P45	191	0	1	222	11	0
1346 Grand Rapids W2 P46	189	0	0	194	5	0
1347 Grand Rapids W2 P47	209	0	0	222	8	0
1348 Grand Rapids W2 P48	79	0	0	313	0	0
1349 Grand Rapids W2 P49	143	0	0	420	1	0
1350 Grand Rapids W2 P50	197	0	0	577	1	0
1351 Grand Rapids W3 P51	167	0	0	145	3	0
1352 Grand Rapids W3 P52	88	0	0	200	1	0
1353 Grand Rapids W3 P53	163	1	0	221	4	0
1354 Grand Rapids W3 P54	135	0	0	128	2	0
1355 Grand Rapids W3 P55	191	3	0	254	0	0
1356 Grand Rapids W3 P56	180	1	1	211	5	0
1357 Grand Rapids W3 P57	146	0	0	119	2	0
1358 Grand Rapids W3 P58	138	0	0	147	4	0
1359 Grand Rapids W3 P59	219	0	0	342	4	0
1360 Grand Rapids W3 P60	268	1	0	449	4	0
1361 Grand Rapids W3 P61	124	0	1	183	1	0
1362 Grand Rapids W3 P62	226	0	0	172	2	0
1363 Grand Rapids W3 P63	203	0	0	161	0	0
1364 Grand Rapids W3 P64	134	0	1	184	4	0
1365 Grand Rapids W3 P65	166	0	1	135	5	0
1366 Grand Rapids W3 P66	245	0	1	136	0	0
1367 Grand Rapids W3 P67	298	0	2	169	6	0
1368 Grand Rapids W3 P68	217	0	0	273	0	0
1369 Grand Rapids W3 P69	142	0	1	114	3	0
1370 Grand Rapids W3 P70	179	0	0	105	2	0
1371 Grand Rapids W3 P71	179	0	1	237	3	0
1372 Grand Rapids W3 P72	82	0	0	155	3	0
1373 Grand Rapids W3 P73	110	0	0	175	1	0
1374 Grand Rapids W3 P74	128	0	0	162	3	0
1375 Grand Rapids W3 P75	156	0	1	140	2	2
1376 Grand Rapids W3 P76	144	0	0	196	4	0
1377 Grand Rapids W3 P77	146	0	1	176	8	0
1401 Grand Rapids Twp Pct 1	89	0	0	80	2	0
1402 Grand Rapids Twp Pct 2	122	0	0	165	4	0
1403 Grand Rapids Twp Pct 3	161	0	1	126	6	2
1404 Grand Rapids Twp Pct 4	50	0	2	74	1	0
1405 Grand Rapids Twp Pct 5	80	0	1	137	1	0
1406 Grand Rapids Twp Pct 6	116	0	0	155	0	0
1407 Grand Rapids Twp Pct 7	41	0	0	132	3	0
1408 Grand Rapids Twp Pct 8	97	0	0	127	1	0
1409 Grand Rapids Twp Pct 9	120	0	0	124	1	0
1501 Grandville Precinct 1	65	0	0	148	13	0
1502 Grandville Precinct 2	78	4	1	169	4	0
1503 Grandville Precinct 3	69	0	1	171	6	0
1504 Grandville Precinct 4	89	0	0	178	7	0
1505 Grandville Precinct 5	82	0	0	165	6	0
1506 Grandville Precinct 6	63	1	0	158	7	0

OFFICIAL RESULTS

RUN DATE:03/15/16 09:01 AM

PRESIDENTIAL PRIMARY
MARCH 8, 2016
KENT COUNTY, MICHIGAN
Democratic

OFFICIAL RESULTS

REPORT-EL52

PAGE 0015

PRESIDENT OF THE UNITED STATES

Vote for not more than 1

01 = Hillary Clinton
02 = Roque Rocky De La Fuente
03 = Martin J. O'Malley

VOTES PERCENT

26.032 36.85 04 = Bernie Sanders
44 .06 05 = Uncommitted
113 .16 06 = Write-In

VOTES PERCENT

43.444 61.49
985 1.39
31 .04

(CONTINUED FROM PREVIOUS PAGE)

	01	02	03	04	05	06
1601 Grattan Township Pct 1	57	0	0	100	0	0
1602 Grattan Township Pct 2	63	0	0	135	4	0
1701 Kentwood Ward 1 Pct 1	160	0	0	149	2	2
1702 Kentwood Ward 1 Pct 2	198	0	1	252	6	1
1703 Kentwood Ward 1 Pct 3	98	0	0	138	2	0
1704 Kentwood Ward 1 Pct 4	74	0	2	106	1	0
1705 Kentwood Ward 1 Pct 5	58	0	0	96	4	1
1706 Kentwood Ward 1 Pct 6	116	0	0	150	11	0
1707 Kentwood Ward 1 Pct 7	119	0	0	215	3	0
1708 Kentwood Ward 1 Pct 8	166	0	3	200	2	2
1709 Kentwood Ward 1 Pct 9	154	0	0	206	3	0
1710 Kentwood Ward 2 Pct 10	220	0	2	251	2	0
1711 Kentwood Ward 2 Pct 11	195	2	0	223	6	0
1712 Kentwood Ward 2 Pct 12	254	0	0	262	1	0
1713 Kentwood Ward 2 Pct 13	126	0	2	132	8	0
1714 Kentwood Ward 2 Pct 14	200	0	0	314	7	0
1715 Kentwood Ward 2 Pct 15	188	0	0	201	1	1
1716 Kentwood Ward 2 Pct 16	167	0	1	252	6	0
1801 Lowell Precinct 1	76	0	0	174	5	0
1802 Lowell Precinct 2	52	0	0	113	6	0
1901 Lowell Township Pct 1	102	0	0	202	6	0
1902 Lowell Township Pct 2	87	0	1	210	6	0
2001 Nelson Township Pct 1	68	0	0	118	1	0
2002 Nelson Township Pct 2	56	0	1	77	1	0
2003 Nelson Township Pct 3	14	0	1	19	0	0
2101 Oakfield Township Pct 1	61	0	1	123	1	0
2102 Oakfield Township Pct 2	54	0	3	106	2	0
2103 Oakfield Township Pct 3	53	0	0	92	4	0
2201 Plainfield Twp Pct 1	116	0	0	229	11	0
2202 Plainfield Twp Pct 2	86	0	1	169	5	1
2203 Plainfield Twp Pct 3	106	0	1	227	7	1
2204 Plainfield Twp Pct 4	118	1	0	233	11	0
2205 Plainfield Twp Pct 5	118	0	2	236	11	0
2206 Plainfield Twp Pct 6	123	2	0	207	8	3
2207 Plainfield Twp Pct 7	125	0	2	194	5	0
2208 Plainfield Twp Pct 8	170	0	0	315	9	0
2209 Plainfield Twp Pct 9	93	1	1	201	8	0
2210 Plainfield Twp Pct 10	97	0	0	166	3	0
2211 Plainfield Twp Pct 11	96	0	1	152	8	0
2301 Rockford Precinct 1	121	0	0	211	9	0
2302 Rockford Precinct 2	129	0	1	261	4	0
2401 Solon Township Pct 1	57	0	0	101	4	0
2402 Solon Township Pct 2	80	2	1	145	5	0
2501 Sparta Township Pct 1	110	0	0	277	21	0
2502 Sparta Township Pct 2	61	2	1	89	2	0
2503 Sparta Township Pct 3	71	0	0	120	9	1
2601 Spencer Township Pct 1	127	0	0	207	9	0
2701 Tyrone Township Pct 1	75	0	0	113	0	0
2702 Tyrone Township Pct 2	37	0	0	83	4	0
2801 Vergennes Township Pct 1	49	0	0	133	2	0
2802 Vergennes Township Pct 2	62	0	0	142	4	0
2911 Walker Ward 1 Pct 1	83	0	0	250	3	0
2912 Walker Ward 1 Pct 2	103	0	1	185	12	0

OFFICIAL RESULTS

RUN DATE:03/15/16 09:01 AM

PRESIDENTIAL PRIMARY
MARCH 8, 2016
KENT COUNTY, MICHIGAN
Democratic

OFFICIAL RESULTS

REPORT-EL52 PAGE 0016

	VOTES	PERCENT		VOTES	PERCENT
PRESIDENT OF THE UNITED STATES					
Vote for not more than 1					
01 = Hillary Clinton	26,032	36.85	04 = Bernie Sanders	43,444	61.49
02 = Roque Rocky De La Fuente	44	.06	05 = Uncommitted	985	1.39
03 = Martin J. O'Malley	113	.16	06 = Write-In	31	.04

(CONTINUED FROM PREVIOUS PAGE)

	01	02	03	04	05	06
2913 Walker Ward 1 Pct 3	122	0	0	223	7	0
2924 Walker Ward 2 Pct 4	101	0	0	175	3	0
2925 Walker Ward 2 Pct 5	116	0	3	187	7	0
2926 Walker Ward 2 Pct 6	111	0	0	147	10	0
2937 Walker Ward 3 Pct 7	97	0	0	204	4	0
2938 Walker Ward 3 Pct 8	73	0	0	140	4	1
2939 Walker Ward 3 Pct 9	107	0	0	230	5	1
3101 Wyoming Ward 1 Pct 1	79	0	0	168	4	0
3102 Wyoming Ward 1 Pct 2	65	1	0	69	0	1
3103 Wyoming Ward 1 Pct 3	99	0	0	176	4	0
3104 Wyoming Ward 1 Pct 4	105	0	0	186	3	0
3105 Wyoming Ward 1 Pct 5	110	1	2	164	3	1
3106 Wyoming Ward 1 Pct 6	66	0	0	129	3	0
3107 Wyoming Ward 1 Pct 7	73	0	2	154	6	0
3108 Wyoming Ward 1 Pct 8	48	0	0	112	2	0
3109 Wyoming Ward 1 Pct 9	103	1	0	196	4	0
3210 Wyoming Ward 2 Pct 10	67	0	0	120	1	0
3211 Wyoming Ward 2 Pct 11	47	0	1	129	0	0
3212 Wyoming Ward 2 Pct 12	71	0	0	108	3	0
3213 Wyoming Ward 2 Pct 13	67	1	0	146	5	1
3214 Wyoming Ward 2 Pct 14	37	0	1	105	3	0
3215 Wyoming Ward 2 Pct 15	54	1	1	95	6	0
3216 Wyoming Ward 2 Pct 16	63	0	1	108	0	0
3217 Wyoming Ward 2 Pct 17	81	0	0	170	2	0
3218 Wyoming Ward 2 Pct 18	74	0	0	101	1	0
3219 Wyoming Ward 2 Pct 19	124	0	0	202	6	0
3220 Wyoming Ward 2 Pct 20	119	0	0	160	6	0
3321 Wyoming Ward 3 Pct 21	123	0	1	176	4	1
3322 Wyoming Ward 3 Pct 22	108	0	0	103	6	1
3323 Wyoming Ward 3 Pct 23	89	1	0	254	4	0
3324 Wyoming Ward 3 Pct 24	91	0	2	229	1	0
3325 Wyoming Ward 3 Pct 25	63	0	0	119	1	0
3326 Wyoming Ward 3 Pct 26	66	0	0	119	2	0
3327 Wyoming Ward 3 Pct 27	58	0	0	82	1	0
3328 Wyoming Ward 3 Pct 28	79	0	0	146	7	0
3329 Wyoming Ward 3 Pct 29	72	0	0	104	0	0
3330 Wyoming Ward 3 Pct 30	55	0	0	96	4	0

OFFICIAL RESULTS

RUN DATE:03/15/16 09:01 AM

PRESIDENTIAL PRIMARY
MARCH 8, 2016
KENT COUNTY, MICHIGAN
Nonpartisan

OFFICIAL RESULTS

REPORT-EL52 PAGE 0017

STATE REPRESENTATIVE 75TH DISTRICT

Vote for not more than 1

01 = Blake Edmonds

02 = David LaGrand

VOTES PERCENT

VOTES PERCENT

3,964 22.34

13,601 76.66

03 = WRITE-IN

177 1.00

	01	02	03
1301 Grand Rapids W1 P1	144	429	10
1302 Grand Rapids W1 P2	57	195	3
1304 Grand Rapids W1 P4	173	541	5
1305 Grand Rapids W1 P5	102	329	4
1308 Grand Rapids W1 P8	229	391	4
1309 Grand Rapids W1 P9	98	309	3
1310 Grand Rapids W1 P10	204	420	3
1312 Grand Rapids W1 P12	97	276	5
1313 Grand Rapids W1 P13	157	261	6
1315 Grand Rapids W1 P15	38	246	2
1316 Grand Rapids W1 P16	55	250	2
1317 Grand Rapids W1 P17	225	416	9
1318 Grand Rapids W1 P18	18	149	2
1322 Grand Rapids W1 P22	13	93	3
1324 Grand Rapids W1 P24	29	201	2
1325 Grand Rapids W2 P25	71	407	7
1327 Grand Rapids W2 P27	135	377	4
1329 Grand Rapids W2 P29	108	297	3
1330 Grand Rapids W2 P30	230	564	5
1332 Grand Rapids W2 P32	99	283	3
1334 Grand Rapids W2 P34	228	502	6
1336 Grand Rapids W2 P36	98	209	1
1338 Grand Rapids W2 P38	218	494	10
1339 Grand Rapids W2 P39	58	323	4
1348 Grand Rapids W2 P48	96	398	4
1349 Grand Rapids W2 P49	121	547	6
1350 Grand Rapids W2 P50	132	760	12
1352 Grand Rapids W3 P52	32	279	0
1360 Grand Rapids W3 P60	95	710	9
1362 Grand Rapids W3 P62	76	379	2
1363 Grand Rapids W3 P63	72	341	9
1366 Grand Rapids W3 P66	32	359	3
1367 Grand Rapids W3 P67	30	458	7
1370 Grand Rapids W3 P70	17	268	5
1372 Grand Rapids W3 P72	121	234	2
1374 Grand Rapids W3 P74	163	293	1
1375 Grand Rapids W3 P75	65	292	6
1376 Grand Rapids W3 P76	28	321	5

2ND CONGRESSIONAL DISTRICT

PRESIDENTIAL PRIMARY
MARCH 8, 2016
KENT COUNTY, MICHIGAN
STATISTICS

OFFICIAL RESULTS

RUN DATE:03/15/16 10:15 AM

VOTES PERCENT

PRECINCTS COUNTED (OF 62)	62	100.00
REGISTERED VOTERS - TOTAL	111,796	
BALLOTS CAST - TOTAL	40,354	
BALLOTS CAST - REPUBLICAN	23,703	58.74
BALLOTS CAST - DEMOCRATIC	16,631	41.21
BALLOTS CAST - NONPARTISAN.	0	
VOTER TURNOUT - TOTAL		36.10

2ND CONGRESSIONAL DISTRICT

PRESIDENTIAL PRIMARY
MARCH 8, 2016
KENT COUNTY, MICHIGAN
Republican

OFFICIAL RESULTS

RUN DATE:03/15/16 10:15 AM

VOTES PERCENT

PRESIDENT OF THE UNITED STATES

Vote for not more than 1

Jeb Bush.	204	.86
Ben Carson	469	1.98
Chris Christie.	44	.19
Ted Cruz.	8,752	36.95
Carly Fiorina	23	.10
Lindsey Graham.	7	.03
Mike Huckabee	57	.24
John R. Kasich.	5,347	22.58
George Pataki	12	.05
Rand Paul	61	.26
Marco Rubio.	2,705	11.42
Rick Santorum	22	.09
Donald J. Trump	5,538	23.38
Uncommitted.	429	1.81
Write-In.	15	.06

RUN DATE:03/15/16 10:15 AM

VOTES PERCENT

PRESIDENT OF THE UNITED STATES

Vote for not more than 1		
Hillary Clinton	6,209	37.34
Roque Rocky De La Fuente	13	.08
Martin J. O'Malley	28	.17
Bernie Sanders.	10,108	60.79
Uncommitted.	255	1.53
Write-In.	14	.08

2ND CONGRESSIONAL DISTRICT

RUN DATE:03/15/16 08:39 AM

PRESIDENTIAL PRIMARY
MARCH 8, 2016
KENT COUNTY, MICHIGAN
STATISTICS

OFFICIAL RESULTS

REPORT-EL52

PAGE 0001

01 = REGISTERED VOTERS - TOTAL	111,796		04 = BALLOTS CAST - DEMOCRATIC	TOTAL	PERCENT
02 = BALLOTS CAST - TOTAL	40,354		05 = BALLOTS CAST - NONPARTISAN	16,631	41.21
03 = BALLOTS CAST - REPUBLICAN	23,703	58.74	06 = VOTER TURNOUT - TOTAL	0	
					36.10

	01	02	03	04	05	06
0504 Byron Township Pct 4 - 2	77	32	26	6	0	41.56
1501 Grandville Precinct 1	1516	653	427	226	0	43.07
1502 Grandville Precinct 2	1887	733	477	256	0	38.84
1503 Grandville Precinct 3	2158	901	654	247	0	41.75
1504 Grandville Precinct 4	2004	1032	758	274	0	51.50
1505 Grandville Precinct 5	2146	974	721	253	0	45.39
1506 Grandville Precinct 6	1710	834	605	229	0	48.77
1701 Kentwood Ward 1 Pct 1	1947	645	332	293	0	33.13
1702 Kentwood Ward 1 Pct 2	2723	1028	570	458	0	37.75
1703 Kentwood Ward 1 Pct 3	1484	585	347	238	0	39.42
1704 Kentwood Ward 1 Pct 4	1305	340	157	183	0	26.05
1705 Kentwood Ward 1 Pct 5	1185	347	188	159	0	29.28
1706 Kentwood Ward 1 Pct 6	2240	609	331	278	0	27.19
1707 Kentwood Ward 1 Pct 7	1865	640	302	338	0	34.32
1708 Kentwood Ward 1 Pct 8	2251	1013	640	373	0	45.00
1709 Kentwood Ward 1 Pct 9	2071	667	303	364	0	32.21
1710 Kentwood Ward 2 Pct 10	2245	1024	549	475	0	45.61
1711 Kentwood Ward 2 Pct 11	2659	1105	677	428	0	41.56
1712 Kentwood Ward 2 Pct 12	2892	887	370	517	0	30.67
1713 Kentwood Ward 2 Pct 13	1923	764	496	268	0	39.73
1714 Kentwood Ward 2 Pct 14	2780	994	473	521	0	35.76
1715 Kentwood Ward 2 Pct 15	2496	655	262	393	0	26.24
1716 Kentwood Ward 2 Pct 16	2535	1149	722	427	0	45.33
2911 Walker Ward 1 Pct 1	2053	599	263	336	0	29.18
2912 Walker Ward 1 Pct 2	1707	744	443	301	0	43.59
2913 Walker Ward 1 Pct 3	1947	840	488	352	0	43.14
2924 Walker Ward 2 Pct 4	2165	926	647	279	0	42.77
2925 Walker Ward 2 Pct 5	1899	882	566	316	0	46.45
2926 Walker Ward 2 Pct 6	1667	694	426	268	0	41.63
2937 Walker Ward 3 Pct 7	1899	783	477	306	0	41.23
2938 Walker Ward 3 Pct 8	1745	797	579	218	0	45.67
2939 Walker Ward 3 Pct 9	1938	845	501	344	0	43.60
3101 Wyoming Ward 1 Pct 1	1817	457	206	251	0	25.15
3102 Wyoming Ward 1 Pct 2	1252	234	97	137	0	18.69
3103 Wyoming Ward 1 Pct 3	2041	504	225	279	0	24.69
3104 Wyoming Ward 1 Pct 4	1945	643	349	294	0	33.06
3105 Wyoming Ward 1 Pct 5	2071	565	283	282	0	27.28
3106 Wyoming Ward 1 Pct 6	1426	385	187	198	0	27.00
3107 Wyoming Ward 1 Pct 7	1812	677	442	235	0	37.36
3108 Wyoming Ward 1 Pct 8	1255	344	181	163	0	27.41
3109 Wyoming Ward 1 Pct 9	2183	545	241	304	0	24.97
3210 Wyoming Ward 2 Pct 10	1433	354	166	188	0	24.70
3211 Wyoming Ward 2 Pct 11	1241	287	109	178	0	23.13
3212 Wyoming Ward 2 Pct 12	1268	306	123	183	0	24.13
3213 Wyoming Ward 2 Pct 13	1597	506	286	220	0	31.68
3214 Wyoming Ward 2 Pct 14	1137	412	265	147	0	36.24
3215 Wyoming Ward 2 Pct 15	955	358	201	157	0	37.49
3216 Wyoming Ward 2 Pct 16	1284	447	274	173	0	34.81
3217 Wyoming Ward 2 Pct 17	1925	433	180	253	0	22.49
3218 Wyoming Ward 2 Pct 18	1219	391	214	177	0	32.08
3219 Wyoming Ward 2 Pct 19	1866	609	277	332	0	32.64
3220 Wyoming Ward 2 Pct 20	1900	588	303	285	0	30.95
3321 Wyoming Ward 3 Pct 21	2224	787	482	305	0	35.39
3322 Wyoming Ward 3 Pct 22	1335	501	282	219	0	37.53

01 = REGISTERED VOTERS - TOTAL	TOTAL	PERCENT	04 = BALLOTS CAST - DEMOCRATIC	TOTAL	PERCENT
02 = BALLOTS CAST - TOTAL	111,796		05 = BALLOTS CAST - NONPARTISAN	16,631	41.21
03 = BALLOTS CAST - REPUBLICAN	40,354		06 = VOTER TURNOUT - TOTAL	0	
	23,703	58.74			36.10

(CONTINUED FROM PREVIOUS PAGE)

	01	02	03	04	05	06
3323 Wyoming Ward 3 Pct 23	2187	. 704	. 356	. 348	. . 0	32.19
3324 Wyoming Ward 3 Pct 24	2203	. 746	. 423	. 323	. . 0	33.86
3325 Wyoming Ward 3 Pct 25	1609	. 701	. 518	. 183	. . 0	43.57
3326 Wyoming Ward 3 Pct 26	1205	. 536	. 347	. 189	. . 0	44.48
3327 Wyoming Ward 3 Pct 27	1172	. 426	. 285	. 141	. . 0	36.35
3328 Wyoming Ward 3 Pct 28	1909	. 821	. 589	. 232	. . 0	43.01
3329 Wyoming Ward 3 Pct 29	1474	. 607	. 431	. 176	. . 0	41.18
3330 Wyoming Ward 3 Pct 30	1732	. 759	. 604	. 155	. . 0	43.82

PRESIDENT OF THE UNITED STATES
Vote for not more than 1

VOTES PERCENT

VOTES PERCENT

01 = Jeb Bush	204	.86		
02 = Ben Carson	469	1.98	09 = George Pataki	12
03 = Chris Christie	44	.19	10 = Rand Paul	61
04 = Ted Cruz	8,752	36.95	11 = Marco Rubio	2,705
05 = Carly Fiorina	23	.10	12 = Rick Santorum	22
06 = Lindsey Graham	7	.03	13 = Donald J. Trump	5,538
07 = Mike Huckabee	57	.24	14 = Uncommitted	429
08 = John R. Kasich	5,347	22.58	15 = Write-In	15

	01	02	03	04	05	06	07	08	09	10	11	12	13	14	15
0504 Byron Township Pct 4 - 2	0	1	0	9	0	0	0	6	0	0	6	0	4	0	0
1501 Grandville Precinct 1	6	14	0	165	0	0	2	73	0	4	53	1	102	6	0
1502 Grandville Precinct 2	8	9	2	204	0	0	1	93	0	3	55	1	99	2	0
1503 Grandville Precinct 3	10	11	3	291	0	0	3	151	2	0	69	2	100	12	0
1504 Grandville Precinct 4	13	9	3	252	2	0	0	236	0	0	89	0	132	20	1
1505 Grandville Precinct 5	5	16	2	293	0	0	1	185	0	1	80	0	125	12	0
1506 Grandville Precinct 6	0	13	3	239	2	0	0	169	2	0	62	1	99	13	1
1701 Kentwood Ward 1 Pct 1	4	7	1	105	1	2	1	60	0	2	45	0	94	9	1
1702 Kentwood Ward 1 Pct 2	0	7	1	210	0	0	1	141	0	2	61	1	135	11	0
1703 Kentwood Ward 1 Pct 3	2	10	0	129	1	0	1	87	0	2	32	0	77	5	1
1704 Kentwood Ward 1 Pct 4	2	5	0	54	0	0	2	21	0	0	14	0	55	4	0
1705 Kentwood Ward 1 Pct 5	1	6	0	83	0	0	2	31	0	0	18	0	47	0	0
1706 Kentwood Ward 1 Pct 6	1	8	2	104	1	0	1	58	0	0	41	1	96	17	1
1707 Kentwood Ward 1 Pct 7	3	12	1	118	0	0	0	58	0	1	33	0	74	2	0
1708 Kentwood Ward 1 Pct 8	6	14	0	226	0	0	1	159	0	0	81	1	147	5	0
1709 Kentwood Ward 1 Pct 9	5	10	0	102	0	0	2	66	1	1	28	0	82	5	1
1710 Kentwood Ward 2 Pct 10	1	6	0	193	0	0	1	145	0	0	64	1	127	11	0
1711 Kentwood Ward 2 Pct 11	4	10	2	213	1	0	1	200	0	3	103	0	134	5	0
1712 Kentwood Ward 2 Pct 12	2	6	1	140	1	1	0	74	0	1	47	0	91	6	0
1713 Kentwood Ward 2 Pct 13	9	26	3	131	3	1	1	125	1	1	98	0	71	23	0
1714 Kentwood Ward 2 Pct 14	6	13	1	163	0	0	2	123	0	0	51	0	103	11	0
1715 Kentwood Ward 2 Pct 15	6	6	0	97	0	0	0	63	0	0	40	0	43	6	0
1716 Kentwood Ward 2 Pct 16	5	11	2	184	1	0	2	253	0	1	108	1	140	13	0
2911 Walker Ward 1 Pct 1	6	4	0	97	0	0	0	53	0	0	32	0	62	8	1
2912 Walker Ward 1 Pct 2	5	6	1	151	2	0	1	83	0	1	51	0	127	14	0
2913 Walker Ward 1 Pct 3	6	10	0	155	1	0	1	102	0	3	54	0	147	9	0
2924 Walker Ward 2 Pct 4	7	10	0	221	1	0	3	122	0	2	75	0	174	31	1
2925 Walker Ward 2 Pct 5	4	12	1	205	0	0	1	140	0	2	67	0	126	8	0
2926 Walker Ward 2 Pct 6	6	15	2	119	1	0	2	87	0	0	52	1	128	13	0
2937 Walker Ward 3 Pct 7	3	8	2	160	0	0	0	116	0	1	42	0	131	13	0
2938 Walker Ward 3 Pct 8	4	12	0	290	0	1	0	79	1	0	52	1	128	9	0
2939 Walker Ward 3 Pct 9	1	4	0	190	0	0	2	117	0	0	52	0	132	3	0
3101 Wyoming Ward 1 Pct 1	1	8	0	75	0	0	1	33	0	0	23	0	65	0	0
3102 Wyoming Ward 1 Pct 2	2	4	1	37	0	0	0	13	0	1	11	1	27	0	0
3103 Wyoming Ward 1 Pct 3	2	2	0	88	0	0	1	38	1	1	10	0	80	2	0
3104 Wyoming Ward 1 Pct 4	4	6	0	148	1	0	1	65	0	0	26	0	93	5	0
3105 Wyoming Ward 1 Pct 5	2	8	1	91	0	0	0	57	0	0	35	0	87	2	0
3106 Wyoming Ward 1 Pct 6	0	4	0	62	0	0	1	38	0	0	11	0	65	5	1
3107 Wyoming Ward 1 Pct 7	5	8	0	166	1	0	1	94	1	2	48	1	110	5	0
3108 Wyoming Ward 1 Pct 8	1	4	0	77	0	0	0	19	0	0	12	0	65	3	0
3109 Wyoming Ward 1 Pct 9	0	5	0	99	0	0	1	34	0	1	25	0	69	5	1
3210 Wyoming Ward 2 Pct 10	1	4	0	53	0	0	0	42	0	0	19	0	44	3	0
3211 Wyoming Ward 2 Pct 11	2	5	0	39	0	0	0	25	0	2	12	0	24	0	0
3212 Wyoming Ward 2 Pct 12	3	4	0	44	1	0	1	17	0	0	8	0	42	3	0
3213 Wyoming Ward 2 Pct 13	3	9	0	112	0	0	0	56	0	1	28	1	74	2	0
3214 Wyoming Ward 2 Pct 14	3	6	0	136	0	0	0	40	0	0	24	1	52	2	1
3215 Wyoming Ward 2 Pct 15	1	4	1	82	0	0	0	48	0	0	17	1	42	4	1

PRESIDENT OF THE UNITED STATES

VOTES PERCENT

VOTES PERCENT

Vote for not more than 1

01 = Jeb Bush	204	.86		
02 = Ben Carson	469	1.98	09 = George Pataki	12
03 = Chris Christie	44	.19	10 = Rand Paul	61
04 = Ted Cruz	8,752	36.95	11 = Marco Rubio	2,705
05 = Carly Fiorina	23	.10	12 = Rick Santorum	22
06 = Lindsey Graham	7	.03	13 = Donald J. Trump	5,538
07 = Mike Huckabee	57	.24	14 = Uncommitted	429
08 = John R. Kasich	5,347	22.58	15 = Write-In	15

(CONTINUED FROM PREVIOUS PAGE)

	01	02	03	04	05	06	07	08	09	10	11	12	13	14	15
3216 Wyoming Ward 2 Pct 16	0	6	0	120	0	0	1	41	0	2	35	0	63	6	0
3217 Wyoming Ward 2 Pct 17	1	5	0	65	0	0	0	44	0	2	20	0	39	4	0
3218 Wyoming Ward 2 Pct 18	0	2	0	81	0	1	1	35	0	2	23	1	63	5	0
3219 Wyoming Ward 2 Pct 19	3	2	0	112	1	0	4	53	0	0	20	0	79	3	0
3220 Wyoming Ward 2 Pct 20	2	9	0	97	0	0	2	58	0	0	33	1	96	5	0
3321 Wyoming Ward 3 Pct 21	1	7	0	190	0	0	1	98	1	1	44	0	133	6	0
3322 Wyoming Ward 3 Pct 22	3	8	0	115	0	0	1	58	1	1	38	1	49	7	0
3323 Wyoming Ward 3 Pct 23	0	4	0	133	0	0	2	76	0	2	48	1	84	6	0
3324 Wyoming Ward 3 Pct 24	0	7	1	159	0	0	0	89	0	3	41	0	114	8	1
3325 Wyoming Ward 3 Pct 25	12	6	1	181	0	0	0	144	0	4	59	0	106	4	1
3326 Wyoming Ward 3 Pct 26	2	4	0	121	1	0	0	93	1	2	55	0	65	1	0
3327 Wyoming Ward 3 Pct 27	0	2	0	112	0	0	0	76	0	1	33	0	57	4	0
3328 Wyoming Ward 3 Pct 28	5	6	0	234	0	1	3	152	0	0	75	0	106	6	1
3329 Wyoming Ward 3 Pct 29	4	0	3	178	0	0	0	97	0	0	42	0	99	8	0
3330 Wyoming Ward 3 Pct 30	0	9	3	252	0	0	0	138	0	2	75	1	114	9	0

	VOTES		PERCENT			VOTES		PERCENT	
PRESIDENT OF THE UNITED STATES									
Vote for not more than 1									
01 = Hillary Clinton	6,209		37.34		04 = Bernie Sanders	10,108		60.79	
02 = Roque Rocky De La Fuente	13		.08		05 = Uncommitted	255		1.53	
03 = Martin J. O'Malley	28		.17		06 = Write-In	14		.08	
	01	02	03	04	05	06			
0504 Byron Township Pct 4 - 2	1	0	0	5	0	0			
1501 Grandville Precinct 1	65	0	0	148	13	0			
1502 Grandville Precinct 2	78	4	1	169	4	0			
1503 Grandville Precinct 3	69	0	1	171	6	0			
1504 Grandville Precinct 4	89	0	0	178	7	0			
1505 Grandville Precinct 5	82	0	0	165	6	0			
1506 Grandville Precinct 6	63	1	0	158	7	0			
1701 Kentwood Ward 1 Pct 1	160	0	0	149	2	2			
1702 Kentwood Ward 1 Pct 2	198	0	1	252	6	1			
1703 Kentwood Ward 1 Pct 3	98	0	0	138	2	0			
1704 Kentwood Ward 1 Pct 4	74	0	2	106	1	0			
1705 Kentwood Ward 1 Pct 5	58	0	0	96	4	1			
1706 Kentwood Ward 1 Pct 6	116	0	0	150	11	0			
1707 Kentwood Ward 1 Pct 7	119	0	0	215	3	0			
1708 Kentwood Ward 1 Pct 8	166	0	3	200	2	2			
1709 Kentwood Ward 1 Pct 9	154	0	0	206	3	0			
1710 Kentwood Ward 2 Pct 10	220	0	2	251	2	0			
1711 Kentwood Ward 2 Pct 11	195	2	0	223	6	0			
1712 Kentwood Ward 2 Pct 12	254	0	0	262	1	0			
1713 Kentwood Ward 2 Pct 13	126	0	2	132	8	0			
1714 Kentwood Ward 2 Pct 14	200	0	0	314	7	0			
1715 Kentwood Ward 2 Pct 15	188	0	0	201	1	1			
1716 Kentwood Ward 2 Pct 16	167	0	1	252	6	0			
2911 Walker Ward 1 Pct 1	83	0	0	250	3	0			
2912 Walker Ward 1 Pct 2	103	0	1	185	12	0			
2913 Walker Ward 1 Pct 3	122	0	0	223	7	0			
2924 Walker Ward 2 Pct 4	101	0	0	175	3	0			
2925 Walker Ward 2 Pct 5	116	0	3	187	7	0			
2926 Walker Ward 2 Pct 6	111	0	0	147	10	0			
2937 Walker Ward 3 Pct 7	97	0	0	204	4	0			
2938 Walker Ward 3 Pct 8	73	0	0	140	4	1			
2939 Walker Ward 3 Pct 9	107	0	0	230	5	1			
3101 Wyoming Ward 1 Pct 1	79	0	0	168	4	0			
3102 Wyoming Ward 1 Pct 2	65	1	0	69	0	1			
3103 Wyoming Ward 1 Pct 3	99	0	0	176	4	0			
3104 Wyoming Ward 1 Pct 4	105	0	0	186	3	0			
3105 Wyoming Ward 1 Pct 5	110	1	2	164	3	1			
3106 Wyoming Ward 1 Pct 6	66	0	0	129	3	0			
3107 Wyoming Ward 1 Pct 7	73	0	2	154	6	0			
3108 Wyoming Ward 1 Pct 8	48	0	0	112	2	0			
3109 Wyoming Ward 1 Pct 9	103	1	0	196	4	0			
3210 Wyoming Ward 2 Pct 10	67	0	0	120	1	0			
3211 Wyoming Ward 2 Pct 11	47	0	1	129	0	0			
3212 Wyoming Ward 2 Pct 12	71	0	0	108	3	0			
3213 Wyoming Ward 2 Pct 13	67	1	0	146	5	1			
3214 Wyoming Ward 2 Pct 14	37	0	1	105	3	0			
3215 Wyoming Ward 2 Pct 15	54	1	1	95	6	0			
3216 Wyoming Ward 2 Pct 16	63	0	1	108	0	0			
3217 Wyoming Ward 2 Pct 17	81	0	0	170	2	0			
3218 Wyoming Ward 2 Pct 18	74	0	0	101	1	0			
3219 Wyoming Ward 2 Pct 19	124	0	0	202	6	0			
3220 Wyoming Ward 2 Pct 20	119	0	0	160	6	0			
3321 Wyoming Ward 3 Pct 21	123	0	1	176	4	1			

2ND CONGRESSIONAL DISTRICT

RUN DATE:03/15/16 08:39 AM

PRESIDENTIAL PRIMARY
MARCH 8, 2016
KENT COUNTY, MICHIGAN
Democratic

OFFICIAL RESULTS

REPORT-EL52

PAGE 0006

PRESIDENT OF THE UNITED STATES

VOTES PERCENT

VOTES PERCENT

Vote for not more than 1

01 = Hillary Clinton

6,209 37.34

04 = Bernie Sanders

10,108 60.79

02 = Roque Rocky De La Fuente

13 .08

05 = Uncommitted

255 1.53

03 = Martin J. O'Malley

28 .17

06 = Write-In

14 .08

(CONTINUED FROM PREVIOUS PAGE)

	01	02	03	04	05	06
3322 Wyoming Ward 3 Pct 22	108	0	0	103	6	1
3323 Wyoming Ward 3 Pct 23	89	1	0	254	4	0
3324 Wyoming Ward 3 Pct 24	91	0	2	229	1	0
3325 Wyoming Ward 3 Pct 25	63	0	0	119	1	0
3326 Wyoming Ward 3 Pct 26	66	0	0	119	2	0
3327 Wyoming Ward 3 Pct 27	58	0	0	82	1	0
3328 Wyoming Ward 3 Pct 28	79	0	0	146	7	0
3329 Wyoming Ward 3 Pct 29	72	0	0	104	0	0
3330 Wyoming Ward 3 Pct 30	55	0	0	96	4	0

3RD CONGRESSIONAL DISTRICT

PRESIDENTIAL PRIMARY
MARCH 8, 2016
KENT COUNTY, MICHIGAN
STATISTICS

OFFICIAL RESULTS

RUN DATE:03/15/16 10:16 AM

VOTES PERCENT

PRECINCTS COUNTED (OF 187).	187	100.00
REGISTERED VOTERS - TOTAL	324,385	
BALLOTS CAST - TOTAL.	131,100	
BALLOTS CAST - REPUBLICAN	76,833	58.61
BALLOTS CAST - DEMOCRATIC	54,091	41.26
BALLOTS CAST - NONPARTISAN.	175	.13
VOTER TURNOUT - TOTAL		40.41

3RD CONGRESSIONAL DISTRICT

PRESIDENTIAL PRIMARY
MARCH 8, 2016
KENT COUNTY, MICHIGAN
Republican

OFFICIAL RESULTS

RUN DATE:03/15/16 10:16 AM

VOTES PERCENT

PRESIDENT OF THE UNITED STATES

Vote for not more than 1

Jeb Bush.	649	.85
Ben Carson	1,386	1.81
Chris Christie.	167	.22
Ted Cruz.	26,481	34.49
Carly Fiorina	79	.10
Lindsey Graham.	18	.02
Mike Huckabee	153	.20
John R. Kasich.	20,252	26.38
George Pataki	34	.04
Rand Paul	192	.25
Marco Rubio.	8,867	11.55
Rick Santorum	68	.09
Donald J. Trump	17,260	22.48
Uncommitted.	1,131	1.47
Write-In.	36	.05

RUN DATE:03/15/16 10:16 AM

VOTES PERCENT

PRESIDENT OF THE UNITED STATES

Vote for not more than 1		
Hillary Clinton	19,823	36.69
Roque Rocky De La Fuente	31	.06
Martin J. O'Malley	85	.16
Bernie Sanders.	33,336	61.71
Uncommitted.	730	1.35
Write-In.	17	.03

3RD CONGRESSIONAL DISTRICT

RUN DATE:03/15/16 08:43 AM

PRESIDENTIAL PRIMARY
MARCH 8, 2016
KENT COUNTY, MICHIGAN
STATISTICS

OFFICIAL RESULTS

REPORT-EL52

PAGE 0001

	TOTAL	PERCENT		TOTAL	PERCENT
01 = REGISTERED VOTERS - TOTAL	324,385		04 = BALLOTS CAST - DEMOCRATIC	54,091	41.26
02 = BALLOTS CAST - TOTAL	131,100		05 = BALLOTS CAST - NONPARTISAN	175	.13
03 = BALLOTS CAST - REPUBLICAN	76,833	58.61	06 = VOTER TURNOUT - TOTAL		40.41

	01	02	03	04	05	06
0101 Ada Township Pct 1	1182	532	373	159	0	45.01
0102 Ada Township Pct 2	2128	892	611	281	0	41.92
0103 Ada Township Pct 3	1262	519	367	152	0	41.13
0104 Ada Township Pct 4	1028	506	388	118	0	49.22
0105 Ada Township Pct 5	1763	831	631	200	0	47.14
0106 Ada Township Pct 6	859	338	235	103	0	39.35
0107 Ada Township Pct 7	1051	505	347	158	0	48.05
0108 Ada Township Pct 8	1035	477	336	141	0	46.09
0201 Algoma Township Pct 1	1195	492	368	124	0	41.17
0202 Algoma Township Pct 2	1440	617	479	138	0	42.85
0203 Algoma Township Pct 3	1435	627	451	176	0	43.69
0204 Algoma Township Pct 4	1663	598	391	207	0	35.96
0205 Algoma Township Pct 5	1734	740	552	188	0	42.68
0301 Alpine Township Pct 1	1038	428	278	150	0	41.23
0302 Alpine Township Pct 2	1340	497	269	228	0	37.09
0303 Alpine Township Pct 3	2160	921	543	378	0	42.64
0304 Alpine Township Pct 4	2126	668	431	237	0	31.42
0305 Alpine Township Pct 5	947	407	277	130	0	42.98
0306 Alpine Township Pct 6	1920	351	93	258	0	18.28
0401 Bowne Township Pct 1	2255	1029	841	188	0	45.63
0501 Byron Township Pct 1	2292	1150	984	166	0	50.17
0502 Byron Township Pct 2	2390	1191	974	217	0	49.83
0503 Byron Township Pct 3	2231	596	373	223	0	26.71
0505 Byron Township Pct 4 - 3	1726	922	787	135	0	53.42
0506 Byron Township Pct 5	2171	1030	919	111	0	47.44
0507 Byron Township Pct 6	1404	653	526	127	0	46.51
0508 Byron Township Pct 7	1859	799	622	177	0	42.98
0509 Byron Township Pct 8	2085	997	715	282	0	47.82
0601 Caledonia Township Pct 1	1098	435	305	130	0	39.62
0602 Caledonia Township Pct 2	2805	1099	830	269	0	39.18
0603 Caledonia Township Pct 3	2726	1227	958	269	0	45.01
0604 Caledonia Township Pct 4	1253	631	482	149	0	50.36
0605 Caledonia Township Pct 5	2042	861	679	182	0	42.16
0701 Cannon Township Pct 1	1915	877	648	229	0	45.80
0702 Cannon Township Pct 2	1834	792	558	234	0	43.18
0703 Cannon Township Pct 3	1548	735	531	204	0	47.48
0704 Cannon Township Pct 4	2098	1001	745	256	0	47.71
0705 Cannon Township Pct 5	1531	741	554	187	0	48.40
0706 Cannon Township Pct 6	1732	787	584	203	0	45.44
0801 Cascade Township Pct 1	1355	617	476	141	0	45.54
0802 Cascade Township Pct 2	2166	1009	756	253	0	46.58
0803 Cascade Township Pct 3	2667	1204	879	325	0	45.14
0804 Cascade Township Pct 4	2440	1068	714	354	0	43.77
0805 Cascade Township Pct 5	1256	587	447	140	0	46.74
0806 Cascade Township Pct 6	1387	721	496	225	0	51.98
0807 Cascade Township Pct 7	1321	671	439	232	0	50.79
0808 Cascade Township Pct 8	1577	727	538	189	0	46.10
0901 Cedar Springs Precinct 1	2204	605	369	236	0	27.45
1001 Courtland Township Pct 1	1817	815	584	231	0	44.85
1002 Courtland Township Pct 2	1950	791	591	200	0	40.56
1003 Courtland Township Pct 3	2183	851	635	216	0	38.98
1111 EGR Ward 1 Pct 1	1467	780	397	372	11	53.17
1112 EGR Ward 1 Pct 2	1474	782	450	326	6	53.05
1123 EGR Ward 2 Pct 3	1481	766	443	314	9	51.72

01 = REGISTERED VOTERS - TOTAL	324,385		04 = BALLOTS CAST - DEMOCRATIC	TOTAL	PERCENT
02 = BALLOTS CAST - TOTAL	131,100		05 = BALLOTS CAST - NONPARTISAN	54,091	41.26
03 = BALLOTS CAST - REPUBLICAN	76,833	58.61	06 = VOTER TURNOUT - TOTAL	175	.13
					40.41

(CONTINUED FROM PREVIOUS PAGE)

	01	02	03	04	05	06
1124 EGR Ward 2 Pct 4	1389	751	412	336	3	54.07
1135 EGR Ward 3 Pct 5	1427	786	441	338	7	55.08
1136 EGR Ward 3 Pct 6	1443	788	363	418	7	54.61
1201 Gaines Township Pct 1	1764	873	725	148	0	49.49
1202 Gaines Township Pct 2	1394	632	445	187	0	45.34
1203 Gaines Township Pct 3	1984	835	621	214	0	42.09
1204 Gaines Township Pct 4	2611	674	354	320	0	25.81
1205 Gaines Township Pct 5	1831	548	242	306	0	29.93
1206 Gaines Township Pct 6	1778	918	770	148	0	51.63
1207 Gaines Township Pct 7	2151	1123	900	223	0	52.21
1208 Gaines Township Pct 8	1993	867	650	217	0	43.50
1209 Gaines Township Pct 9	1638	677	437	240	0	41.33
1301 Grand Rapids W1 P1	2296	636	203	430	3	27.70
1302 Grand Rapids W1 P2	1191	279	71	208	0	23.43
1303 Grand Rapids W1 P3	1900	865	419	446	0	45.53
1304 Grand Rapids W1 P4	1698	758	283	467	8	44.64
1305 Grand Rapids W1 P5	1292	461	135	325	1	35.68
1306 Grand Rapids W1 P6	2136	935	515	420	0	43.77
1307 Grand Rapids W1 P7	860	411	232	179	0	47.79
1308 Grand Rapids W1 P8	1281	667	318	343	6	52.07
1309 Grand Rapids W1 P9	2270	444	120	318	6	19.56
1310 Grand Rapids W1 P10	1711	692	283	401	8	40.44
1311 Grand Rapids W1 P11	813	462	261	201	0	56.83
1312 Grand Rapids W1 P12	1734	408	117	289	2	23.53
1313 Grand Rapids W1 P13	1914	474	183	285	6	24.76
1314 Grand Rapids W1 P14	2018	765	347	418	0	37.91
1315 Grand Rapids W1 P15	1873	304	48	254	2	16.23
1316 Grand Rapids W1 P16	1963	333	60	271	2	16.96
1317 Grand Rapids W1 P17	2229	693	257	430	6	31.09
1318 Grand Rapids W1 P18	1036	181	18	162	1	17.47
1319 Grand Rapids W1 P19	2082	598	229	369	0	28.72
1320 Grand Rapids W1 P20	2176	1127	655	472	0	51.79
1321 Grand Rapids W1 P21	1768	853	555	298	0	48.25
1322 Grand Rapids W1 P22	688	117	22	94	1	17.01
1323 Grand Rapids W1 P23	1761	836	541	295	0	47.47
1324 Grand Rapids W1 P24	1633	252	26	225	1	15.43
1325 Grand Rapids W2 P25	1217	519	95	423	1	42.65
1326 Grand Rapids W2 P26	1692	629	257	372	0	37.17
1327 Grand Rapids W2 P27	1231	538	173	357	8	43.70
1328 Grand Rapids W2 P28	1953	747	283	464	0	38.25
1329 Grand Rapids W2 P29	1744	449	135	310	4	25.75
1330 Grand Rapids W2 P30	1584	861	332	523	6	54.36
1331 Grand Rapids W2 P31	2209	754	259	495	0	34.13
1332 Grand Rapids W2 P32	1295	416	123	292	1	32.12
1333 Grand Rapids W2 P33	962	523	147	376	0	54.37
1334 Grand Rapids W2 P34	2128	800	290	500	10	37.59
1335 Grand Rapids W2 P35	1968	920	463	457	0	46.75
1336 Grand Rapids W2 P36	986	341	134	206	1	34.58
1337 Grand Rapids W2 P37	2447	1068	487	581	0	43.65
1338 Grand Rapids W2 P38	2326	780	274	502	4	33.53
1339 Grand Rapids W2 P39	934	415	97	317	1	44.43
1340 Grand Rapids W2 P40	1676	830	173	657	0	49.52
1341 Grand Rapids W2 P41	2423	908	450	458	0	37.47
1342 Grand Rapids W2 P42	1847	907	402	505	0	49.11
1343 Grand Rapids W2 P43	1583	683	342	341	0	43.15

01 = REGISTERED VOTERS - TOTAL	324,385		04 = BALLOTS CAST - DEMOCRATIC	TOTAL	PERCENT
02 = BALLOTS CAST - TOTAL	131,100		05 = BALLOTS CAST - NONPARTISAN	54,091	41.26
03 = BALLOTS CAST - REPUBLICAN	76,833	58.61	06 = VOTER TURNOUT - TOTAL	175	.13
					40.41

(CONTINUED FROM PREVIOUS PAGE)

	01	02	03	04	05	06
1344 Grand Rapids W2 P44	1785	. 825	. 457	. 368	. . 0	46.22
1345 Grand Rapids W2 P45	2027	1017	. 592	. 425	. . 0	50.17
1346 Grand Rapids W2 P46	2114	. 780	. 391	. 389	. . 0	36.90
1347 Grand Rapids W2 P47	1612	. 886	. 446	. 440	. . 0	54.96
1348 Grand Rapids W2 P48	1352	. 522	. 126	. 392	. . 4	38.61
1349 Grand Rapids W2 P49	1902	. 739	. 173	. 564	. . 2	38.85
1350 Grand Rapids W2 P50	2227	. 974	. 195	. 776	. . 3	43.74
1351 Grand Rapids W3 P51	1660	. 509	. 194	. 315	. . 0	30.66
1352 Grand Rapids W3 P52	929	. 333	. 44	. 289	. . 0	35.84
1353 Grand Rapids W3 P53	2402	1098	. 708	. 390	. . 0	45.71
1354 Grand Rapids W3 P54	1509	. 654	. 389	. 265	. . 0	43.34
1355 Grand Rapids W3 P55	2141	. 985	. 537	. 448	. . 0	46.01
1356 Grand Rapids W3 P56	1989	. 904	. 505	. 399	. . 0	45.45
1357 Grand Rapids W3 P57	1178	. 497	. 230	. 267	. . 0	42.19
1358 Grand Rapids W3 P58	1701	. 726	. 437	. 289	. . 0	42.68
1359 Grand Rapids W3 P59	2213	. 977	. 412	. 565	. . 0	44.15
1360 Grand Rapids W3 P60	2295	. 862	. 137	. 724	. . 1	37.56
1361 Grand Rapids W3 P61	913	. 461	. 150	. 311	. . 0	50.49
1362 Grand Rapids W3 P62	1764	. 483	. 82	. 400	. . 1	27.38
1363 Grand Rapids W3 P63	1786	. 447	. 78	. 365	. . 4	25.03
1364 Grand Rapids W3 P64	1811	. 450	. 127	. 323	. . 0	24.85
1365 Grand Rapids W3 P65	1917	. 540	. 233	. 307	. . 0	28.17
1366 Grand Rapids W3 P66	2219	. 419	. 34	. 384	. . 1	18.88
1367 Grand Rapids W3 P67	2662	. 523	. 42	. 475	. . 6	19.65
1368 Grand Rapids W3 P68	1571	. 750	. 260	. 490	. . 0	47.74
1369 Grand Rapids W3 P69	1385	. 707	. 447	. 260	. . 0	51.05
1370 Grand Rapids W3 P70	1709	. 308	. 18	. 287	. . 3	18.02
1371 Grand Rapids W3 P71	1593	. 574	. 154	. 420	. . 0	36.03
1372 Grand Rapids W3 P72	864	. 397	. 157	. 240	. . 0	45.95
1373 Grand Rapids W3 P73	1114	. 524	. 238	. 286	. . 0	47.04
1374 Grand Rapids W3 P74	1300	. 495	. 202	. 293	. . 0	38.08
1375 Grand Rapids W3 P75	1161	. 386	. 81	. 302	. . 3	33.25
1376 Grand Rapids W3 P76	1468	. 381	. 35	. 344	. . 2	25.95
1377 Grand Rapids W3 P77	1270	. 625	. 290	. 335	. . 0	49.21
1401 Grand Rapids Twp Pct 1	1466	. 696	. 525	. 171	. . 0	47.48
1402 Grand Rapids Twp Pct 2	1704	. 833	. 541	. 292	. . 0	48.88
1403 Grand Rapids Twp Pct 3	1763	. 955	. 654	. 301	. . 0	54.17
1404 Grand Rapids Twp Pct 4	650	. 347	. 220	. 127	. . 0	53.38
1405 Grand Rapids Twp Pct 5	1174	. 607	. 388	. 219	. . 0	51.70
1406 Grand Rapids Twp Pct 6	1688	. 856	. 585	. 271	. . 0	50.71
1407 Grand Rapids Twp Pct 7	1001	. 434	. 258	. 176	. . 0	43.36
1408 Grand Rapids Twp Pct 8	1729	. 832	. 607	. 225	. . 0	48.12
1409 Grand Rapids Twp Pct 9	1884	. 855	. 609	. 246	. . 0	45.38
1601 Grattan Township Pct 1	1491	. 596	. 435	. 157	. . 4	39.97
1602 Grattan Township Pct 2	1507	. 644	. 433	. 202	. . 9	42.73
1801 Lowell Precinct 1	1508	. 560	. 305	. 255	. . 0	37.14
1802 Lowell Precinct 2	1373	. 441	. 270	. 171	. . 0	32.12
1901 Lowell Township Pct 1	2406	1047	. 737	. 310	. . 0	43.52
1902 Lowell Township Pct 2	2193	. 789	. 485	. 304	. . 0	35.98
2001 Nelson Township Pct 1	1545	. 522	. 335	. 187	. . 0	33.79
2002 Nelson Township Pct 2	1519	. 483	. 348	. 135	. . 0	31.80
2003 Nelson Township Pct 3	336	. 104	. 70	. 34	. . 0	30.95
2101 Oakfield Township Pct 1	1441	. 582	. 395	. 187	. . 0	40.39
2102 Oakfield Township Pct 2	1675	. 578	. 412	. 166	. . 0	34.51
2103 Oakfield Township Pct 3	1249	. 421	. 272	. 149	. . 0	33.71

01 = REGISTERED VOTERS - TOTAL	324,385		04 = BALLOTS CAST - DEMOCRATIC	TOTAL	PERCENT
02 = BALLOTS CAST - TOTAL	131,100		05 = BALLOTS CAST - NONPARTISAN	54,091	41.26
03 = BALLOTS CAST - REPUBLICAN	76,833	58.61	06 = VOTER TURNOUT - TOTAL	175	.13
					40.41

(CONTINUED FROM PREVIOUS PAGE)

	01	02	03	04	05	06
2201 Plainfield Twp Pct 1	2519	1153	.796	.357	.0	45.77
2202 Plainfield Twp Pct 2	2166	.780	.518	.262	.0	36.01
2203 Plainfield Twp Pct 3	2041	.743	.400	.343	.0	36.40
2204 Plainfield Twp Pct 4	2319	.880	.515	.365	.0	37.95
2205 Plainfield Twp Pct 5	2093	.876	.509	.367	.0	41.85
2206 Plainfield Twp Pct 6	2727	1117	.772	.345	.0	40.96
2207 Plainfield Twp Pct 7	2388	1102	.776	.325	.0	46.15
2208 Plainfield Twp Pct 8	2781	1224	.730	.494	.0	44.01
2209 Plainfield Twp Pct 9	2331	.890	.586	.304	.0	38.18
2210 Plainfield Twp Pct 10	1669	.812	.546	.266	.0	48.65
2211 Plainfield Twp Pct 11	1685	.900	.643	.257	.0	53.41
2301 Rockford Precinct 1	1845	.799	.457	.342	.0	43.31
2302 Rockford Precinct 2	2309	1036	.640	.396	.0	44.87
2401 Solon Township Pct 1	1767	.628	.466	.162	.0	35.54
2402 Solon Township Pct 2	2626	.861	.628	.233	.0	32.79
2501 Sparta Township Pct 1	2793	1010	.601	.409	.0	36.16
2502 Sparta Township Pct 2	1452	.499	.344	.155	.0	34.37
2503 Sparta Township Pct 3	1907	.667	.466	.201	.0	34.98
2601 Spencer Township Pct 1	2672	1046	.703	.343	.0	39.15
2701 Tyrone Township Pct 1	1766	.629	.441	.188	.0	35.62
2702 Tyrone Township Pct 2	1328	.461	.337	.124	.0	34.71
2801 Vergennes Township Pct 1	1797	.791	.607	.184	.0	44.02
2802 Vergennes Township Pct 2	1582	.652	.444	.208	.0	41.21

PRESIDENT OF THE UNITED STATES

VOTES PERCENT

VOTES PERCENT

Vote for not more than 1

01 = Jeb Bush	649	.85		
02 = Ben Carson	1,386	1.81	09 = George Pataki	34 .04
03 = Chris Christie	167	.22	10 = Rand Paul	192 .25
04 = Ted Cruz	26,481	34.49	11 = Marco Rubio	8,867 11.55
05 = Carly Fiorina	79	.10	12 = Rick Santorum	68 .09
06 = Lindsey Graham	18	.02	13 = Donald J. Trump	17,260 22.48
07 = Mike Huckabee	153	.20	14 = Uncommitted	1,131 1.47
08 = John R. Kasich	20,252	26.38	15 = Write-In	36 .05

	01	02	03	04	05	06	07	08	09	10	11	12	13	14	15
0101 Ada Township Pct 1	2	5	2	87	0	0	0	118	1	0	66	0	85	7	0
0102 Ada Township Pct 2	2	5	3	167	0	0	0	236	0	2	64	0	127	3	0
0103 Ada Township Pct 3	0	3	1	106	1	0	0	115	0	0	50	0	81	10	0
0104 Ada Township Pct 4	6	4	0	130	0	0	0	116	0	0	53	0	72	6	0
0105 Ada Township Pct 5	2	2	1	230	0	0	0	192	0	1	61	0	137	5	0
0106 Ada Township Pct 6	2	1	0	59	1	1	0	83	0	0	34	1	53	0	0
0107 Ada Township Pct 7	0	2	0	106	0	0	0	126	0	1	42	0	65	5	0
0108 Ada Township Pct 8	2	0	0	122	0	0	0	101	1	1	28	0	75	6	0
0201 Algoma Township Pct 1	3	12	0	143	1	0	0	53	1	0	35	0	111	8	0
0202 Algoma Township Pct 2	7	9	0	189	0	0	1	92	0	1	52	0	120	8	0
0203 Algoma Township Pct 3	4	9	0	177	0	1	1	65	0	2	46	0	134	11	1
0204 Algoma Township Pct 4	3	4	2	147	0	0	0	88	0	1	50	0	92	4	0
0205 Algoma Township Pct 5	5	11	0	218	0	0	0	127	0	1	61	0	116	12	1
0301 Alpine Township Pct 1	3	5	1	96	0	0	0	69	0	1	23	1	77	2	0
0302 Alpine Township Pct 2	3	5	1	91	0	0	0	46	1	1	27	0	81	10	1
0303 Alpine Township Pct 3	7	1	1	194	2	0	1	120	0	2	46	0	148	21	0
0304 Alpine Township Pct 4	2	8	0	147	0	0	0	72	0	0	50	0	143	9	0
0305 Alpine Township Pct 5	0	6	2	110	0	0	0	49	0	0	25	1	76	8	0
0306 Alpine Township Pct 6	2	1	0	32	0	0	0	7	0	2	8	0	39	1	1
0401 Bowne Township Pct 1	3	14	0	320	0	0	0	194	0	3	79	0	223	3	1
0501 Byron Township Pct 1	7	18	1	413	2	0	2	197	0	3	122	0	204	14	0
0502 Byron Township Pct 2	5	20	0	393	1	0	0	223	0	4	137	0	179	12	0
0503 Byron Township Pct 3	2	9	1	150	0	0	2	60	0	1	39	0	104	5	0
0505 Byron Township Pct 4 - 3	4	10	2	407	1	0	0	143	0	0	81	1	130	7	0
0506 Byron Township Pct 5	8	14	4	463	1	0	0	174	0	5	92	1	151	6	0
0507 Byron Township Pct 6	3	3	0	224	0	0	1	132	0	2	51	0	109	1	0
0508 Byron Township Pct 7	8	17	0	265	1	0	2	117	0	1	63	0	140	8	0
0509 Byron Township Pct 8	7	27	6	245	0	0	2	159	1	3	90	0	148	25	1
0601 Caledonia Township Pct 1	3	4	2	130	0	0	1	67	0	1	23	0	61	13	0
0602 Caledonia Township Pct 2	1	13	0	297	0	0	3	196	0	3	95	0	205	17	0
0603 Caledonia Township Pct 3	6	13	2	377	1	1	1	224	0	4	89	0	227	12	1
0604 Caledonia Township Pct 4	2	6	1	184	1	1	2	126	0	3	43	0	109	4	0
0605 Caledonia Township Pct 5	6	8	0	261	1	0	2	158	0	0	59	1	178	5	0
0701 Cannon Township Pct 1	1	10	0	260	0	0	0	168	0	1	70	0	131	6	0
0702 Cannon Township Pct 2	0	11	0	200	0	0	1	131	0	2	55	0	150	6	0
0703 Cannon Township Pct 3	1	5	0	186	2	0	0	148	0	1	57	2	124	4	1
0704 Cannon Township Pct 4	4	11	0	232	1	0	2	195	0	3	101	1	184	10	0
0705 Cannon Township Pct 5	7	5	1	162	0	0	0	159	0	1	57	0	145	16	0
0706 Cannon Township Pct 6	2	9	6	190	1	0	1	162	0	5	66	0	138	4	0
0801 Cascade Township Pct 1	4	8	3	107	0	0	0	182	2	0	70	0	87	11	0
0802 Cascade Township Pct 2	1	9	1	222	1	0	1	267	0	0	83	0	165	5	1
0803 Cascade Township Pct 3	7	14	2	224	2	0	0	345	1	2	113	0	157	11	1
0804 Cascade Township Pct 4	5	7	4	175	1	0	1	258	0	0	90	1	158	14	0
0805 Cascade Township Pct 5	1	2	0	161	0	0	0	112	0	2	50	2	113	3	0
0806 Cascade Township Pct 6	0	8	0	124	1	0	0	200	1	1	52	0	100	9	0
0807 Cascade Township Pct 7	0	7	2	132	0	0	1	155	0	0	61	0	77	4	0
0808 Cascade Township Pct 8	4	2	1	135	1	0	1	216	0	1	66	0	106	5	0

	VOTES	PERCENT		VOTES	PERCENT
PRESIDENT OF THE UNITED STATES					
Vote for not more than 1					
01 = Jeb Bush	649	.85			
02 = Ben Carson	1,386	1.81	09 = George Pataki	34	.04
03 = Chris Christie	167	.22	10 = Rand Paul	192	.25
04 = Ted Cruz	26,481	34.49	11 = Marco Rubio	8,867	11.55
05 = Carly Fiorina	79	.10	12 = Rick Santorum	68	.09
06 = Lindsey Graham	18	.02	13 = Donald J. Trump	17,260	22.48
07 = Mike Huckabee	153	.20	14 = Uncommitted	1,131	1.47
08 = John R. Kasich	20,252	26.38	15 = Write-In	36	.05

(CONTINUED FROM PREVIOUS PAGE)

	01	02	03	04	05	06	07	08	09	10	11	12	13	14	15
0901 Cedar Springs Precinct 1	2	7	1	147	0	1	1	48	0	2	36	0	109	14	0
1001 Courtland Township Pct 1	4	12	0	197	0	0	2	152	2	1	55	0	152	6	0
1002 Courtland Township Pct 2	1	12	0	243	1	0	3	113	0	1	63	1	149	4	0
1003 Courtland Township Pct 3	3	9	0	248	1	0	2	140	0	0	65	1	162	4	0
1111 EGR Ward 1 Pct 1	3	2	1	57	2	0	1	182	0	0	53	1	89	4	0
1112 EGR Ward 1 Pct 2	5	3	2	86	0	0	0	211	0	0	56	0	82	4	1
1123 EGR Ward 2 Pct 3	4	3	0	84	2	0	0	202	1	0	54	1	87	4	0
1124 EGR Ward 2 Pct 4	3	2	1	95	0	0	0	207	0	0	44	1	52	7	0
1135 EGR Ward 3 Pct 5	6	3	0	65	2	0	1	243	1	1	61	1	54	3	0
1136 EGR Ward 3 Pct 6	1	3	1	52	1	0	0	198	0	0	41	0	63	3	0
1201 Gaines Township Pct 1	3	15	1	326	1	0	1	132	0	0	67	1	174	4	0
1202 Gaines Township Pct 2	3	5	2	141	1	0	0	112	0	1	71	0	101	7	0
1203 Gaines Township Pct 3	7	12	1	311	1	0	2	125	1	0	62	0	91	6	0
1204 Gaines Township Pct 4	2	15	0	142	0	0	0	52	0	1	41	0	93	8	0
1205 Gaines Township Pct 5	1	9	1	89	0	0	1	51	0	2	21	0	66	1	0
1206 Gaines Township Pct 6	2	12	0	323	1	0	0	203	0	0	94	0	128	6	0
1207 Gaines Township Pct 7	4	21	1	389	0	1	0	196	0	0	103	3	165	16	0
1208 Gaines Township Pct 8	5	24	5	273	3	0	0	98	0	0	71	0	156	15	0
1209 Gaines Township Pct 9	2	12	0	194	0	0	0	94	0	0	47	0	86	2	0
1301 Grand Rapids W1 P1	2	7	0	60	0	0	1	47	0	1	20	0	63	1	1
1302 Grand Rapids W1 P2	1	0	1	15	0	0	0	22	0	0	8	0	22	2	0
1303 Grand Rapids W1 P3	1	5	0	147	1	1	1	156	0	0	47	1	52	6	1
1304 Grand Rapids W1 P4	1	3	1	74	0	0	0	118	0	2	50	0	30	4	0
1305 Grand Rapids W1 P5	2	4	0	41	0	0	0	38	0	0	17	1	32	0	0
1306 Grand Rapids W1 P6	9	10	1	145	1	0	2	120	1	0	66	0	150	10	0
1307 Grand Rapids W1 P7	3	10	1	70	1	0	0	48	0	1	29	2	63	4	0
1308 Grand Rapids W1 P8	1	7	0	95	0	0	0	82	1	0	38	0	90	2	2
1309 Grand Rapids W1 P9	0	0	1	30	0	0	0	40	1	0	20	0	27	1	0
1310 Grand Rapids W1 P10	7	4	1	92	0	0	0	62	0	0	30	2	77	7	1
1311 Grand Rapids W1 P11	3	9	1	81	0	0	1	72	0	0	33	0	60	1	0
1312 Grand Rapids W1 P12	3	3	0	41	0	0	1	23	1	0	15	0	29	1	0
1313 Grand Rapids W1 P13	1	4	1	38	0	1	0	64	0	0	24	0	50	0	0
1314 Grand Rapids W1 P14	4	11	1	132	1	0	0	73	0	0	47	0	71	7	0
1315 Grand Rapids W1 P15	1	0	2	17	0	0	0	5	0	1	6	0	15	0	0
1316 Grand Rapids W1 P16	2	1	0	22	0	0	0	6	0	0	9	0	20	0	0
1317 Grand Rapids W1 P17	2	5	0	91	0	0	6	39	0	0	30	0	78	6	0
1318 Grand Rapids W1 P18	0	1	0	3	0	0	0	6	0	1	1	0	5	1	0
1319 Grand Rapids W1 P19	2	4	1	68	0	0	0	44	0	2	27	0	81	0	0
1320 Grand Rapids W1 P20	15	21	2	188	3	0	3	172	0	4	94	1	138	13	0
1321 Grand Rapids W1 P21	3	10	1	182	1	0	2	133	0	2	76	1	135	9	0
1322 Grand Rapids W1 P22	0	1	0	7	0	0	0	6	0	1	2	0	5	0	0
1323 Grand Rapids W1 P23	6	10	1	159	0	0	1	126	0	0	78	0	156	4	0
1324 Grand Rapids W1 P24	0	1	0	13	0	0	0	5	0	0	1	0	5	0	0
1325 Grand Rapids W2 P25	0	1	0	25	0	0	0	31	0	0	15	0	21	1	0
1326 Grand Rapids W2 P26	2	4	0	87	0	0	0	64	0	2	39	0	56	3	0
1327 Grand Rapids W2 P27	2	3	0	59	0	0	0	44	0	2	16	0	43	3	1
1328 Grand Rapids W2 P28	2	7	1	100	0	0	0	76	0	2	33	1	59	2	0
1329 Grand Rapids W2 P29	0	4	0	67	0	0	0	16	0	0	11	1	32	4	0

PRESIDENT OF THE UNITED STATES

Vote for not more than 1

	VOTES	PERCENT		VOTES	PERCENT
01 = Jeb Bush	649	.85			
02 = Ben Carson	1,386	1.81	09 = George Pataki	34	.04
03 = Chris Christie	167	.22	10 = Rand Paul	192	.25
04 = Ted Cruz	26,481	34.49	11 = Marco Rubio	8,867	11.55
05 = Carly Fiorina	79	.10	12 = Rick Santorum	68	.09
06 = Lindsey Graham	18	.02	13 = Donald J. Trump	17,260	22.48
07 = Mike Huckabee	153	.20	14 = Uncommitted	1,131	1.47
08 = John R. Kasich	20,252	26.38	15 = Write-In	36	.05

(CONTINUED FROM PREVIOUS PAGE)

	01	02	03	04	05	06	07	08	09	10	11	12	13	14	15
1330 Grand Rapids W2 P30	3	7	1	101	0	0	0	116	0	2	47	0	48	6	1
1331 Grand Rapids W2 P31	3	3	0	98	0	0	1	52	0	1	21	0	79	1	0
1332 Grand Rapids W2 P32	3	1	0	37	0	0	0	34	0	1	19	0	28	0	0
1333 Grand Rapids W2 P33	4	5	0	39	0	0	2	50	0	1	28	0	18	0	0
1334 Grand Rapids W2 P34	2	4	2	99	0	0	0	64	0	2	38	0	75	4	0
1335 Grand Rapids W2 P35	3	5	3	155	0	0	1	137	0	2	51	1	97	7	0
1336 Grand Rapids W2 P36	1	5	1	45	0	0	1	21	0	1	16	1	37	5	0
1337 Grand Rapids W2 P37	3	10	0	174	0	0	2	127	0	0	55	3	102	9	1
1338 Grand Rapids W2 P38	1	5	0	74	0	0	0	106	0	1	29	0	58	0	0
1339 Grand Rapids W2 P39	2	0	0	19	0	0	0	36	0	0	22	0	16	2	0
1340 Grand Rapids W2 P40	0	3	0	50	0	0	0	80	1	0	20	1	18	0	0
1341 Grand Rapids W2 P41	5	7	0	178	1	0	0	88	0	2	41	0	119	9	0
1342 Grand Rapids W2 P42	0	8	0	153	1	0	0	107	0	0	38	0	90	5	0
1343 Grand Rapids W2 P43	2	11	0	102	0	0	3	109	1	1	26	0	84	3	0
1344 Grand Rapids W2 P44	8	13	6	152	0	0	1	111	1	0	54	1	93	17	0
1345 Grand Rapids W2 P45	4	10	0	191	1	0	0	182	0	3	81	0	110	10	0
1346 Grand Rapids W2 P46	11	8	2	118	0	0	3	110	0	2	58	0	73	6	0
1347 Grand Rapids W2 P47	10	7	3	100	0	0	2	158	0	2	56	1	98	9	0
1348 Grand Rapids W2 P48	0	4	0	42	0	0	0	42	0	1	14	0	23	0	0
1349 Grand Rapids W2 P49	1	2	0	38	0	1	1	89	0	0	18	0	23	0	0
1350 Grand Rapids W2 P50	1	1	1	40	0	0	0	85	0	0	34	0	32	1	0
1351 Grand Rapids W3 P51	2	3	0	74	0	0	1	45	0	1	17	0	47	4	0
1352 Grand Rapids W3 P52	0	0	0	11	0	0	0	20	0	2	8	0	2	0	1
1353 Grand Rapids W3 P53	21	65	1	157	0	0	3	222	0	3	136	1	77	21	1
1354 Grand Rapids W3 P54	2	2	0	114	0	0	0	166	0	0	58	0	41	6	0
1355 Grand Rapids W3 P55	4	7	0	179	0	0	2	213	0	1	56	0	69	6	0
1356 Grand Rapids W3 P56	22	11	1	149	0	0	1	159	2	1	63	0	89	6	0
1357 Grand Rapids W3 P57	1	4	0	77	0	1	2	62	1	0	41	0	38	3	0
1358 Grand Rapids W3 P58	4	5	1	123	0	0	2	153	1	0	66	0	74	8	0
1359 Grand Rapids W3 P59	17	17	0	109	2	0	1	156	0	3	49	0	53	5	0
1360 Grand Rapids W3 P60	0	3	0	39	0	1	0	57	0	0	21	0	14	2	0
1361 Grand Rapids W3 P61	8	7	2	33	3	0	2	50	0	1	21	0	16	6	0
1362 Grand Rapids W3 P62	0	2	0	43	0	0	1	11	0	1	10	0	11	3	0
1363 Grand Rapids W3 P63	1	1	1	39	0	0	0	7	0	0	13	0	15	1	0
1364 Grand Rapids W3 P64	3	2	0	52	1	1	0	27	0	1	11	0	24	4	0
1365 Grand Rapids W3 P65	2	3	1	74	0	0	0	65	0	0	36	0	47	4	1
1366 Grand Rapids W3 P66	0	3	0	15	0	0	0	6	0	0	4	0	5	0	0
1367 Grand Rapids W3 P67	0	1	0	16	0	0	0	8	0	2	4	0	8	1	1
1368 Grand Rapids W3 P68	1	4	0	61	0	0	0	121	0	1	51	1	19	0	1
1369 Grand Rapids W3 P69	7	17	1	115	0	0	2	181	0	0	62	1	57	3	0
1370 Grand Rapids W3 P70	0	0	0	3	0	0	0	10	0	0	2	0	2	0	1
1371 Grand Rapids W3 P71	1	7	0	42	0	1	1	53	0	0	17	0	29	2	1
1372 Grand Rapids W3 P72	1	5	0	62	0	0	1	50	1	1	17	0	18	1	0
1373 Grand Rapids W3 P73	1	1	1	81	0	0	0	73	0	2	33	2	39	5	0
1374 Grand Rapids W3 P74	0	3	1	78	0	0	0	57	1	0	23	1	34	4	0
1375 Grand Rapids W3 P75	1	4	0	22	0	0	0	29	0	1	12	0	10	1	0
1376 Grand Rapids W3 P76	0	1	0	15	0	0	0	7	0	0	4	0	8	0	0
1377 Grand Rapids W3 P77	7	3	0	91	0	0	0	112	0	0	31	0	43	3	0

PRESIDENT OF THE UNITED STATES

VOTES PERCENT

VOTES PERCENT

Vote for not more than 1

01 = Jeb Bush	649	.85		
02 = Ben Carson	1,386	1.81	09 = George Pataki	34 .04
03 = Chris Christie	167	.22	10 = Rand Paul	192 .25
04 = Ted Cruz	26,481	34.49	11 = Marco Rubio	8,867 11.55
05 = Carly Fiorina	79	.10	12 = Rick Santorum	68 .09
06 = Lindsey Graham	18	.02	13 = Donald J. Trump	17,260 22.48
07 = Mike Huckabee	153	.20	14 = Uncommitted	1,131 1.47
08 = John R. Kasich	20,252	26.38	15 = Write-In	36 .05

(CONTINUED FROM PREVIOUS PAGE)

	01	02	03	04	05	06	07	08	09	10	11	12	13	14	15
1401 Grand Rapids Twp Pct 1	5	4	1	150	0	1	0	184	0	0	77	1	91	10	0
1402 Grand Rapids Twp Pct 2	1	4	0	209	0	0	1	140	0	0	75	0	108	3	0
1403 Grand Rapids Twp Pct 3	24	12	3	108	0	0	1	276	1	1	97	0	113	17	0
1404 Grand Rapids Twp Pct 4	3	4	1	71	0	0	1	63	0	0	21	0	55	1	0
1405 Grand Rapids Twp Pct 5	1	3	0	111	1	0	1	145	0	0	47	1	75	3	0
1406 Grand Rapids Twp Pct 6	4	10	2	202	0	0	3	158	1	2	74	2	120	7	0
1407 Grand Rapids Twp Pct 7	1	5	2	102	2	0	0	53	0	1	19	0	71	2	0
1408 Grand Rapids Twp Pct 8	5	11	1	149	0	0	0	237	0	0	81	0	117	6	0
1409 Grand Rapids Twp Pct 9	2	10	2	232	1	0	1	174	0	1	78	0	105	3	0
1601 Grattan Township Pct 1	7	5	3	147	0	0	0	83	0	1	37	1	140	11	0
1602 Grattan Township Pct 2	2	7	0	141	2	0	2	100	1	0	45	1	125	7	0
1801 Lowell Precinct 1	1	9	1	114	1	0	0	66	0	3	24	1	80	5	0
1802 Lowell Precinct 2	5	11	0	94	0	0	1	47	0	0	28	0	71	12	0
1901 Lowell Township Pct 1	3	13	4	285	0	0	2	164	0	4	78	1	174	9	0
1902 Lowell Township Pct 2	6	9	2	173	0	0	0	101	0	3	65	1	118	6	1
2001 Nelson Township Pct 1	1	5	0	142	0	0	0	50	1	0	23	0	112	1	0
2002 Nelson Township Pct 2	3	10	0	159	1	0	2	37	0	0	36	0	97	3	0
2003 Nelson Township Pct 3	0	2	0	35	0	0	0	11	0	0	4	0	17	1	0
2101 Oakfield Township Pct 1	4	4	0	146	2	0	1	69	0	1	44	1	118	5	0
2102 Oakfield Township Pct 2	0	2	3	173	0	0	2	65	0	2	22	0	137	5	1
2103 Oakfield Township Pct 3	0	2	1	115	0	0	0	56	0	1	17	0	74	6	0
2201 Plainfield Twp Pct 1	2	12	4	288	0	0	1	182	0	2	87	1	204	11	0
2202 Plainfield Twp Pct 2	8	15	0	187	0	0	1	112	0	2	58	0	128	7	0
2203 Plainfield Twp Pct 3	0	4	1	142	0	0	1	75	0	0	49	0	112	13	1
2204 Plainfield Twp Pct 4	3	4	0	157	1	1	0	134	0	4	68	1	126	14	1
2205 Plainfield Twp Pct 5	3	13	0	162	0	0	1	106	1	0	66	0	143	14	0
2206 Plainfield Twp Pct 6	6	15	0	275	3	0	1	158	0	5	104	1	176	28	0
2207 Plainfield Twp Pct 7	9	10	1	252	0	1	0	214	0	1	113	1	159	13	0
2208 Plainfield Twp Pct 8	6	20	0	247	0	0	1	173	0	6	86	2	176	11	1
2209 Plainfield Twp Pct 9	9	12	3	229	1	0	4	121	0	0	56	1	144	6	0
2210 Plainfield Twp Pct 10	1	10	2	215	0	0	2	108	0	1	63	0	134	10	0
2211 Plainfield Twp Pct 11	3	9	2	232	2	0	3	177	0	1	80	1	121	10	1
2301 Rockford Precinct 1	6	10	1	161	0	0	3	97	0	0	52	0	109	16	2
2302 Rockford Precinct 2	2	10	0	202	0	0	0	168	0	3	71	0	175	8	1
2401 Solon Township Pct 1	6	9	3	163	1	0	0	82	0	0	32	0	160	9	0
2402 Solon Township Pct 2	4	10	1	268	0	0	2	98	1	1	48	2	187	6	0
2501 Sparta Township Pct 1	9	12	0	222	1	0	7	101	0	1	59	0	165	20	0
2502 Sparta Township Pct 2	5	15	1	136	0	0	2	50	0	0	29	0	100	6	0
2503 Sparta Township Pct 3	4	9	1	166	0	0	1	85	0	0	53	1	139	6	1
2601 Spencer Township Pct 1	9	11	0	268	0	1	2	98	0	1	65	0	245	1	0
2701 Tyrone Township Pct 1	2	8	1	199	2	0	0	68	0	1	36	1	114	9	0
2702 Tyrone Township Pct 2	4	4	3	149	1	0	1	58	1	0	23	0	88	5	0
2801 Vergennes Township Pct 1	3	8	1	241	0	0	4	140	0	1	48	0	156	5	0
2802 Vergennes Township Pct 2	1	6	0	182	0	1	1	104	0	1	35	0	112	1	0

PRESIDENT OF THE UNITED STATES

VOTES PERCENT

VOTES PERCENT

Vote for not more than 1

01 = Hillary Clinton

02 = Roque Rocky De La Fuente

03 = Martin J. O'Malley

19,823 36.69

31 .06

85 .16

04 = Bernie Sanders

05 = Uncommitted

06 = Write-In

33,336 61.71

730 1.35

17 .03

	01	02	03	04	05	06
0101 Ada Township Pct 1	52	0	0	102	5	0
0102 Ada Township Pct 2	114	0	1	159	6	0
0103 Ada Township Pct 3	76	0	1	72	3	0
0104 Ada Township Pct 4	43	0	1	74	0	0
0105 Ada Township Pct 5	90	0	0	109	1	0
0106 Ada Township Pct 6	38	0	0	64	1	0
0107 Ada Township Pct 7	52	0	1	102	2	1
0108 Ada Township Pct 8	42	0	0	99	0	0
0201 Algoma Township Pct 1	34	0	0	82	8	0
0202 Algoma Township Pct 2	52	0	0	79	6	0
0203 Algoma Township Pct 3	58	0	1	108	9	0
0204 Algoma Township Pct 4	57	0	0	147	3	0
0205 Algoma Township Pct 5	53	0	0	132	3	0
0301 Alpine Township Pct 1	64	0	0	85	1	0
0302 Alpine Township Pct 2	79	0	1	141	7	0
0303 Alpine Township Pct 3	108	0	0	259	9	0
0304 Alpine Township Pct 4	76	0	0	155	6	0
0305 Alpine Township Pct 5	48	0	0	78	3	0
0306 Alpine Township Pct 6	69	0	1	188	0	0
0401 Bowne Township Pct 1	41	0	0	146	1	0
0501 Byron Township Pct 1	60	0	0	105	1	0
0502 Byron Township Pct 2	95	0	0	116	5	0
0503 Byron Township Pct 3	73	0	2	144	3	0
0505 Byron Township Pct 4 - 3	49	0	0	85	1	0
0506 Byron Township Pct 5	37	0	0	72	1	0
0507 Byron Township Pct 6	44	0	1	78	4	0
0508 Byron Township Pct 7	65	0	0	108	4	0
0509 Byron Township Pct 8	109	0	4	157	12	0
0601 Caledonia Township Pct 1	35	1	0	90	4	0
0602 Caledonia Township Pct 2	86	0	1	175	5	0
0603 Caledonia Township Pct 3	96	0	2	166	5	0
0604 Caledonia Township Pct 4	53	0	1	95	0	0
0605 Caledonia Township Pct 5	72	0	1	101	8	0
0701 Cannon Township Pct 1	45	1	1	182	0	0
0702 Cannon Township Pct 2	66	0	2	162	4	0
0703 Cannon Township Pct 3	66	0	0	137	1	0
0704 Cannon Township Pct 4	95	0	0	153	8	0
0705 Cannon Township Pct 5	69	0	1	115	2	0
0706 Cannon Township Pct 6	49	0	0	151	3	0
0801 Cascade Township Pct 1	65	1	0	73	2	0
0802 Cascade Township Pct 2	105	0	0	145	3	0
0803 Cascade Township Pct 3	154	0	0	167	4	0
0804 Cascade Township Pct 4	176	1	1	174	2	0
0805 Cascade Township Pct 5	55	0	0	85	0	0
0806 Cascade Township Pct 6	93	0	0	132	0	0
0807 Cascade Township Pct 7	93	0	0	138	0	1
0808 Cascade Township Pct 8	93	0	0	95	1	0
0901 Cedar Springs Precinct 1	70	0	1	157	8	0
1001 Courtland Township Pct 1	84	0	2	143	2	0
1002 Courtland Township Pct 2	61	0	0	134	5	0
1003 Courtland Township Pct 3	66	0	0	145	5	0
1111 EGR Ward 1 Pct 1	165	1	0	205	1	0
1112 EGR Ward 1 Pct 2	146	1	0	175	4	0

	VOTES	PERCENT		VOTES	PERCENT
PRESIDENT OF THE UNITED STATES					
Vote for not more than 1					
01 = Hillary Clinton	19,823	36.69	04 = Bernie Sanders	33,336	61.71
02 = Roque Rocky De La Fuente	31	.06	05 = Uncommitted	730	1.35
03 = Martin J. O'Malley	85	.16	06 = Write-In	17	.03

(CONTINUED FROM PREVIOUS PAGE)

	01	02	03	04	05	06
1123 EGR Ward 2 Pct 3	159	0	0	152	2	0
1124 EGR Ward 2 Pct 4	155	0	0	177	4	0
1135 EGR Ward 3 Pct 5	161	0	0	176	1	0
1136 EGR Ward 3 Pct 6	198	0	0	218	2	0
1201 Gaines Township Pct 1	52	0	1	94	1	0
1202 Gaines Township Pct 2	99	0	0	85	3	0
1203 Gaines Township Pct 3	65	1	1	146	1	0
1204 Gaines Township Pct 4	134	0	0	183	2	0
1205 Gaines Township Pct 5	112	1	1	189	1	1
1206 Gaines Township Pct 6	53	0	1	92	2	0
1207 Gaines Township Pct 7	71	0	0	151	0	0
1208 Gaines Township Pct 8	68	1	1	141	6	0
1209 Gaines Township Pct 9	120	0	1	118	1	0
1301 Grand Rapids W1 P1	92	0	0	336	0	1
1302 Grand Rapids W1 P2	66	0	0	140	2	0
1303 Grand Rapids W1 P3	184	0	1	253	8	0
1304 Grand Rapids W1 P4	200	0	0	263	3	0
1305 Grand Rapids W1 P5	65	0	1	257	2	0
1306 Grand Rapids W1 P6	164	0	0	243	12	0
1307 Grand Rapids W1 P7	60	0	0	115	3	1
1308 Grand Rapids W1 P8	104	0	0	237	2	0
1309 Grand Rapids W1 P9	97	0	1	217	3	0
1310 Grand Rapids W1 P10	125	1	1	263	8	0
1311 Grand Rapids W1 P11	65	0	0	135	1	0
1312 Grand Rapids W1 P12	84	0	1	199	5	0
1313 Grand Rapids W1 P13	82	0	0	203	0	0
1314 Grand Rapids W1 P14	77	1	1	333	6	0
1315 Grand Rapids W1 P15	115	1	0	135	3	0
1316 Grand Rapids W1 P16	130	0	0	139	2	0
1317 Grand Rapids W1 P17	132	1	1	291	5	0
1318 Grand Rapids W1 P18	88	0	0	70	2	0
1319 Grand Rapids W1 P19	93	0	1	266	9	0
1320 Grand Rapids W1 P20	178	0	0	281	13	0
1321 Grand Rapids W1 P21	104	0	0	184	10	0
1322 Grand Rapids W1 P22	43	0	0	51	0	0
1323 Grand Rapids W1 P23	106	0	0	177	12	0
1324 Grand Rapids W1 P24	126	1	1	95	2	0
1325 Grand Rapids W2 P25	72	1	0	348	2	0
1326 Grand Rapids W2 P26	93	0	0	272	4	0
1327 Grand Rapids W2 P27	98	0	0	249	10	0
1328 Grand Rapids W2 P28	112	0	1	350	0	1
1329 Grand Rapids W2 P29	74	0	2	231	3	0
1330 Grand Rapids W2 P30	166	0	0	355	2	0
1331 Grand Rapids W2 P31	102	0	1	384	7	0
1332 Grand Rapids W2 P32	86	0	1	203	2	0
1333 Grand Rapids W2 P33	92	0	1	279	4	0
1334 Grand Rapids W2 P34	242	2	1	248	4	0
1335 Grand Rapids W2 P35	165	0	0	284	5	1
1336 Grand Rapids W2 P36	67	0	0	136	3	0
1337 Grand Rapids W2 P37	144	0	0	430	7	0
1338 Grand Rapids W2 P38	127	0	0	375	0	0
1339 Grand Rapids W2 P39	80	0	0	237	0	0
1340 Grand Rapids W2 P40	181	0	0	471	3	0

	VOTES	PERCENT		VOTES	PERCENT
PRESIDENT OF THE UNITED STATES					
Vote for not more than 1					
01 = Hillary Clinton	19,823	36.69	04 = Bernie Sanders	33,336	61.71
02 = Roque Rocky De La Fuente	31	.06	05 = Uncommitted	730	1.35
03 = Martin J. O'Malley	85	.16	06 = Write-In	17	.03

(CONTINUED FROM PREVIOUS PAGE)

	01	02	03	04	05	06
1341 Grand Rapids W2 P41	141	0	0	310	7	0
1342 Grand Rapids W2 P42	141	0	0	358	5	0
1343 Grand Rapids W2 P43	108	0	1	224	8	0
1344 Grand Rapids W2 P44	141	0	1	209	17	0
1345 Grand Rapids W2 P45	191	0	1	222	11	0
1346 Grand Rapids W2 P46	189	0	0	194	5	0
1347 Grand Rapids W2 P47	209	0	0	222	8	0
1348 Grand Rapids W2 P48	79	0	0	313	0	0
1349 Grand Rapids W2 P49	143	0	0	420	1	0
1350 Grand Rapids W2 P50	197	0	0	577	1	0
1351 Grand Rapids W3 P51	167	0	0	145	3	0
1352 Grand Rapids W3 P52	88	0	0	200	1	0
1353 Grand Rapids W3 P53	163	1	0	221	4	0
1354 Grand Rapids W3 P54	135	0	0	128	2	0
1355 Grand Rapids W3 P55	191	3	0	254	0	0
1356 Grand Rapids W3 P56	180	1	1	211	5	0
1357 Grand Rapids W3 P57	146	0	0	119	2	0
1358 Grand Rapids W3 P58	138	0	0	147	4	0
1359 Grand Rapids W3 P59	219	0	0	342	4	0
1360 Grand Rapids W3 P60	268	1	0	449	4	0
1361 Grand Rapids W3 P61	124	0	1	183	1	0
1362 Grand Rapids W3 P62	226	0	0	172	2	0
1363 Grand Rapids W3 P63	203	0	0	161	0	0
1364 Grand Rapids W3 P64	134	0	1	184	4	0
1365 Grand Rapids W3 P65	166	0	1	135	5	0
1366 Grand Rapids W3 P66	245	0	1	136	0	0
1367 Grand Rapids W3 P67	298	0	2	169	6	0
1368 Grand Rapids W3 P68	217	0	0	273	0	0
1369 Grand Rapids W3 P69	142	0	1	114	3	0
1370 Grand Rapids W3 P70	179	0	0	105	2	0
1371 Grand Rapids W3 P71	179	0	1	237	3	0
1372 Grand Rapids W3 P72	82	0	0	155	3	0
1373 Grand Rapids W3 P73	110	0	0	175	1	0
1374 Grand Rapids W3 P74	128	0	0	162	3	0
1375 Grand Rapids W3 P75	156	0	1	140	2	2
1376 Grand Rapids W3 P76	144	0	0	196	4	0
1377 Grand Rapids W3 P77	146	0	1	176	8	0
1401 Grand Rapids Twp Pct 1	89	0	0	80	2	0
1402 Grand Rapids Twp Pct 2	122	0	0	165	4	0
1403 Grand Rapids Twp Pct 3	161	0	1	126	6	2
1404 Grand Rapids Twp Pct 4	50	0	2	74	1	0
1405 Grand Rapids Twp Pct 5	80	0	1	137	1	0
1406 Grand Rapids Twp Pct 6	116	0	0	155	0	0
1407 Grand Rapids Twp Pct 7	41	0	0	132	3	0
1408 Grand Rapids Twp Pct 8	97	0	0	127	1	0
1409 Grand Rapids Twp Pct 9	120	0	0	124	1	0
1601 Grattan Township Pct 1	57	0	0	100	0	0
1602 Grattan Township Pct 2	63	0	0	135	4	0
1801 Lowell Precinct 1	76	0	0	174	5	0
1802 Lowell Precinct 2	52	0	0	113	6	0
1901 Lowell Township Pct 1	102	0	0	202	6	0
1902 Lowell Township Pct 2	87	0	1	210	6	0
2001 Nelson Township Pct 1	68	0	0	118	1	0

PRESIDENT OF THE UNITED STATES

Vote for not more than 1

01 = Hillary Clinton
02 = Roque Rocky De La Fuente
03 = Martin J. O'Malley

VOTES PERCENT

19,823 36.69 04 = Bernie Sanders
31 .06 05 = Uncommitted
85 .16 06 = Write-In

VOTES PERCENT

33,336 61.71
730 1.35
17 .03

(CONTINUED FROM PREVIOUS PAGE)

	01	02	03	04	05	06
2002 Nelson Township Pct 2	56	0	1	77	1	0
2003 Nelson Township Pct 3	14	0	1	19	0	0
2101 Oakfield Township Pct 1	61	0	1	123	1	0
2102 Oakfield Township Pct 2	54	0	3	106	2	0
2103 Oakfield Township Pct 3	53	0	0	92	4	0
2201 Plainfield Twp Pct 1	116	0	0	229	11	0
2202 Plainfield Twp Pct 2	86	0	1	169	5	1
2203 Plainfield Twp Pct 3	106	0	1	227	7	1
2204 Plainfield Twp Pct 4	118	1	0	233	11	0
2205 Plainfield Twp Pct 5	118	0	2	236	11	0
2206 Plainfield Twp Pct 6	123	2	0	207	8	3
2207 Plainfield Twp Pct 7	125	0	2	194	5	0
2208 Plainfield Twp Pct 8	170	0	0	315	9	0
2209 Plainfield Twp Pct 9	93	1	1	201	8	0
2210 Plainfield Twp Pct 10	97	0	0	166	3	0
2211 Plainfield Twp Pct 11	96	0	1	152	8	0
2301 Rockford Precinct 1	121	0	0	211	9	0
2302 Rockford Precinct 2	129	0	1	261	4	0
2401 Solon Township Pct 1	57	0	0	101	4	0
2402 Solon Township Pct 2	80	2	1	145	5	0
2501 Sparta Township Pct 1	110	0	0	277	21	0
2502 Sparta Township Pct 2	61	2	1	89	2	0
2503 Sparta Township Pct 3	71	0	0	120	9	1
2601 Spencer Township Pct 1	127	0	0	207	9	0
2701 Tyrone Township Pct 1	75	0	0	113	0	0
2702 Tyrone Township Pct 2	37	0	0	83	4	0
2801 Vergennes Township Pct 1	49	0	0	133	2	0
2802 Vergennes Township Pct 2	62	0	0	142	4	0

KEWEENAW COUNTY, MICHIGAN

CANVASS OF VOTES CAST

PRESIDENTIAL PRIMARY ELECTION

MARCH 8, 2016

**CANVASSED BY THE BOARD OF COUNTY CANVASSERS
OF KEWEENAW COUNTY, MICHIGAN**

•

KEWEENANAW COUNTY, MICHIGAN
STATEMENT OF VOTES BY PARTY
MARCH 8, 2016

REPUBLICAN PARTY					
The whole number of votes given for the office of					
President of the United States was <i>Four hundred thirty five</i>			4	3	5
and they were given for the following named persons:					
Jeb Bush received <i>One</i>	votes		0	1	
Ben Carson received <i>Twelve</i>	votes		1	2	
Chris Christie received <i>One</i>	votes		0	1	
Ted Cruz received <i>One hundred five</i>	votes		1	0	5
Carley Fiorina received <i>One</i>	votes		0	1	
Lindsey Graham received <i>zero</i>	votes				0
Mike Huckabee received <i>zero</i>	votes				0
John R. Kasich received <i>Seventy six</i>	votes		7	6	
George Pataki received <i>zero</i>	votes				0
Rand Paul received <i>Two</i>	votes		0	2	
Marco Rubio received <i>Fifty</i>	votes		5	0	
Rick Santorum received <i>zero</i>	votes				0
Donald J. Trump received <i>One hundred eighty four</i>	votes		1	8	4
Uncommitted received <i>Three</i>	votes		0	3	
TOTAL			4	3	5

KEWEENANAW COUNTY, MICHIGAN
STATEMENT OF VOTES BY PARTY
MARCH 8, 2016

DEMOCRATIC PARTY				
The whole number of votes given for the office of				
President of the United States was <i>Three hundred twenty two</i>			<i>3</i>	<i>2 2</i>
and they were given for the following named persons:				
Hillary Clinton received <i>One hundred twenty eight</i>	votes		<i>1</i>	<i>2 8</i>
Roque Rocky De La Fuente received <i>zero</i>	votes			<i>0</i>
Martin J. O'Malley received <i>zero</i>	votes			<i>0</i>
Bernie Sanders received <i>One hundred eighty eight</i>	votes		<i>1</i>	<i>8 8</i>
Uncommitted received <i>six</i>	votes			<i>6</i>
TOTAL			<i>3</i>	<i>2 2</i>

KEWEENAW COUNTY, MICHIGAN
STATEMENT OF VOTES
MARCH 8, 2016 PRESIDENTIAL PRIMARY ELECTION

PRESIDENT OF THE UNITED STATES																
REPUBLICAN PARTY																
TOWNSHIPS	POLL BOOK TOTALS	JEB BUSH	BEN CARSON	CHRIS CHRISTIE	TED CRUZ	CARLY FIORINA	LINDSEY GRAHAM	MIKE HUCKABEE	JOHN R. KASICH	GEORGE PATAKI	RAND PAUL	MARCO RUBIO	RICK SANTORUM	DONALD J. TRUMP	UNCOMMITTED	TOTAL
ALLOUEZ	451	1	4	1	70	1	0	0	40	0	2	29	0	126	3	277
EAGLE HARBOR	126	0	4	0	13	0	0	0	14	0	0	10	0	27	0	68
GRANT	103	0	1	0	9	0	0	0	12	0	0	7	0	16	0	45
HOUGHTON	41	0	0	0	7	0	0	0	9	0	0	0	0	9	0	25
SHERMAN	38	0	3	0	6	0	0	0	1	0	0	4	0	6	0	20
TOTALS		1	12	1	105	1	0	0	76	0	2	50	0	184	3	435

KEWEENAW COUNTY, MICHIGAN
STATEMENT OF VOTES
MARCH 8, 2016 PRESIDENTIAL PRIMARY ELECTION

PRESIDENT OF THE UNITED STATES						
DEMOCRATIC PARTY						
TOWNSHIPS	HILLARY CLINTON	ROQUE ROCKY DE LA FUENTE	MARTIN J. O'MALLEY	BERNIE SANDERS	UNCOMMITTED	TOTALS
ALLOUEZ	75	0	0	94	5	174
EAGLE HARBOR	23	0	0	32	5	58
GRANT	18	0	0	40	0	58
HOUGHTON	3	0	0	13	0	16
SHERMAN	9	0	0	9	0	18
TOTALS	128	0	0	188	6	322

CERTIFICATE OF DETERMINATION

STATE OF MICHIGAN,)
COUNTY OF KEWEENAW) ss

We Do Hereby Certify, that the foregoing is a correct statement of the votes given in the County of Keweenaw for the office named in such statement and for the persons designated therein, and other matters submitted, at the Presidential Primary Election, held March 8, 2016.

In Witness Whereof, We have hereunto set our hands and affixed the Seal of the Circuit Court for the County of Keweenaw on March 9, 2016.

(SEAL)

Carol Patrick
Kenneth Kallus
Lorraine Bytner

BOARD OF
COUNTY
CANVASSERS

ATTEST:

Ann Carlson
Clerk of Board of County Canvassers

STATE OF MICHIGAN,)
COUNTY OF KEWEENAW) ss

We Hereby Certify, that the foregoing is a correct transcript of the statement of the Board of County Canvassers of the County of Keweenaw of the votes given in such County for the office named in said statement and for the persons designated therein, and other matters submitted, at the Presidential Primary Election held on March 8, 2016, so far as it relates to the votes cast for said office, as appears from the original statement on file in the office of County Clerk.

In Witness Whereof, We have hereunto set our hands and affixed the Seal of the Circuit Court for the County of Keweenaw on 3-9, 2016.

(SEAL)

Ann Carlson
County Clerk
Lorraine Bytner
Chairman of the County Board of Canvassers

Lake_March_2016_E

March 8, 2016

Precinct Report

Lake County

Official

Chase Township Precinct 1

Registration & Turnout 788

Election Day Turnout	267	33.88%
Manual Entry Turnout	0	0.00%
County Clerk Turnout	0	0.00%
Total...	267	33.88%

Republican Registration & Turnout 0

Election Day Turnout	205	0.00%
Manual Entry Turnout	0	0.00%
County Clerk Turnout	0	0.00%
Total...	205	0.00%

Democratic Registration & Turnout 0

Election Day Turnout	62	0.00%
Manual Entry Turnout	0	0.00%
County Clerk Turnout	0	0.00%
Total...	62	0.00%

Non Partisan Registration & Turnout 0

Election Day Turnout	0	0.00%
Manual Entry Turnout	0	0.00%
County Clerk Turnout	0	0.00%
Total...	0	0.00%

REP - PRESIDENT OF THE UNITED STATES (Final)

Under Vote: 0

Over Vote: 0

Jeb Bush	1	0.49%
Ben Carson	5	2.44%
Chris Christie	0	0.00%
Ted Cruz	56	27.32%
Carly Fiorina	0	0.00%
Lindsey Graham	0	0.00%
Mike Huckabee	2	0.98%
John R. Kasich	27	13.17%
George Pataki	0	0.00%
Rand Paul	0	0.00%
Marco Rubio	9	4.39%
Rick Santorum	0	0.00%
Donald J. Trump	104	50.73%
Uncommitted	1	0.49%
Write-In	0	0.00%
Total...	205	0.00%

DEM - PRESIDENT OF THE UNITED STATES (Final)

Under Vote: 0

Over Vote: 0

Hillary Clinton	17	27.42%
Roque Rocky De La Fuente	0	0.00%
Martin J. O'Malley	0	0.00%
Bernie Sanders	43	69.35%
Uncommitted	1	1.61%
Write-In	1	1.61%
Total...	62	100.00%

Lake_March_2016_E

March 8, 2016

Precinct Report

Lake County

Official

Cherry Valley Township Precinct 2

Registration & Turnout 380

Election Day Turnout	111	29.21%
Manual Entry Turnout	0	0.00%
County Clerk Turnout	0	0.00%
Total...	111	29.21%

Republican Registration & Turnout 0

Election Day Turnout	75	0.00%
Manual Entry Turnout	0	0.00%
County Clerk Turnout	0	0.00%
Total...	75	0.00%

Democratic Registration & Turnout 0

Election Day Turnout	36	0.00%
Manual Entry Turnout	0	0.00%
County Clerk Turnout	0	0.00%
Total...	36	0.00%

Non Partisan Registration & Turnout 0

Election Day Turnout	0	0.00%
Manual Entry Turnout	0	0.00%
County Clerk Turnout	0	0.00%
Total...	0	0.00%

REP - PRESIDENT OF THE UNITED STATES (Final)

Under Vote: 0

Over Vote: 0

Jeb Bush	1	1.33%
Ben Carson	3	4.00%
Chris Christie	0	0.00%
Ted Cruz	21	28.00%
Carly Fiorina	0	0.00%
Lindsey Graham	0	0.00%
Mike Huckabee	0	0.00%
John R. Kasich	14	18.67%
George Pataki	0	0.00%
Rand Paul	0	0.00%
Marco Rubio	3	4.00%
Rick Santorum	0	0.00%
Donald J. Trump	33	44.00%
Uncommitted	0	0.00%
Write-In	0	0.00%
Total...	75	0.00%

DEM - PRESIDENT OF THE UNITED STATES (Final)

Under Vote: 0

Over Vote: 0

Hillary Clinton	16	44.44%
Roque Rocky De La Fuente	0	0.00%
Martin J. O'Malley	0	0.00%
Bernie Sanders	20	55.56%
Uncommitted	0	0.00%
Write-In	0	0.00%
Total...	36	0.00%

Lake_March_2016_E

March 8, 2016

Precinct Report

Lake County

Official

Dover Township Precinct 3

Registration & Turnout 324

Election Day Turnout	117	36.11%
Manual Entry Turnout	0	0.00%
County Clerk Turnout	0	0.00%
Total...	117	36.11%

Republican Registration & Turnout 0

Election Day Turnout	79	0.00%
Manual Entry Turnout	0	0.00%
County Clerk Turnout	0	0.00%
Total...	79	0.00%

Democratic Registration & Turnout 0

Election Day Turnout	38	0.00%
Manual Entry Turnout	0	0.00%
County Clerk Turnout	0	0.00%
Total...	38	0.00%

Non Partisan Registration & Turnout 0

Election Day Turnout	0	0.00%
Manual Entry Turnout	0	0.00%
County Clerk Turnout	0	0.00%
Total...	0	0.00%

REP - PRESIDENT OF THE UNITED STATES (Final)

Under Vote: 0

Over Vote: 0

Jeb Bush	0	0.00%
Ben Carson	2	2.53%
Chris Christie	0	0.00%
Ted Cruz	27	34.18%
Carly Fiorina	0	0.00%
Lindsey Graham	0	0.00%
Mike Huckabee	0	0.00%
John R. Kasich	9	11.39%
George Pataki	0	0.00%
Rand Paul	1	1.27%
Marco Rubio	5	6.33%
Rick Santorum	0	0.00%
Donald J. Trump	33	41.77%
Uncommitted	2	2.53%
Write-In	0	0.00%
Total...	79	0.00%

DEM - PRESIDENT OF THE UNITED STATES (Final)

Under Vote: 0

Over Vote: 0

Hillary Clinton	14	36.84%
Roque Rocky De La Fuente	0	0.00%
Martin J. O'Malley	0	0.00%
Bernie Sanders	23	60.53%
Uncommitted	1	2.63%
Write-In	0	0.00%
Total...	38	0.00%

Lake_March_2016_E

March 8, 2016

Precinct Report

Lake County

Official

Eden Township Precinct 4

Registration & Turnout 376

Election Day Turnout	112	29.79%
Manual Entry Turnout	0	0.00%
County Clerk Turnout	0	0.00%
Total...	112	29.79%

Republican Registration & Turnout 0

Election Day Turnout	70	0.00%
Manual Entry Turnout	0	0.00%
County Clerk Turnout	0	0.00%
Total...	70	0.00%

Democratic Registration & Turnout 0

Election Day Turnout	42	0.00%
Manual Entry Turnout	0	0.00%
County Clerk Turnout	0	0.00%
Total...	42	0.00%

Non Partisan Registration & Turnout 0

Election Day Turnout	0	0.00%
Manual Entry Turnout	0	0.00%
County Clerk Turnout	0	0.00%
Total...	0	0.00%

REP - PRESIDENT OF THE UNITED STATES (Final)

Under Vote: 0

Over Vote: 0

Jeb Bush	0	0.00%
Ben Carson	1	1.43%
Chris Christie	0	0.00%
Ted Cruz	19	27.14%
Carly Fiorina	0	0.00%
Lindsey Graham	0	0.00%
Mike Huckabee	0	0.00%
John R. Kasich	8	11.43%
George Pataki	0	0.00%
Rand Paul	0	0.00%
Marco Rubio	2	2.86%
Rick Santorum	0	0.00%
Donald J. Trump	40	57.14%
Uncommitted	0	0.00%
Write-In	0	0.00%
Total...	70	0.00%

DEM - PRESIDENT OF THE UNITED STATES (Final)

Under Vote: 0

Over Vote: 0

Hillary Clinton	16	38.10%
Roque Rocky De La Fuente	0	0.00%
Martin J. O'Malley	0	0.00%
Bernie Sanders	24	57.14%
Uncommitted	2	4.76%
Write-In	0	0.00%
Total...	42	0.00%

Lake_March_2016_E

March 8, 2016

Precinct Report

Lake County

Official

Elk Township Precinct 5

Registration & Turnout 858

Election Day Turnout	275	32.05%
Manual Entry Turnout	0	0.00%
County Clerk Turnout	0	0.00%
Total...	275	32.05%

Republican Registration & Turnout 0

Election Day Turnout	175	0.00%
Manual Entry Turnout	0	0.00%
County Clerk Turnout	0	0.00%
Total...	175	0.00%

Democratic Registration & Turnout 0

Election Day Turnout	98	0.00%
Manual Entry Turnout	0	0.00%
County Clerk Turnout	0	0.00%
Total...	98	0.00%

Non Partisan Registration & Turnout 0

Election Day Turnout	2	0.00%
Manual Entry Turnout	0	0.00%
County Clerk Turnout	0	0.00%
Total...	2	0.00%

REP - PRESIDENT OF THE UNITED STATES (Final)

Under Vote: 0

Over Vote: 0

Jeb Bush	1	0.57%
Ben Carson	5	2.86%
Chris Christie	0	0.00%
Ted Cruz	32	18.29%
Carly Fiorina	0	0.00%
Lindsey Graham	0	0.00%
Mike Huckabee	0	0.00%
John R. Kasich	28	16.00%
George Pataki	0	0.00%
Rand Paul	0	0.00%
Marco Rubio	15	8.57%
Rick Santorum	0	0.00%
Donald J. Trump	89	50.86%
Uncommitted	4	2.29%
Write-In	1	0.57%
Total...	175	100.00%

DEM - PRESIDENT OF THE UNITED STATES (Final)

Under Vote: 0

Over Vote: 0

Hillary Clinton	40	40.82%
Roque Rocky De La Fuente	0	0.00%
Martin J. O'Malley	0	0.00%
Bernie Sanders	53	54.08%
Uncommitted	5	5.10%
Write-In	0	0.00%
Total...	98	0.00%

Lake_March_2016_E**March 8, 2016****Precinct Report****Lake County****Official****Elk Township Precinct 5****Kaleva Norman Dickson School District****(Final)**

Under Vote: 20

Over Vote: 0

YES	94	64.38%
NO	52	35.62%
Total...	146	100.00%

Ellsworth Township Precinct 6**Registration & Turnout****579**

Election Day Turnout	212	36.61%
Manual Entry Turnout	0	0.00%
County Clerk Turnout	0	0.00%
Total...	212	36.61%

Republican Registration & Turnout**0**

Election Day Turnout	147	0.00%
Manual Entry Turnout	0	0.00%
County Clerk Turnout	0	0.00%
Total...	147	0.00%

Democratic Registration & Turnout**0**

Election Day Turnout	65	0.00%
Manual Entry Turnout	0	0.00%
County Clerk Turnout	0	0.00%
Total...	65	0.00%

Non Partisan Registration & Turnout**0**

Election Day Turnout	0	0.00%
Manual Entry Turnout	0	0.00%
County Clerk Turnout	0	0.00%
Total...	0	0.00%

REP - PRESIDENT OF THE UNITED STATES**(Final)**

Under Vote: 0

Over Vote: 0

Jeb Bush	2	1.36%
Ben Carson	2	1.36%
Chris Christie	0	0.00%
Ted Cruz	36	24.49%
Carly Fiorina	0	0.00%
Lindsey Graham	0	0.00%
Mike Huckabee	0	0.00%
John R. Kasich	20	13.61%
George Pataki	0	0.00%
Rand Paul	0	0.00%
Marco Rubio	16	10.88%
Rick Santorum	0	0.00%
Donald J. Trump	69	46.94%
Uncommitted	2	1.36%
Write-In	0	0.00%
Total...	147	0.00%

DEM - PRESIDENT OF THE UNITED STATES**(Final)**

Under Vote: 0

Over Vote: 0

Hillary Clinton	25	38.46%
-----------------	----	--------

Lake_March_2016_E

March 8, 2016

Precinct Report

Lake County

Official

Ellsworth Township Precinct 6

DEM - PRESIDENT OF THE UNITED STATES		(Final)
Roque Rocky De La Fuente	0	0.00%
Martin J. O'Malley	0	0.00%
Bernie Sanders	39	60.00%
Uncommitted	1	1.54%
Write-In	0	0.00%
Total...	65	0.00%

Lake Township Precinct 7

Registration & Turnout		671
Election Day Turnout	190	28.32%
Manual Entry Turnout	0	0.00%
County Clerk Turnout	0	0.00%
Total...	190	28.32%

Republican Registration & Turnout		0
Election Day Turnout	127	0.00%
Manual Entry Turnout	0	0.00%
County Clerk Turnout	0	0.00%
Total...	127	0.00%

Democratic Registration & Turnout		0
Election Day Turnout	63	0.00%
Manual Entry Turnout	0	0.00%
County Clerk Turnout	0	0.00%
Total...	63	0.00%

Non Partisan Registration & Turnout		0
Election Day Turnout	0	0.00%
Manual Entry Turnout	0	0.00%
County Clerk Turnout	0	0.00%
Total...	0	0.00%

REP - PRESIDENT OF THE UNITED STATES		(Final)
Under Vote:	0	
Over Vote:	0	

Jeb Bush	1	0.79%
Ben Carson	1	0.79%
Chris Christie	0	0.00%
Ted Cruz	29	22.83%
Carly Fiorina	0	0.00%
Lindsey Graham	0	0.00%
Mike Huckabee	0	0.00%
John R. Kasich	23	18.11%
George Pataki	0	0.00%
Rand Paul	1	0.79%
Marco Rubio	6	4.72%
Rick Santorum	0	0.00%
Donald J. Trump	65	51.18%
Uncommitted	1	0.79%
Write-In	0	0.00%
Total...	127	0.00%

Lake_March_2016_E

March 8, 2016

Precinct Report

Lake County

Official

Lake Township Precinct 7

DEM - PRESIDENT OF THE UNITED STATES

(Final)

Under Vote: 0

Over Vote: 0

Hillary Clinton	29	46.03%
Roque Rocky De La Fuente	0	0.00%
Martin J. O'Malley	0	0.00%
Bernie Sanders	31	49.21%
Uncommitted	3	4.76%
Write-In	0	0.00%
Total...	63	0.00%

Newkirk Township Precinct 8

Registration & Turnout

475

Election Day Turnout	153	32.21%
Manual Entry Turnout	0	0.00%
County Clerk Turnout	0	0.00%
Total...	153	32.21%

Republican Registration & Turnout

0

Election Day Turnout	99	0.00%
Manual Entry Turnout	0	0.00%
County Clerk Turnout	0	0.00%
Total...	99	0.00%

Democratic Registration & Turnout

0

Election Day Turnout	54	0.00%
Manual Entry Turnout	0	0.00%
County Clerk Turnout	0	0.00%
Total...	54	0.00%

Non Partisan Registration & Turnout

0

Election Day Turnout	0	0.00%
Manual Entry Turnout	0	0.00%
County Clerk Turnout	0	0.00%
Total...	0	0.00%

REP - PRESIDENT OF THE UNITED STATES

(Final)

Under Vote: 0

Over Vote: 1

Jeb Bush	0	0.00%
Ben Carson	5	5.10%
Chris Christie	0	0.00%
Ted Cruz	23	23.47%
Carly Fiorina	0	0.00%
Lindsey Graham	0	0.00%
Mike Huckabee	0	0.00%
John R. Kasich	11	11.22%
George Pataki	0	0.00%
Rand Paul	1	1.02%
Marco Rubio	5	5.10%
Rick Santorum	0	0.00%
Donald J. Trump	53	54.08%
Uncommitted	0	0.00%
Write-In	0	0.00%
Total...	98	0.00%

Lake_March_2016_E

March 8, 2016

Precinct Report

Lake County

Official

Newkirk Township Precinct 8

DEM - PRESIDENT OF THE UNITED STATES (Final)

Under Vote: 0

Over Vote: 0

Hillary Clinton	26	48.15%
Roque Rocky De La Fuente	0	0.00%
Martin J. O'Malley	0	0.00%
Bernie Sanders	27	50.00%
Uncommitted	1	1.85%
Write-In	0	0.00%
Total...	54	0.00%

Peacock Township Precinct 10

Registration & Turnout 351

Election Day Turnout	151	43.02%
Manual Entry Turnout	0	0.00%
County Clerk Turnout	0	0.00%
Total...	151	43.02%

Republican Registration & Turnout 0

Election Day Turnout	76	0.00%
Manual Entry Turnout	0	0.00%
County Clerk Turnout	0	0.00%
Total...	76	0.00%

Democratic Registration & Turnout 0

Election Day Turnout	67	0.00%
Manual Entry Turnout	0	0.00%
County Clerk Turnout	0	0.00%
Total...	67	0.00%

Non Partisan Registration & Turnout 0

Election Day Turnout	8	0.00%
Manual Entry Turnout	0	0.00%
County Clerk Turnout	0	0.00%
Total...	8	0.00%

REP - PRESIDENT OF THE UNITED STATES (Final)

Under Vote: 0

Over Vote: 0

Jeb Bush	1	1.32%
Ben Carson	0	0.00%
Chris Christie	0	0.00%
Ted Cruz	25	32.89%
Carly Fiorina	0	0.00%
Lindsey Graham	0	0.00%
Mike Huckabee	0	0.00%
John R. Kasich	5	6.58%
George Pataki	0	0.00%
Rand Paul	0	0.00%
Marco Rubio	4	5.26%
Rick Santorum	0	0.00%
Donald J. Trump	41	53.95%
Uncommitted	0	0.00%
Write-In	0	0.00%
Total...	76	0.00%

Lake_March_2016_E

March 8, 2016

Precinct Report

Lake County

Official

Peacock Township Precinct 10

DEM - PRESIDENT OF THE UNITED STATES (Final)

Under Vote: 0

Over Vote: 0

Hillary Clinton	36	53.73%
Roque Rocky De La Fuente	0	0.00%
Martin J. O'Malley	0	0.00%
Bernie Sanders	27	40.30%
Uncommitted	4	5.97%
Write-In	0	0.00%
Total...	67	0.00%

Peacock Township Fire Protection Renewal (Final)

Under Vote: 2

Over Vote: 0

YES	87	58.39%
NO	62	41.61%
Total...	149	100.00%

Peacock Township General Ops Renewal (Final)

Under Vote: 3

Over Vote: 0

YES	74	50.00%
NO	74	50.00%
Total...	148	100.00%

Peacock Township General Ops Increase (Final)

Under Vote: 2

Over Vote: 0

YES	38	25.50%
NO	111	74.50%
Total...	149	100.00%

Pinora Township Precinct 11

Registration & Turnout 539

Election Day Turnout	166	30.80%
Manual Entry Turnout	0	0.00%
County Clerk Turnout	0	0.00%
Total...	166	30.80%

Republican Registration & Turnout 0

Election Day Turnout	107	0.00%
Manual Entry Turnout	0	0.00%
County Clerk Turnout	0	0.00%
Total...	107	0.00%

Democratic Registration & Turnout 0

Election Day Turnout	59	0.00%
Manual Entry Turnout	0	0.00%
County Clerk Turnout	0	0.00%
Total...	59	0.00%

Non Partisan Registration & Turnout 0

Election Day Turnout	0	0.00%
Manual Entry Turnout	0	0.00%
County Clerk Turnout	0	0.00%
Total...	0	0.00%

Lake_March_2016_E**March 8, 2016****Precinct Report****Lake County****Official****Pinora Township Precinct 11****REP - PRESIDENT OF THE UNITED STATES****(Final)**

Under Vote: 0

Over Vote: 0

Jeb Bush	0	0.00%
Ben Carson	0	0.00%
Chris Christie	0	0.00%
Ted Cruz	28	26.17%
Carly Fiorina	0	0.00%
Lindsey Graham	0	0.00%
Mike Huckabee	0	0.00%
John R. Kasich	16	14.95%
George Pataki	0	0.00%
Rand Paul	1	0.93%
Marco Rubio	3	2.80%
Rick Santorum	0	0.00%
Donald J. Trump	57	53.27%
Uncommitted	2	1.87%
Write-In	0	0.00%
Total...	107	0.00%

DEM - PRESIDENT OF THE UNITED STATES**(Final)**

Under Vote: 0

Over Vote: 0

Hillary Clinton	26	44.07%
Roque Rocky De La Fuente	0	0.00%
Martin J. O'Malley	0	0.00%
Bernie Sanders	29	49.15%
Uncommitted	4	6.78%
Write-In	0	0.00%
Total...	59	0.00%

Pleasant Plains Township Precinct 12**Registration & Turnout****1,249**

Election Day Turnout	307	24.58%
Manual Entry Turnout	0	0.00%
County Clerk Turnout	0	0.00%
Total...	307	24.58%

Republican Registration & Turnout**0**

Election Day Turnout	152	0.00%
Manual Entry Turnout	0	0.00%
County Clerk Turnout	0	0.00%
Total...	152	0.00%

Democratic Registration & Turnout**0**

Election Day Turnout	155	0.00%
Manual Entry Turnout	0	0.00%
County Clerk Turnout	0	0.00%
Total...	155	0.00%

Non Partisan Registration & Turnout**0**

Election Day Turnout	0	0.00%
Manual Entry Turnout	0	0.00%
County Clerk Turnout	0	0.00%
Total...	0	0.00%

March 8, 2016

Precinct Report

Lake County

Official

Pleasant Plains Township Precinct 12

REP - PRESIDENT OF THE UNITED STATES

(Final)

Under Vote: 0

Over Vote: 0

Jeb Bush	0	0.00%
Ben Carson	2	1.32%
Chris Christie	0	0.00%
Ted Cruz	27	17.76%
Carly Fiorina	0	0.00%
Lindsey Graham	0	0.00%
Mike Huckabee	0	0.00%
John R. Kasich	27	17.76%
George Pataki	0	0.00%
Rand Paul	0	0.00%
Marco Rubio	13	8.55%
Rick Santorum	0	0.00%
Donald J. Trump	80	52.63%
Uncommitted	3	1.97%
Write-In	0	0.00%
Total...	152	0.00%

DEM - PRESIDENT OF THE UNITED STATES

(Final)

Under Vote: 0

Over Vote: 1

Hillary Clinton	86	55.84%
Roque Rocky De La Fuente	1	0.65%
Martin J. O'Malley	0	0.00%
Bernie Sanders	65	42.21%
Uncommitted	2	1.30%
Write-In	0	0.00%
Total...	154	0.00%

Sauble Township Precinct 15

Registration & Turnout

302

Election Day Turnout	97	32.12%
Manual Entry Turnout	0	0.00%
County Clerk Turnout	0	0.00%
Total...	97	32.12%

Republican Registration & Turnout

0

Election Day Turnout	73	0.00%
Manual Entry Turnout	0	0.00%
County Clerk Turnout	0	0.00%
Total...	73	0.00%

Democratic Registration & Turnout

0

Election Day Turnout	24	0.00%
Manual Entry Turnout	0	0.00%
County Clerk Turnout	0	0.00%
Total...	24	0.00%

Non Partisan Registration & Turnout

0

Election Day Turnout	0	0.00%
Manual Entry Turnout	0	0.00%
County Clerk Turnout	0	0.00%
Total...	0	0.00%

Lake_March_2016_E

March 8, 2016

Precinct Report

Lake County

Official

Sauble Township Precinct 15

REP - PRESIDENT OF THE UNITED STATES (Final)

Under Vote: 0

Over Vote: 0

Jeb Bush	1	1.37%
Ben Carson	2	2.74%
Chris Christie	0	0.00%
Ted Cruz	11	15.07%
Carly Fiorina	0	0.00%
Lindsey Graham	0	0.00%
Mike Huckabee	0	0.00%
John R. Kasich	15	20.55%
George Pataki	1	1.37%
Rand Paul	0	0.00%
Marco Rubio	5	6.85%
Rick Santorum	0	0.00%
Donald J. Trump	37	50.68%
Uncommitted	1	1.37%
Write-In	0	0.00%
Total...	73	0.00%

DEM - PRESIDENT OF THE UNITED STATES (Final)

Under Vote: 0

Over Vote: 0

Hillary Clinton	12	50.00%
Roque Rocky De La Fuente	0	0.00%
Martin J. O'Malley	0	0.00%
Bernie Sanders	12	50.00%
Uncommitted	0	0.00%
Write-In	0	0.00%
Total...	24	0.00%

Sweetwater Township Precinct 16

Registration & Turnout 200

Election Day Turnout	69	34.50%
Manual Entry Turnout	0	0.00%
County Clerk Turnout	0	0.00%
Total...	69	34.50%

Republican Registration & Turnout 0

Election Day Turnout	37	0.00%
Manual Entry Turnout	0	0.00%
County Clerk Turnout	0	0.00%
Total...	37	0.00%

Democratic Registration & Turnout 0

Election Day Turnout	32	0.00%
Manual Entry Turnout	0	0.00%
County Clerk Turnout	0	0.00%
Total...	32	0.00%

Non Partisan Registration & Turnout 0

Election Day Turnout	0	0.00%
Manual Entry Turnout	0	0.00%
County Clerk Turnout	0	0.00%
Total...	0	0.00%

Lake_March_2016_E

March 8, 2016

Precinct Report

Lake County

Official

Sweetwater Township Precinct 16

REP - PRESIDENT OF THE UNITED STATES

(Final)

Under Vote: 0

Over Vote: 0

Jeb Bush	1	2.70%
Ben Carson	0	0.00%
Chris Christie	0	0.00%
Ted Cruz	9	24.32%
Carly Fiorina	0	0.00%
Lindsey Graham	0	0.00%
Mike Huckabee	0	0.00%
John R. Kasich	11	29.73%
George Pataki	0	0.00%
Rand Paul	0	0.00%
Marco Rubio	1	2.70%
Rick Santorum	0	0.00%
Donald J. Trump	15	40.54%
Uncommitted	0	0.00%
Write-In	0	0.00%
Total...	37	0.00%

DEM - PRESIDENT OF THE UNITED STATES

(Final)

Under Vote: 0

Over Vote: 0

Hillary Clinton	15	46.88%
Roque Rocky De La Fuente	0	0.00%
Martin J. O'Malley	0	0.00%
Bernie Sanders	17	53.13%
Uncommitted	0	0.00%
Write-In	0	0.00%
Total...	32	0.00%

Webber Township Precinct 17

Registration & Turnout

1,084

Election Day Turnout	246	22.69%
Manual Entry Turnout	0	0.00%
County Clerk Turnout	0	0.00%
Total...	246	22.69%

Republican Registration & Turnout

0

Election Day Turnout	105	0.00%
Manual Entry Turnout	0	0.00%
County Clerk Turnout	0	0.00%
Total...	105	0.00%

Democratic Registration & Turnout

0

Election Day Turnout	141	0.00%
Manual Entry Turnout	0	0.00%
County Clerk Turnout	0	0.00%
Total...	141	0.00%

Non Partisan Registration & Turnout

0

Election Day Turnout	0	0.00%
Manual Entry Turnout	0	0.00%
County Clerk Turnout	0	0.00%
Total...	0	0.00%

Lake_March_2016_E

March 8, 2016

Precinct Report

Lake County

Official

Webber Township Precinct 17

REP - PRESIDENT OF THE UNITED STATES (Final)

Under Vote: 0

Over Vote: 0

Jeb Bush	3	2.86%
Ben Carson	1	0.95%
Chris Christie	0	0.00%
Ted Cruz	28	26.67%
Carly Fiorina	0	0.00%
Lindsey Graham	0	0.00%
Mike Huckabee	0	0.00%
John R. Kasich	14	13.33%
George Pataki	0	0.00%
Rand Paul	0	0.00%
Marco Rubio	8	7.62%
Rick Santorum	1	0.95%
Donald J. Trump	50	47.62%
Uncommitted	0	0.00%
Write-In	0	0.00%
Total...	105	0.00%

DEM - PRESIDENT OF THE UNITED STATES (Final)

Under Vote: 0

Over Vote: 0

Hillary Clinton	83	58.87%
Roque Rocky De La Fuente	0	0.00%
Martin J. O'Malley	0	0.00%
Bernie Sanders	56	39.72%
Uncommitted	2	1.42%
Write-In	0	0.00%
Total...	141	0.00%

Yates Township Precinct 19

Registration & Turnout 791

Election Day Turnout	226	28.57%
Manual Entry Turnout	0	0.00%
County Clerk Turnout	0	0.00%
Total...	226	28.57%

Republican Registration & Turnout 0

Election Day Turnout	63	0.00%
Manual Entry Turnout	0	0.00%
County Clerk Turnout	0	0.00%
Total...	63	0.00%

Democratic Registration & Turnout 0

Election Day Turnout	160	0.00%
Manual Entry Turnout	0	0.00%
County Clerk Turnout	0	0.00%
Total...	160	0.00%

Non Partisan Registration & Turnout 0

Election Day Turnout	3	0.00%
Manual Entry Turnout	0	0.00%
County Clerk Turnout	0	0.00%
Total...	3	0.00%

Lake_March_2016_E

March 8, 2016

Precinct Report

Lake County

Official

Yates Township Precinct 19

REP - PRESIDENT OF THE UNITED STATES

(Final)

Under Vote: 0

Over Vote: 0

Jeb Bush	0	0.00%
Ben Carson	1	1.59%
Chris Christie	1	1.59%
Ted Cruz	11	17.46%
Carly Fiorina	0	0.00%
Lindsey Graham	0	0.00%
Mike Huckabee	0	0.00%
John R. Kasich	9	14.29%
George Pataki	0	0.00%
Rand Paul	0	0.00%
Marco Rubio	4	6.35%
Rick Santorum	0	0.00%
Donald J. Trump	37	58.73%
Uncommitted	0	0.00%
Write-In	0	0.00%
Total...	63	0.00%

DEM - PRESIDENT OF THE UNITED STATES

(Final)

Under Vote: 1

Over Vote: 0

Hillary Clinton	107	67.30%
Roque Rocky De La Fuente	0	0.00%
Martin J. O'Malley	0	0.00%
Bernie Sanders	48	30.19%
Uncommitted	4	2.52%
Write-In	0	0.00%
Total...	159	0.00%

Yates Township Road Millage

(Final)

Under Vote: 7

Over Vote: 0

YES	145	66.21%
NO	74	33.79%
Total...	219	100.00%

**OFFICIAL RESULTS
LAPEER COUNTY
PRESIDENTIAL PRIMARY AND SPECIAL GENERAL ELECTION
MARCH 8, 2016**

PRECINCT	Registered Voters	Ballots Cast	President of the United States									
			Republican Bush	Republican Carson	Republican Christie	Republican Cruz	Republican Fiorina	Republican Graham	Republican Huckabee	Republican Kasich	Republican Pataki	
City of Inlay City #1	989	332	2	7	0	56	0	0	0	22	0	
City of Inlay City #2	1,193	362	0	14	1	50	0	0	0	38	0	
City of Lapeer #1	1,601	542	6	8	1	65	0	0	0	66	0	
City of Lapeer #2	1,269	445	3	5	1	51	0	0	1	48	0	
City of Lapeer #3	1,252	402	4	12	0	59	1	0	0	48	0	
City of Lapeer #4	1,732	413	2	8	0	41	1	0	2	32	0	
Almont Township #1	2,066	794	2	4	1	116	0	0	0	102	0	
Almont Township #2	2,665	979	4	13	0	136	0	0	1	141	0	
Arcadia Township #1	2,413	998	4	14	1	153	0	0	0	119	0	
Attica Township #1	1,670	673	6	9	1	107	1	0	2	78	0	
Attica Township #2	1,869	736	3	9	2	121	0	0	0	78	0	
Burlington Township #1	1,054	329	0	4	2	67	0	0	1	36	0	
Burnside Township #1	1,342	463	2	10	1	82	1	0	3	50	0	
Deerfield Township #1	2,060	834	2	10	1	137	0	0	3	66	0	
Deerfield Township #2	2,183	816	4	13	2	102	0	0	4	77	1	
Dryden Township #1	1,870	863	3	11	2	126	1	0	1	125	0	
Dryden Township #2	1,814	872	2	11	1	122	2	0	0	124	0	
Elba Township #1	1,144	381	1	4	0	56	0	0	0	31	0	
Elba Township #2	1,356	585	1	8	3	78	0	1	0	72	0	
Elba Township #3	1,652	719	6	5	0	103	0	0	3	103	1	
Goodland Township #1	1,343	520	0	12	1	81	1	0	3	78	0	
Hadley Township #1	2,137	922	2	9	1	155	1	0	1	130	0	
Hadley Township #2	1,457	607	0	12	2	103	0	0	1	79	0	
Inlay Township #1	2,217	836	4	9	2	148	0	0	2	110	0	
Lapeer Township #1	1,510	677	0	9	0	106	0	0	0	76	0	
Lapeer Township #2	2,412	949	3	17	2	166	0	0	1	111	0	
Marathon Township #1	1,845	693	3	4	1	99	0	0	2	61	0	
Marathon Township #2	1,600	556	2	6	0	84	1	0	2	44	0	
Mayfield Township #1	1,972	795	1	11	1	127	1	0	0	95	0	
Mayfield Township #2	1,694	642	5	6	0	94	0	0	1	78	0	
Mayfield Township #3	2,361	846	5	7	0	114	0	0	0	138	1	
Metamora Township #1	1,879	832	1	7	0	151	0	0	0	142	0	
Metamora Township #2	1,470	620	2	7	1	99	0	0	1	74	0	
North Branch Township #1	2,694	871	7	10	1	147	0	0	0	113	0	
Oregon Township #1	2,231	875	3	8	1	113	0	0	2	107	1	
Oregon Township #2	2,312	862	2	10	1	122	1	0	0	81	0	
Rich Township #1	1,118	395	1	11	1	84	0	0	0	39	1	
City of Brown City #1	4	0	0	0	0	0	0	0	0	0	0	
Totals	65,450	25,036	98	334	35	3,821	12	1	34	3,012	5	

**OFFICIAL RESULTS
LAPEER COUNTY
PRESIDENTIAL PRIMARY AND SPECIAL GENERAL ELECTION
MARCH 8, 2016**

PRECINCT	President of the United States - continued									
	Republican Paul	Republican Rubio	Republican Santorum	Republican Trump	Republican Uncommitted	Democratic Clinton	Democratic De La Fuente	Democratic O'Malley	Democratic Sanders	Democratic Uncommitted
City of Imlay City #1	0	20	0	69	3	69	0	0	70	5
City of Imlay City #2	0	15	0	74	7	71	1	0	85	0
City of Lapeer #1	1	45	1	111	8	106	1	0	110	5
City of Lapeer #2	5	26	2	88	1	74	1	0	133	1
City of Lapeer #3	3	10	0	93	3	54	0	0	104	4
City of Lapeer #4	0	17	2	91	2	72	2	3	130	4
Almont Township #1	0	32	0	276	8	98	0	0	137	11
Almont Township #2	6	45	1	353	14	95	1	0	153	6
Arcadia Township #1	3	49	1	339	14	120	0	1	138	13
Attica Township #1	1	27	0	232	3	75	0	1	104	11
Attica Township #2	1	31	0	233	5	85	0	1	149	6
Burlington Township #1	1	14	2	108	7	27	0	1	52	2
Burnside Township #1	1	18	1	193	1	26	0	0	64	1
Deerfield Township #1	0	37	2	249	12	120	0	2	154	5
Deerfield Township #2	3	27	0	230	20	119	0	2	168	17
Dryden Township #1	4	35	3	286	16	75	0	5	130	10
Dryden Township #2	4	37	1	340	7	90	0	1	108	3
Elba Township #1	2	16	0	107	2	68	0	1	86	1
Elba Township #2	2	32	1	175	2	67	0	0	129	4
Elba Township #3	2	38	0	253	8	74	0	0	112	5
Goodland Township #1	1	25	1	186	7	54	0	0	62	0
Hadley Township #1	4	55	2	286	4	106	0	0	149	6
Hadley Township #2	1	22	0	163	2	68	0	1	146	2
Imlay Township #1	4	48	1	258	6	99	0	0	127	5
Lapeer Township #1	1	39	1	188	17	90	0	1	133	7
Lapeer Township #2	1	43	0	275	6	130	1	1	163	11
Marathon Township #1	5	23	1	178	6	115	1	2	159	7
Marathon Township #2	1	10	0	139	5	117	0	0	121	8
Mayfield Township #1	1	33	1	228	14	111	0	1	144	15
Mayfield Township #2	0	20	1	164	8	105	0	0	138	7
Mayfield Township #3	3	47	2	218	5	122	1	0	161	8
Metamora Township #1	2	42	0	260	8	82	0	1	127	3
Metamora Township #2	2	49	1	207	0	75	0	0	98	4
North Branch Township #1	3	43	1	244	14	101	0	0	155	9
Oregon Township #1	2	34	1	251	3	127	1	1	196	6
Oregon Township #2	3	36	1	185	10	184	0	0	196	9
Rich Township #1	0	20	1	116	3	54	0	0	59	0
City of Brown City #1	0	0	0	0	0	0	0	0	0	0
Totals	73	1160	32	7446	261	3325	10	26	4650	221

**OFFICIAL RESULTS
LAPEER COUNTY
PRESIDENTIAL PRIMARY AND SPECIAL GENERAL ELECTION
MARCH 8, 2016**

PRECINCT	State Representative			Deerfield Township		North Branch Township		Dryden Community Schools		Goodrich Area Schools	
	Republican	82nd District Democratic	Libertarian	Mosquito Abatement Proposition	Fire Protection Proposition	Millage Proposal	Millage Renewal				
	Howell	Guerrero Deluca	Spilker	Yes	No	Yes	No	Yes	No		
City of Inlay City #1	154	155	12								
City of Inlay City #2	132	189	14								
City of Lapeer #1	266	230	22								
City of Lapeer #2	202	195	28								
City of Lapeer #3	197	163	22								
City of Lapeer #4	170	200	23								
Almont Township #1	455	234	30			11	10				
Almont Township #2	567	281	51								
Arcadia Township #1	577	339	41								
Arcadia Township #2	380	235	26			11	9				
Attica Township #1	397	273	19			5	0				
Attica Township #2	228	79	13								
Burnside Township #1	319	88	30								
Deerfield Township #1	458	298	34	300	530						
Deerfield Township #2	409	342	43	327	482						
Dryden Township #1	535	230	48			415	330				
Dryden Township #2	541	232	46			348	360				
Elba Township #1	195	141	20								
Elba Township #2	338	205	23								
Elba Township #3	429	194	41								
Goodland Township #1	321	150	25					26	18		
Hadley Township #1	532	266	63					191	142		
Hadley Township #2	326	198	40								
Inlay Township #1	482	289	36								
Lapeer Township #1	403	210	29								
Lapeer Township #2	526	335	44								
Marathon Township #1	370	256	30								
Marathon Township #2	259	249	19								
Mayfield Township #1	439	296	25								
Mayfield Township #2	321	269	30								
Mayfield Township #3	431	331	38								
Metamora Township #1	520	218	45			29	46				
Metamora Township #2	367	188	23								
North Branch Township #1	532	281	23			527	315				
Oregon Township #1	457	352	33								
Oregon Township #2	409	369	47								
Rich Township #1	243	120	18								
City of Brown City #1	0	0	0								
Totals	13907	8680	1154	627	1012	527	315	819	755	217	160

**OFFICIAL RESULTS
LAPEER COUNTY
PRESIDENTIAL PRIMARY AND SPECIAL GENERAL ELECTION
MARCH 8, 2016**

PRECINCT	Kingson Community School				Lakeville Community Schools				Mayville Community Schools				GLTA			
	Bonding Proposal		Millage Renewal		Millage Renewal		Millage Renewal		Millage Renewal		Renewal Millage		Yes		No	
City of Imlay City #1	Yes	No	Yes	No	Yes	No	Yes	No	Yes	No	Yes	No	Yes	No	Yes	No
City of Imlay City #2																
City of Lapeer #1													447	84		
City of Lapeer #2													351	77		
City of Lapeer #3													313	79		
City of Lapeer #4													327	78		
Almont Township #1																
Almont Township #2																
Arcadia Township #1																
Attica Township #1																
Attica Township #2																
Burlington Township #1	1	2	3	0					2	2						
Burnside Township #1																
Deerfield Township #1													593	227		
Deerfield Township #2													577	224		
Dryden Township #1																
Dryden Township #2																
Elba Township #1																
Elba Township #2													300	73		
Elba Township #3													439	126		
Goodland Township #1													491	198		
Hadley Township #1																
Hadley Township #2																
Imlay Township #1																
Lapeer Township #1																
Lapeer Township #2																
Marathon Township #1													523	133		
Marathon Township #2													712	207		
Mayfield Township #1																
Mayfield Township #2																
Mayfield Township #3																
Mayfield Township #4													601	162		
Metamora Township #1													489	140		
Metamora Township #2													662	166		
North Branch Township #1																
Oregon Township #1																
Oregon Township #2													665	184		
Rich Township #1													70	73		
Rich Township #2																
City of Brown City #1																
Totals	1	2	3	0	796	722	72	74	8121	2368						

OFFICIAL RESULTS

IN WITNESS WHEREOF, We have hereunto set our hands and affixed the Seal of the Circuit Court for the County of Lapeer this 10th day of March, in the year Two Thousand and Sixteen.

Harry D. Aker
Bruce C. Crook
Teressa M. Connolly

ATTEST:

[Signature]
Clerk of the Board of Canvassers

Harry D. Aker
Chairman of the Board of Canvassers

We Do Hereby Certify, That the foregoing is a correct statement of the votes given in Lapeer County for the offices named in such statement and for the persons designated therein, and other matters submitted at the **Presidential Primary and Special General Election**, held on Tuesday, March 8, 2016

IN WITNESS WHEREOF, We have hereunto set our hands and affixed the Seal of the Circuit Court for the County of Lapeer this 10th day of March, in the year Two Thousand and Sixteen.

Harry D. Aker
Bruce C. Crook
Teressa M. Connolly

ATTEST:

[Signature]
Clerk of the Board of Canvassers

Harry D. Aker
Chairman of the Board of Canvassers

We Do Hereby Certify, That the foregoing is a correct transcript of the statement of the Board of County Canvassers of the County of Lapeer, of the votes given in such County for the offices named in said statement and for the persons designated therein, and other matters submitted at the **Presidential Primary and Special General Election**, Tuesday, March 8, 2016, so far as it relates to the votes cast for said office, as appears from the original statement on file in the office of the County Clerk.

IN WITNESS WHEREOF, We have hereunto set our hands and affixed the Seal of the Circuit Court for the County of Lapeer this 10th day of March, in the year Two Thousand and Sixteen.

Harry D. Aker
Bruce C. Crook
Teressa M. Connolly

ATTEST:

[Signature]
Clerk of the Board of Canvassers

Harry D. Aker
Chairman of the Board of Canvassers

Final as of March 10, 2016

2016 PRESIDENTIAL ELECTION TOTALS
 LEELANAU COUNTY, TUESDAY, MARCH 8, 2016
 STATEMENT OF VOTES - OFFICIAL RESULTS

PRECINCT	POLL BOOK TOTAL	TIME	NUMBER OF REG. VOTERS	% of Turnout
BINGHAM	1045	8:36	2214	47%
CENTERVILLE	434	8:50	1052	41%
CLEVELAND	400	8:05	980	41%
ELMWOOD #1	895	8:15	2543	49%
ELMWOOD #1 AV	353	8:09		
ELMWOOD #2	506	8:02	1446	45%
ELMWOOD #2 AV	146	8:09		
EMPIRE	585	9:50	1171	50%
GLEN ARBOR	393	8:30	896	44%
KASSON	529	8:19	1265	42%
LEELANAU	971	8:42	2033	48%
LELAND	835	8:12	1854	45%
OLON	572	8:15	1389	41%
SUTTONS BAY	1021	8:07	2522	40%
CITY OF TC	86	10:24	225	38%
TOTAL	8,771		19590	45%

2016 PRESIDENTIAL ELECTION TOTALS
LEELANAU COUNTY, TUESDAY, MARCH 8, 2016
STATEMENT OF VOTES
OFFICIAL RESULTS

PRECINCT	REPUBLICAN PARTY														Totals
	Jeb Bush	Ben Carson	Chris Christie	Ted Cruz	Carly Fiorina	Lindsey Graham	Mike Huckabee	John R. Kasich	George Pataki	Rand Paul	Marco Rubio	Rick Santorum	Donald J. Trump	Uncommitted	
BINGHAM	5	13	1	134	0	0	1	154	1	2	61	0	228	25	625
CENTERVILLE	0	5	1	44	0	0	0	61	0	1	20	0	72	0	204
CLEVELAND	2	2	1	62	0	0	0	43	0	1	18	0	74	3	206
ELMWOOD #1	1	2	0	136	0	0	0	141	0	2	49	0	151	3	485
ELMWOOD #1 AV	8	8	2	48	2	0	1	30	0	1	34	0	64	20	218
ELMWOOD #2	0	2	0	77	0	0	0	96	1	1	23	0	93	0	293
ELMWOOD #2 AV	1	1	0	13	0	0	0	18	0	0	24	1	34	4	96
EMPIRE	3	8	0	66	0	0	0	82	0	2	27	0	93	7	288
GLEN ARBOR	2	1	0	39	0	0	0	87	0	0	33	0	71	0	233
KASSON	1	3	1	93	0	0	0	53	0	1	22	0	116	1	291
LEELANAU	9	3	3	89	1	0	2	121	0	1	66	0	149	14	458
LELAND	10	15	5	119	2	0	1	135	0	2	62	0	146	11	508
SOLOIN	3	6	0	110	0	0	0	74	0	0	36	1	127	1	358
SUTTONS BAY	3	10	4	119	2	1	2	138	1	1	66	2	182	19	550
CITY OF TC	1	0	0	11	0	0	0	18	0	0	1	0	13	2	46
TOTAL	49	79	18	1,160	7	1	7	1,251	3	15	542	4	1,613	110	4,859

2016 PRESIDENTIAL ELECTION TOTALS
 LEELANAU COUNTY, TUESDAY, MARCH 8, 2016
 STATEMENT OF VOTES
 OFFICIAL RESULTS

PRECINCT	DEMOCRATIC PARTY						Totals
	Hillary Clinton	Roque Rocky De La Fuente	Martin J. O'Malley	Bernie Sanders	Uncommitted		
BINGHAM	170	1	1	242	6		420
CENTERVILLE	72	0	0	157	1		230
CLEVELAND	69	0	1	124	0		194
ELMWOOD #1	97	0	1	311	1		410
ELMWOOD #1 AV	85	0	0	40	6		131
ELMWOOD #2	63	0	0	150	0		213
ELMWOOD #2 AV	31	0	0	14	5		50
EMPIRE	125	0	1	158	10		294
GLEN ARBOR	72	0	0	86	2		160
KASSON	75	0	1	156	3		235
LEELANAU	213	0	2	270	4		489
LELAND	131	1	1	188	3		324
OLON	76	0	0	138	0		214
SUTTONS BAY	164	0	0	303	2		469
CITY OF TC	16	0	0	23	1		40
TOTAL	1,459	2	8	2,360	44		3,873

**2016 PRESIDENTIAL ELECTION TOTALS
LEELANAU COUNTY, TUESDAY, MARCH 8, 2016
STATEMENT OF VOTES
OFFICIAL RESULTS**

Northport Public School

PRECINCT	YES	NO	TOTALS
LEELANAU	563	375	938

**MILLAGE PROPOSAL, BUILDING AND SITE
SINKING FUND TAX LEVY**

Shall the limitation on the amount of taxes which may be assessed against all property in Northport Public School, Leelanau County, Michigan, be increased by and the board of education be authorized to levy not to exceed 1.25 mills (\$1.25 on each \$1,000 of taxable valuation) for a period of 5 years, 2016 to 2020 inclusive, to create a sinking fund for the construction or repair of school buildings and all other purposes authroized by law; the estimate of the revenue the school district will collect if the millage is approved and levied in 2016 is approximately \$491,000?

YES


NO


State of Michigan }
 }
County of Leelanau }


We Do Hereby Certify, that the foregoing is a correct transcript of the statement of the Board of County Canvassers of the County of Leelanau of the votes given in said County and/or Township for the proposals submitted at the Election held on March 8, 2016, so far as it relates to the votes cast, as appears from the original statement on file in the office of the County Clerk.


In Witness Whereof, we have hereunto set our hands and affixed the Seal of the Circuit Court for the County of Leelanau on March 10, 2016.

BOARD OF COUNTY CANVASSERS



Eric Lind, Chairman


Donna L. Dodd, Vice-Chairman


Karan Josephus, Alternate Member
For Susan Quinlan, Member (absent with prior notice)


Robert E. Marshall, Member

In Witness Whereof, we have hereunto set our hands and affixed the seal of the Circuit Court for the County of Leelanau on March 10, 2016.


Michelle L. Crocker, Leelanau County Clerk
Clerk, Board of County Canvassers


Eric Lind, Chairman
Board of County Canvassers

Attest:




Michelle L. Crocker, Leelanau Co Clerk
Clerk, Board of County Canvassers

Statement of Votes Cast
 Lenawee County, MI
 2016 Presidential Primary
 SOVC For Jurisdiction Wide, All Counters, All Races

Date: 03/10/16
 Time: 13:51:49
 Page: 1 of 32

	TURN OUT		
	Reg. Voters	Cards Cast	% Turnout
Jurisdiction Wide			
City of Adrian, Precinct 1			
Polling	2246	644	28.67%
AVCB (if used)	2246	0	0.00%
Total	2246	644	28.67%
City of Adrian, Precinct 2			
Polling	2215	350	15.80%
AVCB (if used)	2215	0	0.00%
Total	2215	350	15.80%
City of Adrian, Precinct 3			
Polling	2170	358	16.50%
AVCB (if used)	2170	0	0.00%
Total	2170	358	16.50%
City of Adrian, Precinct 4			
Polling	2342	820	35.01%
AVCB (if used)	2342	0	0.00%
Total	2342	820	35.01%
City of Adrian, Precinct 5			
Polling	2509	616	24.55%
AVCB (if used)	2509	0	0.00%
Total	2509	616	24.55%
City of Adrian, Precinct 6			
Polling	2490	602	24.18%
AVCB (if used)	2490	0	0.00%
Total	2490	602	24.18%
City of Hudson, Precinct 1			
Polling	1533	390	25.44%
AVCB (if used)	1533	0	0.00%
Total	1533	390	25.44%
City of Morenci, Precinct 1			
Polling	1655	361	21.81%
AVCB (if used)	1655	0	0.00%
Total	1655	361	21.81%
City of Tecumseh, Precinct 1			
Polling	1614	723	44.80%
AVCB (if used)	1614	0	0.00%
Total	1614	723	44.80%
City of Tecumseh, Precinct 2			
Polling	1509	638	42.28%
AVCB (if used)	1509	0	0.00%
Total	1509	638	42.28%
City of Tecumseh, Precinct 3			
Polling	1546	572	37.00%
AVCB (if used)	1546	0	0.00%
Total	1546	572	37.00%
City of Tecumseh, Precinct 4			
Polling	1707	643	37.67%
AVCB (if used)	1707	0	0.00%
Total	1707	643	37.67%
Charter Township of Adrian, Precinct 1			
Polling	2470	942	38.14%
AVCB (if used)	2470	0	0.00%
Total	2470	942	38.14%
Charter Township of Adrian, Precinct 2			
Polling	2407	773	32.11%
AVCB (if used)	2407	0	0.00%
Total	2407	773	32.11%
Blissfield Township, Precinct 1			
Polling	487	177	36.34%
AVCB (if used)	487	0	0.00%
Total	487	177	36.34%

Statement of Votes Cast
Lenawee County, MI
2016 Presidential Primary
SOVC For Jurisdiction Wide, All Counters, All Races

Date:03/10/16
Time:13:51:49
Page:2 of 32

	TURN OUT		
	Reg. Voters	Cards Cast	% Turnout
Blissfield Township, Precinct 2			
Polling	2399	835	34.81%
AVCB (if used)	2399	0	0.00%
Total	2399	835	34.81%
Cambridge Township, Precinct 1			
Polling	1698	603	35.51%
AVCB (if used)	1698	0	0.00%
Total	1698	603	35.51%
Cambridge Township, Precinct 2			
Polling	1531	500	32.66%
AVCB (if used)	1531	0	0.00%
Total	1531	500	32.66%
Cambridge Township, Precinct 3			
Polling	1212	448	36.96%
AVCB (if used)	1212	0	0.00%
Total	1212	448	36.96%
Clinton Township, Precinct 1			
Polling	964	301	31.22%
AVCB (if used)	964	42	4.36%
Total	964	343	35.58%
Clinton Township, Precinct 2			
Polling	1791	578	32.27%
AVCB (if used)	1791	53	2.96%
Total	1791	631	35.23%
Deerfield Township, Precinct 1			
Polling	1082	310	28.65%
AVCB (if used)	1082	0	0.00%
Total	1082	310	28.65%
Dover Township, Precinct 1			
Polling	1202	346	28.79%
AVCB (if used)	1202	0	0.00%
Total	1202	346	28.79%
Fairfield Township, Precinct 1			
Polling	1272	367	28.85%
AVCB (if used)	1272	0	0.00%
Total	1272	367	28.85%
Franklin Township, Precinct 1			
Polling	2337	832	35.60%
AVCB (if used)	2337	0	0.00%
Total	2337	832	35.60%
Hudson Township, Precinct 1			
Polling	1224	341	27.86%
AVCB (if used)	1224	0	0.00%
Total	1224	341	27.86%
Macon Township, Precinct 1			
Polling	1051	463	44.05%
AVCB (if used)	1051	0	0.00%
Total	1051	463	44.05%
Charter Township of Madison, Precinct 1			
Polling	1927	428	22.21%
AVCB (if used)	1927	0	0.00%
Total	1927	428	22.21%
Charter Township of Madison, Precinct 2			
Polling	1447	518	35.80%
AVCB (if used)	1447	0	0.00%
Total	1447	518	35.80%
Charter Township of Madison, Precinct 3			
Polling	1281	467	36.46%
AVCB (if used)	1281	0	0.00%
Total	1281	467	36.46%
Medina Township, Precinct 1			

Statement of Votes Cast
 Lenawee County, MI
 2016 Presidential Primary
 SOVC For Jurisdiction Wide, All Counters, All Races

Date:03/10/16

Time:13:51:49

Page:3 of 32

	TURN OUT		
	Reg Voters	Cards Cast	% Turnout
Polling	859	198	23.05%
AVCB (if used)	859	0	0.00%
Total	859	198	23.05%
Ogden Township, Precinct 1			
Polling	744	249	33.47%
AVCB (if used)	744	0	0.00%
Total	744	249	33.47%
Palmyra Township, Precinct 1			
Polling	1609	520	32.32%
AVCB (if used)	1609	0	0.00%
Total	1609	520	32.32%
Charter Township of Raisin, Precinct 1			
Polling	3109	999	32.13%
AVCB (if used)	3109	0	0.00%
Total	3109	999	32.13%
Charter Township of Raisin, Precinct 2			
Polling	2592	899	34.68%
AVCB (if used)	2592	0	0.00%
Total	2592	899	34.68%
Ridgeway Township, Precinct 1			
Polling	1106	449	40.60%
AVCB (if used)	1106	0	0.00%
Total	1106	449	40.60%
Riga Township, Precinct 1			
Polling	1074	379	35.29%
AVCB (if used)	1074	0	0.00%
Total	1074	379	35.29%
Rollin Township, Precinct 1			
Polling	2413	778	32.24%
AVCB (if used)	2413	0	0.00%
Total	2413	778	32.24%
Rome Township, Precinct 1			
Polling	1350	359	26.59%
AVCB (if used)	1350	0	0.00%
Total	1350	359	26.59%
Seneca Township, Precinct 1			
Polling	851	213	25.03%
AVCB (if used)	851	0	0.00%
Total	851	213	25.03%
Tecumseh Township, Precinct 1			
Polling	1678	658	39.21%
AVCB (if used)	1678	0	0.00%
Total	1678	658	39.21%
Woodstock Township, Precinct 1			
Polling	1867	531	28.44%
AVCB (if used)	1867	0	0.00%
Total	1867	531	28.44%
Woodstock Township, Precinct 2			
Polling	998	225	22.55%
AVCB (if used)	998	0	0.00%
Total	998	225	22.55%
WASHTENAW Bridgewater Twp P1			
Polling	536	214	39.93%
AVCB (if used)	536	0	0.00%
Total	536	214	39.93%
WASHTENAW Manchester Twp P2			
Polling	263	93	35.36%
AVCB (if used)	263	0	0.00%
Total	263	93	35.36%
WASHTENAW Saline Twp P1			
Polling	69	24	34.78%

Statement of Votes Cast
 Lenawee County, MI
 2016 Presidential Primary
 SOVC For Jurisdiction Wide, All Counters, All Races

Date:03/10/16
 Time:13:51:49
 Page:4 of 32

	TURN OUT		
	Reg. Voters	Cards Cast	% Turnout
AVCB (if used)	69	0	0.00%
Total	69	24	34.78%
Total			
Polling	72436	22734	31.38%
AVCB (if used)	72436	95	0.13%
Total	72436	22829	31.52%

Statement of Votes Cast
Lenawee County, MI
2016 Presidential Primary
SOVC For Jurisdiction Wide, All Counters, All Races

Date: 03/10/16
Time: 13:51:49
Page: 5 of 32

	REP President						
	Reg. Voters	Times Counted	Total Votes	Jeb Bush (REP)	Ben Carson (REP)	Chris Christie (REP)	Ted Cruz (REP)
Jurisdiction Wide							
City of Adrian, Precinct 1							
Polling	2246	198	198	6 3.03%	5 2.53%	0 0.00%	56 28.28%
AVCB (if used)	2246	0	0	0 -	0 -	0 -	0 -
Total	2246	198	198	6 3.03%	5 2.53%	0 0.00%	56 28.28%
City of Adrian, Precinct 2							
Polling	2215	141	141	3 2.13%	1 0.71%	0 0.00%	33 23.40%
AVCB (if used)	2215	0	0	0 -	0 -	0 -	0 -
Total	2215	141	141	3 2.13%	1 0.71%	0 0.00%	33 23.40%
City of Adrian, Precinct 3							
Polling	2170	135	134	2 1.49%	4 2.99%	0 0.00%	48 35.82%
AVCB (if used)	2170	0	0	0 -	0 -	0 -	0 -
Total	2170	135	134	2 1.49%	4 2.99%	0 0.00%	48 35.82%
City of Adrian, Precinct 4							
Polling	2342	453	453	7 1.55%	9 1.99%	2 0.44%	111 24.50%
AVCB (if used)	2342	0	0	0 -	0 -	0 -	0 -
Total	2342	453	453	7 1.55%	9 1.99%	2 0.44%	111 24.50%
City of Adrian, Precinct 5							
Polling	2509	301	300	0 0.00%	8 2.67%	2 0.67%	76 25.33%
AVCB (if used)	2509	0	0	0 -	0 -	0 -	0 -
Total	2509	301	300	0 0.00%	8 2.67%	2 0.67%	76 25.33%
City of Adrian, Precinct 6							
Polling	2490	337	337	6 1.78%	4 1.19%	0 0.00%	96 28.49%
AVCB (if used)	2490	0	0	0 -	0 -	0 -	0 -
Total	2490	337	337	6 1.78%	4 1.19%	0 0.00%	96 28.49%
City of Hudson, Precinct 1							
Polling	1533	272	272	2 0.74%	6 2.21%	0 0.00%	60 22.06%
AVCB (if used)	1533	0	0	0 -	0 -	0 -	0 -
Total	1533	272	272	2 0.74%	6 2.21%	0 0.00%	60 22.06%
City of Morenci, Precinct 1							
Polling	1655	242	242	1 0.41%	3 1.24%	0 0.00%	75 30.99%
AVCB (if used)	1655	0	0	0 -	0 -	0 -	0 -
Total	1655	242	242	1 0.41%	3 1.24%	0 0.00%	75 30.99%
City of Tecumseh, Precinct 1							
Polling	1614	412	411	5 1.22%	6 1.46%	1 0.24%	100 24.33%
AVCB (if used)	1614	0	0	0 -	0 -	0 -	0 -
Total	1614	412	411	5 1.22%	6 1.46%	1 0.24%	100 24.33%
City of Tecumseh, Precinct 2							
Polling	1509	395	393	7 1.78%	9 2.29%	0 0.00%	93 23.66%
AVCB (if used)	1509	0	0	0 -	0 -	0 -	0 -
Total	1509	395	393	7 1.78%	9 2.29%	0 0.00%	93 23.66%
City of Tecumseh, Precinct 3							
Polling	1546	293	293	1 0.34%	6 2.05%	1 0.34%	76 25.94%
AVCB (if used)	1546	0	0	0 -	0 -	0 -	0 -
Total	1546	293	293	1 0.34%	6 2.05%	1 0.34%	76 25.94%
City of Tecumseh, Precinct 4							
Polling	1707	353	352	5 1.42%	8 2.27%	1 0.28%	86 24.43%
AVCB (if used)	1707	0	0	0 -	0 -	0 -	0 -
Total	1707	353	352	5 1.42%	8 2.27%	1 0.28%	86 24.43%
Charter Township of Adrian, Precinct 1							
Polling	2470	659	658	6 0.91%	15 2.28%	1 0.15%	161 24.47%
AVCB (if used)	2470	0	0	0 -	0 -	0 -	0 -
Total	2470	659	658	6 0.91%	15 2.28%	1 0.15%	161 24.47%
Charter Township of Adrian, Precinct 2							
Polling	2407	489	489	1 0.20%	8 1.64%	0 0.00%	130 26.58%
AVCB (if used)	2407	0	0	0 -	0 -	0 -	0 -
Total	2407	489	489	1 0.20%	8 1.64%	0 0.00%	130 26.58%
Blissfield Township, Precinct 1							
Polling	487	132	130	0 0.00%	3 2.31%	0 0.00%	37 28.46%
AVCB (if used)	487	0	0	0 -	0 -	0 -	0 -
Total	487	132	130	0 0.00%	3 2.31%	0 0.00%	37 28.46%

Statement of Votes Cast
Lenawee County, MI
2016 Presidential Primary
SOVC For Jurisdiction Wide, All Counters, All Races

Date:03/10/16

Time:13:51:49

Page:6 of 32

	REP President										
	Reg. Voters	Times Counted	Total Votes	Jeb Bush (REP)		Ben Carson (REP)		Chris Christie (REP)		Ted Cruz (REP)	
Blissfield Township, Precinct 2											
Polling	2399	600	600	3	0.50%	9	1.50%	1	0.17%	211	35.17%
AVCB (if used)	2399	0	0	0	-	0	-	0	-	0	-
Total	2399	600	600	3	0.50%	9	1.50%	1	0.17%	211	35.17%
Cambridge Township, Precinct 1											
Polling	1698	416	415	4	0.96%	4	0.96%	0	0.00%	103	24.82%
AVCB (if used)	1698	0	0	0	-	0	-	0	-	0	-
Total	1698	416	415	4	0.96%	4	0.96%	0	0.00%	103	24.82%
Cambridge Township, Precinct 2											
Polling	1531	318	318	1	0.31%	6	1.89%	0	0.00%	63	19.81%
AVCB (if used)	1531	0	0	0	-	0	-	0	-	0	-
Total	1531	318	318	1	0.31%	6	1.89%	0	0.00%	63	19.81%
Cambridge Township, Precinct 3											
Polling	1212	298	298	2	0.67%	1	0.34%	1	0.34%	74	24.83%
AVCB (if used)	1212	0	0	0	-	0	-	0	-	0	-
Total	1212	298	298	2	0.67%	1	0.34%	1	0.34%	74	24.83%
Clinton Township, Precinct 1											
Polling	964	209	209	0	0.00%	0	0.00%	0	0.00%	62	29.67%
AVCB (if used)	964	28	27	0	0.00%	0	0.00%	0	0.00%	4	14.81%
Total	964	237	236	0	0.00%	0	0.00%	0	0.00%	66	27.97%
Clinton Township, Precinct 2											
Polling	1791	340	340	3	0.88%	4	1.18%	1	0.29%	84	24.71%
AVCB (if used)	1791	30	30	0	0.00%	0	0.00%	0	0.00%	3	16.67%
Total	1791	370	370	3	0.81%	4	1.08%	1	0.27%	89	24.05%
Deerfield Township, Precinct 1											
Polling	1082	233	233	0	0.00%	1	0.43%	0	0.00%	60	25.75%
AVCB (if used)	1082	0	0	0	-	0	-	0	-	0	-
Total	1082	233	233	0	0.00%	1	0.43%	0	0.00%	60	25.75%
Dover Township, Precinct 1											
Polling	1202	251	251	2	0.80%	1	0.40%	1	0.40%	89	35.46%
AVCB (if used)	1202	0	0	0	-	0	-	0	-	0	-
Total	1202	251	251	2	0.80%	1	0.40%	1	0.40%	89	35.46%
Fairfield Township, Precinct 1											
Polling	1272	273	273	1	0.37%	4	1.47%	2	0.73%	99	36.26%
AVCB (if used)	1272	0	0	0	-	0	-	0	-	0	-
Total	1272	273	273	1	0.37%	4	1.47%	2	0.73%	99	36.26%
Franklin Township, Precinct 1											
Polling	2337	551	550	3	0.55%	5	0.91%	2	0.36%	121	22.00%
AVCB (if used)	2337	0	0	0	-	0	-	0	-	0	-
Total	2337	551	550	3	0.55%	5	0.91%	2	0.36%	121	22.00%
Hudson Township, Precinct 1											
Polling	1224	247	247	1	0.40%	2	0.81%	1	0.40%	56	22.67%
AVCB (if used)	1224	0	0	0	-	0	-	0	-	0	-
Total	1224	247	247	1	0.40%	2	0.81%	1	0.40%	56	22.67%
Macon Township, Precinct 1											
Polling	1051	356	356	2	0.56%	2	0.56%	0	0.00%	85	23.88%
AVCB (if used)	1051	0	0	0	-	0	-	0	-	0	-
Total	1051	356	356	2	0.56%	2	0.56%	0	0.00%	85	23.88%
Charter Township of Madison, Precinct 1											
Polling	1927	235	235	1	0.43%	6	2.55%	0	0.00%	70	29.79%
AVCB (if used)	1927	0	0	0	-	0	-	0	-	0	-
Total	1927	235	235	1	0.43%	6	2.55%	0	0.00%	70	29.79%
Charter Township of Madison, Precinct 2											
Polling	1447	381	381	0	0.00%	14	3.67%	0	0.00%	128	33.60%
AVCB (if used)	1447	0	0	0	-	0	-	0	-	0	-
Total	1447	381	381	0	0.00%	14	3.67%	0	0.00%	128	33.60%
Charter Township of Madison, Precinct 3											
Polling	1281	303	303	3	0.99%	10	3.30%	0	0.00%	91	30.03%
AVCB (if used)	1281	0	0	0	-	0	-	0	-	0	-
Total	1281	303	303	3	0.99%	10	3.30%	0	0.00%	91	30.03%
Medina Township, Precinct 1											

Statement of Votes Cast
Lenawee County, MI
2016 Presidential Primary
SOVC For Jurisdiction Wide, All Counters, All Races

Date: 03/10/16

Time: 13:51:49

Page: 7 of 32

	REP President						
	Reg. Voters	Times Counted	Total Votes	Jeb Bush (REP)	Ben Carson (REP)	Chris Christie (REP)	Ted Cruz (REP)
Polling	859	152	152	0 0.00%	2 1.32%	0 0.00%	45 29.61%
AVCB (if used)	859	0	0	0 -	0 -	0 -	0 -
Total	859	152	152	0 0.00%	2 1.32%	0 0.00%	45 29.61%
Ogden Township, Precinct 1							
Polling	744	206	206	2 0.97%	4 1.94%	0 0.00%	81 39.32%
AVCB (if used)	744	0	0	0 -	0 -	0 -	0 -
Total	744	206	206	2 0.97%	4 1.94%	0 0.00%	81 39.32%
Palmyra Township, Precinct 1							
Polling	1609	398	398	1 0.25%	7 1.76%	0 0.00%	122 30.65%
AVCB (if used)	1609	0	0	0 -	0 -	0 -	0 -
Total	1609	398	398	1 0.25%	7 1.76%	0 0.00%	122 30.65%
Charter Township of Raisin, Precinct 1							
Polling	3109	637	637	0 0.00%	5 0.78%	0 0.00%	165 25.90%
AVCB (if used)	3109	0	0	0 -	0 -	0 -	0 -
Total	3109	637	637	0 0.00%	5 0.78%	0 0.00%	165 25.90%
Charter Township of Raisin, Precinct 2							
Polling	2592	569	569	1 0.18%	7 1.23%	0 0.00%	148 26.01%
AVCB (if used)	2592	0	0	0 -	0 -	0 -	0 -
Total	2592	569	569	1 0.18%	7 1.23%	0 0.00%	148 26.01%
Ridgeway Township, Precinct 1							
Polling	1106	307	305	2 0.66%	3 0.98%	3 0.98%	83 27.21%
AVCB (if used)	1106	0	0	0 -	0 -	0 -	0 -
Total	1106	307	305	2 0.66%	3 0.98%	3 0.98%	83 27.21%
Riga Township, Precinct 1							
Polling	1074	290	290	2 0.69%	4 1.38%	0 0.00%	83 28.62%
AVCB (if used)	1074	0	0	0 -	0 -	0 -	0 -
Total	1074	290	290	2 0.69%	4 1.38%	0 0.00%	83 28.62%
Rollin Township, Precinct 1							
Polling	2413	562	562	4 0.71%	3 0.53%	1 0.18%	145 25.80%
AVCB (if used)	2413	0	0	0 -	0 -	0 -	0 -
Total	2413	562	562	4 0.71%	3 0.53%	1 0.18%	145 25.80%
Rome Township, Precinct 1							
Polling	1350	274	274	0 0.00%	3 1.09%	0 0.00%	85 31.02%
AVCB (if used)	1350	0	0	0 -	0 -	0 -	0 -
Total	1350	274	274	0 0.00%	3 1.09%	0 0.00%	85 31.02%
Seneca Township, Precinct 1							
Polling	851	160	160	0 0.00%	2 1.25%	0 0.00%	43 26.88%
AVCB (if used)	851	0	0	0 -	0 -	0 -	0 -
Total	851	160	160	0 0.00%	2 1.25%	0 0.00%	43 26.88%
Tecumseh Township, Precinct 1							
Polling	1678	466	466	0 0.00%	0 0.00%	1 0.21%	130 27.90%
AVCB (if used)	1678	0	0	0 -	0 -	0 -	0 -
Total	1678	466	466	0 0.00%	0 0.00%	1 0.21%	130 27.90%
Woodstock Township, Precinct 1							
Polling	1867	361	361	2 0.55%	9 2.49%	0 0.00%	82 22.71%
AVCB (if used)	1867	0	0	0 -	0 -	0 -	0 -
Total	1867	361	361	2 0.55%	9 2.49%	0 0.00%	82 22.71%
Woodstock Township, Precinct 2							
Polling	998	152	152	0 0.00%	1 0.66%	0 0.00%	49 32.24%
AVCB (if used)	998	0	0	0 -	0 -	0 -	0 -
Total	998	152	152	0 0.00%	1 0.66%	0 0.00%	49 32.24%
WASHTENAW Bridgewater Twp P1							
Polling	-	-	-	-	-	-	-
AVCB (if used)	-	-	-	-	-	-	-
Total	-	-	-	-	-	-	-
WASHTENAW Manchester Twp P2							
Polling	-	-	-	-	-	-	-
AVCB (if used)	-	-	-	-	-	-	-
Total	-	-	-	-	-	-	-
WASHTENAW Saline Twp P1							
Polling	-	-	-	-	-	-	-

Statement of Votes Cast
 Lenawee County, MI
 2016 Presidential Primary
 SOVC For Jurisdiction Wide, All Counters, All Races

Date: 03/10/16
 Time: 13:51:49
 Page: 8 of 32

	REP President										
	Reg. Voters	Times Counted	Total Votes	Jeb Bush (REP)		Ben Carson (REP)		Chris Christie (REP)		Ted Cruz (REP)	
AVCB (if used)	-	-	-	-	-	-	-	-	-	-	-
Total	-	-	-	-	-	-	-	-	-	-	-
Total											
Polling	71568	14357	14344	92	0.64%	214	1.49%	22	0.15%	3895	27.15%
- AVCB (if used)	71568	58	57	0	0.00%	0	0.00%	0	0.00%	9	15.79%
Total	71568	14415	14401	92	0.64%	214	1.49%	22	0.15%	3904	27.11%

Statement of Votes Cast
Lenawee County, MI
2016 Presidential Primary
SOVC For Jurisdiction Wide, All Counters, All Races

Date: 03/10/16

Time: 13:51:49

Page: 9 of 32

	REP President									
	Carly Fiorina (REP)		Lindsey Graham (REP)		Mike Huckabee (REP)		John R. Kasich (REP)		George Pataki (REP)	
Jurisdiction Wide										
City of Adrian, Precinct 1										
Polling	0	0.00%	1	0.51%	1	0.51%	40	20.20%	0	0.00%
AVCB (if used)	0	-	0	-	0	-	0	-	0	-
Total	0	0.00%	1	0.51%	1	0.51%	40	20.20%	0	0.00%
City of Adrian, Precinct 2										
Polling	0	0.00%	0	0.00%	0	0.00%	36	25.53%	0	0.00%
AVCB (if used)	0	-	0	-	0	-	0	-	0	-
Total	0	0.00%	0	0.00%	0	0.00%	36	25.53%	0	0.00%
City of Adrian, Precinct 3										
Polling	0	0.00%	0	0.00%	0	0.00%	20	14.93%	0	0.00%
AVCB (if used)	0	-	0	-	0	-	0	-	0	-
Total	0	0.00%	0	0.00%	0	0.00%	20	14.93%	0	0.00%
City of Adrian, Precinct 4										
Polling	1	0.22%	0	0.00%	1	0.22%	150	33.11%	0	0.00%
AVCB (if used)	0	-	0	-	0	-	0	-	0	-
Total	1	0.22%	0	0.00%	1	0.22%	150	33.11%	0	0.00%
City of Adrian, Precinct 5										
Polling	0	0.00%	0	0.00%	3	1.00%	72	24.00%	0	0.00%
AVCB (if used)	0	-	0	-	0	-	0	-	0	-
Total	0	0.00%	0	0.00%	3	1.00%	72	24.00%	0	0.00%
City of Adrian, Precinct 6										
Polling	0	0.00%	1	0.30%	0	0.00%	88	26.11%	0	0.00%
AVCB (if used)	0	-	0	-	0	-	0	-	0	-
Total	0	0.00%	1	0.30%	0	0.00%	88	26.11%	0	0.00%
City of Hudson, Precinct 1										
Polling	0	0.00%	0	0.00%	1	0.37%	70	25.74%	0	0.00%
AVCB (if used)	0	-	0	-	0	-	0	-	0	-
Total	0	0.00%	0	0.00%	1	0.37%	70	25.74%	0	0.00%
City of Morenci, Precinct 1										
Polling	0	0.00%	0	0.00%	1	0.41%	67	27.69%	0	0.00%
AVCB (if used)	0	-	0	-	0	-	0	-	0	-
Total	0	0.00%	0	0.00%	1	0.41%	67	27.69%	0	0.00%
City of Tecumseh, Precinct 1										
Polling	1	0.24%	0	0.00%	1	0.24%	110	26.76%	0	0.00%
AVCB (if used)	0	-	0	-	0	-	0	-	0	-
Total	1	0.24%	0	0.00%	1	0.24%	110	26.76%	0	0.00%
City of Tecumseh, Precinct 2										
Polling	0	0.00%	0	0.00%	4	1.02%	101	25.70%	2	0.51%
AVCB (if used)	0	-	0	-	0	-	0	-	0	-
Total	0	0.00%	0	0.00%	4	1.02%	101	25.70%	2	0.51%
City of Tecumseh, Precinct 3										
Polling	0	0.00%	0	0.00%	0	0.00%	74	25.26%	0	0.00%
AVCB (if used)	0	-	0	-	0	-	0	-	0	-
Total	0	0.00%	0	0.00%	0	0.00%	74	25.26%	0	0.00%
City of Tecumseh, Precinct 4										
Polling	1	0.28%	0	0.00%	0	0.00%	92	26.14%	0	0.00%
AVCB (if used)	0	-	0	-	0	-	0	-	0	-
Total	1	0.28%	0	0.00%	0	0.00%	92	26.14%	0	0.00%
Charter Township of Adrian, Precinct 1										
Polling	0	0.00%	0	0.00%	1	0.15%	198	30.09%	0	0.00%
AVCB (if used)	0	-	0	-	0	-	0	-	0	-
Total	0	0.00%	0	0.00%	1	0.15%	198	30.09%	0	0.00%
Charter Township of Adrian, Precinct 2										
Polling	0	0.00%	0	0.00%	0	0.00%	112	22.90%	0	0.00%
AVCB (if used)	0	-	0	-	0	-	0	-	0	-
Total	0	0.00%	0	0.00%	0	0.00%	112	22.90%	0	0.00%
Blissfield Township, Precinct 1										
Polling	0	0.00%	0	0.00%	0	0.00%	32	24.62%	0	0.00%
AVCB (if used)	0	-	0	-	0	-	0	-	0	-
Total	0	0.00%	0	0.00%	0	0.00%	32	24.62%	0	0.00%

Statement of Votes Cast
Lenawee County, MI
2016 Presidential Primary
SOVC For Jurisdiction Wide, All Counters, All Races

Date: 03/10/16
Time: 13:51:49
Page: 10 of 32

	REP President					
	Carly Fiorina (REP)	Lindsey Graham (REP)	Mike Huckabee (REP)	John R. Kasich (REP)	George Palaki (REP)	Rand Paul (REP)
Blissfield Township, Precinct 2						
Polling	0 0.00%	0 0.00%	2 0.33%	164 27.33%	0 0.00%	1 0.17%
AVCB (if used)	0 -	0 -	0 -	0 -	0 -	0 -
Total	0 0.00%	0 0.00%	2 0.33%	164 27.33%	0 0.00%	1 0.17%
Cambridge Township, Precinct 1						
Polling	0 0.00%	1 0.24%	0 0.00%	93 22.41%	0 0.00%	2 0.48%
AVCB (if used)	0 -	0 -	0 -	0 -	0 -	0 -
Total	0 0.00%	1 0.24%	0 0.00%	93 22.41%	0 0.00%	2 0.48%
Cambridge Township, Precinct 2						
Polling	1 0.31%	0 0.00%	0 0.00%	68 21.38%	0 0.00%	0 0.00%
AVCB (if used)	0 -	0 -	0 -	0 -	0 -	0 -
Total	1 0.31%	0 0.00%	0 0.00%	68 21.38%	0 0.00%	0 0.00%
Cambridge Township, Precinct 3						
Polling	0 0.00%	0 0.00%	0 0.00%	75 25.17%	0 0.00%	1 0.34%
AVCB (if used)	0 -	0 -	0 -	0 -	0 -	0 -
Total	0 0.00%	0 0.00%	0 0.00%	75 25.17%	0 0.00%	1 0.34%
Clinton Township, Precinct 1						
Polling	0 0.00%	0 0.00%	0 0.00%	53 25.36%	0 0.00%	0 0.00%
AVCB (if used)	0 0.00%	0 0.00%	0 0.00%	8 29.63%	0 0.00%	0 0.00%
Total	0 0.00%	0 0.00%	0 0.00%	61 25.85%	0 0.00%	0 0.00%
Clinton Township, Precinct 2						
Polling	0 0.00%	0 0.00%	0 0.00%	86 25.29%	0 0.00%	0 0.00%
AVCB (if used)	0 0.00%	0 0.00%	0 0.00%	1 3.33%	0 0.00%	0 0.00%
Total	0 0.00%	0 0.00%	0 0.00%	87 23.51%	0 0.00%	0 0.00%
Deerfield Township, Precinct 1						
Polling	1 0.43%	0 0.00%	1 0.43%	76 32.62%	0 0.00%	1 0.43%
AVCB (if used)	0 -	0 -	0 -	0 -	0 -	0 -
Total	1 0.43%	0 0.00%	1 0.43%	76 32.62%	0 0.00%	1 0.43%
Dover Township, Precinct 1						
Polling	0 0.00%	0 0.00%	0 0.00%	58 23.11%	0 0.00%	0 0.00%
AVCB (if used)	0 -	0 -	0 -	0 -	0 -	0 -
Total	0 0.00%	0 0.00%	0 0.00%	58 23.11%	0 0.00%	0 0.00%
Fairfield Township, Precinct 1						
Polling	0 0.00%	0 0.00%	0 0.00%	68 24.91%	0 0.00%	0 0.00%
AVCB (if used)	0 -	0 -	0 -	0 -	0 -	0 -
Total	0 0.00%	0 0.00%	0 0.00%	68 24.91%	0 0.00%	0 0.00%
Franklin Township, Precinct 1						
Polling	0 0.00%	0 0.00%	0 0.00%	141 25.64%	0 0.00%	1 0.18%
AVCB (if used)	0 -	0 -	0 -	0 -	0 -	0 -
Total	0 0.00%	0 0.00%	0 0.00%	141 25.64%	0 0.00%	1 0.18%
Hudson Township, Precinct 1						
Polling	0 0.00%	0 0.00%	0 0.00%	68 27.53%	0 0.00%	0 0.00%
AVCB (if used)	0 -	0 -	0 -	0 -	0 -	0 -
Total	0 0.00%	0 0.00%	0 0.00%	68 27.53%	0 0.00%	0 0.00%
Macon Township, Precinct 1						
Polling	0 0.00%	0 0.00%	0 0.00%	77 21.63%	0 0.00%	0 0.00%
AVCB (if used)	0 -	0 -	0 -	0 -	0 -	0 -
Total	0 0.00%	0 0.00%	0 0.00%	77 21.63%	0 0.00%	0 0.00%
Charter Township of Madison, Precinct 1						
Polling	0 0.00%	0 0.00%	1 0.43%	63 26.81%	0 0.00%	0 0.00%
AVCB (if used)	0 -	0 -	0 -	0 -	0 -	0 -
Total	0 0.00%	0 0.00%	1 0.43%	63 26.81%	0 0.00%	0 0.00%
Charter Township of Madison, Precinct 2						
Polling	0 0.00%	0 0.00%	0 0.00%	96 25.20%	0 0.00%	0 0.00%
AVCB (if used)	0 -	0 -	0 -	0 -	0 -	0 -
Total	0 0.00%	0 0.00%	0 0.00%	96 25.20%	0 0.00%	0 0.00%
Charter Township of Madison, Precinct 3						
Polling	0 0.00%	0 0.00%	0 0.00%	89 29.37%	0 0.00%	1 0.33%
AVCB (if used)	0 -	0 -	0 -	0 -	0 -	0 -
Total	0 0.00%	0 0.00%	0 0.00%	89 29.37%	0 0.00%	1 0.33%
Medina Township, Precinct 1						

Statement of Votes Cast
Lenawee County, MI
2016 Presidential Primary
SOVC For Jurisdiction Wide, All Counters, All Races

Date: 03/10/16

Time: 13:51:49

Page: 11 of 32

	REP President					
	Carly Fiorina (REP)	Lindsey Graham (REP)	Mike Huckabee (REP)	John R. Kasich (REP)	George Pataki (REP)	Rand Paul (REP)
Polling	0 0.00%	0 0.00%	1 0.66%	43 28.29%	0 0.00%	0 0.00%
AVCB (if used)	0 -	0 -	0 -	0 -	0 -	0 -
Total	0 0.00%	0 0.00%	1 0.66%	43 28.29%	0 0.00%	0 0.00%
Ogden Township, Precinct 1						
Polling	0 0.00%	0 0.00%	0 0.00%	58 28.16%	0 0.00%	0 0.00%
AVCB (if used)	0 -	0 -	0 -	0 -	0 -	0 -
Total	0 0.00%	0 0.00%	0 0.00%	58 28.16%	0 0.00%	0 0.00%
Palmyra Township, Precinct 1						
Polling	0 0.00%	0 0.00%	0 0.00%	109 27.39%	0 0.00%	1 0.25%
AVCB (if used)	0 -	0 -	0 -	0 -	0 -	0 -
Total	0 0.00%	0 0.00%	0 0.00%	109 27.39%	0 0.00%	1 0.25%
Charter Township of Raisin, Precinct 1						
Polling	0 0.00%	0 0.00%	1 0.16%	171 26.84%	0 0.00%	2 0.31%
AVCB (if used)	0 -	0 -	0 -	0 -	0 -	0 -
Total	0 0.00%	0 0.00%	1 0.16%	171 26.84%	0 0.00%	2 0.31%
Charter Township of Raisin, Precinct 2						
Polling	1 0.18%	0 0.00%	0 0.00%	158 27.77%	1 0.18%	0 0.00%
AVCB (if used)	0 -	0 -	0 -	0 -	0 -	0 -
Total	1 0.18%	0 0.00%	0 0.00%	158 27.77%	1 0.18%	0 0.00%
Ridgeway Township, Precinct 1						
Polling	0 0.00%	0 0.00%	0 0.00%	58 19.02%	0 0.00%	0 0.00%
AVCB (if used)	0 -	0 -	0 -	0 -	0 -	0 -
Total	0 0.00%	0 0.00%	0 0.00%	58 19.02%	0 0.00%	0 0.00%
Riga Township, Precinct 1						
Polling	0 0.00%	0 0.00%	1 0.34%	89 30.69%	0 0.00%	0 0.00%
AVCB (if used)	0 -	0 -	0 -	0 -	0 -	0 -
Total	0 0.00%	0 0.00%	1 0.34%	89 30.69%	0 0.00%	0 0.00%
Rollin Township, Precinct 1						
Polling	0 0.00%	0 0.00%	2 0.36%	133 23.67%	0 0.00%	1 0.18%
AVCB (if used)	0 -	0 -	0 -	0 -	0 -	0 -
Total	0 0.00%	0 0.00%	2 0.36%	133 23.67%	0 0.00%	1 0.18%
Rome Township, Precinct 1						
Polling	0 0.00%	0 0.00%	0 0.00%	68 24.82%	0 0.00%	0 0.00%
AVCB (if used)	0 -	0 -	0 -	0 -	0 -	0 -
Total	0 0.00%	0 0.00%	0 0.00%	68 24.82%	0 0.00%	0 0.00%
Seneca Township, Precinct 1						
Polling	0 0.00%	0 0.00%	1 0.63%	43 26.88%	0 0.00%	1 0.63%
AVCB (if used)	0 -	0 -	0 -	0 -	0 -	0 -
Total	0 0.00%	0 0.00%	1 0.63%	43 26.88%	0 0.00%	1 0.63%
Tecumseh Township, Precinct 1						
Polling	1 0.21%	0 0.00%	0 0.00%	142 30.47%	0 0.00%	0 0.00%
AVCB (if used)	0 -	0 -	0 -	0 -	0 -	0 -
Total	1 0.21%	0 0.00%	0 0.00%	142 30.47%	0 0.00%	0 0.00%
Woodstock Township, Precinct 1						
Polling	0 0.00%	0 0.00%	0 0.00%	74 20.50%	0 0.00%	0 0.00%
AVCB (if used)	0 -	0 -	0 -	0 -	0 -	0 -
Total	0 0.00%	0 0.00%	0 0.00%	74 20.50%	0 0.00%	0 0.00%
Woodstock Township, Precinct 2						
Polling	0 0.00%	0 0.00%	3 1.97%	21 13.82%	0 0.00%	1 0.66%
AVCB (if used)	0 -	0 -	0 -	0 -	0 -	0 -
Total	0 0.00%	0 0.00%	3 1.97%	21 13.82%	0 0.00%	1 0.66%
WASHTENAW Bridgewater Twp P1						
Polling	- -	- -	- -	- -	- -	- -
AVCB (if used)	- -	- -	- -	- -	- -	- -
Total	- -	- -	- -	- -	- -	- -
WASHTENAW Manchester Twp P2						
Polling	- -	- -	- -	- -	- -	- -
AVCB (if used)	- -	- -	- -	- -	- -	- -
Total	- -	- -	- -	- -	- -	- -
WASHTENAW Saline Twp P1						
Polling	- -	- -	- -	- -	- -	- -

Statement of Votes Cast
 Lenawee County, MI
 2016 Presidential Primary
 SOVC For Jurisdiction Wide, All Counters, All Races

Date:03/10/16
 Time:13:51:49
 Page:12 of 32

	REP President									
	Carly Fiorina (REP)		Lindsey Graham (REP)		Mike Huckabee (REP)		John R. Kasich (REP)		George Pataki (REP)	
AVCB (if used)	-	-	-	-	-	-	-	-	-	-
Total	-	-	-	-	-	-	-	-	-	-
Polling	7	0.05%	3	0.02%	26	0.18%	3704	25.82%	3	0.02%
AVCB (if used)	0	0.00%	0	0.00%	0	0.00%	9	15.79%	0	0.00%
Total	7	0.05%	3	0.02%	26	0.18%	3713	25.78%	3	0.02%

Statement of Votes Cast
Lenawee County, MI
2016 Presidential Primary
SOVC For Jurisdiction Wide, All Counters, All Races

Date:03/10/16

Time:13:51:50

Page:13 of 32

	REP President							
	Marco Rubio (REP)		Rick Santorum (REP)		Donald J. Trump (REP)		Uncommitted	Write-In Votes
Jurisdiction Wide								
City of Adrian, Precinct 1								
Polling	21	10.61%	0	0.00%	61	30.81%	6	3.03%
AVCB (if used)	0	-	0	-	0	-	0	0.51%
Total	21	10.61%	0	0.00%	61	30.81%	6	3.03%
City of Adrian, Precinct 2								
Polling	8	5.67%	0	0.00%	56	39.72%	1	0.71%
AVCB (if used)	0	-	0	-	0	-	0	0.00%
Total	8	5.67%	0	0.00%	56	39.72%	1	0.71%
City of Adrian, Precinct 3								
Polling	12	8.96%	0	0.00%	41	30.60%	6	4.48%
AVCB (if used)	0	-	0	-	0	-	0	0.00%
Total	12	8.96%	0	0.00%	41	30.60%	6	4.48%
City of Adrian, Precinct 4								
Polling	38	8.39%	0	0.00%	126	27.81%	6	1.32%
AVCB (if used)	0	-	0	-	0	-	0	0.00%
Total	38	8.39%	0	0.00%	126	27.81%	6	1.32%
City of Adrian, Precinct 5								
Polling	36	12.00%	0	0.00%	96	32.00%	6	2.00%
AVCB (if used)	0	-	0	-	0	-	0	0.00%
Total	36	12.00%	0	0.00%	96	32.00%	6	2.00%
City of Adrian, Precinct 6								
Polling	32	9.50%	0	0.00%	95	28.19%	13	3.86%
AVCB (if used)	0	-	0	-	0	-	0	0.00%
Total	32	9.50%	0	0.00%	95	28.19%	13	3.86%
City of Hudson, Precinct 1								
Polling	20	7.35%	0	0.00%	111	40.81%	1	0.37%
AVCB (if used)	0	-	0	-	0	-	0	0.00%
Total	20	7.35%	0	0.00%	111	40.81%	1	0.37%
City of Morenci, Precinct 1								
Polling	14	5.79%	0	0.00%	78	32.23%	2	0.83%
AVCB (if used)	0	-	0	-	0	-	0	0.00%
Total	14	5.79%	0	0.00%	78	32.23%	2	0.83%
City of Tecumseh, Precinct 1								
Polling	34	8.27%	0	0.00%	145	35.28%	6	1.46%
AVCB (if used)	0	-	0	-	0	-	0	0.00%
Total	34	8.27%	0	0.00%	145	35.28%	6	1.46%
City of Tecumseh, Precinct 2								
Polling	40	10.18%	0	0.00%	129	32.82%	8	2.04%
AVCB (if used)	0	-	0	-	0	-	0	0.00%
Total	40	10.18%	0	0.00%	129	32.82%	8	2.04%
City of Tecumseh, Precinct 3								
Polling	26	8.87%	0	0.00%	107	36.52%	2	0.68%
AVCB (if used)	0	-	0	-	0	-	0	0.00%
Total	26	8.87%	0	0.00%	107	36.52%	2	0.68%
City of Tecumseh, Precinct 4								
Polling	36	10.23%	2	0.57%	119	33.81%	2	0.57%
AVCB (if used)	0	-	0	-	0	-	0	0.00%
Total	36	10.23%	2	0.57%	119	33.81%	2	0.57%
Charter Township of Adrian, Precinct 1								
Polling	63	9.57%	0	0.00%	207	31.46%	5	0.76%
AVCB (if used)	0	-	0	-	0	-	0	0.15%
Total	63	9.57%	0	0.00%	207	31.46%	5	0.76%
Charter Township of Adrian, Precinct 2								
Polling	46	9.41%	0	0.00%	181	37.01%	9	1.84%
AVCB (if used)	0	-	0	-	0	-	0	0.00%
Total	46	9.41%	0	0.00%	181	37.01%	9	1.84%
Blissfield Township, Precinct 1								
Polling	10	7.69%	0	0.00%	46	35.38%	2	1.54%
AVCB (if used)	0	-	0	-	0	-	0	0.00%
Total	10	7.69%	0	0.00%	46	35.38%	2	1.54%

Statement of Votes Cast
Lenawee County, MI
2016 Presidential Primary
SOVC For Jurisdiction Wide, All Counters, All Races

Date:03/10/16

Time:13:51:50

Page:14 of 32

	REP President							
	Marco Rubio (REP)		Rick Santorum (REP)		Donald J. Trump (REP)		Uncommitted	Write-In Votes
Blissfield Township, Precinct 2								
Polling	38	6.33%	0	0.00%	157	26.17%	14	2.33%
AVCB (if used)	0	-	0	-	0	-	0	0.00%
Total	38	6.33%	0	0.00%	157	26.17%	14	2.33%
Cambridge Township, Precinct 1								
Polling	26	6.27%	0	0.00%	176	42.41%	6	1.45%
AVCB (if used)	0	-	0	-	0	-	0	0.00%
Total	26	6.27%	0	0.00%	176	42.41%	6	1.45%
Cambridge Township, Precinct 2								
Polling	23	7.23%	0	0.00%	151	47.48%	5	1.57%
AVCB (if used)	0	-	0	-	0	-	0	0.00%
Total	23	7.23%	0	0.00%	151	47.48%	5	1.57%
Cambridge Township, Precinct 3								
Polling	26	8.72%	1	0.34%	117	39.26%	0	0.00%
AVCB (if used)	0	-	0	-	0	-	0	0.00%
Total	26	8.72%	1	0.34%	117	39.26%	0	0.00%
Clinton Township, Precinct 1								
Polling	12	5.74%	0	0.00%	81	38.76%	1	0.48%
AVCB (if used)	2	7.41%	0	0.00%	12	44.44%	1	3.70%
Total	14	5.93%	0	0.00%	93	39.41%	2	0.85%
Clinton Township, Precinct 2								
Polling	24	7.06%	0	0.00%	133	39.12%	5	1.47%
AVCB (if used)	4	13.33%	1	3.33%	17	56.67%	1	3.33%
Total	28	7.57%	1	0.27%	150	40.54%	6	1.62%
Deerfield Township, Precinct 1								
Polling	12	5.15%	0	0.00%	79	33.91%	2	0.86%
AVCB (if used)	0	-	0	-	0	-	0	0.00%
Total	12	5.15%	0	0.00%	79	33.91%	2	0.86%
Dover Township, Precinct 1								
Polling	11	4.38%	0	0.00%	85	33.86%	4	1.59%
AVCB (if used)	0	-	0	-	0	-	0	0.00%
Total	11	4.38%	0	0.00%	85	33.86%	4	1.59%
Fairfield Township, Precinct 1								
Polling	17	6.23%	3	1.10%	77	28.21%	2	0.73%
AVCB (if used)	0	-	0	-	0	-	0	0.00%
Total	17	6.23%	3	1.10%	77	28.21%	2	0.73%
Franklin Township, Precinct 1								
Polling	39	7.09%	1	0.18%	227	41.27%	9	1.64%
AVCB (if used)	0	-	0	-	0	-	0	0.18%
Total	39	7.09%	1	0.18%	227	41.27%	9	1.64%
Hudson Township, Precinct 1								
Polling	16	6.48%	0	0.00%	102	41.30%	1	0.40%
AVCB (if used)	0	-	0	-	0	-	0	0.00%
Total	16	6.48%	0	0.00%	102	41.30%	1	0.40%
Macon Township, Precinct 1								
Polling	16	4.49%	0	0.00%	165	46.35%	9	2.53%
AVCB (if used)	0	-	0	-	0	-	0	0.00%
Total	16	4.49%	0	0.00%	165	46.35%	9	2.53%
Charter Township of Madison, Precinct 1								
Polling	13	5.53%	0	0.00%	80	34.04%	1	0.43%
AVCB (if used)	0	-	0	-	0	-	0	0.00%
Total	13	5.53%	0	0.00%	80	34.04%	1	0.43%
Charter Township of Madison, Precinct 2								
Polling	27	7.09%	0	0.00%	113	29.66%	3	0.79%
AVCB (if used)	0	-	0	-	0	-	0	0.00%
Total	27	7.09%	0	0.00%	113	29.66%	3	0.79%
Charter Township of Madison, Precinct 3								
Polling	28	9.24%	1	0.33%	75	24.75%	4	1.32%
AVCB (if used)	0	-	0	-	0	-	0	0.33%
Total	28	9.24%	1	0.33%	75	24.75%	4	1.32%
Medina Township, Precinct 1								

Statement of Votes Cast
Lenawee County, MI
2016 Presidential Primary
SOVC For Jurisdiction Wide, All Counters, All Races

Date: 03/10/16

Time: 13:51:50

Page: 15 of 32

	REP President					
	Marco Rubio (REP)	Rick Santorum (REP)	Donald J. Trump (REP)	Uncommitted	Write-In Votes	
Polling	4 2.63%	0 0.00%	56 36.84%	1 0.66%	0 0.00%	
AVCB (if used)	0 -	0 -	0 -	0 -	0 -	
Total	4 2.63%	0 0.00%	56 36.84%	1 0.66%	0 0.00%	
Ogden Township, Precinct 1						
Polling	8 3.88%	0 0.00%	52 25.24%	1 0.49%	0 0.00%	
AVCB (if used)	0 -	0 -	0 -	0 -	0 -	
Total	8 3.88%	0 0.00%	52 25.24%	1 0.49%	0 0.00%	
Palmyra Township, Precinct 1						
Polling	25 6.28%	0 0.00%	131 32.91%	2 0.50%	0 0.00%	
AVCB (if used)	0 -	0 -	0 -	0 -	0 -	
Total	25 6.28%	0 0.00%	131 32.91%	2 0.50%	0 0.00%	
Charter Township of Raisin, Precinct 1						
Polling	36 5.65%	0 0.00%	253 39.72%	3 0.47%	1 0.16%	
AVCB (if used)	0 -	0 -	0 -	0 -	0 -	
Total	36 5.65%	0 0.00%	253 39.72%	3 0.47%	1 0.16%	
Charter Township of Raisin, Precinct 2						
Polling	50 8.79%	0 0.00%	195 34.27%	7 1.23%	1 0.18%	
AVCB (if used)	0 -	0 -	0 -	0 -	0 -	
Total	50 8.79%	0 0.00%	195 34.27%	7 1.23%	1 0.18%	
Ridgeway Township, Precinct 1						
Polling	22 7.21%	0 0.00%	133 43.61%	1 0.33%	0 0.00%	
AVCB (if used)	0 -	0 -	0 -	0 -	0 -	
Total	22 7.21%	0 0.00%	133 43.61%	1 0.33%	0 0.00%	
Riga Township, Precinct 1						
Polling	16 5.52%	0 0.00%	93 32.07%	2 0.69%	0 0.00%	
AVCB (if used)	0 -	0 -	0 -	0 -	0 -	
Total	16 5.52%	0 0.00%	93 32.07%	2 0.69%	0 0.00%	
Rollin Township, Precinct 1						
Polling	27 4.80%	0 0.00%	242 43.06%	4 0.71%	0 0.00%	
AVCB (if used)	0 -	0 -	0 -	0 -	0 -	
Total	27 4.80%	0 0.00%	242 43.06%	4 0.71%	0 0.00%	
Rome Township, Precinct 1						
Polling	7 2.55%	0 0.00%	110 40.15%	1 0.36%	0 0.00%	
AVCB (if used)	0 -	0 -	0 -	0 -	0 -	
Total	7 2.55%	0 0.00%	110 40.15%	1 0.36%	0 0.00%	
Seneca Township, Precinct 1						
Polling	9 5.63%	2 1.25%	59 36.88%	0 0.00%	0 0.00%	
AVCB (if used)	0 -	0 -	0 -	0 -	0 -	
Total	9 5.63%	2 1.25%	59 36.88%	0 0.00%	0 0.00%	
Tecumseh Township, Precinct 1						
Polling	21 4.51%	1 0.21%	166 35.62%	3 0.64%	1 0.21%	
AVCB (if used)	0 -	0 -	0 -	0 -	0 -	
Total	21 4.51%	1 0.21%	166 35.62%	3 0.64%	1 0.21%	
Woodstock Township, Precinct 1						
Polling	28 7.76%	0 0.00%	162 44.88%	4 1.11%	0 0.00%	
AVCB (if used)	0 -	0 -	0 -	0 -	0 -	
Total	28 7.76%	0 0.00%	162 44.88%	4 1.11%	0 0.00%	
Woodstock Township, Precinct 2						
Polling	5 3.29%	0 0.00%	70 46.05%	2 1.32%	0 0.00%	
AVCB (if used)	0 -	0 -	0 -	0 -	0 -	
Total	5 3.29%	0 0.00%	70 46.05%	2 1.32%	0 0.00%	
WASHTENAW Bridgewater Twp P1						
Polling	- -	- -	- -	- -	- -	
AVCB (if used)	- -	- -	- -	- -	- -	
Total	- -	- -	- -	- -	- -	
WASHTENAW Manchester Twp P2						
Polling	- -	- -	- -	- -	- -	
AVCB (if used)	- -	- -	- -	- -	- -	
Total	- -	- -	- -	- -	- -	
WASHTENAW Saline Twp P1						
Polling	- -	- -	- -	- -	- -	

Statement of Votes Cast
 Lenawee County, MI
 2016 Presidential Primary
 SOVC For Jurisdiction Wide, All Counters, All Races

Date: 03/10/16
 Time: 13:51:50
 Page: 16 of 32

	REP President									
	Marco Rubio (REP)		Rick Santorum (REP)		Donald J. Trump (REP)		Uncommitted		Write-In Votes	
AVCB (if used)	-	-	-	-	-	-	-	-	-	-
Total	-	-	-	-	-	-	-	-	-	-
Total										
Polling	1022	7.12%	11	0.08%	5138	35.82%	172	1.20%	7	0.05%
AVCB (if used)	6	10.53%	1	1.75%	29	50.88%	2	3.51%	1	1.75%
Total	1028	7.14%	12	0.08%	5167	35.88%	174	1.21%	8	0.06%

Statement of Votes Cast
Lenawee County, MI
2016 Presidential Primary
SOVC For Jurisdiction Wide, All Counters, All Races

Date:03/10/16

Time:13:51:50

Page:17 of 32

	DEM President										
	Reg. Voters	Times Counted	Total Votes	Hillary Clinton (DEM)		Rocky De La Fuente (DEM)		Martin J. O'Malley (DEM)		Bernie Sanders (DEM)	
Jurisdiction Wide											
City of Adrian, Precinct 1											
Polling	2246	446	446	259	58.07%	1	0.22%	1	0.22%	174	39.01%
AVCB (if used)	2246	0	0	0	-	0	-	0	-	0	-
Total	2246	446	446	259	58.07%	1	0.22%	1	0.22%	174	39.01%
City of Adrian, Precinct 2											
Polling	2215	209	209	79	37.80%	0	0.00%	1	0.48%	123	58.85%
AVCB (if used)	2215	0	0	0	-	0	-	0	-	0	-
Total	2215	209	209	79	37.80%	0	0.00%	1	0.48%	123	58.85%
City of Adrian, Precinct 3											
Polling	2170	223	222	102	45.95%	0	0.00%	0	0.00%	114	51.35%
AVCB (if used)	2170	0	0	0	-	0	-	0	-	0	-
Total	2170	223	222	102	45.95%	0	0.00%	0	0.00%	114	51.35%
City of Adrian, Precinct 4											
Polling	2342	367	365	185	50.68%	0	0.00%	2	0.55%	173	47.40%
AVCB (if used)	2342	0	0	0	-	0	-	0	-	0	-
Total	2342	367	365	185	50.68%	0	0.00%	2	0.55%	173	47.40%
City of Adrian, Precinct 5											
Polling	2509	315	314	137	43.63%	0	0.00%	3	0.96%	167	53.18%
AVCB (if used)	2509	0	0	0	-	0	-	0	-	0	-
Total	2509	315	314	137	43.63%	0	0.00%	3	0.96%	167	53.18%
City of Adrian, Precinct 6											
Polling	2490	265	265	126	47.55%	0	0.00%	0	0.00%	131	49.43%
AVCB (if used)	2490	0	0	0	-	0	-	0	-	0	-
Total	2490	265	265	126	47.55%	0	0.00%	0	0.00%	131	49.43%
City of Hudson, Precinct 1											
Polling	1533	118	118	47	39.83%	2	1.69%	0	0.00%	66	55.93%
AVCB (if used)	1533	0	0	0	-	0	-	0	-	0	-
Total	1533	118	118	47	39.83%	2	1.69%	0	0.00%	66	55.93%
City of Morenci, Precinct 1											
Polling	1655	119	119	52	43.70%	0	0.00%	0	0.00%	64	53.78%
AVCB (if used)	1655	0	0	0	-	0	-	0	-	0	-
Total	1655	119	119	52	43.70%	0	0.00%	0	0.00%	64	53.78%
City of Tecumseh, Precinct 1											
Polling	1614	281	281	119	42.35%	0	0.00%	1	0.36%	149	53.02%
AVCB (if used)	1614	0	0	0	-	0	-	0	-	0	-
Total	1614	281	281	119	42.35%	0	0.00%	1	0.36%	149	53.02%
City of Tecumseh, Precinct 2											
Polling	1509	226	226	97	42.92%	0	0.00%	0	0.00%	126	55.75%
AVCB (if used)	1509	0	0	0	-	0	-	0	-	0	-
Total	1509	226	226	97	42.92%	0	0.00%	0	0.00%	126	55.75%
City of Tecumseh, Precinct 3											
Polling	1546	266	265	72	27.17%	1	0.38%	1	0.38%	185	69.81%
AVCB (if used)	1546	0	0	0	-	0	-	0	-	0	-
Total	1546	266	265	72	27.17%	1	0.38%	1	0.38%	185	69.81%
City of Tecumseh, Precinct 4											
Polling	1707	267	267	108	40.45%	0	0.00%	1	0.37%	152	56.93%
AVCB (if used)	1707	0	0	0	-	0	-	0	-	0	-
Total	1707	267	267	108	40.45%	0	0.00%	1	0.37%	152	56.93%
Charter Township of Adrian, Precinct 1											
Polling	2470	283	283	137	48.41%	0	0.00%	0	0.00%	141	49.82%
AVCB (if used)	2470	0	0	0	-	0	-	0	-	0	-
Total	2470	283	283	137	48.41%	0	0.00%	0	0.00%	141	49.82%
Charter Township of Adrian, Precinct 2											
Polling	2407	284	284	124	43.66%	0	0.00%	2	0.70%	155	54.58%
AVCB (if used)	2407	0	0	0	-	0	-	0	-	0	-
Total	2407	284	284	124	43.66%	0	0.00%	2	0.70%	155	54.58%
Blissfield Township, Precinct 1											
Polling	487	45	45	26	57.78%	0	0.00%	0	0.00%	18	40.00%
AVCB (if used)	487	0	0	0	-	0	-	0	-	0	-
Total	487	45	45	26	57.78%	0	0.00%	0	0.00%	18	40.00%

Statement of Votes Cast
Lenawee County, MI
2016 Presidential Primary
SOVC For Jurisdiction Wide, All Counters, All Races

Date:03/10/16

Time:13:51:50

Page:18 of 32

	DEM President										
	Reg. Voters	Times Counted	Total Votes	Hillary Clinton (DEM)		Rocky De La Fuente (DEM)		Martin J. O'Malley (DEM)		Bernie Sanders (DEM)	
Blissfield Township, Precinct 2											
Polling	2399	235	235	94	40.00%	0	0.00%	0	0.00%	133	56.60%
AVCB (if used)	2399	0	0	0	-	0	-	0	-	0	-
Total	2399	235	235	94	40.00%	0	0.00%	0	0.00%	133	56.60%
Cambridge Township, Precinct 1											
Polling	1698	187	187	72	38.50%	0	0.00%	2	1.07%	108	57.75%
AVCB (if used)	1698	0	0	0	-	0	-	0	-	0	-
Total	1698	187	187	72	38.50%	0	0.00%	2	1.07%	108	57.75%
Cambridge Township, Precinct 2											
Polling	1531	182	182	88	48.35%	0	0.00%	0	0.00%	91	50.00%
AVCB (if used)	1531	0	0	0	-	0	-	0	-	0	-
Total	1531	182	182	88	48.35%	0	0.00%	0	0.00%	91	50.00%
Cambridge Township, Precinct 3											
Polling	1212	150	150	54	36.00%	0	0.00%	0	0.00%	92	61.33%
AVCB (if used)	1212	0	0	0	-	0	-	0	-	0	-
Total	1212	150	150	54	36.00%	0	0.00%	0	0.00%	92	61.33%
Clinton Township, Precinct 1											
Polling	964	90	90	36	40.00%	0	0.00%	0	0.00%	53	58.89%
AVCB (if used)	964	12	12	4	33.33%	0	0.00%	0	0.00%	7	58.33%
Total	964	102	102	40	39.22%	0	0.00%	0	0.00%	60	58.82%
Clinton Township, Precinct 2											
Polling	1791	231	230	76	33.04%	0	0.00%	0	0.00%	150	65.22%
AVCB (if used)	1791	21	21	14	66.67%	0	0.00%	0	0.00%	5	23.81%
Total	1791	252	251	90	35.86%	0	0.00%	0	0.00%	155	61.75%
Deerfield Township, Precinct 1											
Polling	1082	77	77	30	38.96%	1	1.30%	1	1.30%	44	57.14%
AVCB (if used)	1082	0	0	0	-	0	-	0	-	0	-
Total	1082	77	77	30	38.96%	1	1.30%	1	1.30%	44	57.14%
Dover Township, Precinct 1											
Polling	1202	95	95	47	49.47%	0	0.00%	1	1.05%	46	48.42%
AVCB (if used)	1202	0	0	0	-	0	-	0	-	0	-
Total	1202	95	95	47	49.47%	0	0.00%	1	1.05%	46	48.42%
Fairfield Township, Precinct 1											
Polling	1272	94	94	41	43.62%	0	0.00%	1	1.06%	51	54.26%
AVCB (if used)	1272	0	0	0	-	0	-	0	-	0	-
Total	1272	94	94	41	43.62%	0	0.00%	1	1.06%	51	54.26%
Franklin Township, Precinct 1											
Polling	2337	272	272	106	38.97%	0	0.00%	0	0.00%	159	58.46%
AVCB (if used)	2337	0	0	0	-	0	-	0	-	0	-
Total	2337	272	272	106	38.97%	0	0.00%	0	0.00%	159	58.46%
Hudson Township, Precinct 1											
Polling	1224	94	94	57	60.64%	0	0.00%	0	0.00%	34	36.17%
AVCB (if used)	1224	0	0	0	-	0	-	0	-	0	-
Total	1224	94	94	57	60.64%	0	0.00%	0	0.00%	34	36.17%
Macon Township, Precinct 1											
Polling	1051	106	106	39	36.79%	0	0.00%	1	0.94%	65	61.32%
AVCB (if used)	1051	0	0	0	-	0	-	0	-	0	-
Total	1051	106	106	39	36.79%	0	0.00%	1	0.94%	65	61.32%
Charter Township of Madison, Precinct 1											
Polling	1927	193	193	87	45.08%	0	0.00%	0	0.00%	105	54.40%
AVCB (if used)	1927	0	0	0	-	0	-	0	-	0	-
Total	1927	193	193	87	45.08%	0	0.00%	0	0.00%	105	54.40%
Charter Township of Madison, Precinct 2											
Polling	1447	137	136	82	60.29%	0	0.00%	0	0.00%	53	38.97%
AVCB (if used)	1447	0	0	0	-	0	-	0	-	0	-
Total	1447	137	136	82	60.29%	0	0.00%	0	0.00%	53	38.97%
Charter Township of Madison, Precinct 3											
Polling	1281	164	164	71	43.29%	0	0.00%	0	0.00%	90	54.88%
AVCB (if used)	1281	0	0	0	-	0	-	0	-	0	-
Total	1281	164	164	71	43.29%	0	0.00%	0	0.00%	90	54.88%
Medina Township, Precinct 1											

Statement of Votes Cast
Lenawee County, MI
2016 Presidential Primary
SOVC For Jurisdiction Wide, All Counters, All Races

Date: 03/10/16

Time: 13:51:50

Page: 19 of 32

	DEM President							
	Reg. Voters	Times Counted	Total Votes	Hillary Clinton (DEM)	Rocky De La Fuente (DEM)	Martin J. O'Malley (DEM)	Bernie Sanders (DEM)	
Polling	859	46	46	15 32.61%	0 0.00%	0 0.00%	30 65.22%	
AVCB (if used)	859	0	0	0 -	0 -	0 -	0 -	
Total	859	46	46	15 32.61%	0 0.00%	0 0.00%	30 65.22%	
Ogden Township, Precinct 1								
Polling	744	43	43	19 44.19%	0 0.00%	0 0.00%	24 55.81%	
AVCB (if used)	744	0	0	0 -	0 -	0 -	0 -	
Total	744	43	43	19 44.19%	0 0.00%	0 0.00%	24 55.81%	
Palmyra Township, Precinct 1								
Polling	1609	122	122	58 47.54%	0 0.00%	0 0.00%	61 50.00%	
AVCB (if used)	1609	0	0	0 -	0 -	0 -	0 -	
Total	1609	122	122	58 47.54%	0 0.00%	0 0.00%	61 50.00%	
Charter Township of Raisin, Precinct 1								
Polling	3109	344	344	141 40.99%	0 0.00%	1 0.29%	195 56.69%	
AVCB (if used)	3109	0	0	0 -	0 -	0 -	0 -	
Total	3109	344	344	141 40.99%	0 0.00%	1 0.29%	195 56.69%	
Charter Township of Raisin, Precinct 2								
Polling	2592	310	310	131 42.26%	0 0.00%	0 0.00%	174 56.13%	
AVCB (if used)	2592	0	0	0 -	0 -	0 -	0 -	
Total	2592	310	310	131 42.26%	0 0.00%	0 0.00%	174 56.13%	
Ridgeway Township, Precinct 1								
Polling	1106	124	122	47 38.52%	0 0.00%	0 0.00%	74 60.66%	
AVCB (if used)	1106	0	0	0 -	0 -	0 -	0 -	
Total	1106	124	122	47 38.52%	0 0.00%	0 0.00%	74 60.66%	
Riga Township, Precinct 1								
Polling	1074	89	89	27 30.34%	0 0.00%	0 0.00%	58 65.17%	
AVCB (if used)	1074	0	0	0 -	0 -	0 -	0 -	
Total	1074	89	89	27 30.34%	0 0.00%	0 0.00%	58 65.17%	
Rollin Township, Precinct 1								
Polling	2413	216	215	107 49.77%	0 0.00%	0 0.00%	101 46.98%	
AVCB (if used)	2413	0	0	0 -	0 -	0 -	0 -	
Total	2413	216	215	107 49.77%	0 0.00%	0 0.00%	101 46.98%	
Rome Township, Precinct 1								
Polling	1350	85	85	37 43.53%	0 0.00%	1 1.18%	47 55.29%	
AVCB (if used)	1350	0	0	0 -	0 -	0 -	0 -	
Total	1350	85	85	37 43.53%	0 0.00%	1 1.18%	47 55.29%	
Seneca Township, Precinct 1								
Polling	851	53	53	24 45.28%	0 0.00%	0 0.00%	28 52.83%	
AVCB (if used)	851	0	0	0 -	0 -	0 -	0 -	
Total	851	53	53	24 45.28%	0 0.00%	0 0.00%	28 52.83%	
Tecumseh Township, Precinct 1								
Polling	1678	184	184	77 41.85%	0 0.00%	0 0.00%	107 58.15%	
AVCB (if used)	1678	0	0	0 -	0 -	0 -	0 -	
Total	1678	184	184	77 41.85%	0 0.00%	0 0.00%	107 58.15%	
Woodstock Township, Precinct 1								
Polling	1867	170	170	73 42.94%	0 0.00%	0 0.00%	94 55.29%	
AVCB (if used)	1867	0	0	0 -	0 -	0 -	0 -	
Total	1867	170	170	73 42.94%	0 0.00%	0 0.00%	94 55.29%	
Woodstock Township, Precinct 2								
Polling	998	73	73	31 42.47%	0 0.00%	1 1.37%	39 53.42%	
AVCB (if used)	998	0	0	0 -	0 -	0 -	0 -	
Total	998	73	73	31 42.47%	0 0.00%	1 1.37%	39 53.42%	
WASHTENAW Bridgewater Twp P1								
Polling	-	-	-	- -	- -	- -	- -	
AVCB (if used)	-	-	-	- -	- -	- -	- -	
Total	-	-	-	- -	- -	- -	- -	
WASHTENAW Manchester Twp P2								
Polling	-	-	-	- -	- -	- -	- -	
AVCB (if used)	-	-	-	- -	- -	- -	- -	
Total	-	-	-	- -	- -	- -	- -	
WASHTENAW Satine Twp P1								
Polling	-	-	-	- -	- -	- -	- -	

Statement of Votes Cast
 Lenawee County, MI
 2016 Presidential Primary
 SOVC For Jurisdiction Wide, All Counters, All Races

Date:03/10/16
 Time:13:51:50
 Page:20 of 32

	DEM President										
	Reg. Voters	Times Counted	Total Votes	Hillary Clinton (DEM)		Rocky De La Fuente (DEM)		Martin J. O'Malley (DEM)		Bernie Sanders (DEM)	
AVCB (if used)	-	-	-	-	-	-	-	-	-	-	-
Total	-	-	-	-	-	-	-	-	-	-	-
Total											
Polling	71568	7880	7870	3437	43.67%	5	0.06%	21	0.27%	4244	53.93%
AVCB (if used)	71568	33	33	18	54.55%	0	0.00%	0	0.00%	12	36.36%
Total	71568	7913	7903	3455	43.72%	5	0.06%	21	0.27%	4256	53.85%

Statement of Votes Cast
Lenawee County, MI
2016 Presidential Primary
SOVC For Jurisdiction Wide, All Counters, All Races

Date:03/10/16
Time:13:51:50
Page:21 of 32

	DEM President				Ridgeway Twp Prop				
	Uncommitted		Write-In Votes		Reg. Voters	Times Counted	Total Votes	YES	NO
Jurisdiction Wide									
City of Adrian, Precinct 1									
Polling	11	2.47%	0	0.00%	-	-	-	-	-
AVCB (if used)	0	-	0	-	-	-	-	-	-
Total	11	2.47%	0	0.00%	-	-	-	-	-
City of Adrian, Precinct 2									
Polling	6	2.87%	0	0.00%	-	-	-	-	-
AVCB (if used)	0	-	0	-	-	-	-	-	-
Total	6	2.87%	0	0.00%	-	-	-	-	-
City of Adrian, Precinct 3									
Polling	6	2.70%	0	0.00%	-	-	-	-	-
AVCB (if used)	0	-	0	-	-	-	-	-	-
Total	6	2.70%	0	0.00%	-	-	-	-	-
City of Adrian, Precinct 4									
Polling	5	1.37%	0	0.00%	-	-	-	-	-
AVCB (if used)	0	-	0	-	-	-	-	-	-
Total	5	1.37%	0	0.00%	-	-	-	-	-
City of Adrian, Precinct 5									
Polling	7	2.23%	0	0.00%	-	-	-	-	-
AVCB (if used)	0	-	0	-	-	-	-	-	-
Total	7	2.23%	0	0.00%	-	-	-	-	-
City of Adrian, Precinct 6									
Polling	7	2.64%	1	0.38%	-	-	-	-	-
AVCB (if used)	0	-	0	-	-	-	-	-	-
Total	7	2.64%	1	0.38%	-	-	-	-	-
City of Hudson, Precinct 1									
Polling	3	2.54%	0	0.00%	-	-	-	-	-
AVCB (if used)	0	-	0	-	-	-	-	-	-
Total	3	2.54%	0	0.00%	-	-	-	-	-
City of Morenci, Precinct 1									
Polling	2	1.68%	1	0.84%	-	-	-	-	-
AVCB (if used)	0	-	0	-	-	-	-	-	-
Total	2	1.68%	1	0.84%	-	-	-	-	-
City of Tecumseh, Precinct 1									
Polling	12	4.27%	0	0.00%	-	-	-	-	-
AVCB (if used)	0	-	0	-	-	-	-	-	-
Total	12	4.27%	0	0.00%	-	-	-	-	-
City of Tecumseh, Precinct 2									
Polling	3	1.33%	0	0.00%	-	-	-	-	-
AVCB (if used)	0	-	0	-	-	-	-	-	-
Total	3	1.33%	0	0.00%	-	-	-	-	-
City of Tecumseh, Precinct 3									
Polling	6	2.26%	0	0.00%	-	-	-	-	-
AVCB (if used)	0	-	0	-	-	-	-	-	-
Total	6	2.26%	0	0.00%	-	-	-	-	-
City of Tecumseh, Precinct 4									
Polling	6	2.25%	0	0.00%	-	-	-	-	-
AVCB (if used)	0	-	0	-	-	-	-	-	-
Total	6	2.25%	0	0.00%	-	-	-	-	-
Charter Township of Adrian, Precinct 1									
Polling	5	1.77%	0	0.00%	-	-	-	-	-
AVCB (if used)	0	-	0	-	-	-	-	-	-
Total	5	1.77%	0	0.00%	-	-	-	-	-
Charter Township of Adrian, Precinct 2									
Polling	3	1.06%	0	0.00%	-	-	-	-	-
AVCB (if used)	0	-	0	-	-	-	-	-	-
Total	3	1.06%	0	0.00%	-	-	-	-	-
Blissfield Township, Precinct 1									
Polling	1	2.22%	0	0.00%	-	-	-	-	-
AVCB (if used)	0	-	0	-	-	-	-	-	-
Total	1	2.22%	0	0.00%	-	-	-	-	-

Date:03/10/16
Time:13:51:50
Page:22 of 32

	DEM President				Ridgeway Twp Prop					
	Uncommitted		Write-In Votes		Reg. Voters	Times Counted	Total Votes	YES	NO	
Blissfield Township, Precinct 2										
Polling	8	3.40%	0	0.00%	-	-	-	-	-	-
AVCB (if used)	0	-	0	-	-	-	-	-	-	-
Total	8	3.40%	0	0.00%	-	-	-	-	-	-
Cambridge Township, Precinct 1										
Polling	5	2.67%	0	0.00%	-	-	-	-	-	-
AVCB (if used)	0	-	0	-	-	-	-	-	-	-
Total	5	2.67%	0	0.00%	-	-	-	-	-	-
Cambridge Township, Precinct 2										
Polling	3	1.65%	0	0.00%	-	-	-	-	-	-
AVCB (if used)	0	-	0	-	-	-	-	-	-	-
Total	3	1.65%	0	0.00%	-	-	-	-	-	-
Cambridge Township, Precinct 3										
Polling	4	2.67%	0	0.00%	-	-	-	-	-	-
AVCB (if used)	0	-	0	-	-	-	-	-	-	-
Total	4	2.67%	0	0.00%	-	-	-	-	-	-
Clinton Township, Precinct 1										
Polling	1	1.11%	0	0.00%	-	-	-	-	-	-
AVCB (if used)	1	8.33%	0	0.00%	-	-	-	-	-	-
Total	2	1.96%	0	0.00%	-	-	-	-	-	-
Clinton Township, Precinct 2										
Polling	4	1.74%	0	0.00%	-	-	-	-	-	-
AVCB (if used)	2	9.52%	0	0.00%	-	-	-	-	-	-
Total	6	2.39%	0	0.00%	-	-	-	-	-	-
Deerfield Township, Precinct 1										
Polling	1	1.30%	0	0.00%	-	-	-	-	-	-
AVCB (if used)	0	-	0	-	-	-	-	-	-	-
Total	1	1.30%	0	0.00%	-	-	-	-	-	-
Dover Township, Precinct 1										
Polling	1	1.05%	0	0.00%	-	-	-	-	-	-
AVCB (if used)	0	-	0	-	-	-	-	-	-	-
Total	1	1.05%	0	0.00%	-	-	-	-	-	-
Fairfield Township, Precinct 1										
Polling	1	1.06%	0	0.00%	-	-	-	-	-	-
AVCB (if used)	0	-	0	-	-	-	-	-	-	-
Total	1	1.06%	0	0.00%	-	-	-	-	-	-
Franklin Township, Precinct 1										
Polling	7	2.57%	0	0.00%	-	-	-	-	-	-
AVCB (if used)	0	-	0	-	-	-	-	-	-	-
Total	7	2.57%	0	0.00%	-	-	-	-	-	-
Hudson Township, Precinct 1										
Polling	3	3.19%	0	0.00%	-	-	-	-	-	-
AVCB (if used)	0	-	0	-	-	-	-	-	-	-
Total	3	3.19%	0	0.00%	-	-	-	-	-	-
Macon Township, Precinct 1										
Polling	1	0.94%	0	0.00%	-	-	-	-	-	-
AVCB (if used)	0	-	0	-	-	-	-	-	-	-
Total	1	0.94%	0	0.00%	-	-	-	-	-	-
Charter Township of Madison, Precinct 1										
Polling	1	0.52%	0	0.00%	-	-	-	-	-	-
AVCB (if used)	0	-	0	-	-	-	-	-	-	-
Total	1	0.52%	0	0.00%	-	-	-	-	-	-
Charter Township of Madison, Precinct 2										
Polling	1	0.74%	0	0.00%	-	-	-	-	-	-
AVCB (if used)	0	-	0	-	-	-	-	-	-	-
Total	1	0.74%	0	0.00%	-	-	-	-	-	-
Charter Township of Madison, Precinct 3										
Polling	3	1.83%	0	0.00%	-	-	-	-	-	-
AVCB (if used)	0	-	0	-	-	-	-	-	-	-
Total	3	1.83%	0	0.00%	-	-	-	-	-	-
Medina Township, Precinct 1										

Date:03/10/16
Time:13:51:50
Page:23 of 32

[illegible]

Statement of Votes Cast
 Lenawee County, MI
 2016 Presidential Primary
 SOVC For Jurisdiction Wide, All Counters, All Races

Date:03/10/16
 Time:13:51:50
 Page:24 of 32

	DEM President				Ridgeway Twp Prop					
	Uncommitted		Write-In Votes		Reg. Voters	Times Counted	Total Votes	YES		NO
AVCB (if used)	-	-	-	-	-	-	-	-	-	-
Total	-	-	-	-	-	-	-	-	-	-
Total										
Polling	160	2.03%	3	0.04%	1106	449	439	322	73.35%	117 26.65%
AVCB (if used)	3	9.09%	0	0.00%	1106	0	0	0	-	0
Total	163	2.06%	3	0.04%	1106	449	439	322	73.35%	117 26.65%

LIVINGSTON COUNTY BOARD OF CANVASSERS
STATEMENT OF VOTES CAST REPORT
MARCH 8, 2016
PRESIDENTIAL PRIMARY ELECTION
OFFICIAL RESULTS

Date:03/15/16
Time:11:43:36
Page:1 of 28

	TURN OUT		
	Reg. Voters	Cards Cast	% Turnout
Jurisdiction Wide			
Brighton City, Precinct 1			
Polling	1753	644	36.74%
Absentee	1753	0	0.00%
Total	1753	644	36.74%
Brighton City, Precinct 2			
Polling	1392	516	37.07%
Absentee	1392	0	0.00%
Total	1392	516	37.07%
Brighton City, Precinct 3			
Polling	1577	721	45.72%
Absentee	1577	0	0.00%
Total	1577	721	45.72%
Brighton City, Precinct 4			
Polling	1082	528	48.80%
Absentee	1082	0	0.00%
Total	1082	528	48.80%
Howell City, Precinct 1			
Polling	2302	768	33.36%
Absentee	2302	0	0.00%
Total	2302	768	33.36%
Howell City, Precinct 2			
Polling	2082	627	30.12%
Absentee	2082	0	0.00%
Total	2082	627	30.12%
Howell City, Precinct 3			
Polling	2451	923	37.66%
Absentee	2451	0	0.00%
Total	2451	923	37.66%
Brighton Charter Township, Precinct 1			
Polling	1720	556	32.33%
Absentee	1720	258	15.00%
Total	1720	814	47.33%
Brighton Charter Township, Precinct 2			
Polling	1476	426	28.86%
Absentee	1476	135	9.15%
Total	1476	561	38.01%
Brighton Charter Township, Precinct 3			
Polling	1624	510	31.40%
Absentee	1624	277	17.06%
Total	1624	787	48.46%
Brighton Charter Township, Precinct 4			
Polling	1401	460	32.83%
Absentee	1401	138	9.85%
Total	1401	598	42.68%
Brighton Charter Township, Precinct 5			
Polling	998	305	30.56%
Absentee	998	70	7.01%

LIVINGSTON COUNTY BOARD OF CANVASSERS
STATEMENT OF VOTES CAST REPORT
MARCH 8, 2016
PRESIDENTIAL PRIMARY ELECTION
OFFICIAL RESULTS

Date:03/15/16
Time:11:43:36
Page:2 of 28

	TURN OUT		
	Reg. Voters	Cards Cast	% Turnout
Total	998	375	37.58%
Brighton Charter Township, Precinct 6			
Polling	2042	633	31.00%
Absentee	2042	245	12.00%
Total	2042	878	43.00%
Brighton Charter Township, Precinct 7			
Polling	1746	550	31.50%
Absentee	1746	212	12.14%
Total	1746	762	43.64%
Brighton Charter Township, Precinct 8			
Polling	1200	396	33.00%
Absentee	1200	166	13.83%
Total	1200	562	46.83%
Brighton Charter Township, Precinct 9			
Polling	2417	751	31.07%
Absentee	2417	311	12.87%
Total	2417	1062	43.94%
Cohoctah Township, Precinct 1			
Polling	2516	972	38.63%
Absentee	2516	0	0.00%
Total	2516	972	38.63%
Conway Township, Precinct 1			
Polling	2512	832	33.12%
Absentee	2512	118	4.70%
Total	2512	950	37.82%
Deerfield Township, Precinct 1			
Polling	1554	410	26.38%
Absentee	1554	166	10.68%
Total	1554	576	37.07%
Deerfield Township, Precinct 2			
Polling	1712	500	29.21%
Absentee	1712	167	9.75%
Total	1712	667	38.96%
Genoa Charter Township, Precinct 1			
Polling	1801	645	35.81%
Absentee	1801	0	0.00%
Total	1801	645	35.81%
Genoa Charter Township, Precinct 2			
Polling	915	299	32.68%
Absentee	915	0	0.00%
Total	915	299	32.68%
Genoa Charter Township, Precinct 3			
Polling	1780	704	39.55%
Absentee	1780	0	0.00%
Total	1780	704	39.55%
Genoa Charter Township, Precinct 4			
Polling	1363	625	45.85%
Absentee	1363	0	0.00%

LIVINGSTON COUNTY BOARD OF CANVASSERS
STATEMENT OF VOTES CAST REPORT
MARCH 8, 2016
PRESIDENTIAL PRIMARY ELECTION
OFFICIAL RESULTS

Date:03/15/16
Time:11:43:36
Page:3 of 28

	TURN OUT		
	Reg. Voters	Cards Cast	% Turnout
Total	1363	625	45.85%
Genoa Charter Township, Precinct 5			
Polling	965	445	46.11%
Absentee	965	0	0.00%
Total	965	445	46.11%
Genoa Charter Township, Precinct 6			
Polling	2182	1054	48.30%
Absentee	2182	0	0.00%
Total	2182	1054	48.30%
Genoa Charter Township, Precinct 7			
Polling	850	404	47.53%
Absentee	850	0	0.00%
Total	850	404	47.53%
Genoa Charter Township, Precinct 8			
Polling	1278	638	49.92%
Absentee	1278	0	0.00%
Total	1278	638	49.92%
Genoa Charter Township, Precinct 9			
Polling	1494	578	38.69%
Absentee	1494	0	0.00%
Total	1494	578	38.69%
Genoa Charter Township, Precinct 10			
Polling	1401	640	45.68%
Absentee	1401	0	0.00%
Total	1401	640	45.68%
Genoa Charter Township, Precinct 11			
Polling	685	254	37.08%
Absentee	685	0	0.00%
Total	685	254	37.08%
Genoa Charter Township, Precinct 12			
Polling	131	64	48.85%
Absentee	131	0	0.00%
Total	131	64	48.85%
Genoa Charter Township, Precinct 13			
Polling	714	261	36.55%
Absentee	714	0	0.00%
Total	714	261	36.55%
Green Oak Charter Township, Precinct 1			
Polling	1882	551	29.28%
Absentee	1882	120	6.38%
Total	1882	671	35.65%
Green Oak Charter Township, Precinct 2			
Polling	1594	514	32.25%
Absentee	1594	106	6.65%
Total	1594	620	38.90%
Green Oak Charter Township, Precinct 3			
Polling	1982	586	29.57%
Absentee	1982	141	7.11%

LIVINGSTON COUNTY BOARD OF CANVASSERS
STATEMENT OF VOTES CAST REPORT
MARCH 8, 2016
PRESIDENTIAL PRIMARY ELECTION
OFFICIAL RESULTS

Date:03/15/16
Time:11:43:36
Page:4 of 28

	TURN OUT		
	Reg. Voters	Cards Cast	% Turnout
Total	1982	727	36.68%
Green Oak Charter Township, Precinct 4			
Polling	1999	651	32.57%
Absentee	1999	176	8.80%
Total	1999	827	41.37%
Green Oak Charter Township, Precinct 5			
Polling	1618	543	33.56%
Absentee	1618	151	9.33%
Total	1618	694	42.89%
Green Oak Charter Township, Precinct 6			
Polling	1884	571	30.31%
Absentee	1884	260	13.80%
Total	1884	831	44.11%
Green Oak Charter Township, Precinct 7			
Polling	1055	293	27.77%
Absentee	1055	84	7.96%
Total	1055	377	35.73%
Green Oak Charter Township, Precinct 8			
Polling	1400	491	35.07%
Absentee	1400	103	7.36%
Total	1400	594	42.43%
Green Oak Charter Township, Precinct 9			
Polling	1062	355	33.43%
Absentee	1062	127	11.96%
Total	1062	482	45.39%
Hamburg Township, Precinct 1			
Polling	2651	895	33.76%
Absentee	2651	208	7.85%
Total	2651	1103	41.61%
Hamburg Township, Precinct 2			
Polling	1995	712	35.69%
Absentee	1995	180	9.02%
Total	1995	892	44.71%
Hamburg Township, Precinct 3			
Polling	2345	740	31.56%
Absentee	2345	222	9.47%
Total	2345	962	41.02%
Hamburg Township, Precinct 4			
Polling	2015	671	33.30%
Absentee	2015	233	11.56%
Total	2015	904	44.86%
Hamburg Township, Precinct 5			
Polling	1922	621	32.31%
Absentee	1922	182	9.47%
Total	1922	803	41.78%
Hamburg Township, Precinct 6			
Polling	2609	761	29.17%
Absentee	2609	331	12.69%

LIVINGSTON COUNTY BOARD OF CANVASSERS
STATEMENT OF VOTES CAST REPORT
MARCH 8, 2016
PRESIDENTIAL PRIMARY ELECTION
OFFICIAL RESULTS

Date:03/15/16
Time:11:43:36
Page:5 of 28

	TURN OUT		
	Reg. Voters	Cards Cast	% Turnout
Total	2609	1092	41.86%
Hamburg Township, Precinct 7			
Polling	1512	520	34.39%
Absentee	1512	184	12.17%
Total	1512	704	46.56%
Hamburg Township, Precinct 8			
Polling	1319	448	33.97%
Absentee	1319	107	8.11%
Total	1319	555	42.08%
Handy Township, Precinct 1			
Polling	1463	462	31.58%
Absentee	1463	72	4.92%
Total	1463	534	36.50%
Handy Township, Precinct 2			
Polling	2016	520	25.79%
Absentee	2016	106	5.26%
Total	2016	626	31.05%
Handy Township, Precinct 3			
Polling	2336	708	30.31%
Absentee	2336	106	4.54%
Total	2336	814	34.85%
Hartland Township, Precinct 1			
Polling	2206	684	31.01%
Absentee	2206	276	12.51%
Total	2206	960	43.52%
Hartland Township, Precinct 2			
Polling	2325	759	32.65%
Absentee	2325	117	5.03%
Total	2325	876	37.68%
Hartland Township, Precinct 3			
Polling	2599	724	27.86%
Absentee	2599	258	9.93%
Total	2599	982	37.78%
Hartland Township, Precinct 4			
Polling	2070	640	30.92%
Absentee	2070	184	8.89%
Total	2070	824	39.81%
Hartland Township, Precinct 5			
Polling	1611	476	29.55%
Absentee	1611	170	10.55%
Total	1611	646	40.10%
Howell Township, Precinct 1			
Polling	1832	519	28.33%
Absentee	1832	173	9.44%
Total	1832	692	37.77%
Howell Township, Precinct 2			
Polling	1803	587	32.56%
Absentee	1803	152	8.43%

LIVINGSTON COUNTY BOARD OF CANVASSERS
STATEMENT OF VOTES CAST REPORT
MARCH 8, 2016
PRESIDENTIAL PRIMARY ELECTION
OFFICIAL RESULTS

Date:03/15/16
Time:11:43:36
Page:6 of 28

	TURN OUT		
	Reg. Voters	Cards Cast	% Turnout
Total	1803	739	40.99%
Howell Township, Precinct 3			
Polling	1636	399	24.39%
Absentee	1636	132	8.07%
Total	1636	531	32.46%
Iosco Township, Precinct 1			
Polling	1254	472	37.64%
Absentee	1254	0	0.00%
Total	1254	472	37.64%
Iosco Township, Precinct 2			
Polling	1597	563	35.25%
Absentee	1597	0	0.00%
Total	1597	563	35.25%
Marion Township, Precinct 1			
Polling	2119	629	29.68%
Absentee	2119	201	9.49%
Total	2119	830	39.17%
Marion Township, Precinct 2			
Polling	2208	701	31.75%
Absentee	2208	230	10.42%
Total	2208	931	42.16%
Marion Township, Precinct 3			
Polling	1493	417	27.93%
Absentee	1493	209	14.00%
Total	1493	626	41.93%
Marion Township, Precinct 4			
Polling	2080	691	33.22%
Absentee	2080	220	10.58%
Total	2080	911	43.80%
Oceola Township, Precinct 1			
Polling	2231	656	29.40%
Absentee	2231	277	12.42%
Total	2231	933	41.82%
Oceola Township, Precinct 2			
Polling	2332	668	28.64%
Absentee	2332	254	10.89%
Total	2332	922	39.54%
Oceola Township, Precinct 3			
Polling	2437	658	27.00%
Absentee	2437	205	8.41%
Total	2437	863	35.41%
Oceola Township, Precinct 4			
Polling	1697	556	32.76%
Absentee	1697	170	10.02%
Total	1697	726	42.78%
Oceola Township, Precinct 5			
Polling	876	251	28.65%
Absentee	876	169	19.29%

LIVINGSTON COUNTY BOARD OF CANVASSERS
STATEMENT OF VOTES CAST REPORT
MARCH 8, 2016
PRESIDENTIAL PRIMARY ELECTION
OFFICIAL RESULTS

Date:03/15/16
Time:11:43:36
Page:7 of 28

	TURN OUT		
	Reg. Voters	Cards Cast	% Turnout
Total	876	420	47.95%
Putnam Township, Precinct 1			
Polling	1323	424	32.05%
Absentee	1323	130	9.83%
Total	1323	554	41.87%
Putnam Township, Precinct 2			
Polling	1892	598	31.61%
Absentee	1892	211	11.15%
Total	1892	809	42.76%
Putnam Township, Precinct 3			
Polling	1583	491	31.02%
Absentee	1583	87	5.50%
Total	1583	578	36.51%
Putnam Township, Precinct 4			
Polling	1230	393	31.95%
Absentee	1230	163	13.25%
Total	1230	556	45.20%
Tyrone Township, Precinct 1			
Polling	2253	541	24.01%
Absentee	2253	201	8.92%
Total	2253	742	32.93%
Tyrone Township, Precinct 2			
Polling	2228	680	30.52%
Absentee	2228	251	11.27%
Total	2228	931	41.79%
Tyrone Township, Precinct 3			
Polling	2110	575	27.25%
Absentee	2110	257	12.18%
Total	2110	832	39.43%
Tyrone Township, Precinct 4			
Polling	1796	510	28.40%
Absentee	1796	180	10.02%
Total	1796	690	38.42%
Unadilla Township, Precinct 1			
Polling	2452	854	34.83%
Absentee	2452	0	0.00%
Total	2452	854	34.83%
Total			
Polling	141048	46368	32.87%
Absentee	141048	10339	7.33%
Total	141048	56707	40.20%

LIVINGSTON COUNTY BOARD OF CANVASSERS
STATEMENT OF VOTES CAST REPORT
MARCH 8, 2016
PRESIDENTIAL PRIMARY ELECTION
OFFICIAL RESULTS

Date: 03/15/16
Time: 11:43:36
Page: 8 of 28

	U.S. President (Rep)									
	Reg. Voters	Times Counted	Total Votes	Jeb Bush (Rep)	Ben Carson (Rep)	Chris Christie (Rep)	Ted Cruz (Rep)	Carly Fiorina (Rep)	Lindsey Graham (Rep)	Mike Huckabee (Rep)
Jurisdiction Wide										
Brighton City, Precinct 1										
Polling	1753	349	349	5	5	0	79	1	0	1
Absentee	1753	0	0	0	0	0	0	0	0	0
Total	1753	349	349	5	5	0	79	1	0	1
Brighton City, Precinct 2										
Polling	1392	297	297	5	3	1	51	0	0	1
Absentee	1392	0	0	0	0	0	0	0	0	0
Total	1392	297	297	5	3	1	51	0	0	1
Brighton City, Precinct 3										
Polling	1577	440	440	3	5	0	97	0	0	2
Absentee	1577	0	0	0	0	0	0	0	0	0
Total	1577	440	440	3	5	0	97	0	0	2
Brighton City, Precinct 4										
Polling	1082	369	369	6	1	1	82	0	0	0
Absentee	1082	0	0	0	0	0	0	0	0	0
Total	1082	369	369	6	1	1	82	0	0	0
Howell City, Precinct 1										
Polling	2302	483	483	4	18	0	143	0	0	0
Absentee	2302	0	0	0	0	0	0	0	0	0
Total	2302	483	483	4	18	0	143	0	0	0
Howell City, Precinct 2										
Polling	2082	351	351	6	5	1	80	0	3	4
Absentee	2082	0	0	0	0	0	0	0	0	0
Total	2082	351	351	6	5	1	80	0	3	4
Howell City, Precinct 3										
Polling	2451	582	581	2	18	4	145	0	0	3
Absentee	2451	0	0	0	0	0	0	0	0	0
Total	2451	582	581	2	18	4	145	0	0	3
Brighton Charter Township, Precinct 1										
Polling	1720	407	407	0	3	0	108	0	0	0
Absentee	1720	204	203	3	7	0	41	0	0	0
Total	1720	611	610	3	10	0	149	0	0	0
Brighton Charter Township, Precinct 2										
Polling	1476	308	308	0	3	0	85	0	0	0
Absentee	1476	93	93	2	0	2	16	0	0	0
Total	1476	401	401	2	3	2	101	0	0	0
Brighton Charter Township, Precinct 3										
Polling	1624	346	346	0	2	0	75	0	1	0
Absentee	1624	200	200	7	2	1	28	0	0	0
Total	1624	546	546	7	4	1	103	0	1	0
Brighton Charter Township, Precinct 4										
Polling	1401	337	337	0	2	0	99	1	0	0
Absentee	1401	91	91	0	3	1	13	0	0	1
Total	1401	428	428	0	5	1	112	1	0	1
Brighton Charter Township, Precinct 5										
Polling	998	196	196	1	1	0	40	0	0	0
Absentee	998	47	47	5	2	0	7	0	0	0

LIVINGSTON COUNTY BOARD OF CANVASSERS
STATEMENT OF VOTES CAST REPORT
MARCH 8, 2016
PRESIDENTIAL PRIMARY ELECTION
OFFICIAL RESULTS

Date:03/15/16
Time:11:43:36
Page:10 of 28

	U.S. President (Rep)									
	Reg. Voters	Times Counted	Total Votes	Feb Bush (Rep)	Ben Carson (Rep)	Chris Christie (Rep)	Ted Cruz (Rep)	Carly Fiorina (Rep)	Lindsey Graham (Rep)	Mike Huckabee (Rep)
Total	1363	406	406	1	7	0	95	0	0	0
Genoa Charter Township, Precinct 5										
Polling	965	331	330	2	4	1	99	0	0	2
Absentee	965	0	0	0	0	0	0	0	0	0
Total	965	331	330	2	4	1	99	0	0	2
Genoa Charter Township, Precinct 6										
Polling	2182	818	818	8	12	4	128	1	0	1
Absentee	2182	0	0	0	0	0	0	0	0	0
Total	2182	818	818	8	12	4	128	1	0	1
Genoa Charter Township, Precinct 7										
Polling	850	294	294	1	3	2	55	0	0	0
Absentee	850	0	0	0	0	0	0	0	0	0
Total	850	294	294	1	3	2	55	0	0	0
Genoa Charter Township, Precinct 8										
Polling	1278	501	501	4	1	1	102	0	0	2
Absentee	1278	0	0	0	0	0	0	0	0	0
Total	1278	501	501	4	1	1	102	0	0	2
Genoa Charter Township, Precinct 9										
Polling	1494	423	423	2	3	1	95	0	0	2
Absentee	1494	0	0	0	0	0	0	0	0	0
Total	1494	423	423	2	3	1	95	0	0	2
Genoa Charter Township, Precinct 10										
Polling	1401	471	470	5	7	2	115	1	0	1
Absentee	1401	0	0	0	0	0	0	0	0	0
Total	1401	471	470	5	7	2	115	1	0	1
Genoa Charter Township, Precinct 11										
Polling	685	174	174	0	5	0	38	1	0	1
Absentee	685	0	0	0	0	0	0	0	0	0
Total	685	174	174	0	5	0	38	1	0	1
Genoa Charter Township, Precinct 12										
Polling	131	41	41	0	0	1	11	0	0	0
Absentee	131	0	0	0	0	0	0	0	0	0
Total	131	41	41	0	0	1	11	0	0	0
Genoa Charter Township, Precinct 13										
Polling	714	161	160	3	2	0	21	0	0	0
Absentee	714	0	0	0	0	0	0	0	0	0
Total	714	161	160	3	2	0	21	0	0	0
Green Oak Charter Township, Precinct 1										
Polling	1882	363	363	2	2	0	75	1	0	1
Absentee	1882	80	80	2	4	0	12	0	0	0
Total	1882	443	443	4	6	0	87	1	0	1
Green Oak Charter Township, Precinct 2										
Polling	1594	319	319	0	3	1	98	0	0	1
Absentee	1594	76	76	0	0	0	21	0	0	0
Total	1594	395	395	0	3	1	119	0	0	1
Green Oak Charter Township, Precinct 3										
Polling	1982	363	363	1	2	0	101	0	0	0
Absentee	1982	87	87	0	5	1	16	0	0	1

LIVINGSTON COUNTY BOARD OF CANVASSERS
STATEMENT OF VOTES CAST REPORT
MARCH 8, 2016
PRESIDENTIAL PRIMARY ELECTION
OFFICIAL RESULTS

Date: 03/15/16
Time: 11:43:36
Page: 11 of 28

	U.S. President (Rep)									
	Reg. Voters	Times Counted	Total Votes	Job Bush (Rep)	Ben Carson (Rep)	Chris Christie (Rep)	Ed Cruz (Rep)	Carly Fiorina (Rep)	Lindsey Graham (Rep)	Mike Huckabee (Rep)
Total	1982	450	450	1	7	1	117	0	0	1
Green Oak Charter Township, Precinct 4										
Polling	1999	463	463	1	3	1	100	0	0	1
Absentee	1999	125	124	2	2	0	14	0	0	1
Total	1999	588	587	3	5	1	114	0	0	2
Green Oak Charter Township, Precinct 5										
Polling	1618	416	416	0	1	0	95	0	0	1
Absentee	1618	109	109	1	3	0	22	1	0	0
Total	1618	525	525	1	4	0	117	1	0	1
Green Oak Charter Township, Precinct 6										
Polling	1884	400	400	0	0	1	77	0	0	0
Absentee	1884	175	173	6	5	0	28	0	0	1
Total	1884	575	573	6	5	1	105	0	0	1
Green Oak Charter Township, Precinct 7										
Polling	1055	170	170	0	1	0	34	0	0	0
Absentee	1055	48	48	0	2	0	8	0	0	0
Total	1055	218	218	0	3	0	42	0	0	0
Green Oak Charter Township, Precinct 8										
Polling	1400	339	339	0	3	0	75	0	0	1
Absentee	1400	66	66	3	1	0	9	0	0	1
Total	1400	405	405	3	4	0	84	0	0	2
Green Oak Charter Township, Precinct 9										
Polling	1062	233	233	0	3	0	67	0	0	1
Absentee	1062	98	97	3	8	1	21	0	0	0
Total	1062	331	330	3	11	1	88	0	0	1
Hamburg Township, Precinct 1										
Polling	2651	619	619	0	4	0	182	1	0	1
Absentee	2651	152	152	2	1	0	38	1	0	1
Total	2651	771	771	2	5	0	220	2	0	2
Hamburg Township, Precinct 2										
Polling	1995	461	461	1	2	0	130	1	0	0
Absentee	1995	113	113	1	4	0	19	0	0	1
Total	1995	574	574	2	6	0	149	1	0	1
Hamburg Township, Precinct 3										
Polling	2345	501	501	2	2	0	128	0	0	0
Absentee	2345	124	124	2	8	0	19	2	0	1
Total	2345	625	625	4	10	0	147	2	0	1
Hamburg Township, Precinct 4										
Polling	2015	400	400	1	2	0	84	0	0	2
Absentee	2015	151	150	1	1	1	21	0	0	0
Total	2015	551	550	2	3	1	105	0	0	2
Hamburg Township, Precinct 5										
Polling	1922	388	388	1	2	1	99	0	0	0
Absentee	1922	118	118	3	3	1	15	0	0	0
Total	1922	506	506	4	5	2	114	0	0	0
Hamburg Township, Precinct 6										
Polling	2609	494	494	0	4	1	124	0	0	0
Absentee	2609	221	220	2	7	1	36	1	0	1

LIVINGSTON COUNTY BOARD OF CANVASSERS
STATEMENT OF VOTES CAST REPORT
MARCH 8, 2016
PRESIDENTIAL PRIMARY ELECTION
OFFICIAL RESULTS

Date: 03/15/16
Time: 11:43:36
Page: 12 of 28

	U.S. President (Rep)									
	Reg. Voters	Times Counted	Total Votes	Job Bush (Rep)	Ben Carson (Rep)	Chris Christie (Rep)	Fed Cruz (Rep)	Carly Fiorina (Rep)	Lindsey Graham (Rep)	Mike Huckabee (Rep)
Total	2609	715	714	2	11	2	160	1	0	1
Hamburg Township, Precinct 7										
Polling	1512	326	326	0	1	0	87	0	0	0
Absentee	1512	116	116	3	3	0	20	3	0	2
Total	1512	442	442	3	4	0	107	3	0	2
Hamburg Township, Precinct 8										
Polling	1319	271	271	1	3	1	60	0	0	0
Absentee	1319	87	86	1	4	1	14	1	0	0
Total	1319	358	357	2	7	2	74	1	0	0
Handy Township, Precinct 1										
Polling	1463	315	315	1	3	0	95	0	0	2
Absentee	1463	54	54	2	0	0	3	0	0	3
Total	1463	369	369	3	3	0	98	0	0	5
Handy Township, Precinct 2										
Polling	2016	349	349	0	3	0	114	0	0	1
Absentee	2016	77	77	4	5	0	16	0	0	0
Total	2016	426	426	4	8	0	130	0	0	1
Handy Township, Precinct 3										
Polling	2336	473	473	2	4	0	147	2	0	0
Absentee	2336	81	81	1	1	0	17	0	0	0
Total	2336	554	554	3	5	0	164	2	0	0
Hartland Township, Precinct 1										
Polling	2206	489	489	0	5	0	132	0	0	0
Absentee	2206	211	211	1	8	0	44	1	0	0
Total	2206	700	700	1	13	0	176	1	0	0
Hartland Township, Precinct 2										
Polling	2325	540	540	1	5	1	159	1	0	1
Absentee	2325	86	86	1	3	1	13	0	0	0
Total	2325	626	626	2	8	2	172	1	0	1
Hartland Township, Precinct 3										
Polling	2599	511	511	1	4	0	150	0	0	1
Absentee	2599	187	185	4	1	1	35	0	0	0
Total	2599	698	696	5	5	1	185	0	0	1
Hartland Township, Precinct 4										
Polling	2070	473	473	0	3	0	127	0	0	0
Absentee	2070	129	129	3	3	0	26	0	0	1
Total	2070	602	602	3	6	0	153	0	0	1
Hartland Township, Precinct 5										
Polling	1611	346	346	0	2	0	107	0	0	1
Absentee	1611	124	123	6	2	0	12	1	0	0
Total	1611	470	469	6	4	0	119	1	0	1
Howell Township, Precinct 1										
Polling	1832	358	358	2	2	2	99	0	0	0
Absentee	1832	113	113	4	7	1	16	0	0	1
Total	1832	471	471	6	9	3	115	0	0	1
Howell Township, Precinct 2										
Polling	1803	419	419	0	2	1	108	1	0	1
Absentee	1803	105	105	7	5	0	20	0	0	0

LIVINGSTON COUNTY BOARD OF CANVASSERS
STATEMENT OF VOTES CAST REPORT
MARCH 8, 2016
PRESIDENTIAL PRIMARY ELECTION
OFFICIAL RESULTS

Date: 03/15/16

Time: 11:43:37

Page: 13 of 28

	U.S. President (Rep)									
	Reg. Voters	Times Counted	Total Votes	Deb Bush (Rep)	Ben Carson (Rep)	Chris Christie (Rep)	Fred Cruz (Rep)	Carly Fiorina (Rep)	Lindsey Graham (Rep)	Mike Huckabee (Rep)
Total	1803	524	524	7	7	1	128	1	0	1
Howell Township, Precinct 3										
Polling	1636	282	282	1	2	0	80	0	0	0
Absentee	1636	82	82	1	2	0	15	0	0	0
Total	1636	364	364	2	4	0	95	0	0	0
Iosco Township, Precinct 1										
Polling	1254	355	355	1	1	1	70	0	0	0
Absentee	1254	0	0	0	0	0	0	0	0	0
Total	1254	355	355	1	1	1	70	0	0	0
Iosco Township, Precinct 2										
Polling	1597	410	410	1	6	0	92	0	0	0
Absentee	1597	0	0	0	0	0	0	0	0	0
Total	1597	410	410	1	6	0	92	0	0	0
Marion Township, Precinct 1										
Polling	2119	472	472	4	3	2	127	0	0	0
Absentee	2119	151	150	2	3	0	36	0	0	2
Total	2119	623	622	6	6	2	163	0	0	2
Marion Township, Precinct 2										
Polling	2208	503	503	3	2	0	118	0	0	1
Absentee	2208	169	168	8	0	0	31	0	0	2
Total	2208	672	671	11	2	0	149	0	0	3
Marion Township, Precinct 3										
Polling	1493	315	315	0	1	0	67	0	0	0
Absentee	1493	153	153	2	2	4	24	1	0	0
Total	1493	468	468	2	3	4	91	1	0	0
Marion Township, Precinct 4										
Polling	2080	513	513	0	4	0	143	0	0	0
Absentee	2080	167	167	4	5	1	22	2	0	3
Total	2080	680	680	4	9	1	165	2	0	3
Oceola Township, Precinct 1										
Polling	2231	455	455	0	4	0	128	0	0	0
Absentee	2231	208	208	6	4	2	35	1	0	0
Total	2231	663	663	6	8	2	163	1	0	0
Oceola Township, Precinct 2										
Polling	2332	437	437	1	1	0	112	0	1	0
Absentee	2332	170	170	5	4	1	38	0	0	0
Total	2332	607	607	6	5	1	150	0	1	0
Oceola Township, Precinct 3										
Polling	2437	487	487	1	4	0	134	1	0	0
Absentee	2437	158	158	5	1	3	25	0	0	2
Total	2437	645	645	6	5	3	159	1	0	2
Oceola Township, Precinct 4										
Polling	1697	414	414	0	3	0	149	0	0	0
Absentee	1697	130	130	2	5	1	32	1	0	1
Total	1697	544	544	2	8	1	181	1	0	1
Oceola Township, Precinct 5										
Polling	876	182	182	1	0	0	40	0	0	0
Absentee	876	139	139	3	2	0	12	0	0	0

LIVINGSTON COUNTY BOARD OF CANVASSERS
STATEMENT OF VOTES CAST REPORT
MARCH 8, 2016
PRESIDENTIAL PRIMARY ELECTION
OFFICIAL RESULTS

Date:03/15/16
Time:11:43:37
Page:14 of 28

	U.S. President (Rep)									
	Reg. Voters	Times Counted	Total Votes	Deb Bush (Rep)	Ben Carson (Rep)	Chris Christie (Rep)	Ted Cruz (Rep)	Carly Fiorina (Rep)	Lindsey Graham (Rep)	Mike Huckabee (Rep)
Total	876	321	321	4	2	0	52	0	0	0
Putnam Township, Precinct 1										
Polling	1323	250	250	0	3	0	67	0	0	0
Absentee	1323	71	71	2	2	0	9	0	0	0
Total	1323	321	321	2	5	0	76	0	0	0
Putnam Township, Precinct 2										
Polling	1892	398	398	1	3	1	120	0	0	0
Absentee	1892	146	146	3	7	0	29	0	0	0
Total	1892	544	544	4	10	1	149	0	0	0
Putnam Township, Precinct 3										
Polling	1583	297	297	0	0	0	86	0	0	0
Absentee	1583	44	44	2	3	0	7	0	0	0
Total	1583	341	341	2	3	0	93	0	0	0
Putnam Township, Precinct 4										
Polling	1230	262	262	0	2	0	60	0	0	0
Absentee	1230	109	109	2	8	0	16	1	0	0
Total	1230	371	371	2	10	0	76	1	0	0
Tyrone Township, Precinct 1										
Polling	2253	356	356	1	3	0	76	0	0	0
Absentee	2253	144	144	5	6	0	19	0	0	2
Total	2253	500	500	6	9	0	95	0	0	2
Tyrone Township, Precinct 2										
Polling	2228	487	487	0	4	0	146	1	0	0
Absentee	2228	155	155	2	2	0	25	0	0	0
Total	2228	642	642	2	6	0	171	1	0	0
Tyrone Township, Precinct 3										
Polling	2110	392	392	1	2	0	78	0	0	1
Absentee	2110	178	178	3	4	2	44	0	0	0
Total	2110	570	570	4	6	2	122	0	0	1
Tyrone Township, Precinct 4										
Polling	1796	372	372	1	5	1	89	0	0	0
Absentee	1796	147	147	5	2	0	24	0	0	0
Total	1796	519	519	6	7	1	113	0	0	0
Unadilla Township, Precinct 1										
Polling	2452	536	536	2	7	0	122	1	0	0
Absentee	2452	0	0	0	0	0	0	0	0	0
Total	2452	536	536	2	7	0	122	1	0	0
Total										
Polling	141048	31769	31763	108	277	38	8073	17	6	41
Absentee	141048	7319	7306	156	208	33	1251	18	0	28
Total	141048	39088	39069	264	485	71	9324	35	6	69

LIVINGSTON COUNTY BOARD OF CANVASSERS
STATEMENT OF VOTES CAST REPORT
MARCH 8, 2016
PRESIDENTIAL PRIMARY ELECTION
OFFICIAL RESULTS

Date: 03/15/16
Time: 11:43:37
Page: 15 of 28

	U.S. President (Rep)							Write-In Votes
	John R. Kasich (Rep)	George Pataki (Rep)	Rand Paul (Rep)	Marco Rubio (Rep)	Rick Santorum (Rep)	Donald J. Trump (Rep)	Uncommitted	
Jurisdiction Wide								
Brighton City, Precinct 1								
Polling	77	0	2	43	2	129	5	0
Absentee	0	0	0	0	0	0	0	0
Total	77	0	2	43	2	129	5	0
Brighton City, Precinct 2								
Polling	90	0	1	20	0	118	7	0
Absentee	0	0	0	0	0	0	0	0
Total	90	0	1	20	0	118	7	0
Brighton City, Precinct 3								
Polling	148	0	3	40	0	132	10	0
Absentee	0	0	0	0	0	0	0	0
Total	148	0	3	40	0	132	10	0
Brighton City, Precinct 4								
Polling	129	0	0	42	0	100	8	0
Absentee	0	0	0	0	0	0	0	0
Total	129	0	0	42	0	100	8	0
Howell City, Precinct 1								
Polling	109	0	2	46	1	154	6	0
Absentee	0	0	0	0	0	0	0	0
Total	109	0	2	46	1	154	6	0
Howell City, Precinct 2								
Polling	92	0	0	17	1	135	7	0
Absentee	0	0	0	0	0	0	0	0
Total	92	0	0	17	1	135	7	0
Howell City, Precinct 3								
Polling	154	1	3	56	0	186	9	0
Absentee	0	0	0	0	0	0	0	0
Total	154	1	3	56	0	186	9	0
Brighton Charter Township, Precinct 1								
Polling	110	0	1	32	1	151	1	0
Absentee	36	0	1	29	0	73	13	0
Total	146	0	2	61	1	224	14	0
Brighton Charter Township, Precinct 2								
Polling	68	0	0	20	1	131	0	0
Absentee	8	0	0	18	0	44	3	0
Total	76	0	0	38	1	175	3	0
Brighton Charter Township, Precinct 3								
Polling	123	0	0	23	0	121	1	0
Absentee	36	0	0	41	1	77	7	0
Total	159	0	0	64	1	198	8	0
Brighton Charter Township, Precinct 4								
Polling	113	0	1	29	0	91	1	0
Absentee	14	0	0	17	0	41	1	0
Total	127	0	1	46	0	132	2	0
Brighton Charter Township, Precinct 5								
Polling	46	0	1	8	0	99	0	0
Absentee	3	0	0	9	0	21	0	0

LIVINGSTON COUNTY BOARD OF CANVASSERS
STATEMENT OF VOTES CAST REPORT
MARCH 8, 2016
PRESIDENTIAL PRIMARY ELECTION
OFFICIAL RESULTS

Date: 03/15/16
Time: 11:43:37
Page: 16 of 28

	U.S. President (Rep)							
	John R. Kasich (Rep)	George Pataki (Rep)	Rand Paul (Rep)	Marco Rubio (Rep)	Rick Santorum (Rep)	Donald J. Trump (Rep)	Uncommitted	Write-In Votes
Total	49	0	1	17	0	120	0	0
Brighton Charter Township, Precinct 6								
Polling	141	0	2	33	0	154	2	0
Absentee	23	0	0	24	0	96	5	0
Total	164	0	2	57	0	250	7	0
Brighton Charter Township, Precinct 7								
Polling	102	0	1	26	0	142	1	0
Absentee	30	0	0	19	0	59	6	0
Total	132	0	1	45	0	201	7	0
Brighton Charter Township, Precinct 8								
Polling	87	0	0	14	0	98	1	0
Absentee	21	0	0	18	0	64	5	0
Total	108	0	0	32	0	162	6	0
Brighton Charter Township, Precinct 9								
Polling	176	0	0	36	0	184	1	1
Absentee	45	1	2	45	0	93	5	0
Total	221	1	2	81	0	277	6	1
Cohoctah Township, Precinct 1								
Polling	118	0	3	39	1	327	12	0
Absentee	0	0	0	0	0	0	0	0
Total	118	0	3	39	1	327	12	0
Conway Township, Precinct 1								
Polling	132	1	3	27	0	244	5	0
Absentee	6	0	0	14	0	32	3	0
Total	138	1	3	41	0	276	8	0
Deerfield Township, Precinct 1								
Polling	69	0	0	8	0	104	2	0
Absentee	21	0	0	13	0	60	7	0
Total	90	0	0	21	0	164	9	0
Deerfield Township, Precinct 2								
Polling	76	0	2	22	0	183	2	0
Absentee	13	0	0	13	0	81	3	0
Total	89	0	2	35	0	264	5	0
Genoa Charter Township, Precinct 1								
Polling	79	0	0	50	0	185	2	0
Absentee	0	0	0	0	0	0	0	0
Total	79	0	0	50	0	185	2	0
Genoa Charter Township, Precinct 2								
Polling	29	0	1	18	0	81	1	0
Absentee	0	0	0	0	0	0	0	0
Total	29	0	1	18	0	81	1	0
Genoa Charter Township, Precinct 3								
Polling	136	0	0	50	3	156	3	0
Absentee	0	0	0	0	0	0	0	0
Total	136	0	0	50	3	156	3	0
Genoa Charter Township, Precinct 4								
Polling	128	0	0	33	0	133	9	0
Absentee	0	0	0	0	0	0	0	0

LIVINGSTON COUNTY BOARD OF CANVASSERS
STATEMENT OF VOTES CAST REPORT
MARCH 8, 2016
PRESIDENTIAL PRIMARY ELECTION
OFFICIAL RESULTS

Date:03/15/16
Time:11:43:37
Page:17 of 28

	U.S. President (Rep)							
	John R. Kasich (Rep)	George Pataki (Rep)	Rand Paul (Rep)	Marco Rubio (Rep)	Rick Santorum (Rep)	Donald J. Trump (Rep)	Uncommitted	Write-In Votes
Total	128	0	0	33	0	133	9	0
Genoa Charter Township, Precinct 5								
Polling	71	0	0	19	0	131	1	0
Absentee	0	0	0	0	0	0	0	0
Total	71	0	0	19	0	131	1	0
Genoa Charter Township, Precinct 6								
Polling	228	0	1	105	1	316	11	2
Absentee	0	0	0	0	0	0	0	0
Total	228	0	1	105	1	316	11	2
Genoa Charter Township, Precinct 7								
Polling	119	1	0	26	0	84	3	0
Absentee	0	0	0	0	0	0	0	0
Total	119	1	0	26	0	84	3	0
Genoa Charter Township, Precinct 8								
Polling	139	0	1	53	0	187	10	1
Absentee	0	0	0	0	0	0	0	0
Total	139	0	1	53	0	187	10	1
Genoa Charter Township, Precinct 9								
Polling	73	0	2	34	0	204	7	0
Absentee	0	0	0	0	0	0	0	0
Total	73	0	2	34	0	204	7	0
Genoa Charter Township, Precinct 10								
Polling	85	0	0	54	0	193	7	0
Absentee	0	0	0	0	0	0	0	0
Total	85	0	0	54	0	193	7	0
Genoa Charter Township, Precinct 11								
Polling	49	0	1	15	0	61	3	0
Absentee	0	0	0	0	0	0	0	0
Total	49	0	1	15	0	61	3	0
Genoa Charter Township, Precinct 12								
Polling	5	0	0	3	0	20	1	0
Absentee	0	0	0	0	0	0	0	0
Total	5	0	0	3	0	20	1	0
Genoa Charter Township, Precinct 13								
Polling	29	0	1	13	0	87	3	1
Absentee	0	0	0	0	0	0	0	0
Total	29	0	1	13	0	87	3	1
Green Oak Charter Township, Precinct 1								
Polling	102	0	0	23	0	156	1	0
Absentee	13	0	0	5	1	40	3	0
Total	115	0	0	28	1	196	4	0
Green Oak Charter Township, Precinct 2								
Polling	93	0	1	26	0	93	3	0
Absentee	12	0	0	18	0	21	4	0
Total	105	0	1	44	0	114	7	0
Green Oak Charter Township, Precinct 3								
Polling	94	0	0	30	0	133	2	0
Absentee	19	0	0	8	0	33	4	0

LIVINGSTON COUNTY BOARD OF CANVASSERS
STATEMENT OF VOTES CAST REPORT
MARCH 8, 2016
PRESIDENTIAL PRIMARY ELECTION
OFFICIAL RESULTS

Date:03/15/16
Time:11:43:37
Page:18 of 28

	U.S. President (Rep)							
	John R. Kasich (Rep)	George Pataki (Rep)	Rand Paul (Rep)	Marco Rubio (Rep)	Rick Santorum (Rep)	Donald J. Trump (Rep)	Uncommitted	Write-In Votes
Total	113	0	0	38	0	166	6	0
Green Oak Charter Township, Precinct 4								
Polling	148	0	0	33	2	170	4	0
Absentee	18	0	0	18	0	65	4	0
Total	166	0	0	51	2	235	8	0
Green Oak Charter Township, Precinct 5								
Polling	154	0	1	16	1	147	0	0
Absentee	14	0	0	21	1	43	3	0
Total	168	0	1	37	2	190	3	0
Green Oak Charter Township, Precinct 6								
Polling	164	1	0	21	1	133	1	1
Absentee	35	0	0	18	0	71	9	0
Total	199	1	0	39	1	204	10	1
Green Oak Charter Township, Precinct 7								
Polling	52	0	0	9	0	72	2	0
Absentee	8	0	0	8	0	19	3	0
Total	60	0	0	17	0	91	5	0
Green Oak Charter Township, Precinct 8								
Polling	116	0	2	25	1	112	4	0
Absentee	13	0	0	5	0	30	4	0
Total	129	0	2	30	1	142	8	0
Green Oak Charter Township, Precinct 9								
Polling	75	0	0	17	0	69	1	0
Absentee	15	0	0	11	0	32	6	0
Total	90	0	0	28	0	101	7	0
Hamburg Township, Precinct 1								
Polling	214	0	0	36	0	180	1	0
Absentee	28	0	0	31	0	44	5	1
Total	242	0	0	67	0	224	6	1
Hamburg Township, Precinct 2								
Polling	141	0	0	33	0	151	2	0
Absentee	15	0	0	19	0	52	2	0
Total	156	0	0	52	0	203	4	0
Hamburg Township, Precinct 3								
Polling	128	0	3	49	0	188	1	0
Absentee	18	0	0	17	2	48	7	0
Total	146	0	3	66	2	236	8	0
Hamburg Township, Precinct 4								
Polling	135	0	0	23	0	153	0	0
Absentee	22	0	0	29	0	67	8	0
Total	157	0	0	52	0	220	8	0
Hamburg Township, Precinct 5								
Polling	114	0	0	26	1	143	1	0
Absentee	17	0	0	17	0	50	12	0
Total	131	0	0	43	1	193	13	0
Hamburg Township, Precinct 6								
Polling	152	0	0	38	1	171	3	0
Absentee	36	0	1	33	2	94	6	0

LIVINGSTON COUNTY BOARD OF CANVASSERS
STATEMENT OF VOTES CAST REPORT
MARCH 8, 2016
PRESIDENTIAL PRIMARY ELECTION
OFFICIAL RESULTS

Date:03/15/16
Time:11:43:37
Page:19 of 28

	U.S. President (Rep)							
	John R. Kasich (Rep)	George Pataki (Rep)	Rand Paul (Rep)	Marco Rubio (Rep)	Rick Santorum (Rep)	Donald J. Trump (Rep)	Uncommitted	Write-In Votes
Total	188	0	1	71	3	265	9	0
Hamburg Township, Precinct 7								
Polling	110	0	1	23	0	103	0	1
Absentee	12	0	1	14	0	55	3	0
Total	122	0	2	37	0	158	3	1
Hamburg Township, Precinct 8								
Polling	68	0	0	36	2	98	2	0
Absentee	11	0	0	11	0	41	2	0
Total	79	0	0	47	2	139	4	0
Handy Township, Precinct 1								
Polling	54	0	0	21	1	136	1	1
Absentee	10	0	0	14	0	20	2	0
Total	64	0	0	35	1	156	3	1
Handy Township, Precinct 2								
Polling	70	0	0	15	0	145	1	0
Absentee	10	0	0	11	0	30	1	0
Total	80	0	0	26	0	175	2	0
Handy Township, Precinct 3								
Polling	106	0	0	23	0	186	3	0
Absentee	11	0	0	12	0	36	3	0
Total	117	0	0	35	0	222	6	0
Hartland Township, Precinct 1								
Polling	132	0	1	31	0	186	2	0
Absentee	28	0	0	22	0	97	8	2
Total	160	0	1	53	0	283	10	2
Hartland Township, Precinct 2								
Polling	152	0	1	29	1	186	3	0
Absentee	8	0	0	8	0	47	5	0
Total	160	0	1	37	1	233	8	0
Hartland Township, Precinct 3								
Polling	121	1	2	26	0	201	3	1
Absentee	23	0	0	16	1	89	15	0
Total	144	1	2	42	1	290	18	1
Hartland Township, Precinct 4								
Polling	143	0	1	21	0	176	2	0
Absentee	19	0	1	15	1	54	6	0
Total	162	0	2	36	1	230	8	0
Hartland Township, Precinct 5								
Polling	94	0	1	28	0	112	1	0
Absentee	13	0	1	12	0	63	13	0
Total	107	0	2	40	0	175	14	0
Howell Township, Precinct 1								
Polling	76	0	2	23	1	150	1	0
Absentee	20	0	0	9	0	48	7	0
Total	96	0	2	32	1	198	8	0
Howell Township, Precinct 2								
Polling	79	0	1	35	0	190	1	0
Absentee	7	0	0	20	0	41	5	0

LIVINGSTON COUNTY BOARD OF CANVASSERS
STATEMENT OF VOTES CAST REPORT
MARCH 8, 2016
PRESIDENTIAL PRIMARY ELECTION
OFFICIAL RESULTS

Date:03/15/16
Time:11:43:37
Page:20 of 28

	U.S. President (Rep)							Write-In Votes
	John R. Kasich (Rep)	George Pataki (Rep)	Rand Paul (Rep)	Marco Rubio (Rep)	Rick Santorum (Rep)	Donald J. Trump (Rep)	Uncommitted	
Total	86	0	1	55	0	231	6	0
Howell Township, Precinct 3								
Polling	54	1	0	16	0	125	2	1
Absentee	9	0	0	13	0	38	4	0
Total	63	1	0	29	0	163	6	1
Iosco Township, Precinct 1								
Polling	67	0	0	22	4	185	4	0
Absentee	0	0	0	0	0	0	0	0
Total	67	0	0	22	4	185	4	0
Iosco Township, Precinct 2								
Polling	78	0	2	25	0	204	2	0
Absentee	0	0	0	0	0	0	0	0
Total	78	0	2	25	0	204	2	0
Marion Township, Precinct 1								
Polling	103	0	2	33	1	193	3	1
Absentee	13	0	2	19	2	63	8	0
Total	116	0	4	52	3	256	11	1
Marion Township, Precinct 2								
Polling	145	1	0	40	0	193	0	0
Absentee	17	0	0	30	0	76	4	0
Total	162	1	0	70	0	269	4	0
Marion Township, Precinct 3								
Polling	92	0	0	20	0	133	2	0
Absentee	20	0	0	30	0	64	6	0
Total	112	0	0	50	0	197	8	0
Marion Township, Precinct 4								
Polling	118	0	0	27	0	216	5	0
Absentee	12	0	0	20	0	90	8	0
Total	130	0	0	47	0	306	13	0
Oceola Township, Precinct 1								
Polling	117	0	2	40	0	163	1	0
Absentee	24	0	2	36	1	83	14	0
Total	141	0	4	76	1	246	15	0
Oceola Township, Precinct 2								
Polling	107	0	1	37	0	175	2	0
Absentee	22	0	2	28	0	62	8	0
Total	129	0	3	65	0	237	10	0
Oceola Township, Precinct 3								
Polling	104	0	0	33	0	206	3	1
Absentee	17	0	0	13	0	82	9	1
Total	121	0	0	46	0	288	12	2
Oceola Township, Precinct 4								
Polling	88	1	1	22	0	148	2	0
Absentee	16	0	0	14	0	53	5	0
Total	104	1	1	36	0	201	7	0
Oceola Township, Precinct 5								
Polling	49	0	1	14	0	75	2	0
Absentee	16	0	1	33	0	59	13	0

LIVINGSTON COUNTY BOARD OF CANVASSERS
STATEMENT OF VOTES CAST REPORT
MARCH 8, 2016
PRESIDENTIAL PRIMARY ELECTION
OFFICIAL RESULTS

Date:03/15/16
Time:11:43:37
Page:21 of 28

	U.S. President (Rep)							
	John R. Kasich (Rep)	George Pataki (Rep)	Rand Paul (Rep)	Marco Rubio (Rep)	Rick Santorum (Rep)	Donald J. Trump (Rep)	Uncommitted	Write-In Votes
Total	65	0	2	47	0	134	15	0
Putnam Township, Precinct 1								
Polling	57	0	0	14	1	106	2	0
Absentee	13	0	0	7	0	33	5	0
Total	70	0	0	21	1	139	7	0
Putnam Township, Precinct 2								
Polling	80	1	0	28	2	161	1	0
Absentee	15	0	1	10	0	74	7	0
Total	95	1	1	38	2	235	8	0
Putnam Township, Precinct 3								
Polling	80	1	1	24	1	103	1	0
Absentee	3	0	1	8	0	18	2	0
Total	83	1	2	32	1	121	3	0
Putnam Township, Precinct 4								
Polling	58	1	1	17	1	119	3	0
Absentee	12	0	0	12	0	51	7	0
Total	70	1	1	29	1	170	10	0
Tyrone Township, Precinct 1								
Polling	99	0	3	20	0	154	0	0
Absentee	23	0	3	24	0	55	7	0
Total	122	0	6	44	0	209	7	0
Tyrone Township, Precinct 2								
Polling	136	0	1	37	0	161	1	0
Absentee	22	0	0	25	0	72	7	0
Total	158	0	1	62	0	233	8	0
Tyrone Township, Precinct 3								
Polling	106	0	0	14	0	188	2	0
Absentee	29	1	0	25	1	64	5	0
Total	135	1	0	39	1	252	7	0
Tyrone Township, Precinct 4								
Polling	93	0	1	19	0	163	0	0
Absentee	22	0	2	9	1	70	12	0
Total	115	0	3	28	1	233	12	0
Unadilla Township, Precinct 1								
Polling	119	0	3	30	0	249	3	0
Absentee	0	0	0	0	0	0	0	0
Total	119	0	3	30	0	249	3	0
Total								
Polling	8367	11	68	2302	33	12181	229	12
Absentee	1016	2	21	1038	14	3178	339	4
Total	9383	13	89	3340	47	15359	568	16

LIVINGSTON COUNTY BOARD OF CANVASSERS
STATEMENT OF VOTES CAST REPORT
MARCH 8, 2016
PRESIDENTIAL PRIMARY ELECTION
OFFICIAL RESULTS

Date:03/15/16
Time:11:43:37
Page:22 of 28

	U.S. President (Dem)								
	Reg. Voters	Times Counted	Total Votes	Hillary Clinton (Dem)	Roque Rocky De La Fuente (Dem)	Martin J. O'Malley (Dem)	Bernie Sanders (Dem)	Uncommitted	Write-In Votes
Jurisdiction Wide									
Brighton City, Precinct 1									
Polling	1753	295	295	105	0	0	185	5	0
Absentee	1753	0	0	0	0	0	0	0	0
Total	1753	295	295	105	0	0	185	5	0
Brighton City, Precinct 2									
Polling	1392	219	219	99	0	0	114	5	1
Absentee	1392	0	0	0	0	0	0	0	0
Total	1392	219	219	99	0	0	114	5	1
Brighton City, Precinct 3									
Polling	1577	281	281	123	0	2	149	7	0
Absentee	1577	0	0	0	0	0	0	0	0
Total	1577	281	281	123	0	2	149	7	0
Brighton City, Precinct 4									
Polling	1082	159	159	74	0	0	81	4	0
Absentee	1082	0	0	0	0	0	0	0	0
Total	1082	159	159	74	0	0	81	4	0
Howell City, Precinct 1									
Polling	2302	285	285	112	0	0	168	5	0
Absentee	2302	0	0	0	0	0	0	0	0
Total	2302	285	285	112	0	0	168	5	0
Howell City, Precinct 2									
Polling	2082	276	276	89	1	0	178	7	1
Absentee	2082	0	0	0	0	0	0	0	0
Total	2082	276	276	89	1	0	178	7	1
Howell City, Precinct 3									
Polling	2451	341	341	109	0	1	224	7	0
Absentee	2451	0	0	0	0	0	0	0	0
Total	2451	341	341	109	0	1	224	7	0
Brighton Charter Township, Precinct 1									
Polling	1720	149	149	50	0	0	99	0	0
Absentee	1720	54	54	32	0	1	19	2	0
Total	1720	203	203	82	0	1	118	2	0
Brighton Charter Township, Precinct 2									
Polling	1476	118	118	40	0	0	78	0	0
Absentee	1476	42	42	16	0	0	19	7	0
Total	1476	160	160	56	0	0	97	7	0
Brighton Charter Township, Precinct 3									
Polling	1624	164	164	48	0	0	115	1	0
Absentee	1624	77	76	57	0	0	17	2	0
Total	1624	241	240	105	0	0	132	3	0
Brighton Charter Township, Precinct 4									
Polling	1401	123	123	31	0	0	91	1	0
Absentee	1401	47	47	19	0	0	25	3	0
Total	1401	170	170	50	0	0	116	4	0
Brighton Charter Township, Precinct 5									
Polling	998	109	109	31	0	0	77	1	0
Absentee	998	23	23	8	0	0	13	2	0

LIVINGSTON COUNTY BOARD OF CANVASSERS
STATEMENT OF VOTES CAST REPORT
MARCH 8, 2016
PRESIDENTIAL PRIMARY ELECTION
OFFICIAL RESULTS

Date:03/15/16
Time:11:43:37
Page:23 of 28

	U.S. President (Dem)								
	Reg. Voters	Times Counted	Total Votes	Hillary Clinton (Dem)	Roque Rocky De La Fuente (Dem)	Martin J. O'Malley (Dem)	Bernie Sanders (Dem)	Uncommitted	Write-In Votes
Total	998	132	132	39	0	0	90	3	0
Brighton Charter Township, Precinct 6									
Polling	2042	186	186	69	0	0	115	2	0
Absentee	2042	71	71	31	0	1	36	2	1
Total	2042	257	257	100	0	1	151	4	1
Brighton Charter Township, Precinct 7									
Polling	1746	144	144	50	0	0	93	1	0
Absentee	1746	72	72	43	0	1	19	9	0
Total	1746	216	216	93	0	1	112	10	0
Brighton Charter Township, Precinct 8									
Polling	1200	128	128	42	0	0	86	0	0
Absentee	1200	20	20	11	0	0	9	0	0
Total	1200	148	148	53	0	0	95	0	0
Brighton Charter Township, Precinct 9									
Polling	2417	221	221	84	0	0	135	2	0
Absentee	2417	71	71	50	0	0	20	1	0
Total	2417	292	292	134	0	0	155	3	0
Cohoctah Township, Precinct 1									
Polling	2516	265	265	99	0	0	162	4	0
Absentee	2516	0	0	0	0	0	0	0	0
Total	2516	265	265	99	0	0	162	4	0
Conway Township, Precinct 1									
Polling	2512	220	220	73	0	1	142	3	1
Absentee	2512	24	24	17	0	0	6	1	0
Total	2512	244	244	90	0	1	148	4	1
Deerfield Township, Precinct 1									
Polling	1554	122	122	30	0	0	92	0	0
Absentee	1554	53	53	22	0	0	28	3	0
Total	1554	175	175	52	0	0	120	3	0
Deerfield Township, Precinct 2									
Polling	1712	116	116	42	0	0	74	0	0
Absentee	1712	22	22	10	0	0	8	4	0
Total	1712	138	138	52	0	0	82	4	0
Genoa Charter Township, Precinct 1									
Polling	1801	218	218	75	0	1	137	5	0
Absentee	1801	0	0	0	0	0	0	0	0
Total	1801	218	218	75	0	1	137	5	0
Genoa Charter Township, Precinct 2									
Polling	915	111	111	28	0	1	79	3	0
Absentee	915	0	0	0	0	0	0	0	0
Total	915	111	111	28	0	1	79	3	0
Genoa Charter Township, Precinct 3									
Polling	1780	242	240	104	0	3	128	5	0
Absentee	1780	0	0	0	0	0	0	0	0
Total	1780	242	240	104	0	3	128	5	0
Genoa Charter Township, Precinct 4									
Polling	1363	219	219	85	0	0	132	2	0
Absentee	1363	0	0	0	0	0	0	0	0

LIVINGSTON COUNTY BOARD OF CANVASSERS
STATEMENT OF VOTES CAST REPORT
MARCH 8, 2016
PRESIDENTIAL PRIMARY ELECTION
OFFICIAL RESULTS

Date:03/15/16
Time:11:43:37
Page:24 of 28

	U.S. President (Dem)								
	Reg. Voters	Times Counted	Total Votes	Hillary Clinton (Dem)	Roque Rocky De La Fuente (Dem)	Martin J. O'Malley (Dem)	Bernie Sanders (Dem)	Uncommitted	Write-In Votes
Total	1363	219	219	85	0	0	132	2	0
Genoa Charter Township, Precinct 5									
Polling	965	114	114	43	0	0	70	1	0
Absentee	965	0	0	0	0	0	0	0	0
Total	965	114	114	43	0	0	70	1	0
Genoa Charter Township, Precinct 6									
Polling	2182	236	236	124	0	0	106	6	0
Absentee	2182	0	0	0	0	0	0	0	0
Total	2182	236	236	124	0	0	106	6	0
Genoa Charter Township, Precinct 7									
Polling	850	110	110	54	0	0	55	1	0
Absentee	850	0	0	0	0	0	0	0	0
Total	850	110	110	54	0	0	55	1	0
Genoa Charter Township, Precinct 8									
Polling	1278	137	137	71	1	0	63	2	0
Absentee	1278	0	0	0	0	0	0	0	0
Total	1278	137	137	71	1	0	63	2	0
Genoa Charter Township, Precinct 9									
Polling	1494	155	155	67	0	0	85	3	0
Absentee	1494	0	0	0	0	0	0	0	0
Total	1494	155	155	67	0	0	85	3	0
Genoa Charter Township, Precinct 10									
Polling	1401	169	166	67	0	0	93	6	0
Absentee	1401	0	0	0	0	0	0	0	0
Total	1401	169	166	67	0	0	93	6	0
Genoa Charter Township, Precinct 11									
Polling	685	80	80	24	0	0	53	3	0
Absentee	685	0	0	0	0	0	0	0	0
Total	685	80	80	24	0	0	53	3	0
Genoa Charter Township, Precinct 12									
Polling	131	23	23	3	0	0	20	0	0
Absentee	131	0	0	0	0	0	0	0	0
Total	131	23	23	3	0	0	20	0	0
Genoa Charter Township, Precinct 13									
Polling	714	100	100	57	0	1	39	3	0
Absentee	714	0	0	0	0	0	0	0	0
Total	714	100	100	57	0	1	39	3	0
Green Oak Charter Township, Precinct 1									
Polling	1882	188	188	55	0	2	130	1	0
Absentee	1882	40	40	19	0	0	19	2	0
Total	1882	228	228	74	0	2	149	3	0
Green Oak Charter Township, Precinct 2									
Polling	1594	195	195	58	0	1	135	1	0
Absentee	1594	30	30	15	0	0	14	1	0
Total	1594	225	225	73	0	1	149	2	0
Green Oak Charter Township, Precinct 3									
Polling	1982	223	223	77	0	0	146	0	0
Absentee	1982	54	54	35	0	0	14	5	0

LIVINGSTON COUNTY BOARD OF CANVASSERS
STATEMENT OF VOTES CAST REPORT
MARCH 8, 2016
PRESIDENTIAL PRIMARY ELECTION
OFFICIAL RESULTS

Date: 03/15/16
Time: 11:43:37
Page: 25 of 28

	U.S. President (Dem)								
	Reg. Voters	Times Counted	Total Votes	Hilary Clinton (Dem)	Roque Rocky De La Fuente (Dem)	Martin J. O'Malley (Dem)	Bernie Sanders (Dem)	Uncommitted	Write-In Votes
Total	1982	277	277	112	0	0	160	5	0
Green Oak Charter Township, Precinct 4									
Polling	1999	188	188	63	0	0	125	0	0
Absentee	1999	51	51	25	0	0	20	5	1
Total	1999	239	239	88	0	0	145	5	1
Green Oak Charter Township, Precinct 5									
Polling	1618	127	127	44	0	0	81	2	0
Absentee	1618	42	42	26	0	0	15	1	0
Total	1618	169	169	70	0	0	96	3	0
Green Oak Charter Township, Precinct 6									
Polling	1884	171	171	60	0	1	110	0	0
Absentee	1884	85	84	55	0	1	24	4	0
Total	1884	256	255	115	0	2	134	4	0
Green Oak Charter Township, Precinct 7									
Polling	1055	123	123	41	0	0	81	1	0
Absentee	1055	36	36	15	0	0	18	3	0
Total	1055	159	159	56	0	0	99	4	0
Green Oak Charter Township, Precinct 8									
Polling	1400	152	152	46	0	0	105	0	1
Absentee	1400	37	37	19	0	0	17	1	0
Total	1400	189	189	65	0	0	122	1	1
Green Oak Charter Township, Precinct 9									
Polling	1062	122	122	40	0	0	80	2	0
Absentee	1062	29	29	12	0	0	13	4	0
Total	1062	151	151	52	0	0	93	6	0
Hamburg Township, Precinct 1									
Polling	2651	276	276	94	0	2	179	1	0
Absentee	2651	56	55	29	1	0	21	4	0
Total	2651	332	331	123	1	2	200	5	0
Hamburg Township, Precinct 2									
Polling	1995	251	251	69	1	0	180	1	0
Absentee	1995	67	67	37	0	0	25	5	0
Total	1995	318	318	106	1	0	205	6	0
Hamburg Township, Precinct 3									
Polling	2345	239	239	77	0	0	160	2	0
Absentee	2345	98	98	59	1	0	33	5	0
Total	2345	337	337	136	1	0	193	7	0
Hamburg Township, Precinct 4									
Polling	2015	271	271	98	0	0	172	1	0
Absentee	2015	82	82	48	0	0	30	4	0
Total	2015	353	353	146	0	0	202	5	0
Hamburg Township, Precinct 5									
Polling	1922	233	233	86	0	1	145	1	0
Absentee	1922	64	64	40	0	0	20	4	0
Total	1922	297	297	126	0	1	165	5	0
Hamburg Township, Precinct 6									
Polling	2609	267	267	94	0	0	171	2	0
Absentee	2609	110	110	68	0	0	33	8	1

LIVINGSTON COUNTY BOARD OF CANVASSERS
STATEMENT OF VOTES CAST REPORT
MARCH 8, 2016
PRESIDENTIAL PRIMARY ELECTION
OFFICIAL RESULTS

Date: 03/15/16
Time: 11:43:37
Page: 26 of 28

	U.S. President (Dem)								
	Reg. Voters	Times Counted	Total Votes	Hillary Clinton (Dem)	Roque Rocky De La Fuente (Dem)	Martin J. O'Malley (Dem)	Bernie Sanders (Dem)	Uncommitted	Write-In Votes
Total	2609	377	377	162	0	0	204	10	1
Hamburg Township, Precinct 7									
Polling	1512	194	194	70	0	0	124	0	0
Absentee	1512	68	67	43	0	0	19	4	1
Total	1512	262	261	113	0	0	143	4	1
Hamburg Township, Precinct 8									
Polling	1319	177	177	60	0	0	117	0	0
Absentee	1319	20	20	14	0	0	6	0	0
Total	1319	197	197	74	0	0	123	0	0
Handy Township, Precinct 1									
Polling	1463	147	147	40	1	0	104	2	0
Absentee	1463	18	18	7	0	0	9	2	0
Total	1463	165	165	47	1	0	113	4	0
Handy Township, Precinct 2									
Polling	2016	171	171	43	0	1	124	3	0
Absentee	2016	29	29	18	0	0	10	1	0
Total	2016	200	200	61	0	1	134	4	0
Handy Township, Precinct 3									
Polling	2336	235	235	72	0	0	156	7	0
Absentee	2336	25	25	12	0	0	11	2	0
Total	2336	260	260	84	0	0	167	9	0
Hartland Township, Precinct 1									
Polling	2206	195	195	65	0	1	129	0	0
Absentee	2206	65	65	37	0	0	23	5	0
Total	2206	260	260	102	0	1	152	5	0
Hartland Township, Precinct 2									
Polling	2325	219	219	70	0	1	146	2	0
Absentee	2325	31	31	16	0	0	13	2	0
Total	2325	250	250	86	0	1	159	4	0
Hartland Township, Precinct 3									
Polling	2599	213	213	67	1	0	142	3	0
Absentee	2599	71	70	31	0	0	30	9	0
Total	2599	284	283	98	1	0	172	12	0
Hartland Township, Precinct 4									
Polling	2070	167	167	49	0	1	115	2	0
Absentee	2070	55	55	26	0	0	24	5	0
Total	2070	222	222	75	0	1	139	7	0
Hartland Township, Precinct 5									
Polling	1611	130	130	43	0	0	86	1	0
Absentee	1611	46	46	29	0	1	15	1	0
Total	1611	176	176	72	0	1	101	2	0
Howell Township, Precinct 1									
Polling	1832	161	161	40	0	0	120	1	0
Absentee	1832	60	59	34	0	1	18	6	0
Total	1832	221	220	74	0	1	138	7	0
Howell Township, Precinct 2									
Polling	1803	168	168	55	0	0	110	3	0
Absentee	1803	47	47	28	0	0	11	8	0

LIVINGSTON COUNTY BOARD OF CANVASSERS
STATEMENT OF VOTES CAST REPORT
MARCH 8, 2016
PRESIDENTIAL PRIMARY ELECTION
OFFICIAL RESULTS

Date:03/15/16
Time:11:43:37
Page:27 of 28

	U.S. President (Dem)								
	Reg. Voters	Times Counted	Total Votes	Hillary Clinton (Dem)	Roque Rocky De La Fuente (Dem)	Martin J. O'Malley (Dem)	Bernie Sanders (Dem)	Uncommitted	Write-In Votes
Total	1803	215	215	83	0	0	121	11	0
Howell Township, Precinct 3									
Polling	1636	117	117	36	0	1	79	1	0
Absentee	1636	50	50	28	0	0	18	4	0
Total	1636	167	167	64	0	1	97	5	0
Iosco Township, Precinct 1									
Polling	1254	117	117	37	0	0	80	0	0
Absentee	1254	0	0	0	0	0	0	0	0
Total	1254	117	117	37	0	0	80	0	0
Iosco Township, Precinct 2									
Polling	1597	153	153	53	0	1	95	4	0
Absentee	1597	0	0	0	0	0	0	0	0
Total	1597	153	153	53	0	1	95	4	0
Marion Township, Precinct 1									
Polling	2119	157	157	40	0	0	115	2	0
Absentee	2119	50	50	34	0	0	11	5	0
Total	2119	207	207	74	0	0	126	7	0
Marion Township, Precinct 2									
Polling	2208	198	198	56	0	0	141	1	0
Absentee	2208	61	61	40	0	0	17	4	0
Total	2208	259	259	96	0	0	158	5	0
Marion Township, Precinct 3									
Polling	1493	102	101	47	0	0	54	0	0
Absentee	1493	56	56	33	0	0	18	5	0
Total	1493	158	157	80	0	0	72	5	0
Marion Township, Precinct 4									
Polling	2080	178	178	61	0	1	116	0	0
Absentee	2080	53	52	30	0	1	18	3	0
Total	2080	231	230	91	0	2	134	3	0
Oceola Township, Precinct 1									
Polling	2231	201	201	73	0	0	128	0	0
Absentee	2231	69	69	43	0	0	17	9	0
Total	2231	270	270	116	0	0	145	9	0
Oceola Township, Precinct 2									
Polling	2332	231	231	85	0	0	145	1	0
Absentee	2332	84	84	43	0	1	34	6	0
Total	2332	315	315	128	0	1	179	7	0
Oceola Township, Precinct 3									
Polling	2437	171	171	51	0	0	120	0	0
Absentee	2437	47	47	25	0	0	16	6	0
Total	2437	218	218	76	0	0	136	6	0
Oceola Township, Precinct 4									
Polling	1697	142	142	38	0	1	103	0	0
Absentee	1697	40	40	18	0	0	18	4	0
Total	1697	182	182	56	0	1	121	4	0
Oceola Township, Precinct 5									
Polling	876	69	69	23	0	0	46	0	0
Absentee	876	30	30	17	0	0	7	6	0

LIVINGSTON COUNTY BOARD OF CANVASSERS
STATEMENT OF VOTES CAST REPORT
MARCH 8, 2016
PRESIDENTIAL PRIMARY ELECTION
OFFICIAL RESULTS

Date: 03/15/16
Time: 11:43:37
Page: 28 of 28

U. S. President (Dem)									
	Reg. Voters	Times Counted	Total Votes	Hillary Clinton (Dem)	Roque Rocky De La Fuente (Dem)	Martin J. O'Malley (Dem)	Bernie Sanders (Dem)	Uncommitted	Write-In Votes
Total	876	99	99	40	0	0	53	6	0
Putnam Township, Precinct 1									
Polling	1323	174	174	48	0	1	120	4	1
Absentee	1323	59	58	36	0	0	17	5	0
Total	1323	233	232	84	0	1	137	9	1
Putnam Township, Precinct 2									
Polling	1892	200	200	63	0	0	135	2	0
Absentee	1892	65	65	38	0	0	15	12	0
Total	1892	265	265	101	0	0	150	14	0
Putnam Township, Precinct 3									
Polling	1583	194	194	54	0	1	138	1	0
Absentee	1583	43	42	22	0	0	19	1	0
Total	1583	237	236	76	0	1	157	2	0
Putnam Township, Precinct 4									
Polling	1230	131	131	34	0	1	96	0	0
Absentee	1230	54	54	32	0	0	16	6	0
Total	1230	185	185	66	0	1	112	6	0
Tyrone Township, Precinct 1									
Polling	2253	185	185	65	0	0	120	0	0
Absentee	2253	57	57	27	0	0	26	4	0
Total	2253	242	242	92	0	0	146	4	0
Tyrone Township, Precinct 2									
Polling	2228	193	193	60	0	1	131	1	0
Absentee	2228	96	96	57	0	0	31	8	0
Total	2228	289	289	117	0	1	162	9	0
Tyrone Township, Precinct 3									
Polling	2110	183	183	62	0	0	120	1	0
Absentee	2110	79	79	37	0	0	32	10	0
Total	2110	262	262	99	0	0	152	11	0
Tyrone Township, Precinct 4									
Polling	1796	138	137	35	0	0	99	3	0
Absentee	1796	33	32	18	0	0	12	2	0
Total	1796	171	169	53	0	0	111	5	0
Unadilla Township, Precinct 1									
Polling	2452	318	318	115	0	1	197	4	1
Absentee	2452	0	0	0	0	0	0	0	0
Total	2452	318	318	115	0	1	197	4	1
Total									
Polling	141048	14590	14583	5014	5	30	9369	159	6
Absentee	141048	3018	3008	1691	2	8	1066	237	4
Total	141048	17608	17591	6705	7	38	10435	396	10

Election Summary Report
Luce County, MI
2016 Presidential Primary

Date:03/08/16
Time:20:24:25
Page:1 of 1

Summary For Columbus Township, Precinct 1, All Counters, All Races

Registered Voters 173 - Cards Cast 67 38.73%

Num. Report Precinct 1 - Num. Reporting 1 100.00%

REP President		REP	Total	
Number of Precincts			1	
Precincts Reporting			1	100.0 %
Times Counted			45/173	26.0 %
Total Votes			44	
Jeb Bush	REP	0	0.00%	
Ben Carson	REP	1	2.27%	
Chris Christie	REP	0	0.00%	
Ted Cruz	REP	5	11.36%	
Carly Fiorina	REP	0	0.00%	
Lindsey Graham	REP	0	0.00%	
Mike Huckabee	REP	0	0.00%	
John R. Kasich	REP	10	22.73%	
George Pataki	REP	0	0.00%	
Rand Paul	REP	0	0.00%	
Marco Rubio	REP	3	6.82%	
Rick Santorum	REP	0	0.00%	
Donald J. Trump	REP	25	56.82%	
Uncommitted		0	0.00%	
Write-in Votes		0	0.00%	

DEM President		DEM	Total	
Number of Precincts			1	
Precincts Reporting			1	100.0 %
Times Counted			21/173	12.1 %
Total Votes			21	
Hillary Clinton	DEM	8	38.10%	
Rocky De La Fuente	DEM	0	0.00%	
Martin J. O'Malley	DEM	0	0.00%	
Bernie Sanders	DEM	12	57.14%	
Uncommitted		1	4.76%	
Write-in Votes		0	0.00%	

Sheriff Millage Renewal		Total	
Number of Precincts		1	
Precincts Reporting		1	100.0 %
Times Counted		67/173	38.7 %
Total Votes		65	
YES		38	58.46%
NO		27	41.54%

Election Summary Report
Luce County, MI
2016 Presidential Primary

Date:03/08/16
Time:20:24:28
Page:1 of 1

Summary For Lakefield Township, Precinct 1, All Counters, All Races

Registered Voters 927 - Cards Cast 369 39.81%

Num. Report Precinct 1 - Num. Reporting 1 100.00%

REP President		REP	Total	
Number of Precincts			1	
Precincts Reporting			1	100.0 %
Times Counted			272/927	29.3 %
Total Votes			269	
Jeb Bush	REP	7	2.60%	
Ben Carson	REP	5	1.86%	
Chris Christie	REP	0	0.00%	
Ted Cruz	REP	95	35.32%	
Carly Fiorina	REP	1	0.37%	
Lindsey Graham	REP	0	0.00%	
Mike Huckabee	REP	0	0.00%	
John R. Kasich	REP	36	13.38%	
George Pataki	REP	0	0.00%	
Rand Paul	REP	0	0.00%	
Marco Rubio	REP	14	5.20%	
Rick Santorum	REP	0	0.00%	
Donald J. Trump	REP	105	39.03%	
Uncommitted		6	2.23%	
Write-in Votes		0	0.00%	

DEM President		DEM	Total	
Number of Precincts			1	
Precincts Reporting			1	100.0 %
Times Counted			87/927	9.4 %
Total Votes			87	
Hillary Clinton	DEM	43	49.43%	
Rocky De La Fuente	DEM	0	0.00%	
Martin J. O'Malley	DEM	0	0.00%	
Bernie Sanders	DEM	41	47.13%	
Uncommitted		2	2.30%	
Write-in Votes		1	1.15%	

Sheriff Millage Renewal		Total	
Number of Precincts		1	
Precincts Reporting		1	100.0 %
Times Counted		369/927	39.8 %
Total Votes		365	
YES		224	61.37%
NO		141	38.63%

Election Summary Report
Luce County, MI
2016 Presidential Primary

Date:03/08/16
Time:20:24:30
Page:1 of 1

Summary For McMillan Township, Precinct 1, All Counters, All Races

Registered Voters 2027 - Cards Cast 621 30.64%

Num. Report Precinct 1 - Num. Reporting 1 100.00%

REP President		REP	Total	
Number of Precincts			1	
Precincts Reporting			1	100.0 %
Times Counted			378/2027	18.6 %
Total Votes			378	
Jeb Bush	REP	6	1.59%	
Ben Carson	REP	4	1.06%	
Chris Christie	REP	4	1.06%	
Ted Cruz	REP	92	24.34%	
Carly Fiorina	REP	0	0.00%	
Lindsey Graham	REP	0	0.00%	
Mike Huckabee	REP	1	0.26%	
John R. Kasich	REP	60	15.87%	
George Pataki	REP	0	0.00%	
Rand Paul	REP	4	1.06%	
Marco Rubio	REP	36	9.52%	
Rick Santorum	REP	0	0.00%	
Donald J. Trump	REP	161	42.59%	
Uncommitted		10	2.65%	
Write-in Votes		0	0.00%	

DEM President		DEM	Total	
Number of Precincts			1	
Precincts Reporting			1	100.0 %
Times Counted			217/2027	10.7 %
Total Votes			217	
Hillary Clinton	DEM	80	36.87%	
Rocky De La Fuente	DEM	0	0.00%	
Martin J. O'Malley	DEM	0	0.00%	
Bernie Sanders	DEM	132	60.83%	
Uncommitted		5	2.30%	
Write-in Votes		0	0.00%	

Sheriff Millage Renewal		Total	
Number of Precincts		1	
Precincts Reporting		1	100.0 %
Times Counted		621/2027	30.6 %
Total Votes		615	
YES		404	65.69%
NO		211	34.31%

Election Summary Report
Luce County, MI
2016 Presidential Primary

Date:03/08/16
Time:20:24:33
Page:1 of 1

Summary For Pentland Township, Precinct 1, All Counters, All Races

Registered Voters 1149 - Cards Cast 395 34.38%

Num. Report Precinct 1 - Num. Reporting 1 100.00%

REP President		REP	Total	
Number of Precincts			1	
Precincts Reporting			1	100.0 %
Times Counted			241/1149	21.0 %
Total Votes			241	
Jeb Bush	REP	4	1.66%	
Ben Carson	REP	4	1.66%	
Chris Christie	REP	1	0.41%	
Ted Cruz	REP	50	20.75%	
Carly Fiorina	REP	0	0.00%	
Lindsey Graham	REP	0	0.00%	
Mike Huckabee	REP	0	0.00%	
John R. Kasich	REP	48	19.92%	
George Pataki	REP	0	0.00%	
Rand Paul	REP	1	0.41%	
Marco Rubio	REP	13	5.39%	
Rick Santorum	REP	0	0.00%	
Donald J. Trump	REP	116	48.13%	
Uncommitted		4	1.66%	
Write-in Votes		0	0.00%	

DEM President		DEM	Total	
Number of Precincts			1	
Precincts Reporting			1	100.0 %
Times Counted			147/1149	12.8 %
Total Votes			147	
Hillary Clinton	DEM	36	24.49%	
Rocky De La Fuente	DEM	1	0.68%	
Martin J. O'Malley	DEM	1	0.68%	
Bernie Sanders	DEM	106	72.11%	
Uncommitted		3	2.04%	
Write-in Votes		0	0.00%	

Sheriff Millage Renewal		Total	
Number of Precincts		1	
Precincts Reporting		1	100.0 %
Times Counted		395/1149	34.4 %
Total Votes		390	
YES		272	69.74%
NO		118	30.26%