




# CELINA G. ARREDONDO

## Geospatial Information System Analyst

### Contact Information:

 (214) 859 - 7174    CelinaArredondoGIS@gmail.com    [celinaac7.github.io](https://github.com/celinaac7)

### Education

University of Texas at Dallas

Master in GIS — **expected to graduate December 2019.**

Bachelor of Science in GIS, *Cum Laude* — **December 2017.**

Richland Community College, DCCCD

Associates in Science — **May 2015.**

### Skills & Knowledge

- GIS Data Collection, editing and analysis.
- Create informative and aesthetical maps.
- Programming — familiarity with python, .net, R (basic to moderate).
- Written Communication.

### Tools & Technology

- ArcGIS Technology—ArcMap, ArcGIS Pro (**advanced**)
- ERDAS Imagine (**moderate**)
- Tableau (**moderate**)
- QGIS (**basic**)
- RiScan Pro (**basic**)
- Microsoft Office Suite (**Advanced**)

### Work Experience

Data Collector:

- Create dataset of crimes using newspaper (Stabroek News) articles.

Head Cashier/Customer Service:

- In charge of money transactions
- Communicating with customers and providing efficient solutions.

### Organizations

Tau Sigma Honor Society

GIS Student Organization

STEM Institute

Phi Theta Kappa Honor Society

### Languages

English

Spanish