










Info Rasters

Hi James, I downloaded 4 rasters

Dynamic World (2016)

Value	Color	Description
0		water
1		trees
2		grass
3		flooded_vegetation
4		crops
5		shrub_and_scrub
6		built
7		bare
8		snow_and_ice

Esa World Cover

- 10 Tree cover
- 20 Shrubland
- 30 Grassland
- 40 Cropland
- 50 Built-up
- 60 Bare / sparse vegetation
- 70 Snow and ice
- 80 Permanent water bodies
- 90 Herbaceous wetland
- 95 Mangroves
- 100 Moss and lichen

ESRI 10 m 2017

For Accuracy Assessment information visit the [ESRI release page](#)

Class Value	Remapped Value	Land Cover Class	Hex Code
1	1	Water	#1A5BAB
2	2	Trees	#358221
4	3	Flooded Vegetation	#87D19E
5	4	Crops	#FFDB5C
7	5	Built Area	#ED022A
8	6	Bare Ground	#EDE9E4
9	7	Snow/Ice	#F2FAFF
10	8	Clouds	#C8C8C8
11	9	Rangeland	#C6AD8D

GLC-FCS30D

In this page are the values: [GLC_FCS30D Global 30-meter Land Cover Change Dataset \(1985-2022\) - awesome-gee-community-catalog](#)