

The background of the slide is a photograph of an NJ Transit train, specifically a silver and grey locomotive with the number 4019, traveling along a track. The train is moving towards the right. In the background, there are green trees and a clear sky. The train tracks curve to the left in the foreground. There are some signal lights and overhead wires visible. The overall image has a dark, semi-transparent overlay to make the text stand out. There are also decorative orange and purple curved shapes in the corners of the slide.

# The Future of Rail in New Jersey

## Transforming NJ Transit's Commuter Rail Service into True Regional Rail

Presented By: Shannon Allotey, Hunter  
Davis, Vinay Madhugiri, and Sofia Pai



**New Jersey is the Most Densely  
Populated State in the U.S.**



# **New Jersey is a Global Economic Powerhouse**



**New Jersey has one of the  
better Commuter Rail systems  
in America**



**New Jersey deserves more**



# Our Goal

- Identify Gaps in Service
- Expand Along Existing Infrastructure





# What We Did

- Collect
- Clean
- Store
- Analyze
- Visualize



# Guiding Questions

1. What does NJ Transit's current rail service look like?
2. What are the ideal conditions for a municipality to have a station?
3. Where are the gaps in the current NJ Transit map?
4. What municipalities would be good candidates for expansion?
5. What could an expanded NJ Transit look like?



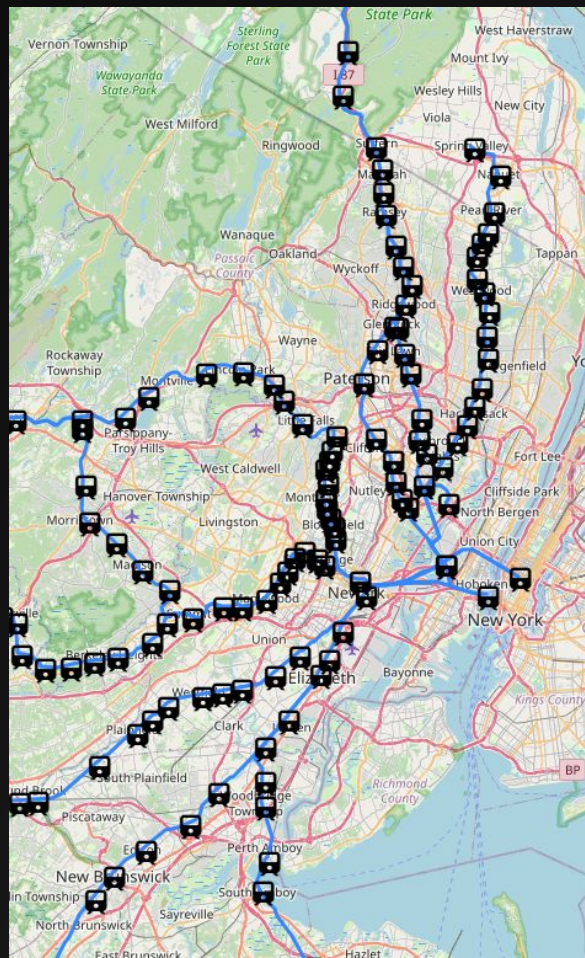


# Visualization 1

- Shows Existing NJ Transit Service
- Serves as Foundation for Analysis



# Visualization 1





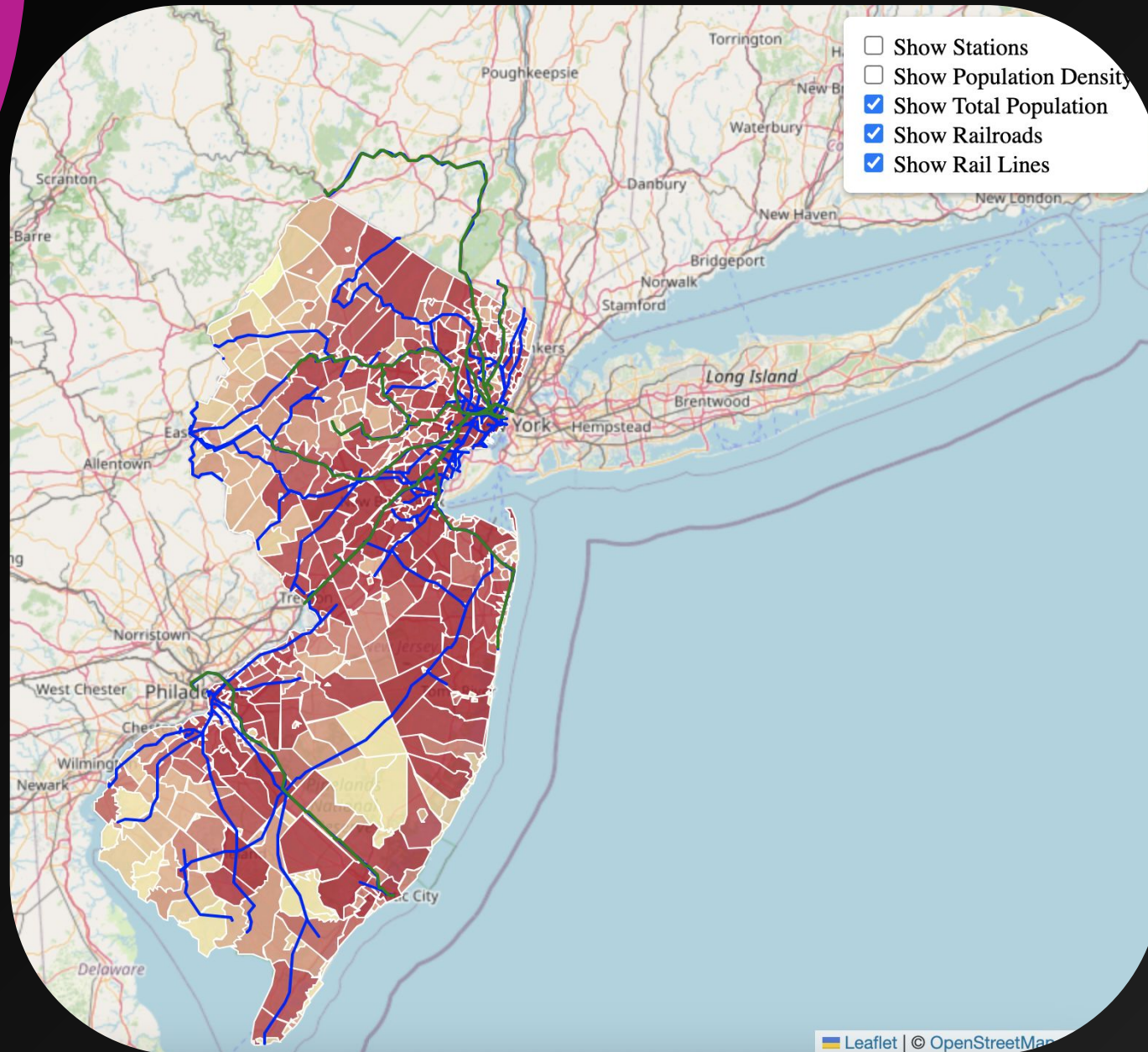
# Our Goal

- Identify Gaps in Service
- Expand Along Existing Infrastructure



# Visualization 2

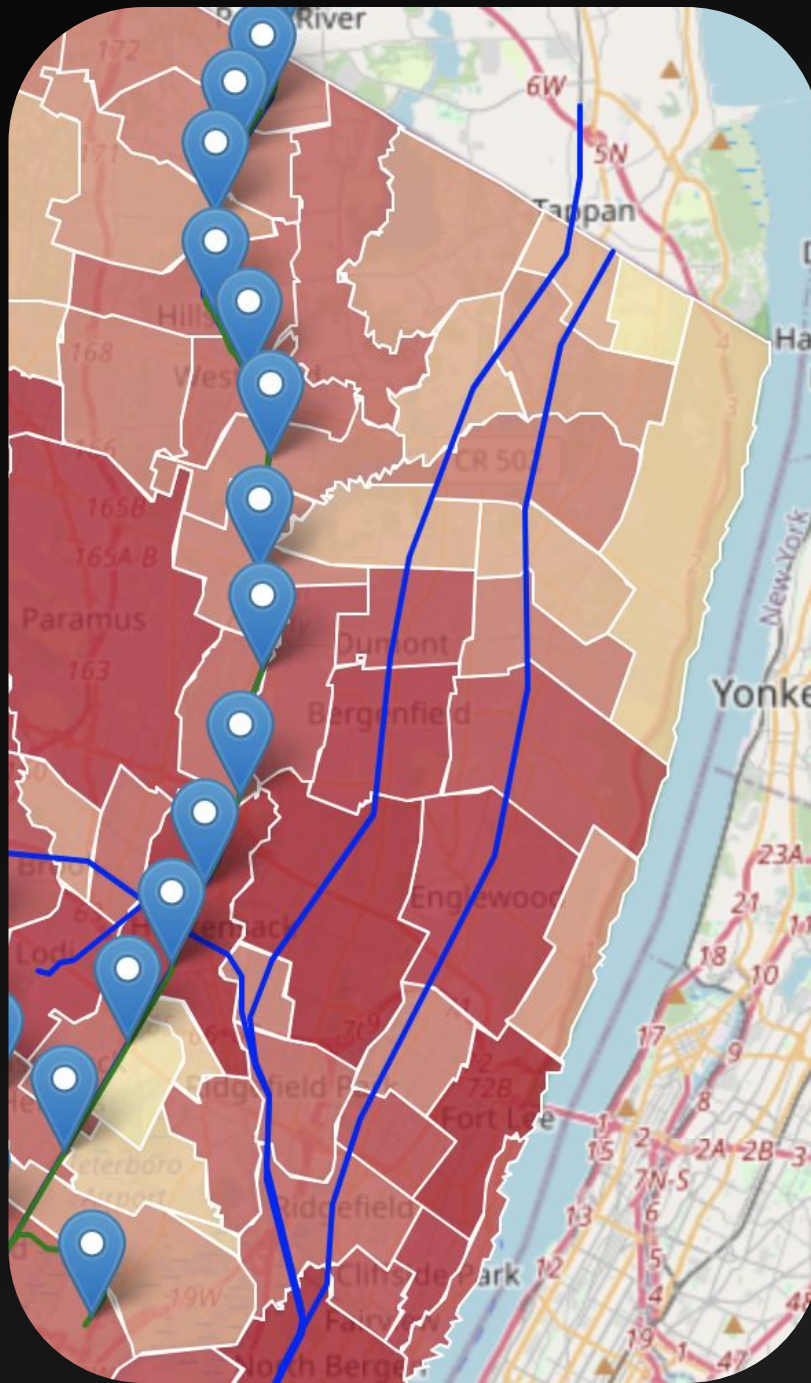
- Outlines Municipalities of NJ
- Shows All Rail Lines in NJ





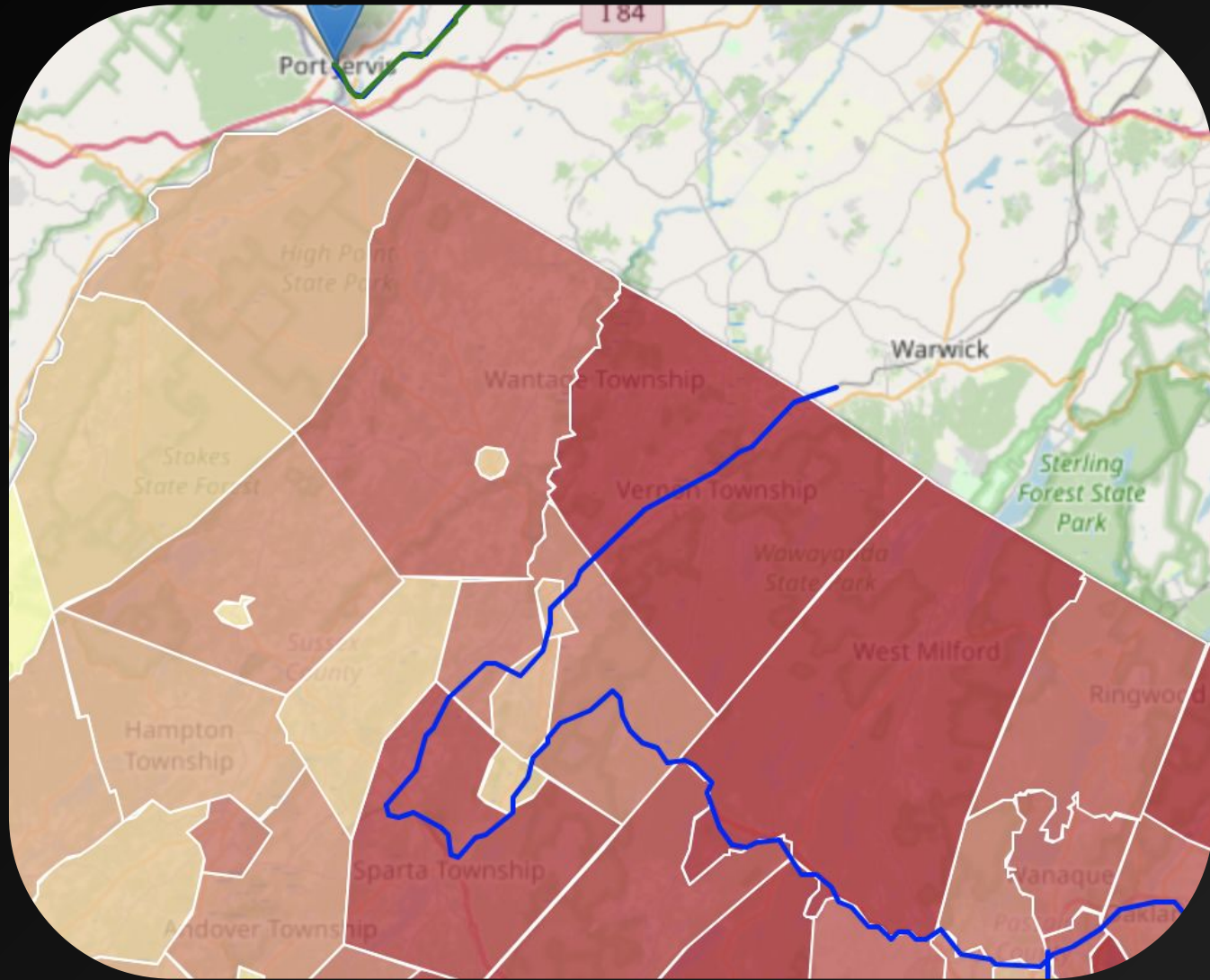
# **Analysis:** **North Jersey**

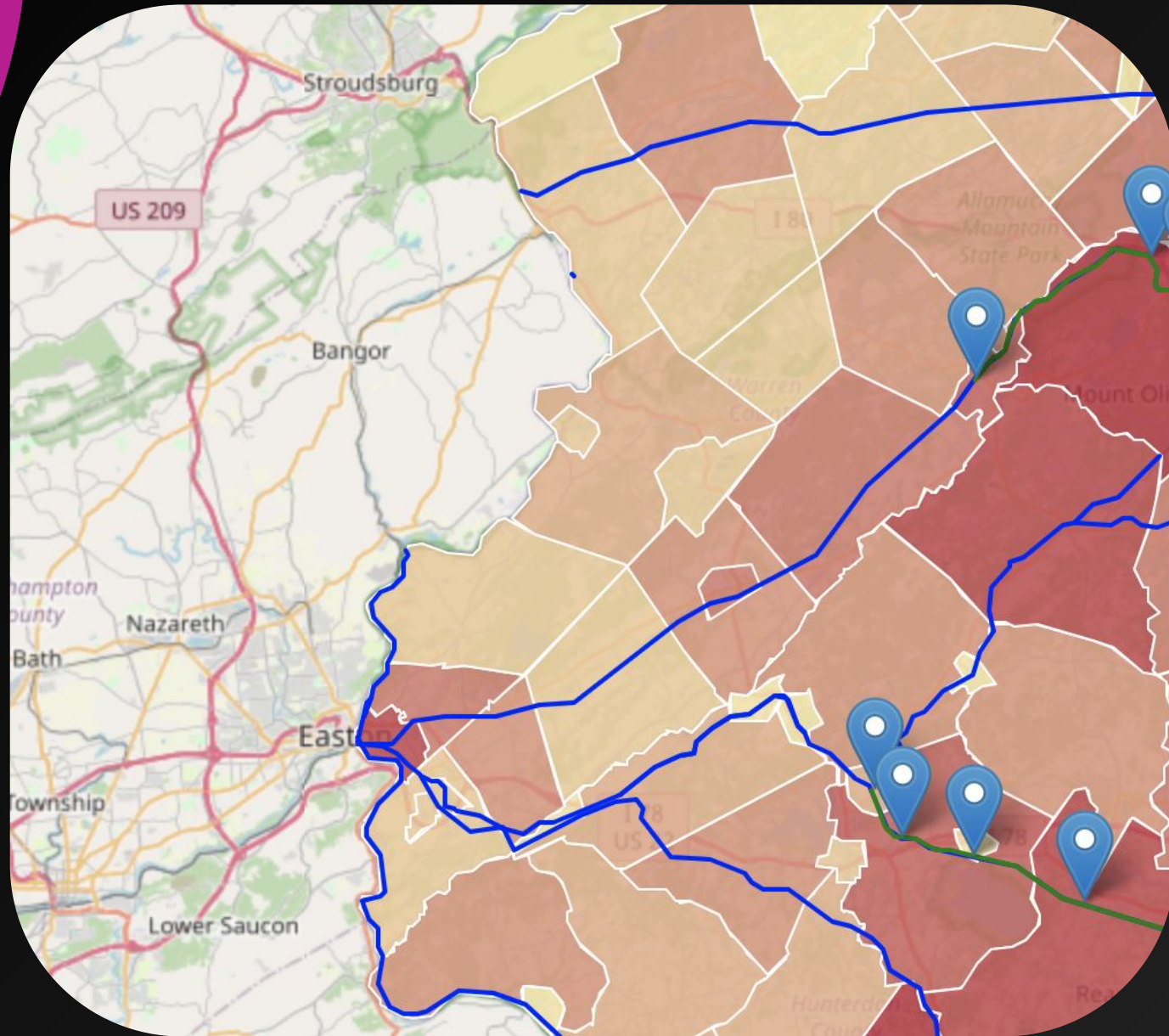




N



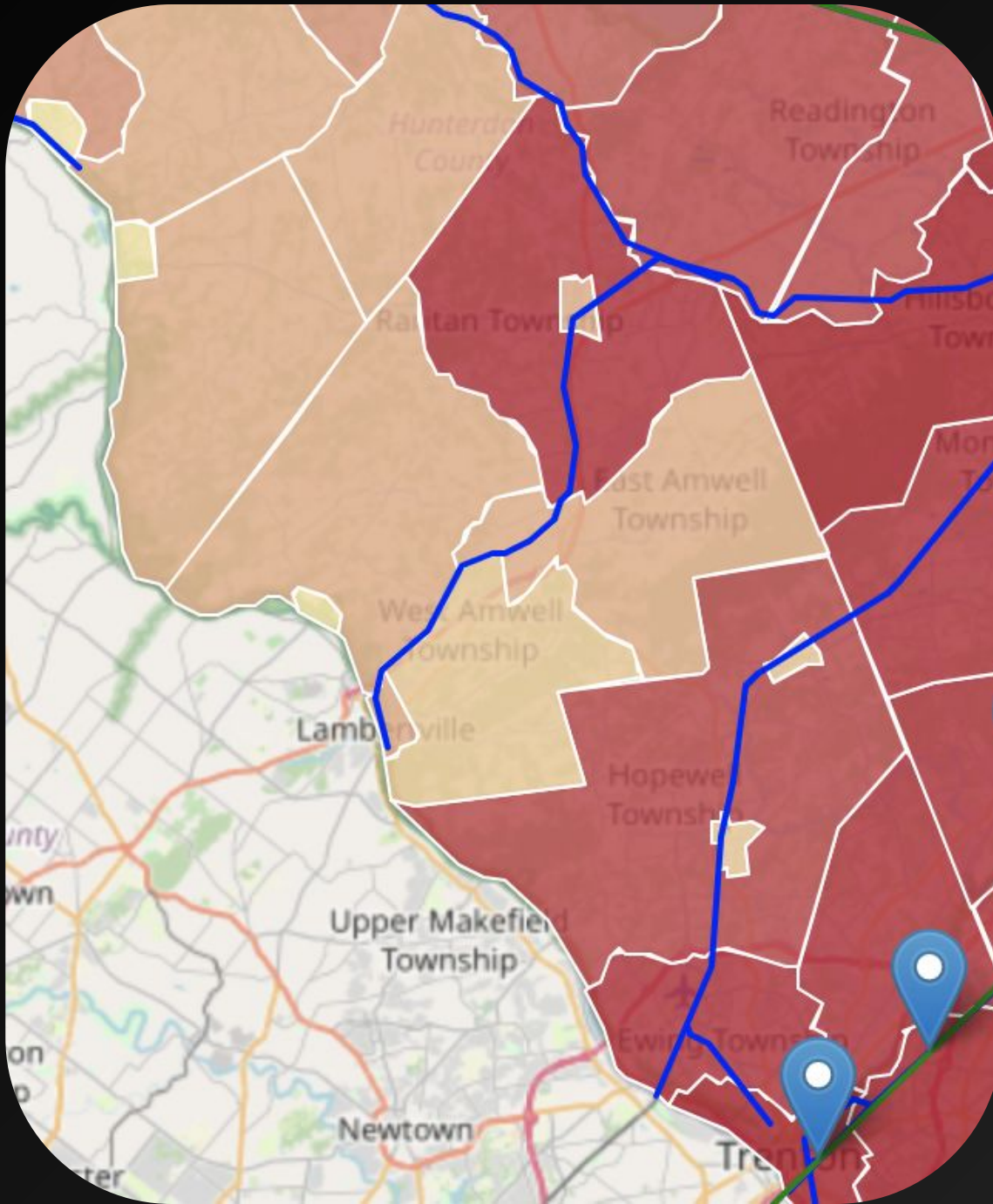




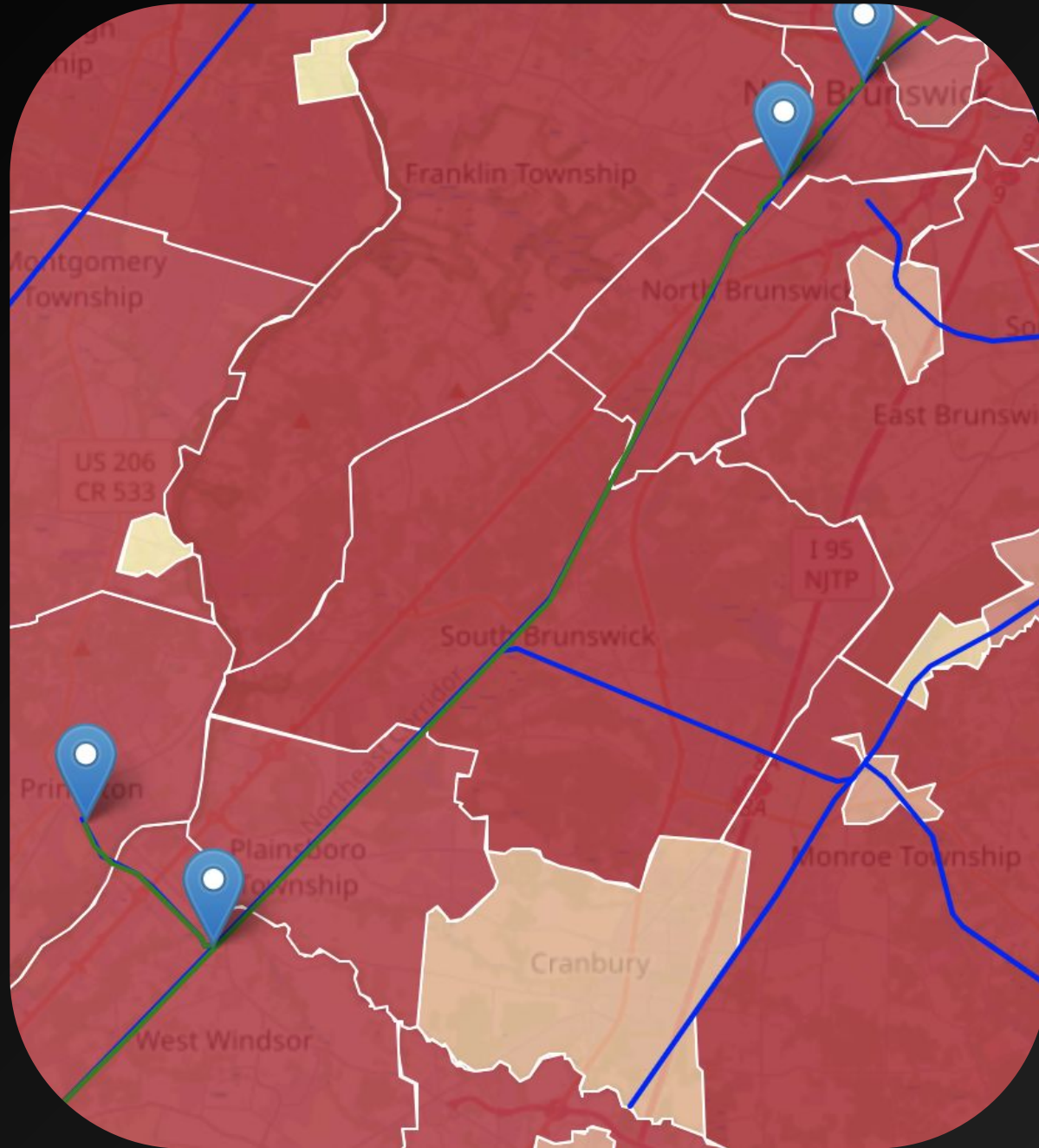


# **Analysis:** **Central Jersey**



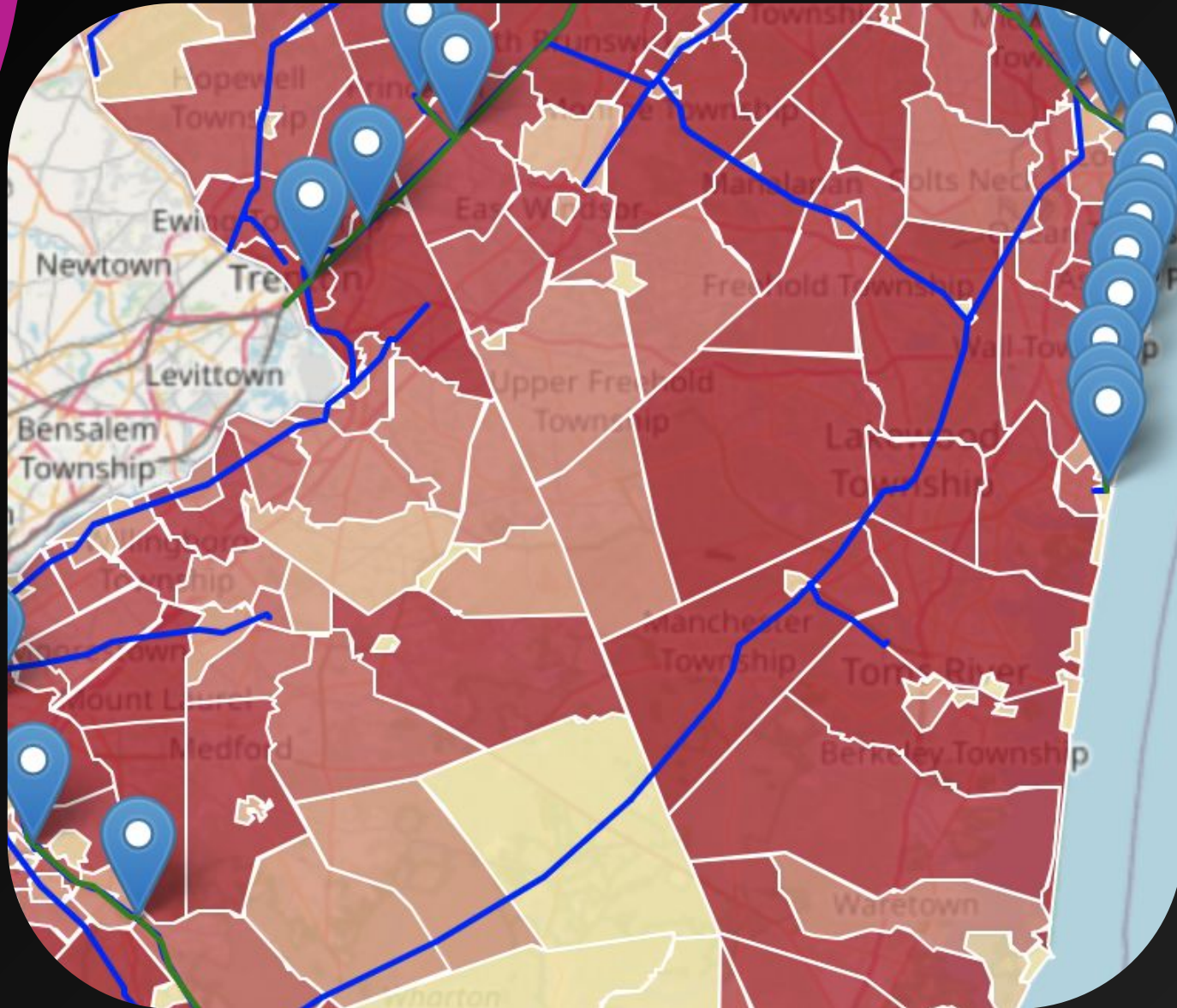


N



N

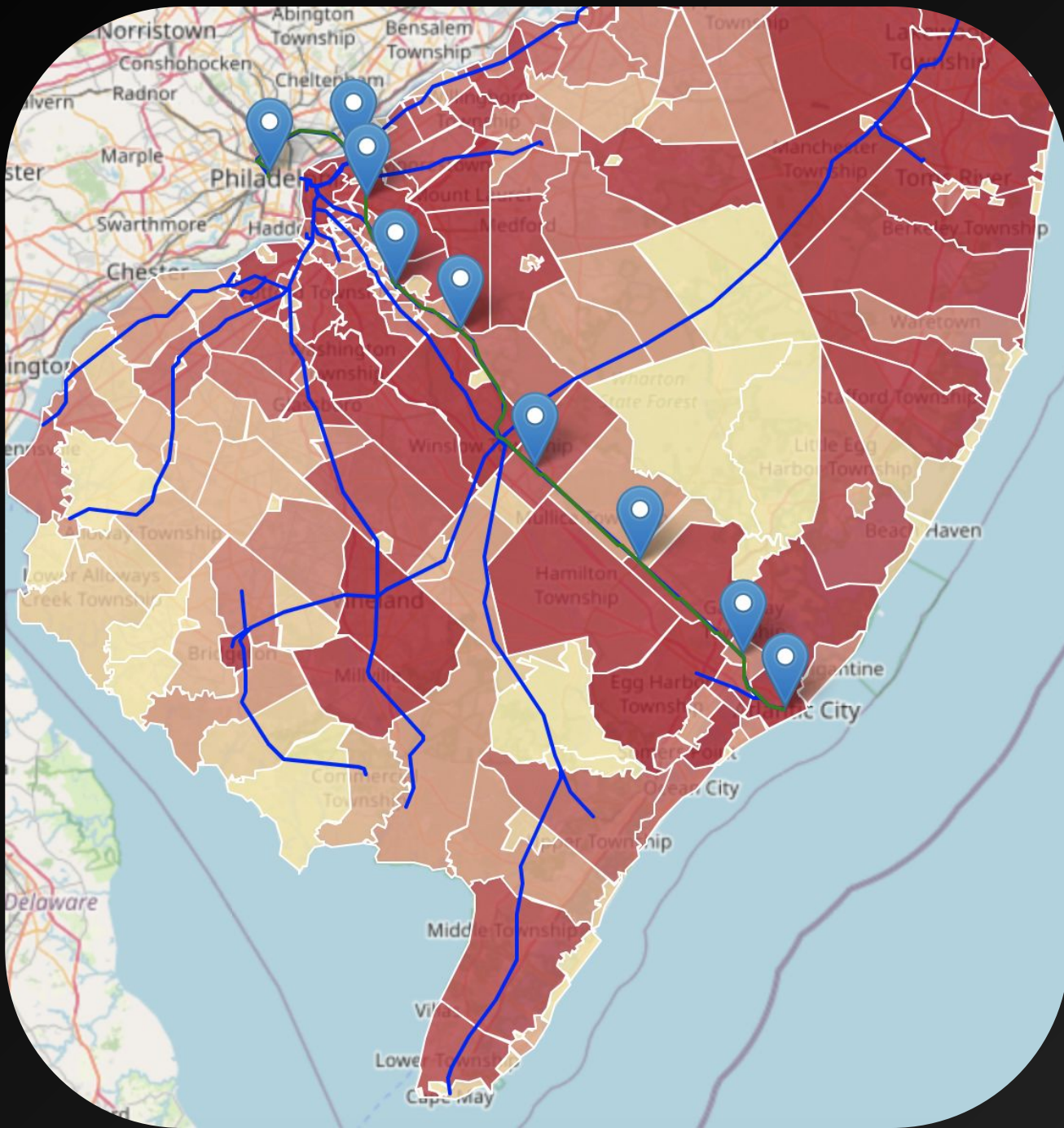






# **Analysis:** **South Jersey**





N



# New Lines



**West Trenton**

**Lehigh**

**Middlesex-Ocean-  
Monmouth**

**Hudson**



# Benefits

- Increases Connectivity Across the State
- Reduces Car Dependency
- Offers Opportunities for Redevelopment



# Future Projects

- NJ Transit Bus Reconfiguration
- PATH Integration
- Construction Along Highway

Medians:

- US-195
- US-287
- Redevelop Industrial Areas

# Data Courtesy of the NJGIN Open Data Portal



# Thank You!

We respect your valuable time with SlideEgg!  
If you have any questions, please reach us



Do you have a design request, please visit our [redesign](#) page.

**CREDIT:** SlideEgg created this PowerPoint template.  
Let this slide be kept for attribution.

[www.slideegg.com](http://www.slideegg.com)