



# City of Toronto Overview

|           |           |            |             |             |      |
|-----------|-----------|------------|-------------|-------------|------|
| East York | Etobicoke | North York | Old Toronto | Scarborough | York |
|-----------|-----------|------------|-------------|-------------|------|


Downtown

☐ No

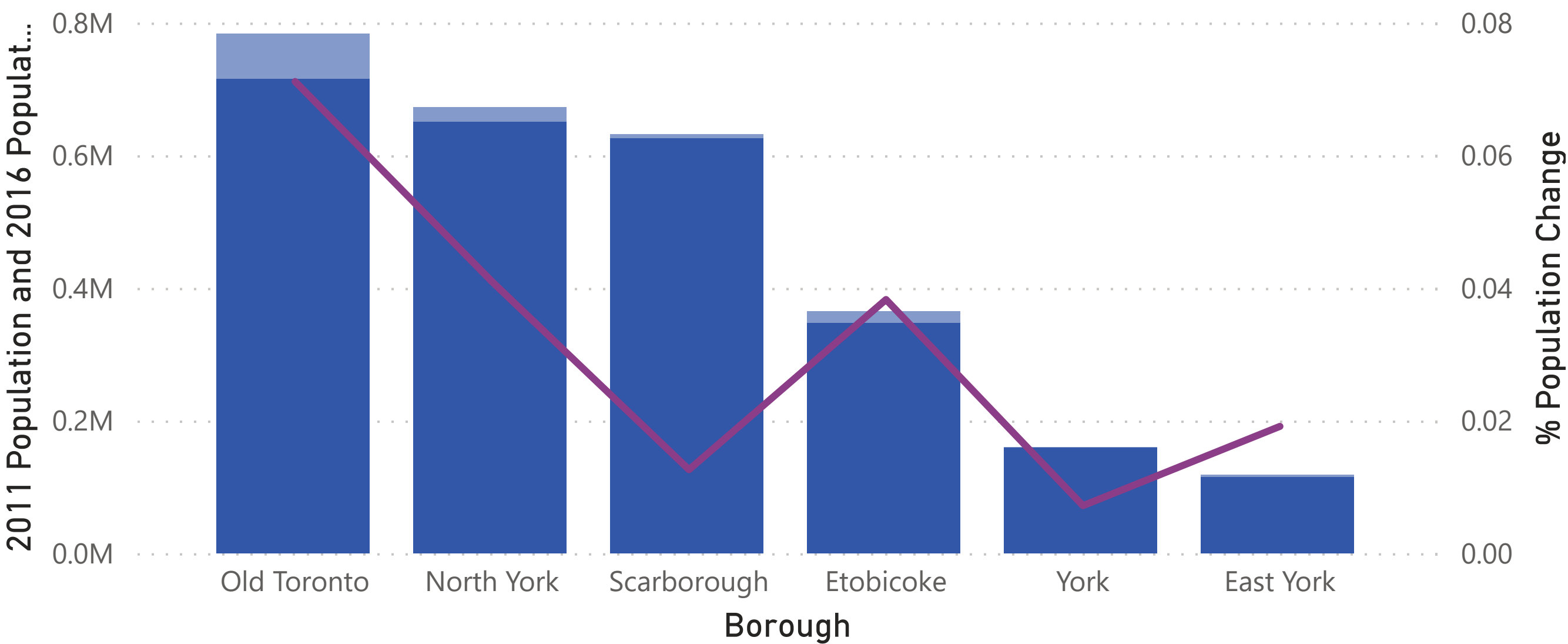
☐ Yes

| Borough     | Land Area (km2) | Population | Average Pop. Density | Avg. Household Size | Avg. Income (\$) |
|-------------|-----------------|------------|----------------------|---------------------|------------------|
| East York   | 21.10           | 118071     | 6881.88              | 2.45                | 63,709.98        |
| Etobicoke   | 124.35          | 365143     | 3677.10              | 2.59                | 68,609.78        |
| North York  | 176.11          | 672955     | 4418.79              | 2.65                | 63,039.91        |
| Old Toronto | 96.04           | 782898     | 10029.43             | 2.10                | 66,826.63        |
| Scarborough | 187.24          | 632098     | 4107.72              | 2.86                | 61,757.68        |
| York        | 25.40           | 160406     | 6517.75              | 2.50                | 59,925.42        |
| Total       | 630.24          | 2731571    | 6261.14              | 2.49                | 64,513.99        |

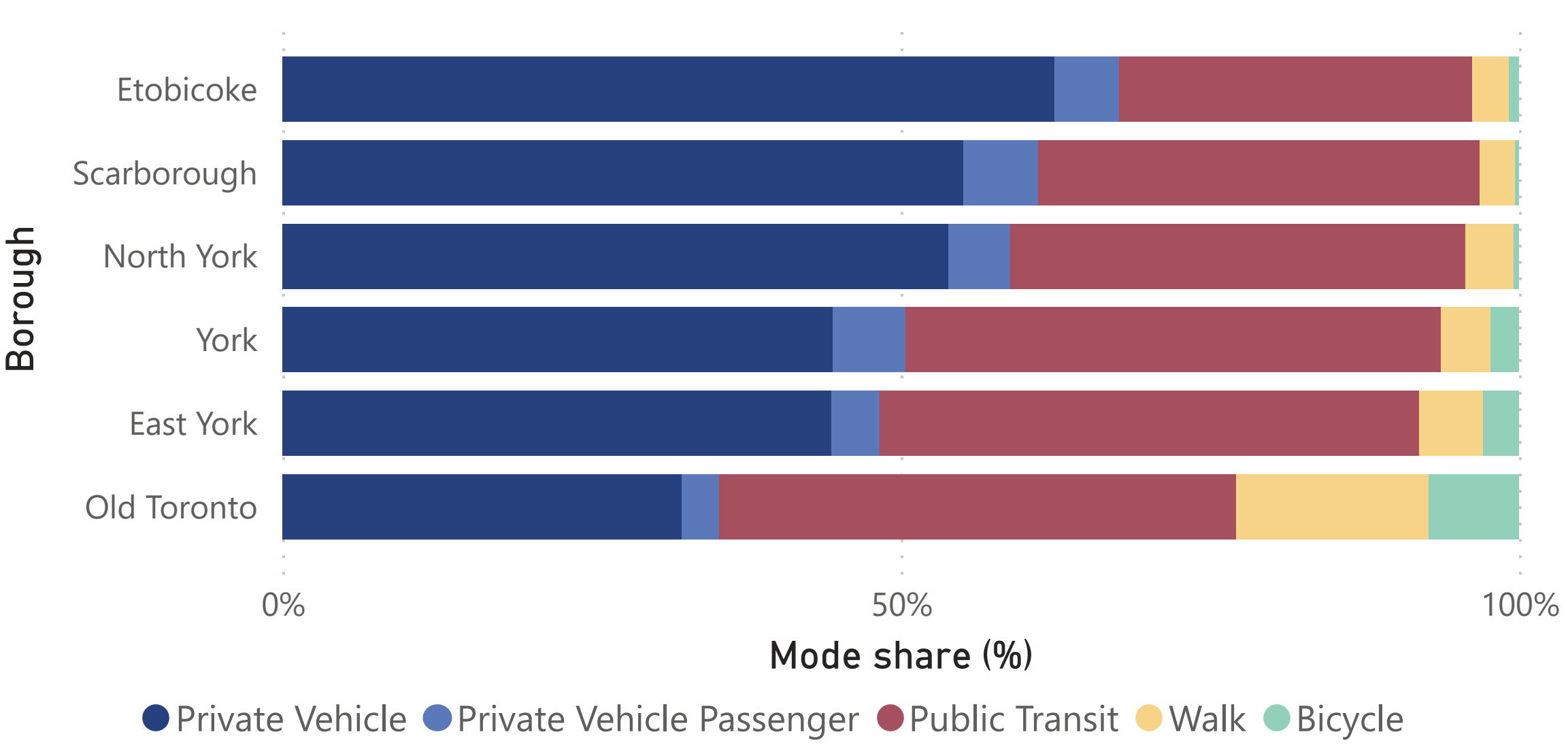
Borough Land Area (km2) by Borough



Population and % Change from 2011-2016



Commute Mode Share




# City of Toronto Commutes

|           |           |            |             |             |      |
|-----------|-----------|------------|-------------|-------------|------|
| East York | Etobicoke | North York | Old Toronto | Scarborough | York |
|-----------|-----------|------------|-------------|-------------|------|

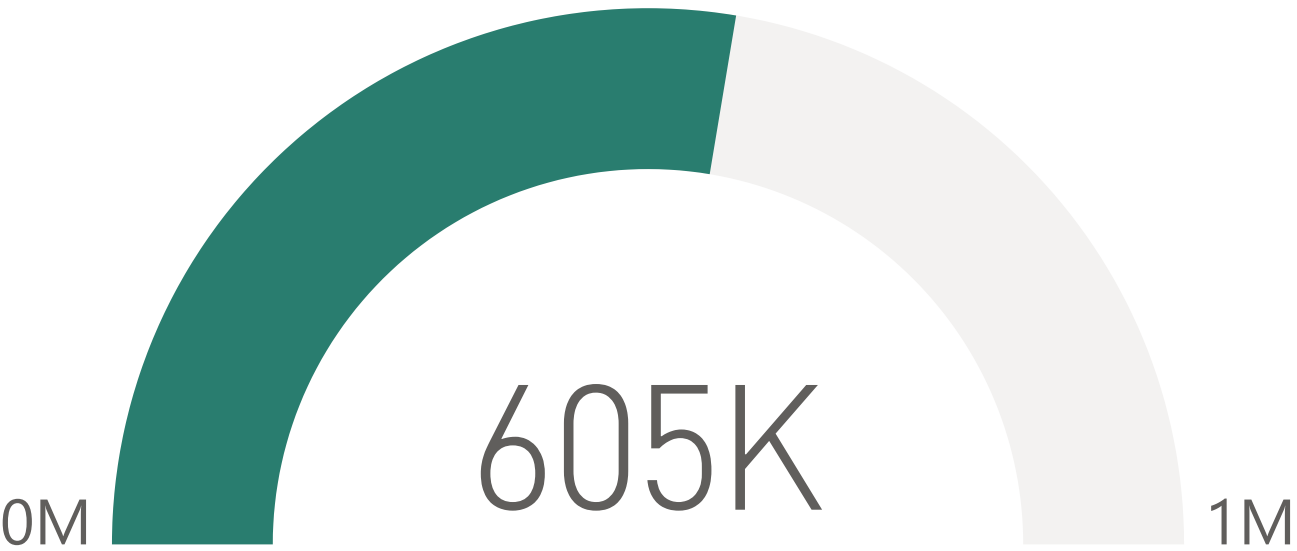
Downtown

☐ No

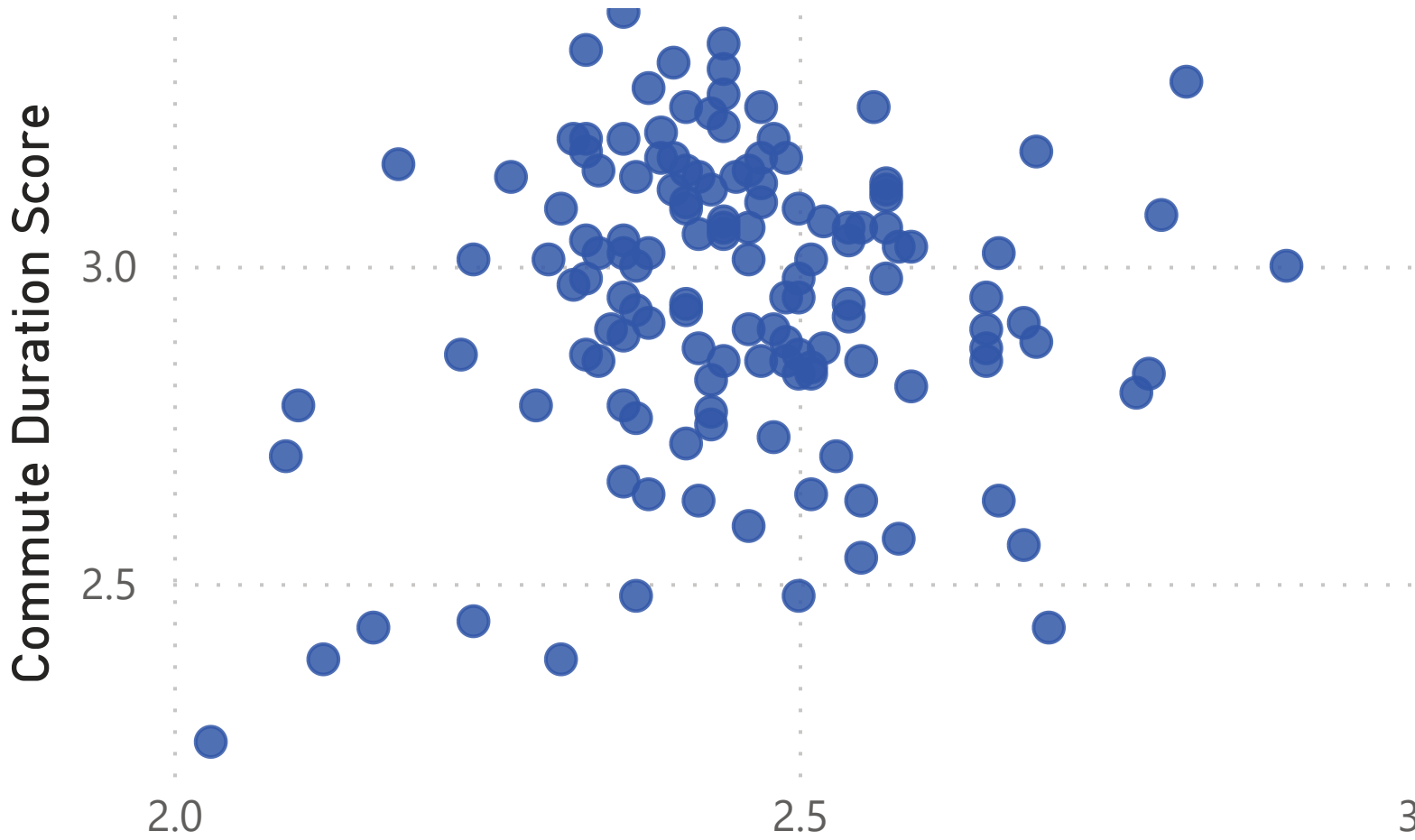
☐ Yes

Commute Duration Score 

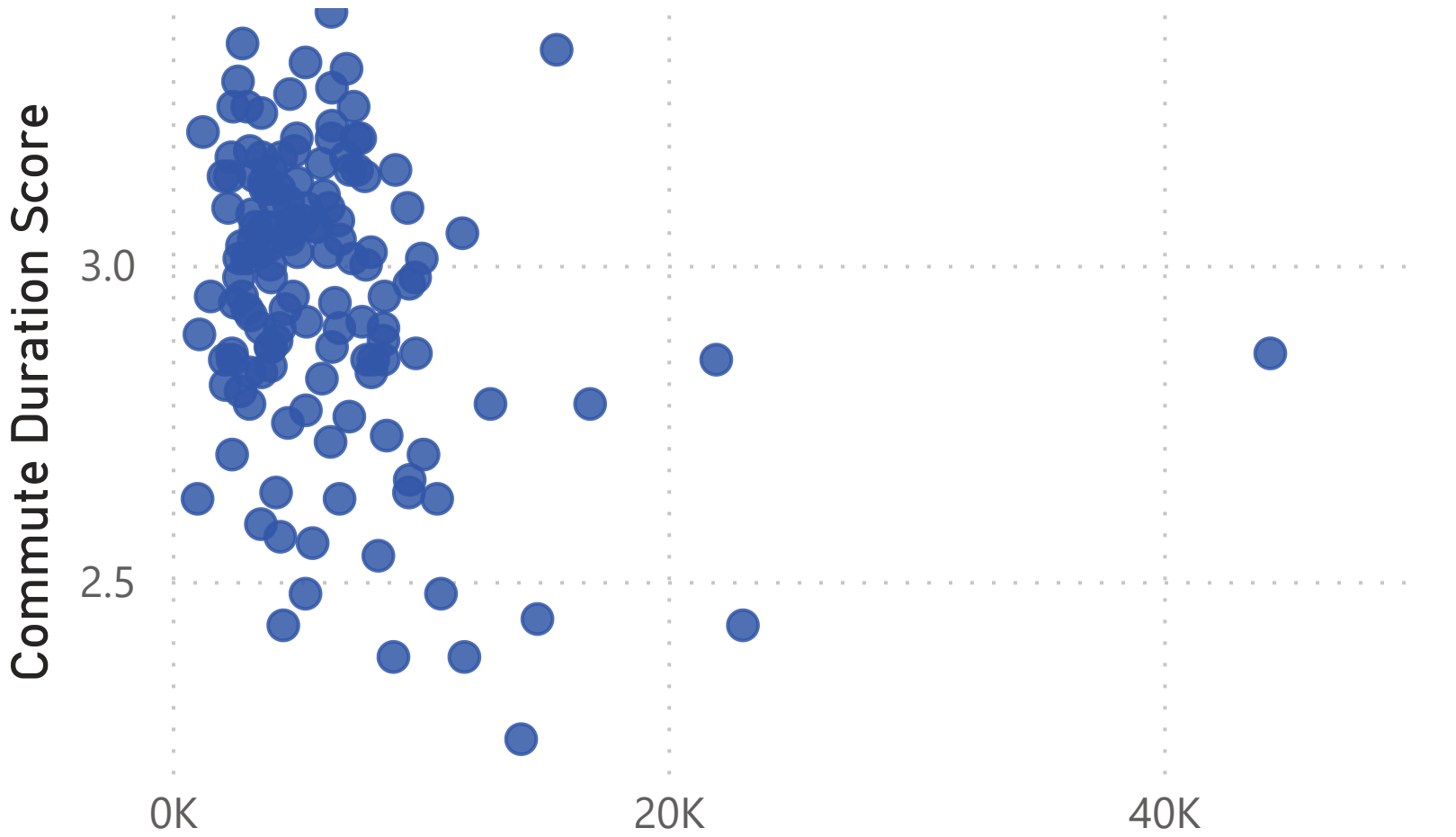
Green Commute Proportion



Age Score

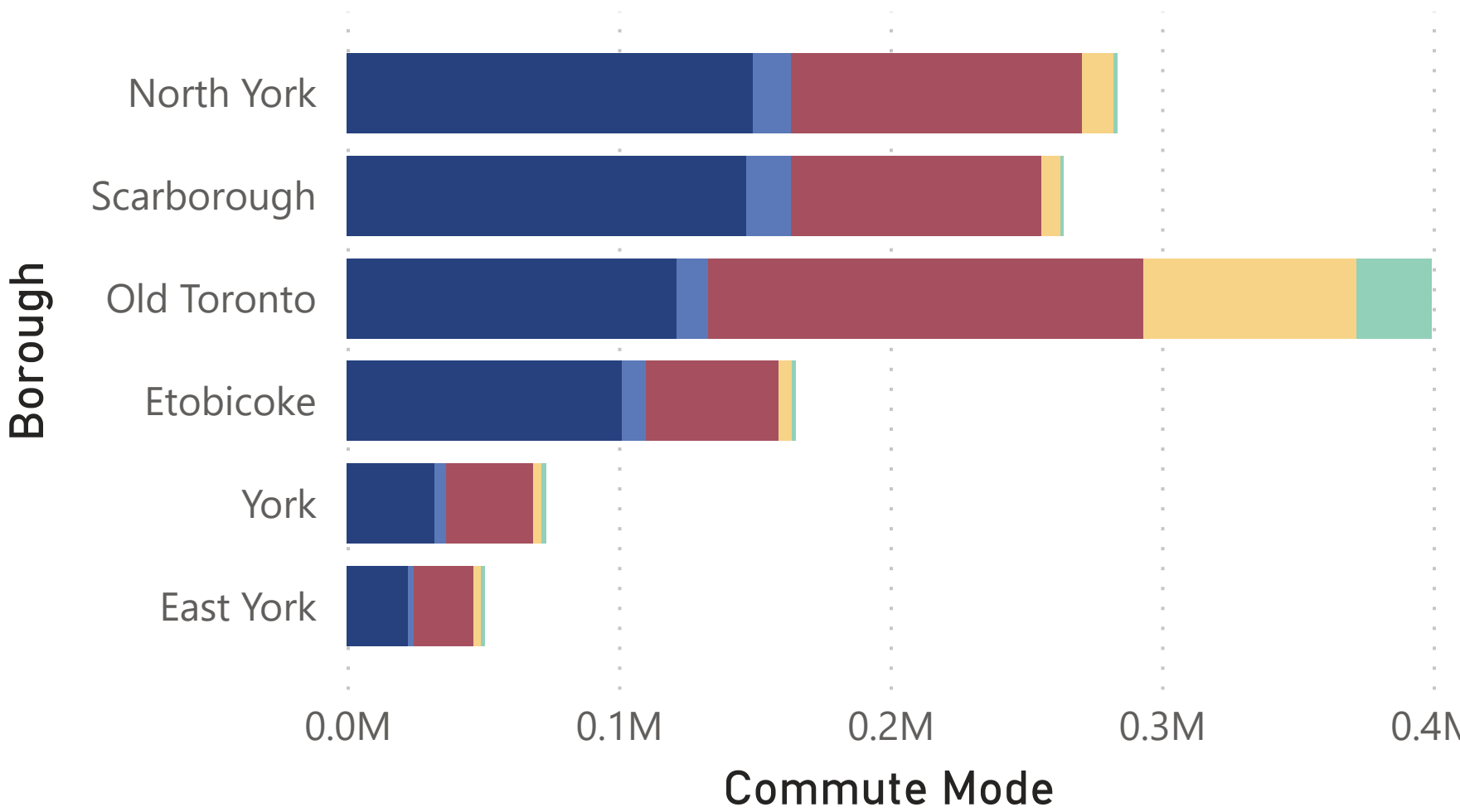


Population Density (ppl/km2)

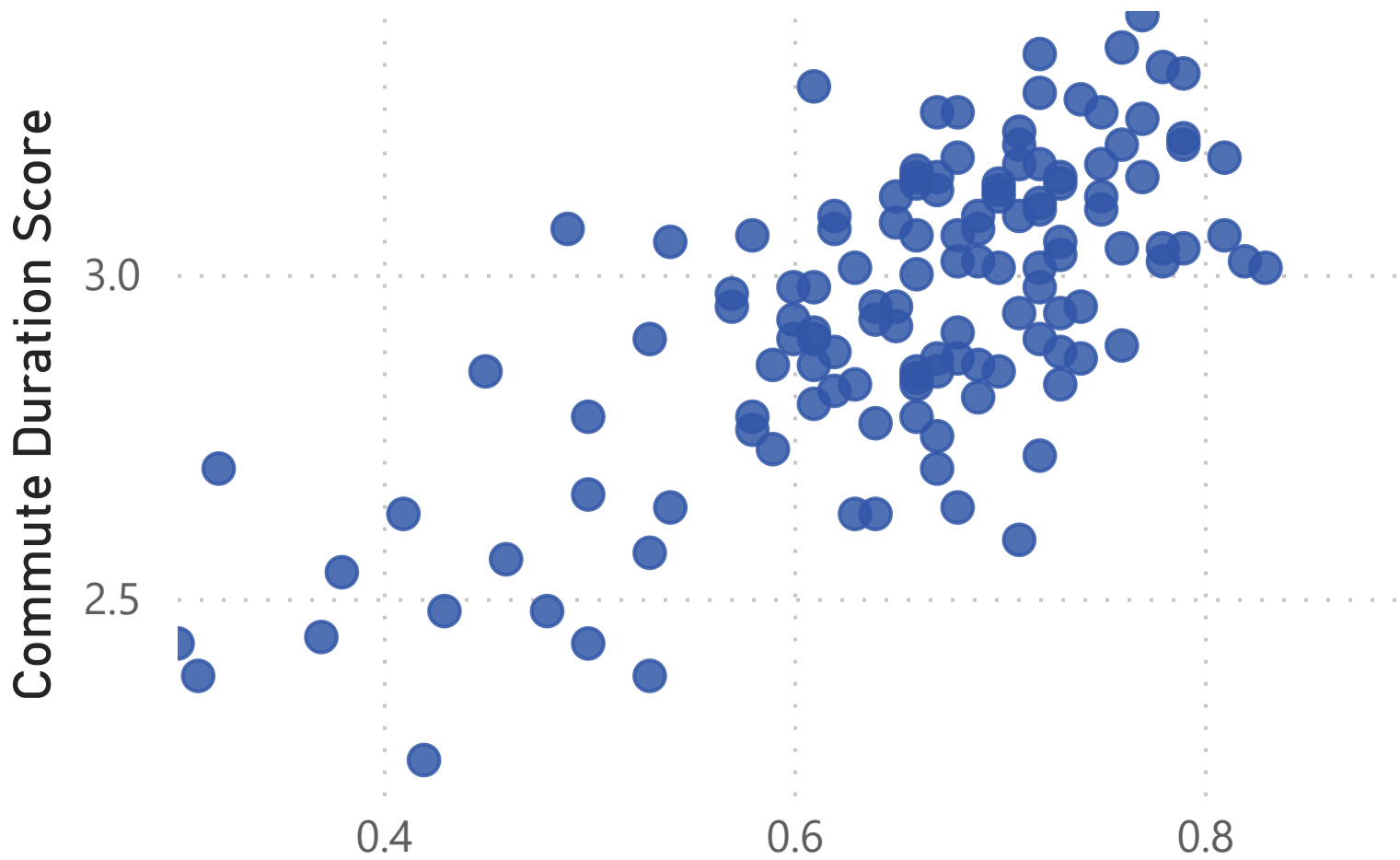


Commute Mode by Borough

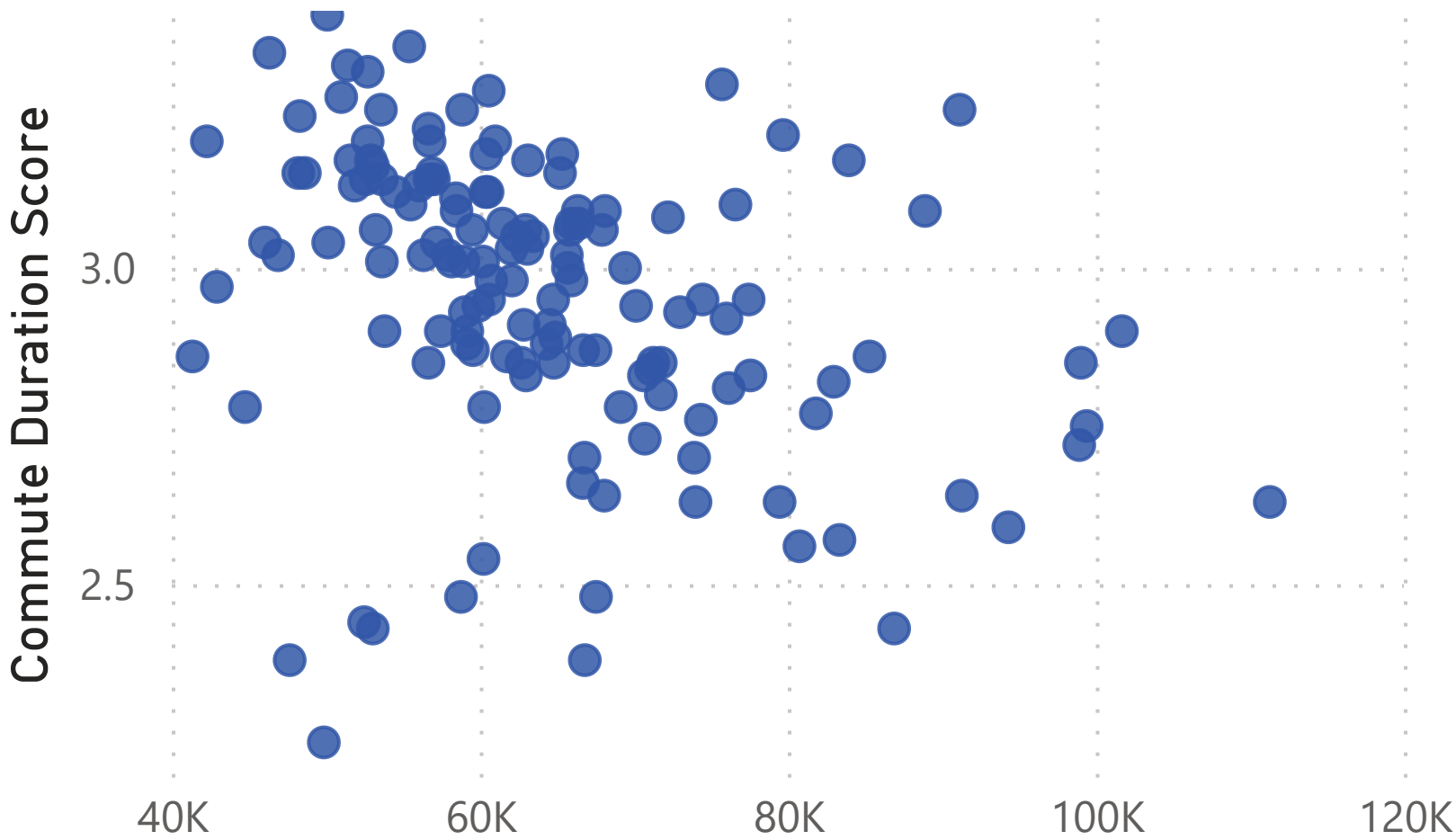
● Private Vehicle ● Private Vehicle Pass... ● Public Transit ● Walk ● Bicycle



% of Households with Children



Estimated Avg. Income (\$)



# City of Toronto

## Social Factors

|           |           |            |             |             |      |
|-----------|-----------|------------|-------------|-------------|------|
| East York | Etobicoke | North York | Old Toronto | Scarborough | York |
|-----------|-----------|------------|-------------|-------------|------|

Downtown

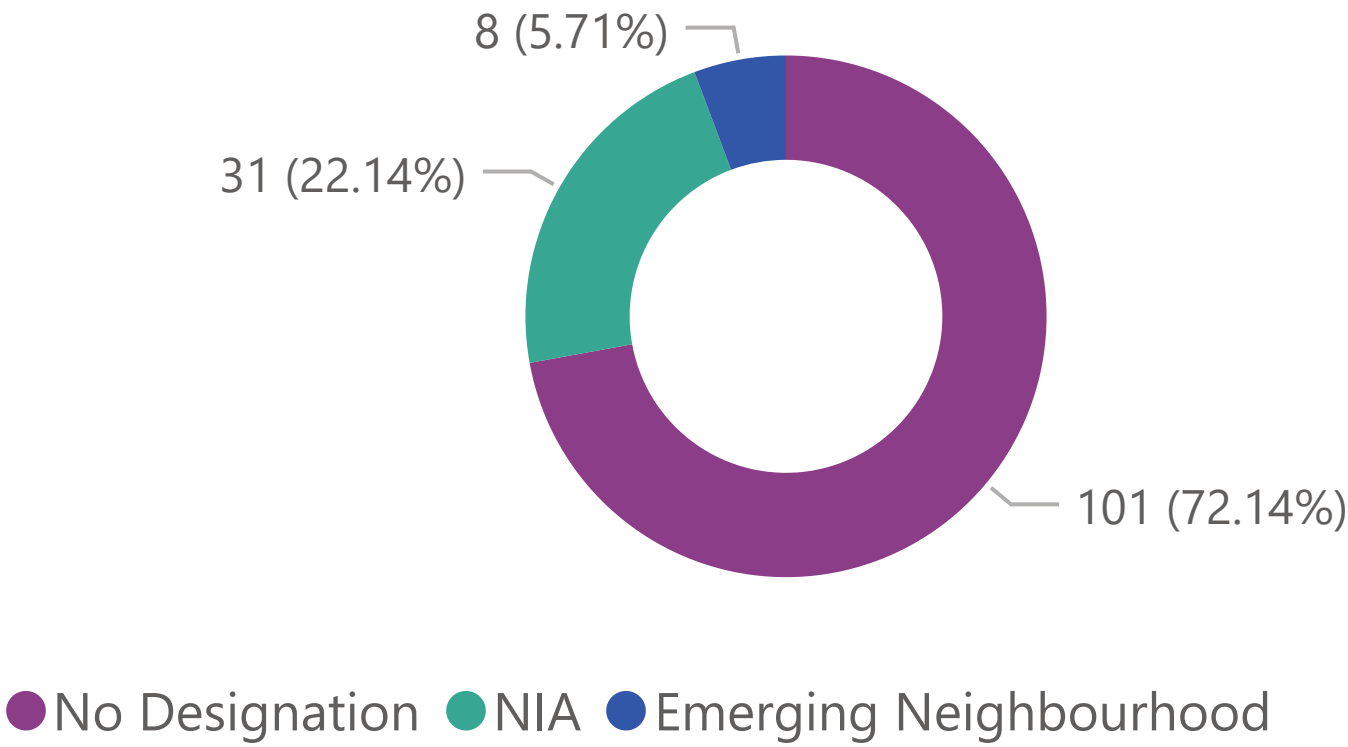
☐ No

☐ Yes

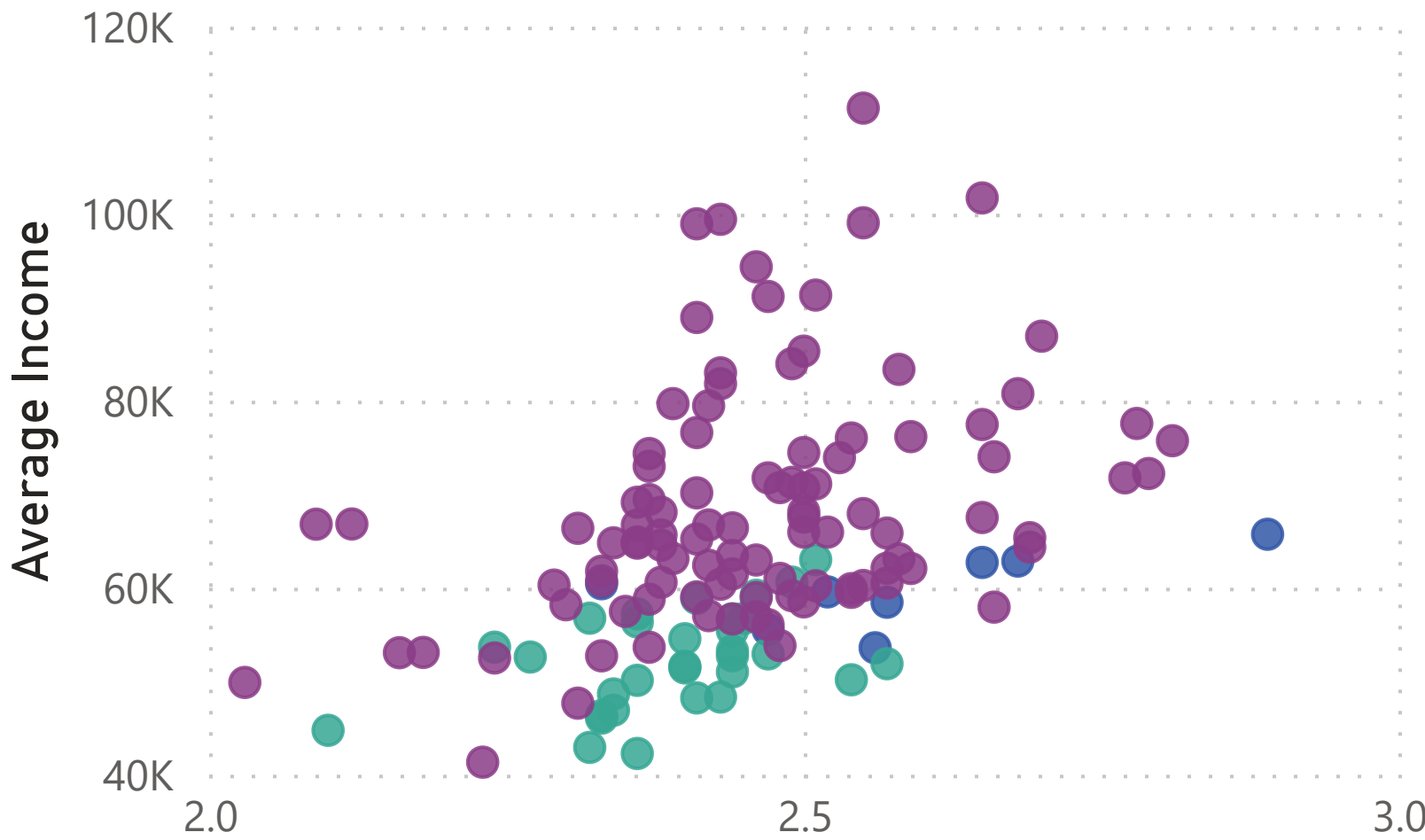
Average Income



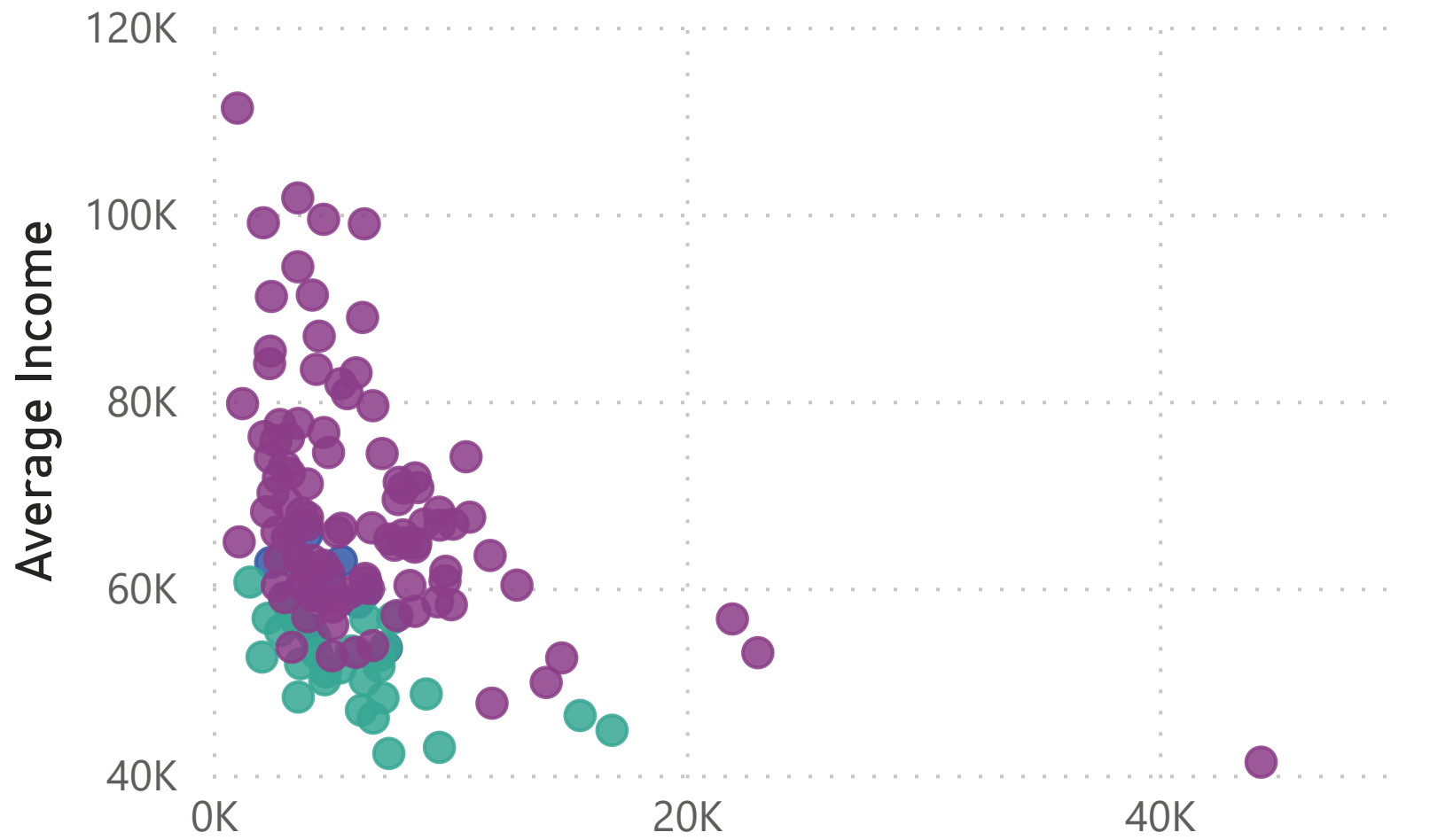
Neighbourhood Designations



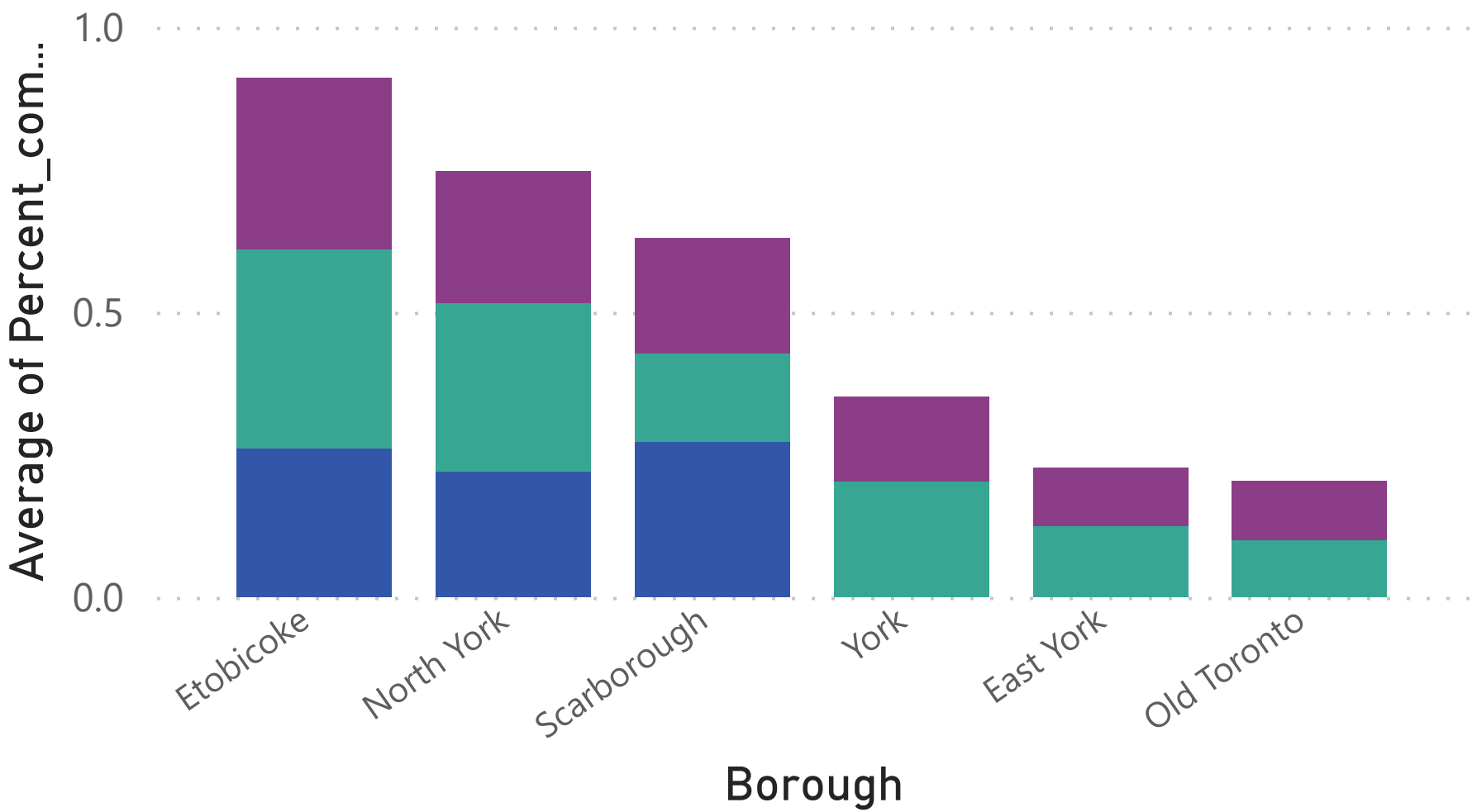
Age Score



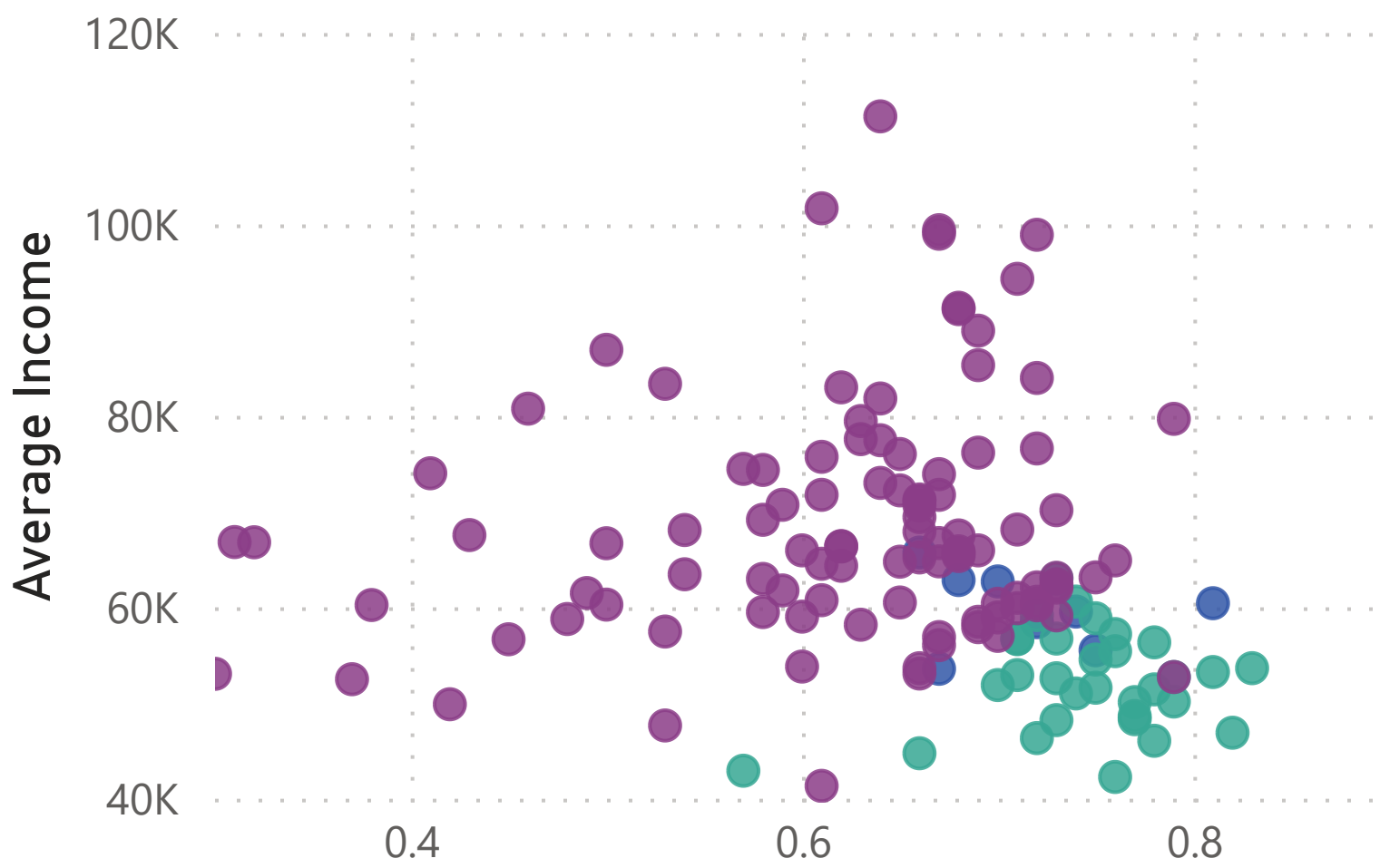
Population Density (ppl/km2)



% Commuting Out of Census Division



% of Households with Children



% Non-Citizens

