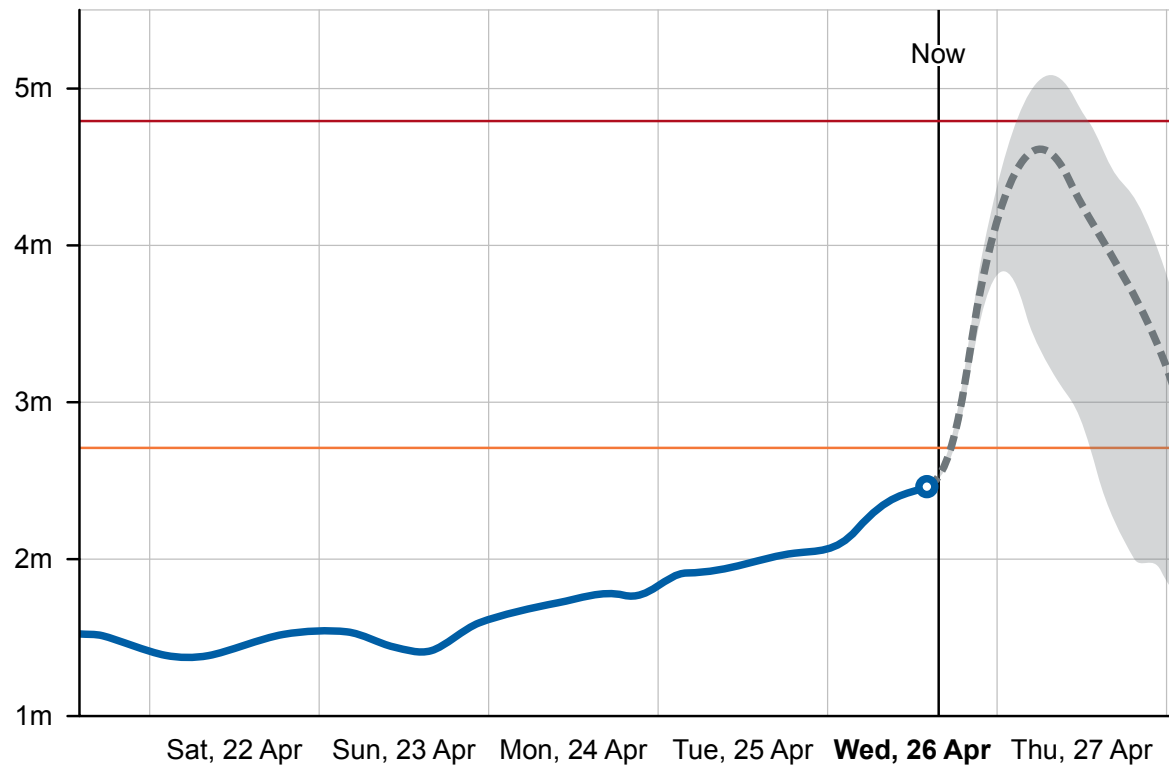


Forecast - Probabalistic

■ Measured levels for the last 5 days ■ Forecast levels for the next 36 hours



● Latest recorded level

**2.49m at 2:00pm on
Wed, 26 April 2017**

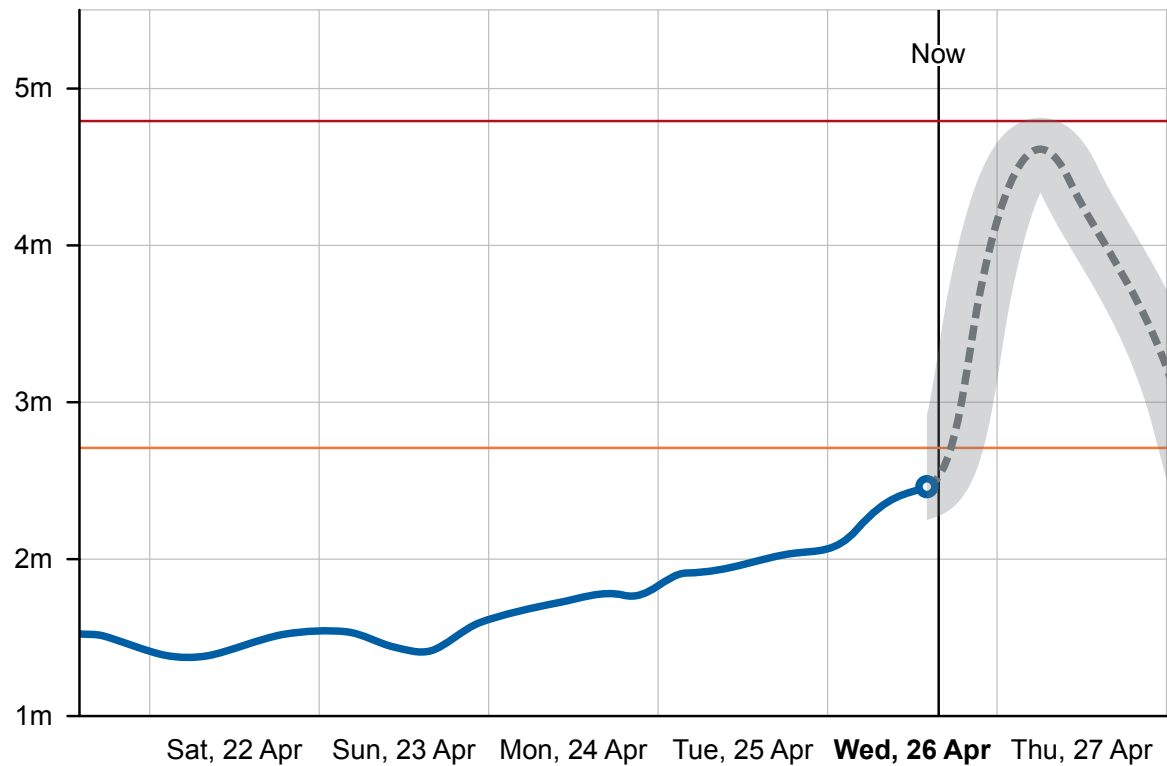
■ 5.70m on 6 Dec 2015 is the
highest level on record at this
location [Show on the graph](#)

■ At 4.80m some property
flooding is possible here and
in [nearby areas](#)

■ At 2.75m flooding of low-lying
land is possible here and in
[nearby areas](#)

Forecast - Fixed error band (200mm)

■ Measured levels for the last 5 days ■ Forecast levels for the next 36 hours



● Latest recorded level

**2.49m at 2:00pm on
Wed, 26 April 2017**

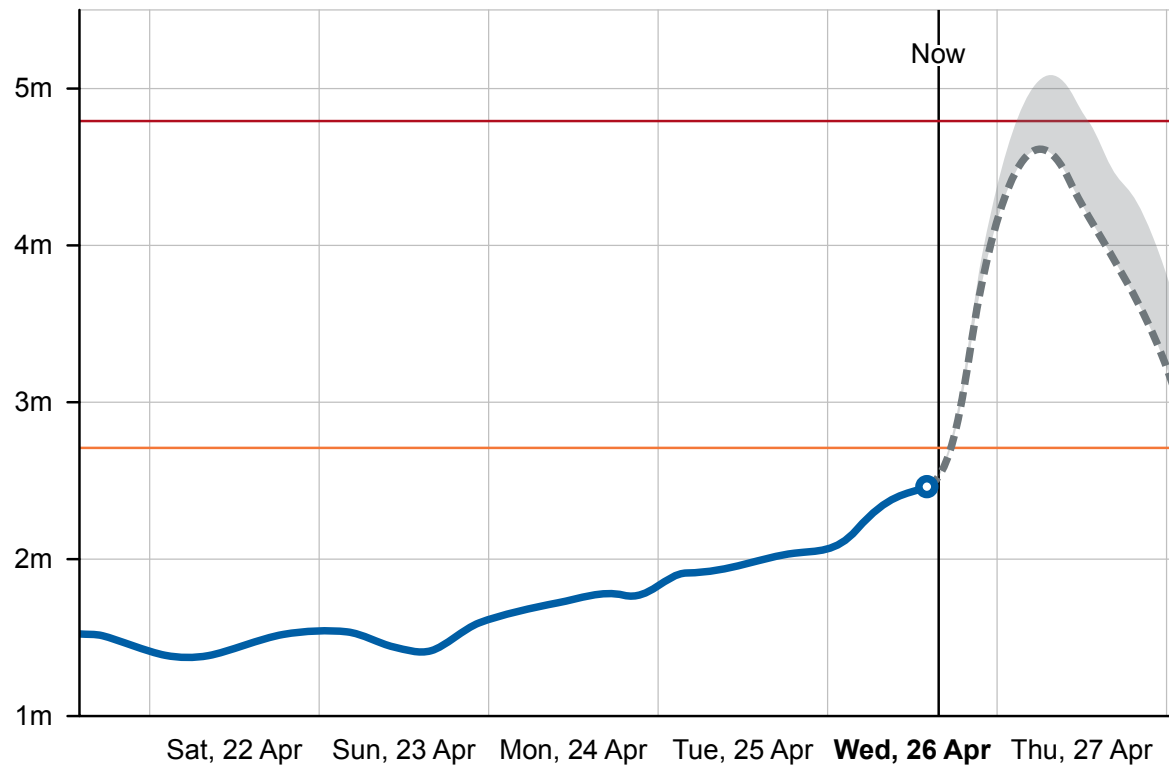
■ 5.70m on 6 Dec 2015 is the
highest level on record at this
location [Show on the graph](#)

■ At 4.80m some property
flooding is possible here and
in [nearby areas](#)

■ At 2.75m flooding of low-lying
land is possible here and in
[nearby areas](#)

Forecast - Best estimate and reasonable worst case

■ Measured levels for the last 5 days ■ Forecast levels for the next 36 hours



● Latest recorded level

**2.49m at 2:00pm on
Wed, 26 April 2017**

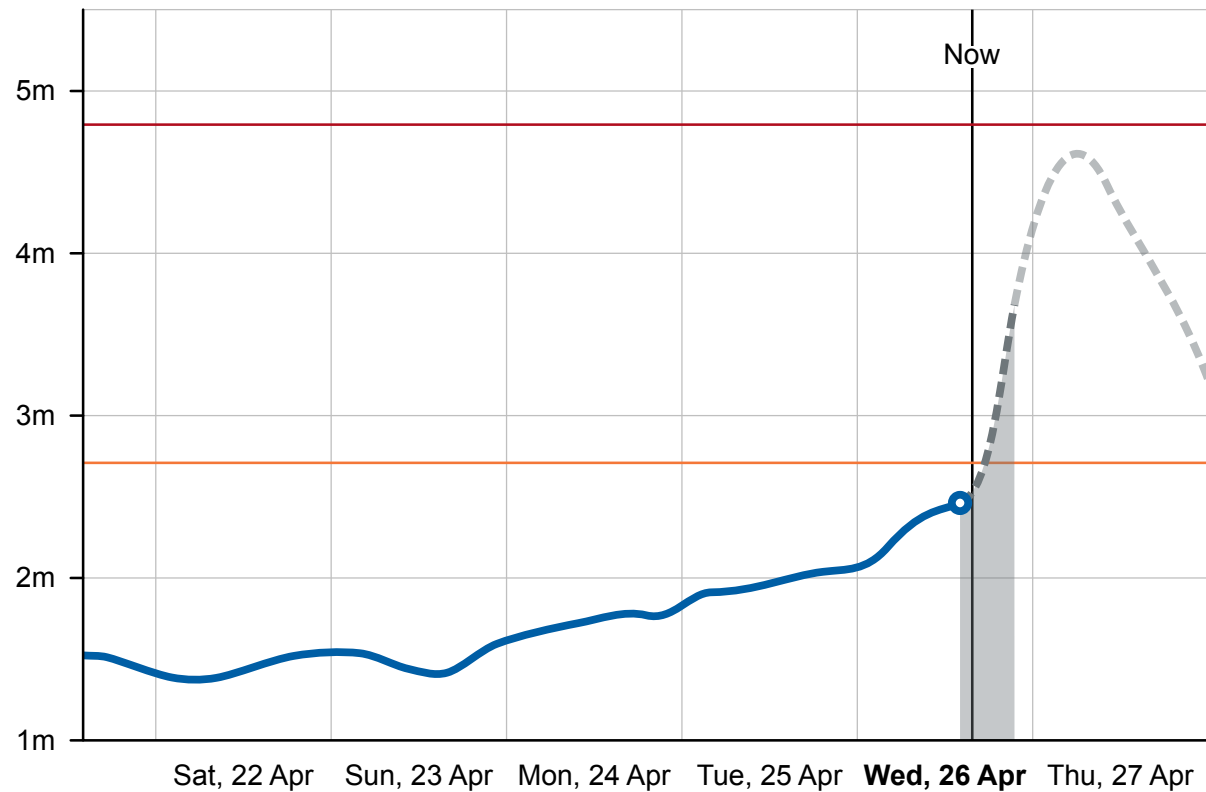
■ 5.70m on 6 Dec 2015 is the highest level on record at this location [Show on the graph](#)

■ At 4.80m some property flooding is possible here and in [nearby areas](#)

■ At 2.75m flooding of low-lying land is possible here and in [nearby areas](#)

Forecast - Confidence band

■ Measured levels for the last 5 days ■ Forecast levels for the next 36 hours



● Latest recorded level

**2.49m at 2:00pm on
Wed, 26 April 2017**

■ 5.70m on 6 Dec 2015 is the highest level on record at this location [Show on the graph](#)

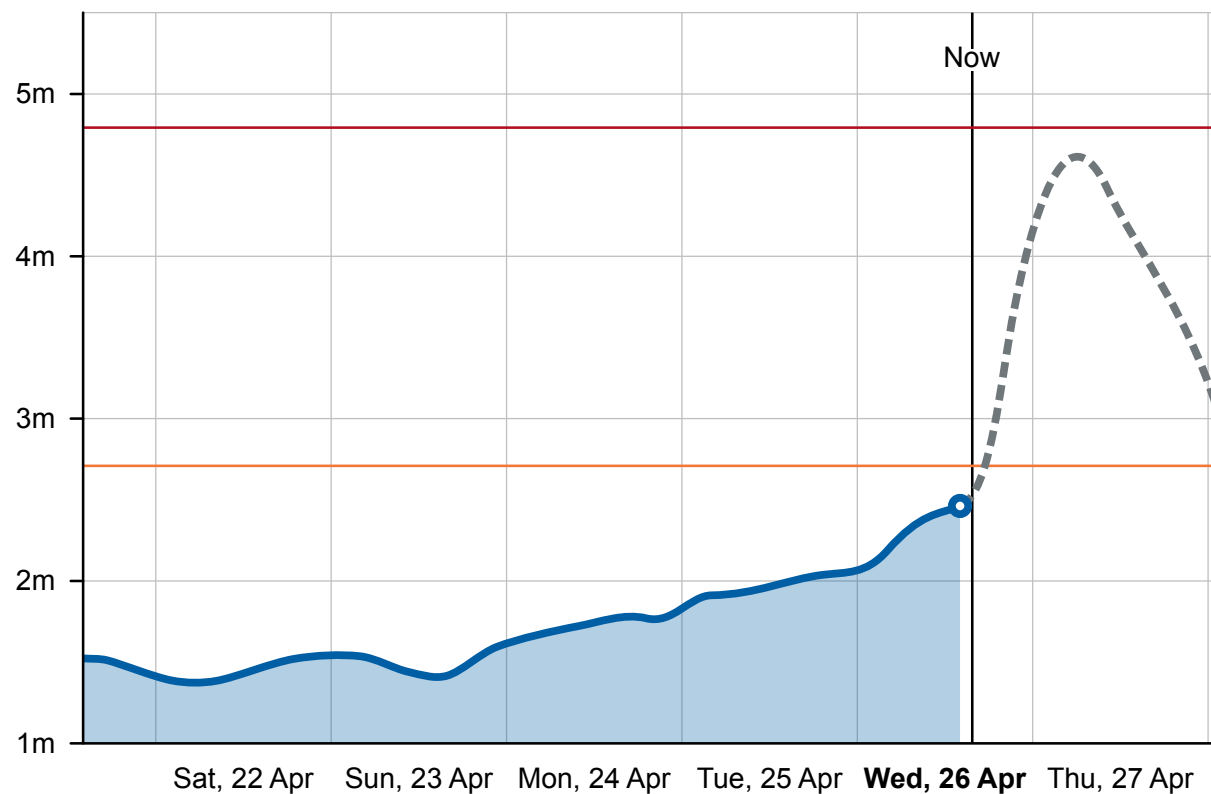
■ At 4.80m some property flooding is possible here and in [nearby areas](#)

■ At 2.75m flooding of low-lying land is possible here and in [nearby areas](#)

We have most confidence in our 6 hour forecast

Forecast - Confidence scale

■ Measured levels for the last 5 days ■ Forecast levels for the next 36 hours



● Latest recorded level

**2.49m at 2:00pm on
Wed, 26 April 2017**

■ 5.70m on 6 Dec 2015 is the
highest level on record at this
location [Show on the graph](#)

■ At 4.80m some property
flooding is possible here and
in [nearby areas](#)

■ At 2.75m flooding of low-lying
land is possible here and in
[nearby areas](#)

Forecast confidence is **high**