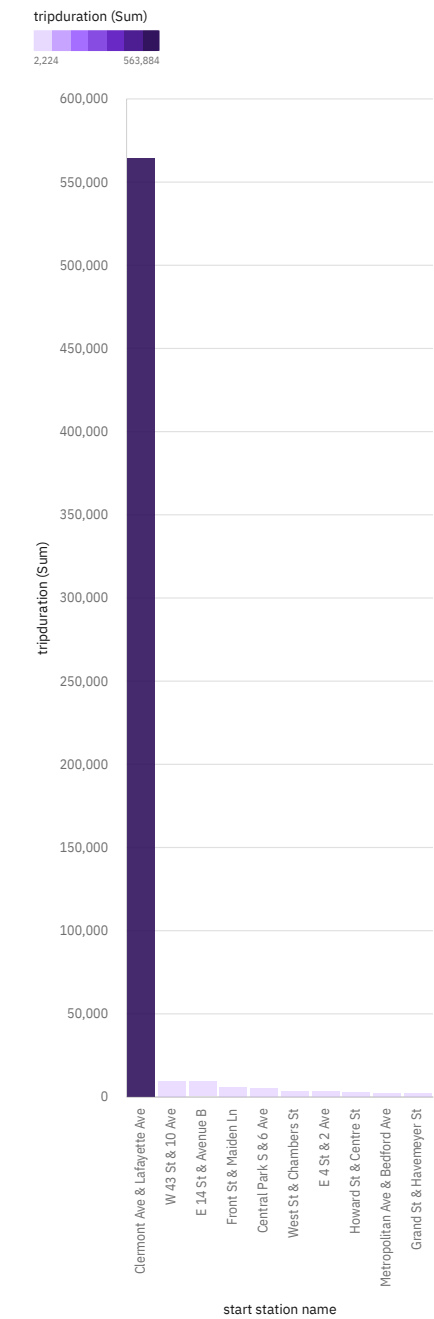
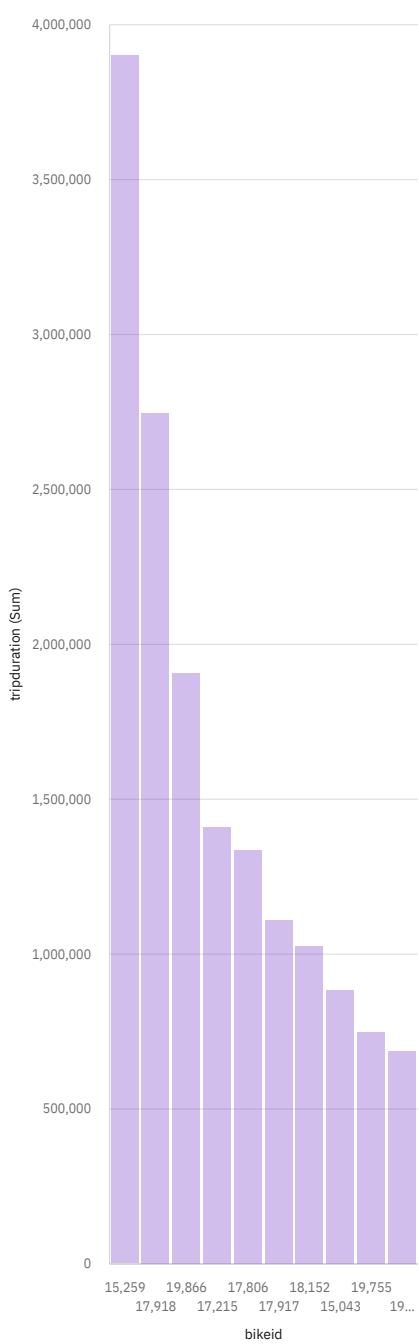


Tab 2

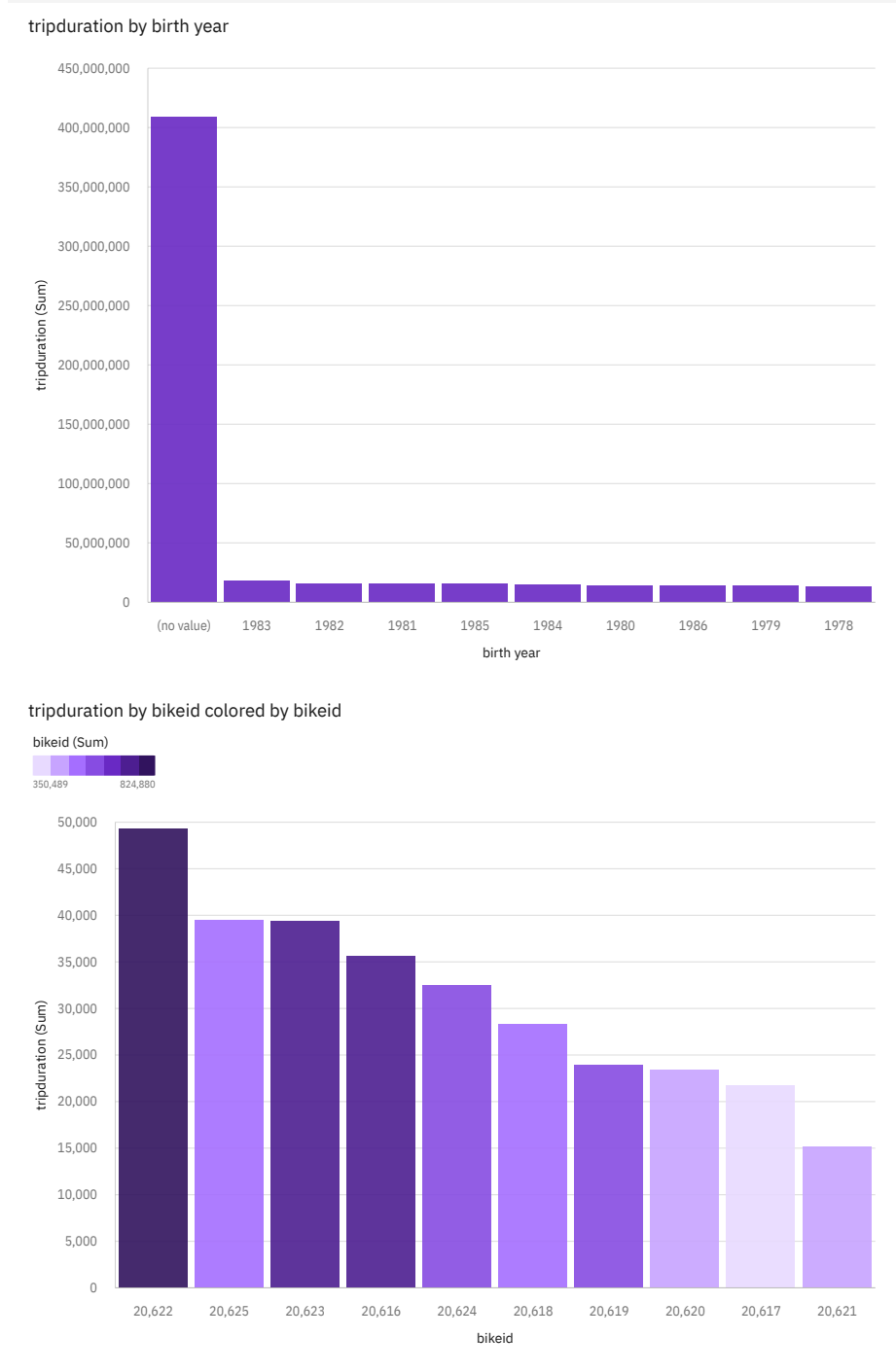
tripduration by start station name colored by tripduration




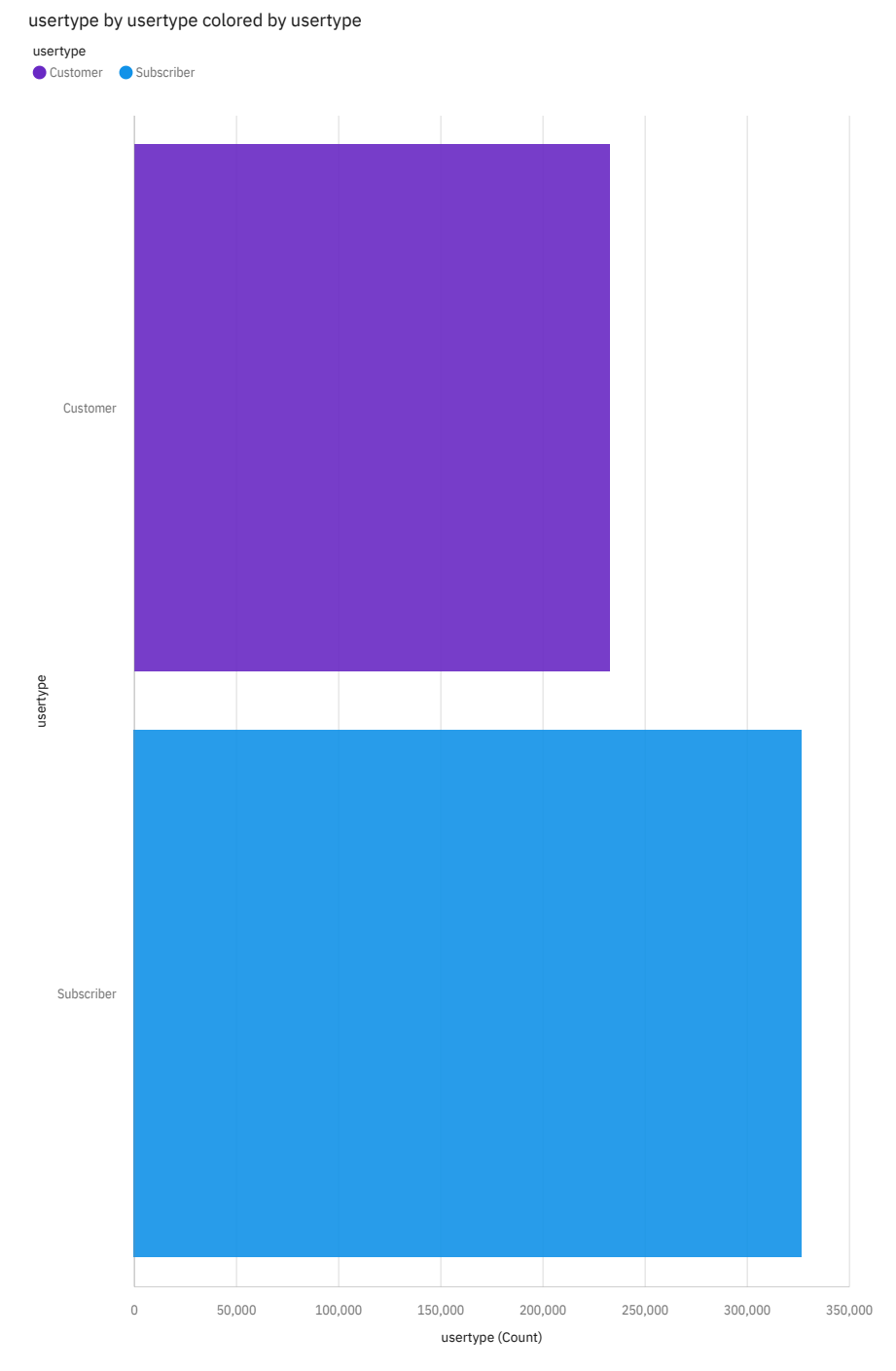
tripduration by bikeid




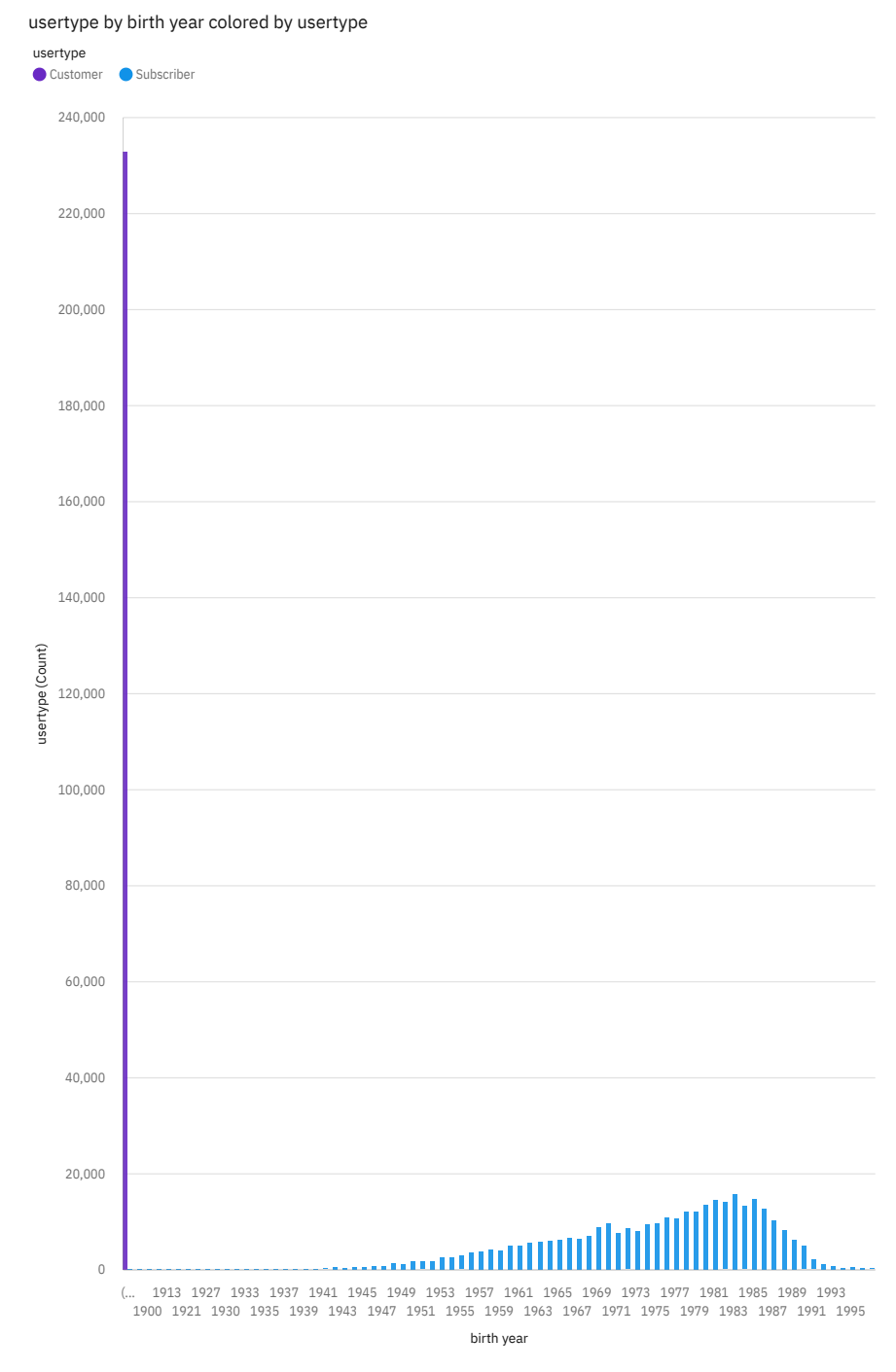
Tab 3




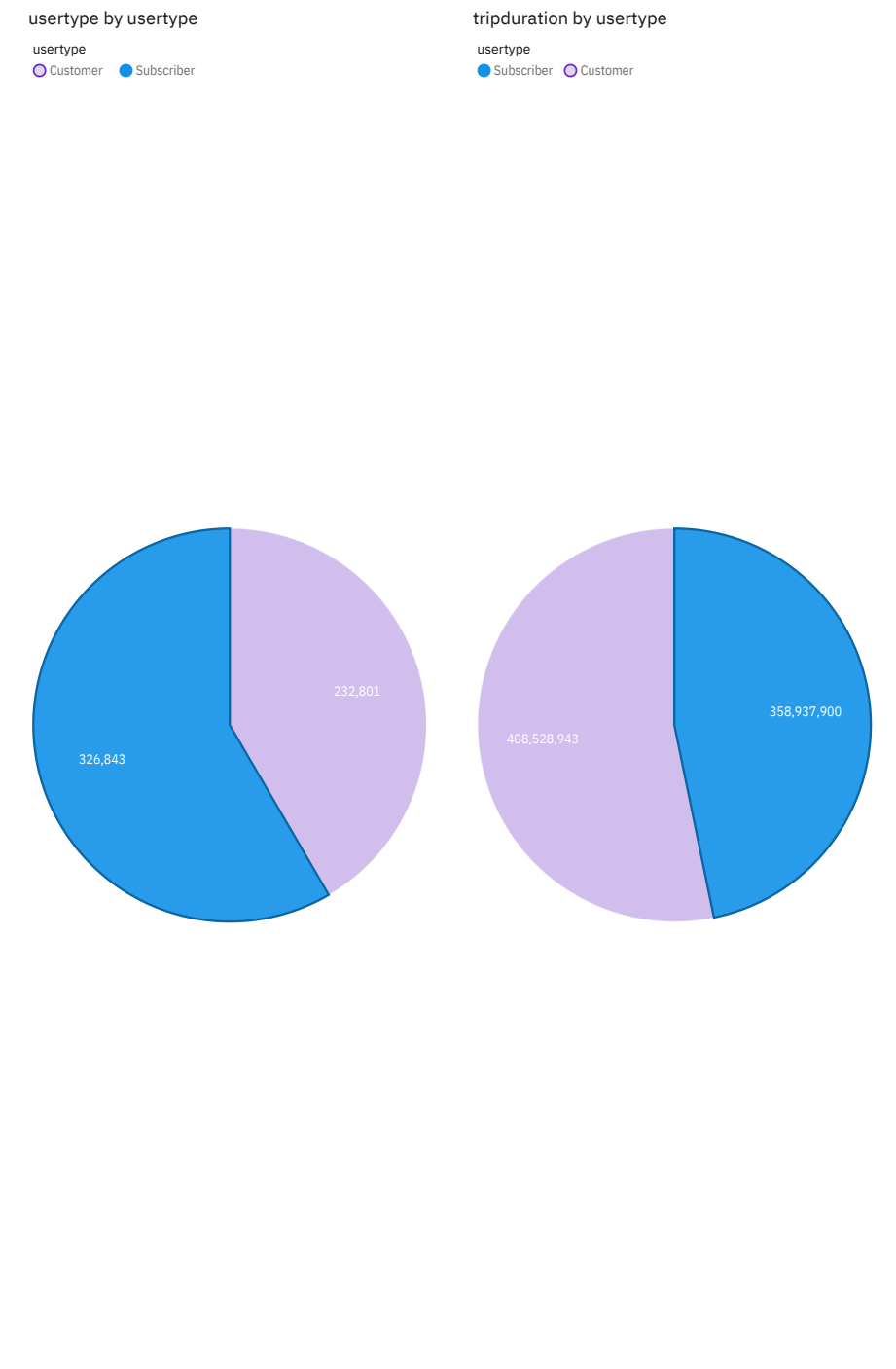
Tab 4


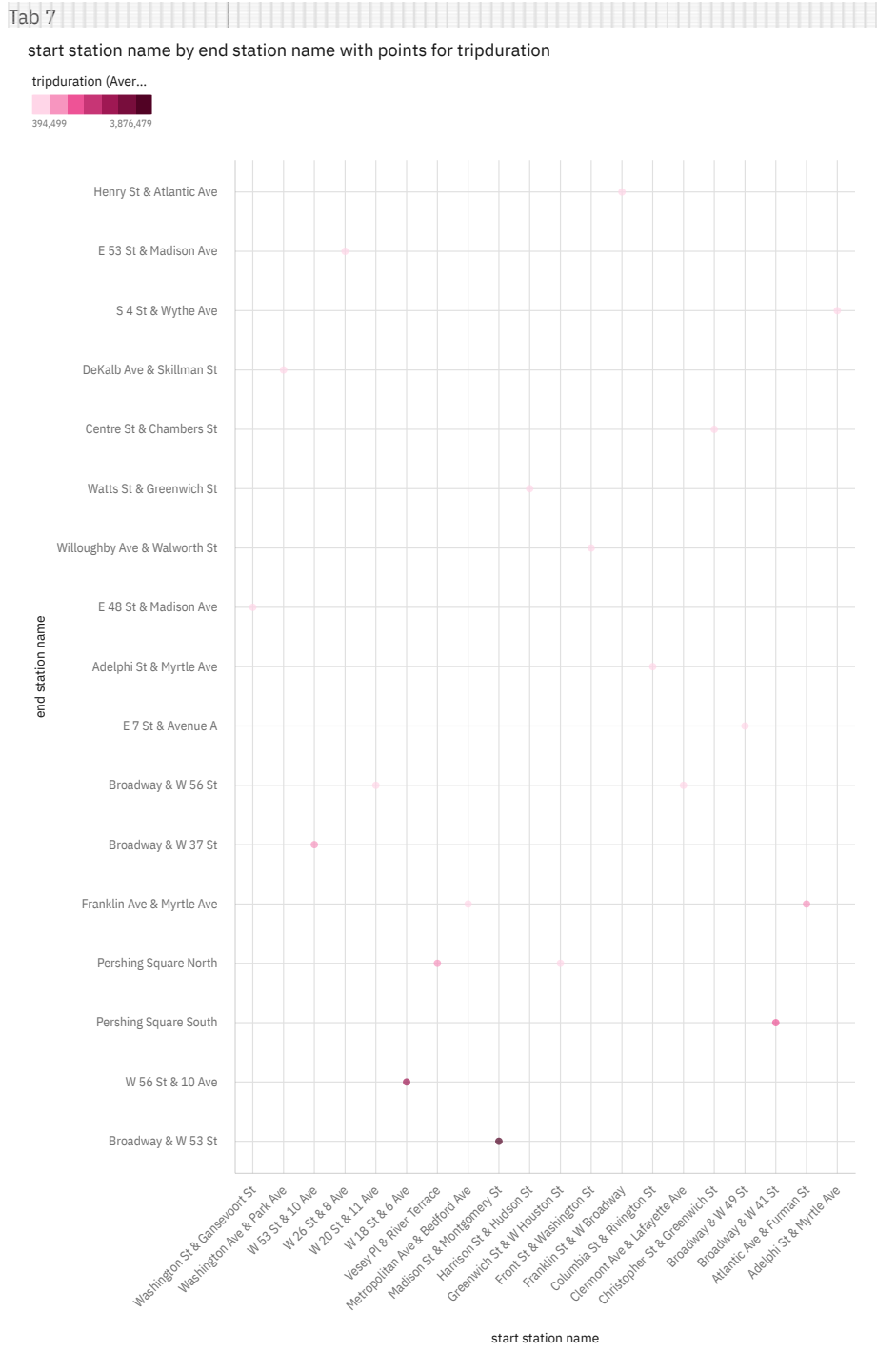


Tab 5




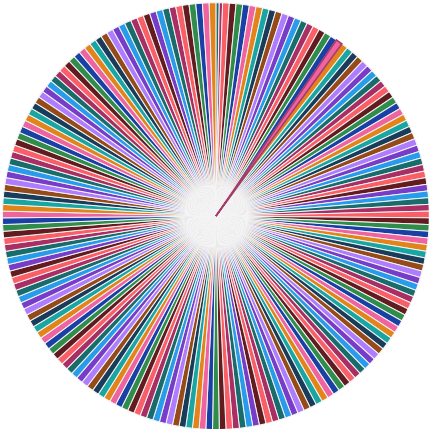
Tab 6




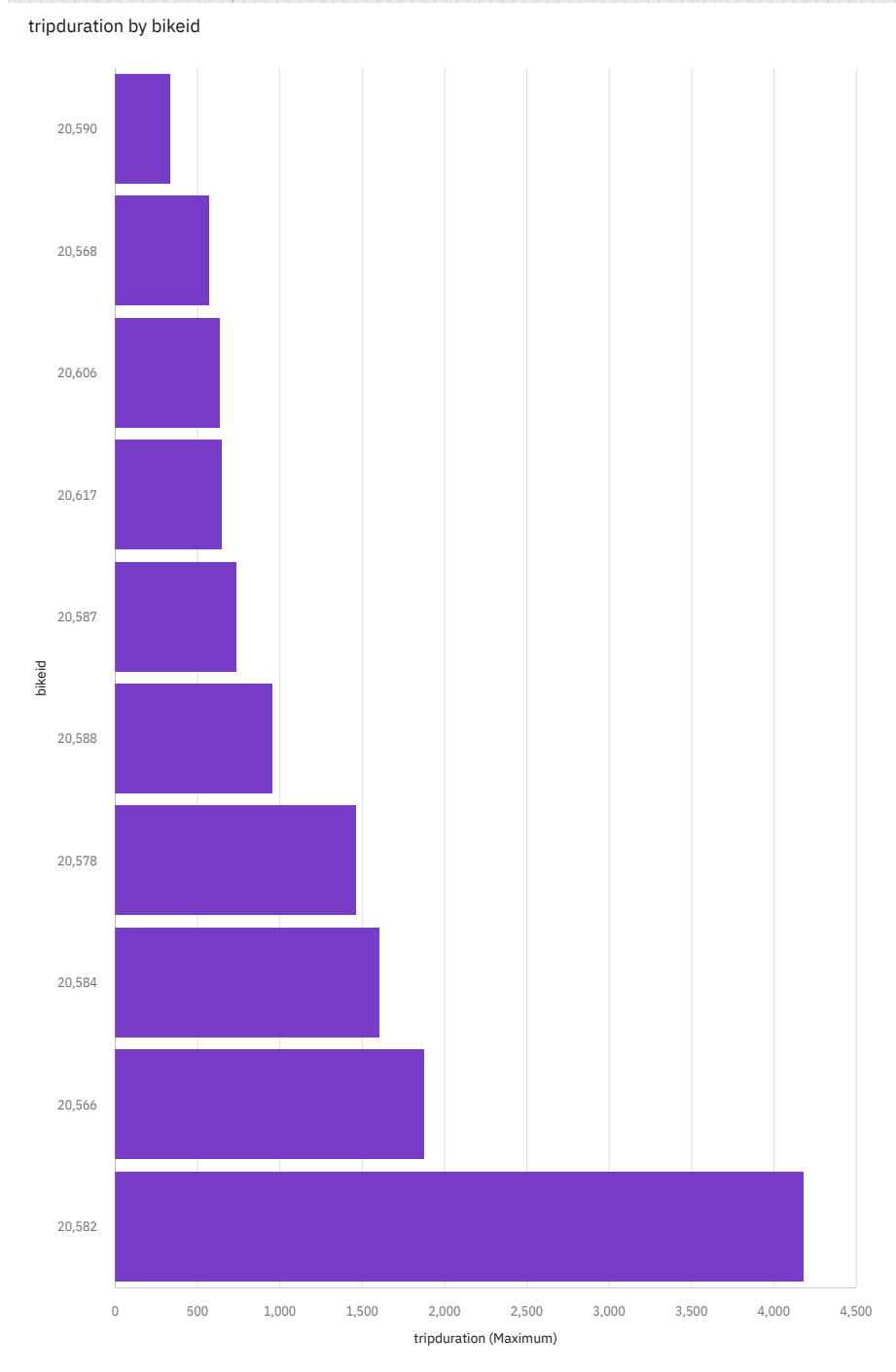


Tab 8

usertype by start station name			usertype by start station name		
start station name			start station name		
<div><div></div>MLSWKiosk</div>	<div><div></div>DeKalb Ave & Skillman St</div>	<div><div></div>Hicks St & Montague St</div>	<div><div></div>DeKalb Ave & S Portland Ave</div>	<div><div></div>E 33 St & 2 Ave</div>	<div><div></div>E 11 St & Broadway</div>
<div><div></div>DeKalb Ave & S Portland Ave</div>	<div><div></div>E 33 St & 2 Ave</div>	<div><div></div>E 20 St & Park Ave</div>	<div><div></div>Fulton St & Grand Ave</div>	<div><div></div>E 19 St & 3 Ave</div>	<div><div></div>Columbia Heights & Cranberry St</div>
<div><div></div>Atlantic Ave & Fort Greene Pl</div>	<div><div></div>Rivington St & Chrystie St</div>	<div><div></div>NYCBS Depot - DEL</div>	<div><div></div>Lexington Ave & E 24 St</div>	<div><div></div>MLSWKiosk</div>	<div><div></div>NYCBS Depot - DEL</div>
<div><div></div>E 11 St & Broadway</div>	<div><div></div>S 5 Pl & S 5 St</div>	<div><div></div>W 20 St & 8 Ave</div>	<div><div></div>Lefferts Pl & Franklin Ave</div>	<div><div></div>E 2 St & 2 Ave</div>	<div><div></div>Howard St & Centre St</div>
<div><div></div>Mercer St & Spring St</div>	<div><div></div>9 Ave & W 45 St</div>	<div><div></div>Centre St & Worth St</div>	<div><div></div>Reade St & Broadway</div>	<div><div></div>Fulton St & Broadway</div>	<div><div></div>W 31 St & 7 Ave</div>
<div><div></div>3 Ave & Schermerhorn St</div>	<div><div></div>Lefferts Pl & Franklin Ave</div>	<div><div></div>E 2 St & 2 Ave</div>	<div><div></div>Atlantic Ave & Fort Greene Pl</div>	<div><div></div>Centre St & Worth St</div>	<div><div></div>3 Ave & Schermerhorn St</div>
<div><div></div>Howard St & Centre St</div>	<div><div></div>MacDougal St & Prince St</div>	<div><div></div>MacDougal St & Prince St</div>	<div><div></div>9 Ave & W 45 St</div>	<div><div></div>Rivington St & Chrystie St</div>	<div><div></div>W 20 St & 8 Ave</div>
<div><div></div>E 19 St & 3 Ave</div>	<div><div></div>Columbia Heights & Cranberry St</div>	<div><div></div>Reade St & Broadway</div>	<div><div></div>1 Ave & W 28 St</div>	<div><div></div>Barclay St & Church St</div>	<div><div></div>Old Slip & Front St</div>
<div><div></div>W 22 St & 8 Ave</div>	<div><div></div>Lexington Ave & E 24 St</div>	<div><div></div>E 12 St & 3 Ave</div>	<div><div></div>E 42 St & 8 Ave</div>	<div><div></div>W 42 St & 8 Ave</div>	<div><div></div>W 15 St & 7 Ave</div>
<div><div></div>Old Slip & Front St</div>	<div><div></div>E 12 St & 3 Ave</div>	<div><div></div>Mercer St & Spring St</div>	<div><div></div>Allen St & Rivington St</div>	<div><div></div>Allen St & Rivington St</div>	<div><div></div>Carlton Ave & Park Ave</div>
<div><div></div>Fulton St & Broadway</div>	<div><div></div>Carlton Ave & Park Ave</div>	<div><div></div>W 42 St & 8 Ave</div>	<div><div></div>E 4 St & 2 Ave</div>	<div><div></div>E 4 St & 2 Ave</div>	<div><div></div>Clinton Ave & Myrtle Ave</div>
<div><div></div>W 15 St & 7 Ave</div>	<div><div></div>Allen St & Rivington St</div>	<div><div></div>W 31 St & 7 Ave</div>	<div><div></div>E 47 St & 2 Ave</div>	<div><div></div>Park Ave & St Edwards St</div>	<div><div></div>Pearl St & Hanover Square</div>
<div><div></div>W 18 St & 6 Ave</div>	<div><div></div>E 6 St & Avenue B</div>	<div><div></div>W 53 St & 10 Ave</div>	<div><div></div>10 Ave & W 28 St</div>	<div><div></div>Washington Pl & 6 Ave</div>	<div><div></div>8 Ave & W 52 St</div>
<div><div></div>E 16 St & 5 Ave</div>	<div><div></div>10 Ave & W 28 St</div>	<div><div></div>Duffield St & Willoughby St</div>	<div><div></div>Lawrence St & Willoughby St</div>	<div><div></div>NYCBS Test</div>	<div><div></div>W 14 St & The High Line</div>
<div><div></div>Stanton St & Chrystie St</div>	<div><div></div>E 4 St & 2 Ave</div>	<div><div></div>Forsyth St & Canal St</div>	<div><div></div>W 43 St & 6 Ave</div>	<div><div></div>Forsyth St & Canal St</div>	<div><div></div>Clinton St & Joralemon St</div>
<div><div></div>Washington Pl & 6 Ave</div>	<div><div></div>Clinton St & Joralemon St</div>	<div><div></div>Clinton St & W 52 St</div>	<div><div></div>Wafayette Ave & Fort Greene Pl</div>	<div><div></div>Leonard St & Church St</div>	<div><div></div>E 16 St & 5 Ave</div>
<div><div></div>Franklin St & W Broadway</div>	<div><div></div>Broadway & W 24 St</div>	<div><div></div>Lawrence St & Willoughby St</div>	<div><div></div>Duffield St & Willoughby St</div>	<div><div></div>Market St & Cherry St</div>	<div><div></div>Shevchenko Pl & E 7 St</div>
<div><div></div>W 14 St & The High Line</div>	<div><div></div>Clinton Ave & Myrtle Ave</div>	<div><div></div>NYCBS Test</div>	<div><div></div>W 20 St & 7 Ave</div>	<div><div></div>W 29 St & 9 Ave</div>	<div><div></div>Clark St & Henry St</div>
<div><div></div>E 47 St & 2 Ave</div>	<div><div></div>Lafayette Ave & Fort Greene Pl</div>	<div><div></div>Park Ave & St Edwards St</div>	<div><div></div>E 6 St & Avenue B</div>	<div><div></div>Broadway & W 36 St</div>	<div><div></div>S 3 St & Bedford Ave</div>
<div><div></div>Leonard St & Church St</div>	<div><div></div>Pearl St & Hanover Square</div>	<div><div></div>Broadway & W 36 St</div>	<div><div></div>Columbia St & Rivington St</div>	<div><div></div>Franklin St & W Broadway</div>	<div><div></div>11 Ave & W 27 St</div>
<div><div></div>Madison St & Clinton St</div>	<div><div></div>Market St & Cherry St</div>	<div><div></div>W 43 St & 6 Ave</div>	<div><div></div>1 Ave & E 44 St</div>	<div><div></div>Carlton Ave & Flushing Ave</div>	<div><div></div>Forsyth St & Broome St</div>
<div><div></div>W 29 St & 9 Ave</div>	<div><div></div>Shevchenko Pl & E 7 St</div>	<div><div></div>8 Ave & W 33 St</div>	<div><div></div>John St & William St</div>	<div><div></div>John St & William St</div>	<div><div></div>MacDougal St & Washington Sq</div>
<div><div></div>W 20 St & 7 Ave</div>	<div><div></div>Forsyth St & Broome St</div>	<div><div></div>S 3 St & Bedford Ave</div>	<div><div></div>Christopher St & Greenwich St</div>	<div><div></div>6 Ave & Broome St</div>	<div><div></div>Laight St & Hudson St</div>
<div><div></div>Clinton St & Grand St</div>	<div><div></div>11 Ave & W 27 St</div>	<div><div></div>1 Ave & E 44 St</div>	<div><div></div>1 Ave & E 44 St</div>	<div><div></div>E 20 St & Park Ave</div>	<div><div></div>8 Ave & W 33 St</div>
<div><div></div>Clark St & Henry St</div>	<div><div></div>Fulton St & Rockwell Pl</div>	<div><div></div>Columbia St & Rivington St</div>	<div><div></div>John St & William St</div>	<div><div></div>Christopher St & Greenwich St</div>	<div><div></div>Elizabeth St & Hester St</div>
<div><div></div>Hudson St & Reade St</div>	<div><div></div>Columbia St & Rivington St</div>	<div><div></div>6 Ave & Broome St</div>	<div><div></div>John St & William St</div>	<div><div></div>W 20 St & Park Ave</div>	<div><div></div>Clinton St & Grand St</div>
<div><div></div>W 33 St & 7 Ave</div>	<div><div></div>E 51 St & 1 Ave</div>	<div><div></div>E 51 St & 1 Ave</div>	<div><div></div>9 Ave & W 18 St</div>	<div><div></div>Fulton St & Rockwell Pl</div>	<div><div></div>Hudson St & Reade St</div>
<div><div></div>MacDougal St & Washington Sq</div>	<div><div></div>W 54 St & 9 Ave</div>	<div><div></div>W 39 St & 9 Ave</div>	<div><div></div>W 54 St & 9 Ave</div>	<div><div></div>Broadway & E 22 St</div>	<div><div></div>9 Ave & W 18 St</div>
<div><div></div>Elizabeth St & Hester St</div>	<div><div></div>Mercer St & Bleecker St S</div>	<div><div></div>9 Ave & W 18 St</div>	<div><div></div>Rivington St & Ridge St</div>	<div><div></div>Atlantic Ave & Furman St</div>	<div><div></div>W 24 St & 7 Ave</div>
<div><div></div>E 39 St & 2 Ave</div>	<div><div></div>Broadway & E 22 St</div>	<div><div></div>W 24 St & 7 Ave</div>	<div><div></div>Pearl St & Anchorage Pl</div>	<div><div></div>Clinton Ave & Flushing Ave</div>	<div><div></div>Atlantic Ave & Furman St</div>
<div><div></div>Atlantic Ave & Furman St</div>	<div><div></div>Caroline St & 6 Ave</div>	<div><div></div>Lexington Ave & E 29 St</div>	<div><div></div>E 40 St & 5 Ave</div>	<div><div></div>Sands St & Navy St</div>	<div><div></div>Avenue D & E 3 St</div>
<div><div></div>Lexington Ave & E 29 St</div>	<div><div></div>E 27 St & 1 Ave</div>	<div><div></div>University Pl & E 14 St</div>			<div><div></div>Washington Pl & Broadway</div>
<div><div></div>Broadway & Battery Pl</div>					<div><div></div>W 39 St & 9 Ave</div>



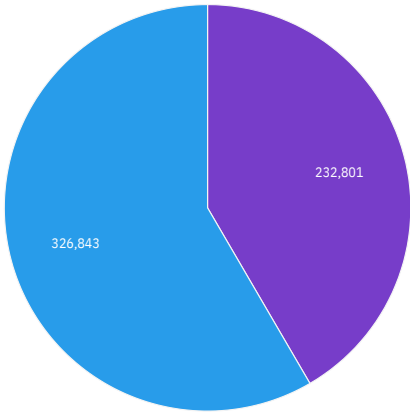
Tab 9



Tab 10

usertype by usertype

usertype
● Customer ● Subscriber



gender by gender and usertype

gender - usertype
● 0 | Customer



gender by usertype and gender

usertype - gender
● Subscriber | 0 ● Subscriber | 2 ● Subscriber | 1

