

Customer Information

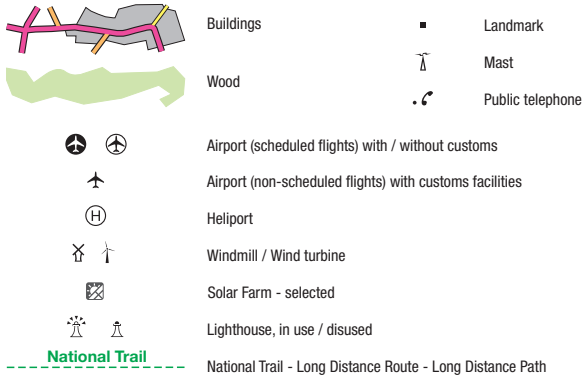
Additional data sourced from third parties, including public sector information licensed under the Open Government Licence v1.0

Ordnance Survey, OS and OS logos are registered trademarks of Ordnance Survey Limited, Britain's mapping agency.

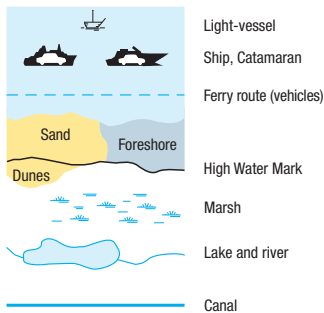
Whilst we have endeavoured to ensure that the information in this product is accurate, we cannot guarantee that it is free from errors and omissions, in particular in relation to information sourced from third parties.

General Information

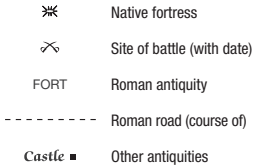
LAND FEATURES



WATER FEATURES



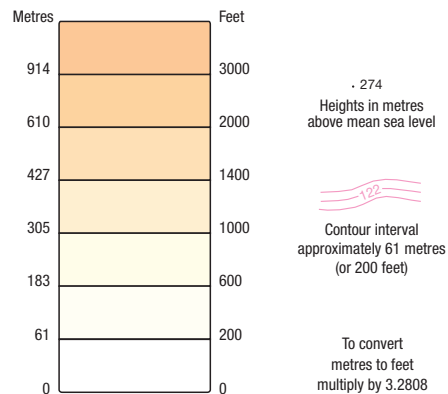
ANTIQUITIES



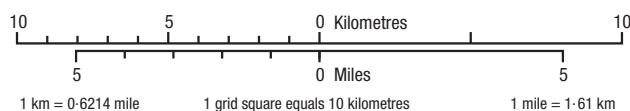
BOUNDARIES



RELIEF



SCALE

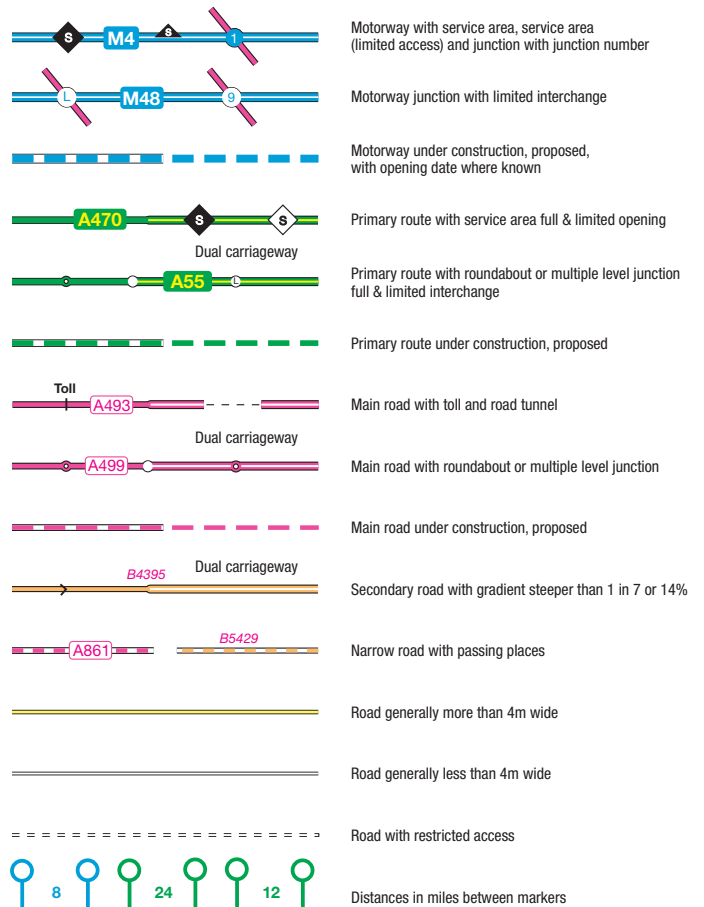


Communications

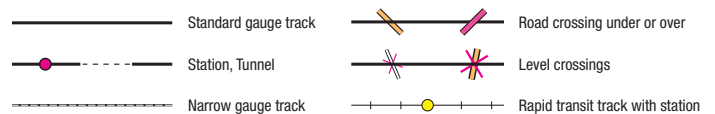
PRIMARY ROUTES

These form a network of recommended through routes which complement the motorway system. Selected places of major traffic importance are known as Primary Route Destinations and are shown on this map thus **OXFORD**.

ROADS



RAILWAYS



Tourist Information

