
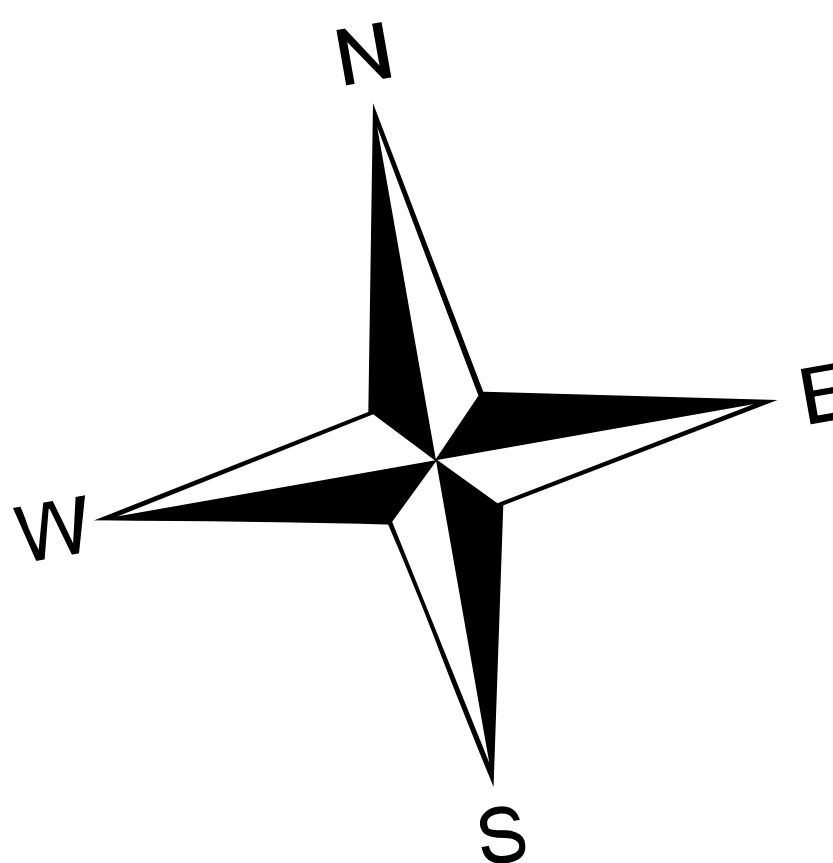


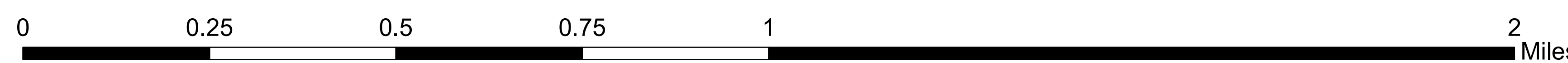
TOWN OF SALINA

Onondaga County, NY



Zoning Designations

- R-1
- R-1A
- R-2
- R-3
- R-4
- R-O
- C-1
- C-2
- C-3
- O-1
- O-2
- OL-2
- I-1
- Village of Liverpool
- OL-1



NOTES

This map is to be used for informational purposes only. For any specific distances or dimensions, a Certified survey should be obtained.

I, the undersigned Clerk of the Town of Salina, do hereby certify the above entitled Zoning Map of the Town of Salina is a part of the "Zoning Ordinance of the Town of Salina" as amended by the amendment duly enacted on July 7, 1969 and amended May 27, 1997, and that said Zoning Ordinance was duly published and posted as required by law and that said Zoning Map being a part thereof was duly posted and that the same are all in force and effect as of the date hereof.

Date _____ By _____
Updated to the February 13, 2017 Town Board Meeting

