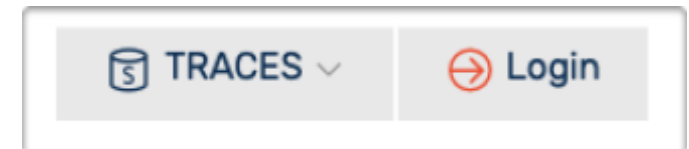


EO-RDF data cubes

To access the EO-RDF data cubes
access the following URL: <http://steamerlod.imag.fr> and
connect to the TRACES repository

Choose the TRACES repository



GraphDB

Import

Explore

SPARQL

Setup

Help

TRACES

Login

Welcome to GraphDB

GraphDB is a graph database compliant with RDF and SPARQL specifications. It supports open APIs based on R2F4J (ex-Sesame) project and enables fast publishing of linked data on the web. The Workbench is used for searching, exploring and managing GraphDB semantic repositories. This quick tutorial will guide you through the basics:

- (1) Create a repository
- (2) Load a sample dataset
- (3) Run a SPARQL query

You can always come back to this tutorial by pressing the GraphDB icon in the top left corner.

OK, continue

No, thanks

1

2

3

4

5

View resource

Search RDF resources...

Text Visual

Active repository

Local

TRACES

total statements

12,126,669

9,692,421 explicit

2,434,248 inferred

1.25 expansion ratio

Import RDF data

Import tabular data with OntoRefine






Export RDF data

Saved SPARQL queries

Add statements PREFIX dc: <http://purl.org/dc/elements/1.1/> INSERT DATA { GRAPH <http://example> {	Canton Neuchatel changes PREFIX rdf: <http://www.w3.org/1999/02/22-rdf-syntax-ns#> PREFIX tschanges: <http://
Canton Neuchatel changes Fusion PREFIX rdf: <http://www.w3.org/1999/02/22-rdf-syntax-ns#> PREFIX tschanges: <http://	Clear graph CLEAR GRAPH <http://example>
ES6_sub_changes PREFIX rdf: <http://www.w3.org/1999/02/22-rdf-syntax-ns#> PREFIX tschanges: <http://	EssaiQuery PREFIX ranks: <http://www.ontotext.com/owlia/rdfranks#> CONSTRUCT { # The triples that
Neuchatel multi-level graph PREFIX rdf: <http://www.w3.org/1999/02/22-rdf-syntax-ns#> PREFIX tschanges: <http://	Recherche par intitulé PREFIX eclatsonto: <http://purl.org/fr/eclats/ontology#> PREFIX exif: <http://www.w3.

TRACES PROJECT

Select the SPARQL component to write or paste the queries from our Repository: <https://shorturl.at/EpKXm>

-  Import
-  Explore
-  SPARQL
-  Setup
-  Help

Active repository

Local



TRACES



total statements

12,126,693

9,692,445 explicit

2,434,248 inferred

1.25 expansion ratio

Import RDF data

Import tabular data with OntoRefine

Export RDF data

[http://steamerlod.imag.fr/sparql?name=&infer=true&sameAs=true&query=PREFIX+rdf%3A+%3Chttp%3A%2F%2Fwww.w3.org%2F1999%2F02%2F22-rdf-syntax-ns%23%3E%0APREFIX+qb%3A+%3Chttp%3A%2F%2Fpurl.org%2Flinked-data%2Fcube%23%3E%0APREFIX+traces-qb%3A+%3Chttp%3A%2F%2Fpurl.org%2Fnet%2Ftraces%2Fdataset%2Fqb%2F%3E%0APREFIX+traces-geo%3A+%3Chttp%3A%2F%2Fpurl.org%2Fnet%2Ftraces%2Fdataset%2Fgeo%2F%3E%0APREFIX+sett%3A+%3Chttp%3A%2F%2Fpurl.org%2Fnet%2Fsett%23%3E%0APREFIX+tsn%3A+%3Chttp%3A%2F%2Fpurl.org%2Fnet%2Ftsn%23%3E%0APREFIX+owl%3A+%3Chttp%3A%2F%2Fwww.w3.org%2F2002%2F07%2Fowl%23%3E%0APREFIX+igeo%3A+%3Chttp%3A%2F%2Frdfrdf.insee.fr%2Fdef%2Fgeo%23%3E%0APREFIX+idemo%3A+%3Chttp%3A%2F%2Frdfrdf.insee.fr%2Fdef%2Fdemo%23%3E%0A%0ASELECT+DISTINCT+%3Fname+%3Fcode+%3Fcountry+%3Fpopulation+%0AWHERE+%7B%0A++%3Fobs+rdf%3Atype+qb%3AObservation+%3B%0A++++++traces-qb%3AdimensionArea+%3Farea+.%0A++%3Farea+sett%3AstudyArea+traces-geo%3AGrandGeneve+%3B%0A++++++tsn%3AhasName+%3Fname+%3B%0A++++++tsn%3AhasIdentifier+%3Fcode+%3B%0A++++++sett%3Acountry+%3Fcountry+%3B%0A++++++owl%3AsameAs+%3FofficialOntology+.%0A++++%0A++FILTER+\(%3Fcountry+%3D+traces-geo%3AFrance\)%0A++FILTER+\(!STRSTARTS\(STR\(%3FofficialOntology\)%2C+%22http%3A%2F%2Fpurl.org%2Fsteamer%2Fadminexpress%2F%22\)\)%0A++SERVICE+%3Chttps%3A%2F%2Frdfrdf.insee.fr%2Fsparql%3E+%7B%0A++++%3FofficialOntology+idemo%3Apopulation+%3Fpop+.%0A++++%3Fpop+idemo%3ApopulationTotale+%3Fpopulation+%3B%0A++++++idemo%3Adate+%3Fdate+.%0A++++FILTER+\(year\(%3Fdate\)+%3D+2016\)%0A++%7D%0A%7D%0AORDER+BY+%3Fname%0A](http://steamerlod.imag.fr/sparql?name=&infer=true&sameAs=true&query=PREFIX+rdf%3A+%3Chttp%3A%2F%2Fwww.w3.org%2F1999%2F02%2F22-rdf-syntax-ns%23%3E%0APREFIX+qb%3A+%3Chttp%3A%2F%2Fpurl.org%2Flinked-data%2Fcube%23%3E%0APREFIX+traces-qb%3A+%3Chttp%3A%2F%2Fpurl.org%2Fnet%2Ftraces%2Fdataset%2Fqb%2F%3E%0APREFIX+traces-geo%3A+%3Chttp%3A%2F%2Fpurl.org%2Fnet%2Ftraces%2Fdataset%2Fgeo%2F%3E%0APREFIX+sett%3A+%3Chttp%3A%2F%2Fpurl.org%2Fnet%2Fsett%23%3E%0APREFIX+tsn%3A+%3Chttp%3A%2F%2Fpurl.org%2Fnet%2Ftsn%23%3E%0APREFIX+owl%3A+%3Chttp%3A%2F%2Fwww.w3.org%2F2002%2F07%2Fowl%23%3E%0APREFIX+igeo%3A+%3Chttp%3A%2F%2Frdfrdf.insee.fr%2Fdef%2Fgeo%23%3E%0APREFIX+idemo%3A+%3Chttp%3A%2F%2Frdfrdf.insee.fr%2Fdef%2Fdemo%23%3E%0A%0ASELECT+DISTINCT+%3Fname+%3Fcode+%3Fcountry+%3Fpopulation+%0AWHERE+%7B%0A++%3Fobs+rdf%3Atype+qb%3AObservation+%3B%0A++++++traces-qb%3AdimensionArea+%3Farea+.%0A++%3Farea+sett%3AstudyArea+traces-geo%3AGrandGeneve+%3B%0A++++++tsn%3AhasName+%3Fname+%3B%0A++++++tsn%3AhasIdentifier+%3Fcode+%3B%0A++++++sett%3Acountry+%3Fcountry+%3B%0A++++++owl%3AsameAs+%3FofficialOntology+.%0A++++%0A++FILTER+(%3Fcountry+%3D+traces-geo%3AFrance)%0A++FILTER+(!STRSTARTS(STR(%3FofficialOntology)%2C+%22http%3A%2F%2Fpurl.org%2Fsteamer%2Fadminexpress%2F%22))%0A++SERVICE+%3Chttps%3A%2F%2Frdfrdf.insee.fr%2Fsparql%3E+%7B%0A++++%3FofficialOntology+idemo%3Apopulation+%3Fpop+.%0A++++%3Fpop+idemo%3ApopulationTotale+%3Fpopulation+%3B%0A++++++idemo%3Adate+%3Fdate+.%0A++++FILTER+(year(%3Fdate)+%3D+2016)%0A++%7D%0A%7D%0AORDER+BY+%3Fname%0A)

TRACES PROJECT

AVAILABLE PRE-DEFINED SPARQL/GeoSPARQL QUERIES

Description

The user can access the GraphDB GUI via the **Interface URLs** to directly run pre-defined SPARQL queries. Additionally, query results in .srx files can be retrieved using the **Output URLs**.

Component queries:

1. Query to obtain Data Structure Definitions

INTERFACE URL:

<http://steamerlod.imag.fr/sparql?name=qb%3ADataStructureDefinition&infer=true&sameAs=false&query=PREFIX+rdf%3A+%3Chttp%3A%2F%2Fwww.w3.org%2F1999%2F02%2F22-rdf-syntax-ns%23%3E%0APREFIX+qb%3A+%3Chttp%3A%2F%2Fpurl.org%2Flinked-data%2Fcube%23%3E%0AP>

[http://steamerlod.imag.fr/sparql?name=&infer=true&sameAs=true&query=PREFIX+rdf%3A+%3Chttp%3A%2F%2Fwww.w3.org%2F1999%2F02%2F2-2-rdf-syntax-ns%23%3E%0APREFIX+qb%3A+%3Chttp%3A%2F%2Fpurl.org%2Flinked-data%2Fcube%23%3E%0APREFIX+traces-qb%3A+%3Chttp%3A%2F%2Fpurl.org%2Fnet%2Ftraces%2Fdataset%2Fqb%2F%3E%0APREFIX+traces-geo%3A+%3Chttp%3A%2F%2Fpurl.org%2Fnet%2Ftraces%2Fdataset%2Fgeo%2F%3E%0APREFIX+sett%3A+%3Chttp%3A%2F%2Fpurl.org%2Fnet%2Fsett%23%3E%0APREFIX+tsn%3A+%3Chttp%3A%2F%2Fpurl.org%2Fnet%2Ftsn%23%3E%0APREFIX+owl%3A+%3Chttp%3A%2F%2Fwww.w3.org%2F2002%2F07%2Fowl%23%3E%0APREFIX+igeo%3A+%3Chttp%3A%2F%2Frd.f.insee.fr%2Fdef%2Fgeo%23%3E%0APREFIX+idemo%3A+%3Chttp%3A%2F%2Frd.f.insee.fr%2Fdef%2Fdemo%23%3E%0A%0ASELECT+DISTINCT+%3Fname+%3Fcode+%3Fcountry+%3Fpopulation+%0AWHERE+%7B%0A++%3Fobs+rdf%3Atype+qb%3AObservation+%3B%0A++++++traces-qb%3AdimensionArea+%3Farea+.%0A++%3Farea+sett%3AstudyArea+traces-geo%3AGrandGeneve+%3B%0A++++++tsn%3AhasName+%3Fname+%3B%0A++++++tsn%3AhasIdentifier+%3Fcode+%3B%0A++++++sett%3Acountry+%3Fcountry+%3B%0A++++++owl%3AsameAs+%3FofficialOntology+.%0A++++%0A++FILTER+\(%3Fcountry+%3D+traces-geo%3AFrance\)%0A++FILTER+\(!STRSTARTS\(STR\(%3FofficialOntology\)\)%2C+%22http%3A%2F%2Fpurl.org%2Fsteamer%2Fadminexpress%2F%22\)\)%0A++SERVICE+%3Chttps%3A%2F%2Frd.f.insee.fr%2Fsparql%3E+%7B%0A++++%3FofficialOntology+idemo%3Apopulation+%3Fpop+.%0A++++%3Fpop+idemo%3ApopulationTotale+%3Fpopulation+%3B%0A++++++idemo%3Adate+%3Fdate+.%0A++++FILTER+\(year\(%3Fdate\)+%3D+2016\)%0A++%7D%0A%7D%0AORDER+BY+%3FnPREFIX+traces-qb%3A+%3Chttp%3A%2F%2Fpurl.org%2Fnet%2Ftraces%2Fdataset%2Fqb%2F%3E%0A%0Aselect+*+%0A%7B%0A++++%3Fdsda+qb%3ADataStructureDefinition+.%0A++++%0A%7D%0A%0A](http://steamerlod.imag.fr/sparql?name=&infer=true&sameAs=true&query=PREFIX+rdf%3A+%3Chttp%3A%2F%2Fwww.w3.org%2F1999%2F02%2F2-2-rdf-syntax-ns%23%3E%0APREFIX+qb%3A+%3Chttp%3A%2F%2Fpurl.org%2Flinked-data%2Fcube%23%3E%0APREFIX+traces-qb%3A+%3Chttp%3A%2F%2Fpurl.org%2Fnet%2Ftraces%2Fdataset%2Fqb%2F%3E%0APREFIX+traces-geo%3A+%3Chttp%3A%2F%2Fpurl.org%2Fnet%2Ftraces%2Fdataset%2Fgeo%2F%3E%0APREFIX+sett%3A+%3Chttp%3A%2F%2Fpurl.org%2Fnet%2Fsett%23%3E%0APREFIX+tsn%3A+%3Chttp%3A%2F%2Fpurl.org%2Fnet%2Ftsn%23%3E%0APREFIX+owl%3A+%3Chttp%3A%2F%2Fwww.w3.org%2F2002%2F07%2Fowl%23%3E%0APREFIX+igeo%3A+%3Chttp%3A%2F%2Frd.f.insee.fr%2Fdef%2Fgeo%23%3E%0APREFIX+idemo%3A+%3Chttp%3A%2F%2Frd.f.insee.fr%2Fdef%2Fdemo%23%3E%0A%0ASELECT+DISTINCT+%3Fname+%3Fcode+%3Fcountry+%3Fpopulation+%0AWHERE+%7B%0A++%3Fobs+rdf%3Atype+qb%3AObservation+%3B%0A++++++traces-qb%3AdimensionArea+%3Farea+.%0A++%3Farea+sett%3AstudyArea+traces-geo%3AGrandGeneve+%3B%0A++++++tsn%3AhasName+%3Fname+%3B%0A++++++tsn%3AhasIdentifier+%3Fcode+%3B%0A++++++sett%3Acountry+%3Fcountry+%3B%0A++++++owl%3AsameAs+%3FofficialOntology+.%0A++++%0A++FILTER+(%3Fcountry+%3D+traces-geo%3AFrance)%0A++FILTER+(!STRSTARTS(STR(%3FofficialOntology))%2C+%22http%3A%2F%2Fpurl.org%2Fsteamer%2Fadminexpress%2F%22))%0A++SERVICE+%3Chttps%3A%2F%2Frd.f.insee.fr%2Fsparql%3E+%7B%0A++++%3FofficialOntology+idemo%3Apopulation+%3Fpop+.%0A++++%3Fpop+idemo%3ApopulationTotale+%3Fpopulation+%3B%0A++++++idemo%3Adate+%3Fdate+.%0A++++FILTER+(year(%3Fdate)+%3D+2016)%0A++%7D%0A%7D%0AORDER+BY+%3FnPREFIX+traces-qb%3A+%3Chttp%3A%2F%2Fpurl.org%2Fnet%2Ftraces%2Fdataset%2Fqb%2F%3E%0A%0Aselect+*+%0A%7B%0A++++%3Fdsda+qb%3ADataStructureDefinition+.%0A++++%0A%7D%0A%0A)

OUTPUT URL:

<http://steamerlod.imag.fr/repositories/TRACES?query=>

2. Query to obtain attribute component

INTERFACE URL:

[http://steamerlod.imag.fr/spargl/?name=&infer=true&sameAs=true&query=PREFIX+qb%3A+%3Chttp%3A%2F%2Fpurl.org%2Flinked-data%2Fcube%23%3E%0APREFIX+sdmx-attribute%3A+%3Chttp%3A%2F%2Fpurl.org%2Flinked-data%2Fsdmx%2F2009%2Fattribute%23%3E%0APREFIX+rdf%3A+%3Chttp%3A%2F%2Fwww.w3.org%2F1999%2F02%2F22-rdf-syntax-ns%23%3E%0A%0A%0Aselect++DISTINCT++%3Fattribute++%3FcomponentLevel++%7B%0A++++%3Fmeasure+a+qb%3AMeasureProperty+. %0A++++%3Flevel+sdmx-attribute%3AunitMeasure++%3Fattribute+. %0A++++%3Flevel+rdf%3Atype+%3FcomponentLevel+. %0A++++%0A++++FILTER+\(%3FcomponentLevel+!%3D+rdf%3AProperty\)%0A%7D](http://steamerlod.imag.fr/spargl/?name=&infer=true&sameAs=true&query=PREFIX+qb%3A+%3Chttp%3A%2F%2Fpurl.org%2Flinked-data%2Fcube%23%3E%0APREFIX+sdmx-attribute%3A+%3Chttp%3A%2F%2Fpurl.org%2Flinked-data%2Fsdmx%2F2009%2Fattribute%23%3E%0APREFIX+rdf%3A+%3Chttp%3A%2F%2Fwww.w3.org%2F1999%2F02%2F22-rdf-syntax-ns%23%3E%0A%0A%0Aselect++DISTINCT++%3Fattribute++%3FcomponentLevel++%7B%0A++++%3Fmeasure+a+qb%3AMeasureProperty+. %0A++++%3Flevel+sdmx-attribute%3AunitMeasure++%3Fattribute+. %0A++++%3Flevel+rdf%3Atype+%3FcomponentLevel+. %0A++++%0A++++FILTER+(%3FcomponentLevel+!%3D+rdf%3AProperty)%0A%7D)

[http://steamerlod.imag.fr/sparql?name=&infer=true&sameAs=true&query=PREFIX%3A%3Chttp%3A%2F%2Fwww.w3.org%2F1999%2F02%2F22-rdf-syntax-ns%23%3E%0APREFIX+qb%3A%3Chttp%3A%2F%2Fpurl.org%2Flinked-data%2Fcube%23%3E%0APREFIX+traces-qb%3A%3Chttp%3A%2F%2Fpurl.org%2Fnet%2Ftraces%2Fdataset%2Fqb%2F%3E%0APREFIX+traces-geo%3A%3Chttp%3A%2F%2Fpurl.org%2Fnet%2Ftraces%2Fdataset%2Fgeo%2F%3E%0APREFIX+sett%3A%3Chttp%3A%2F%2Fpurl.org%2Fnet%2Fsett%23%3E%0APREFIX+tsn%3A%3Chttp%3A%2F%2Fpurl.org%2Fnet%2Ftsn%23%3E%0APREFIX+owl%3A%3Chttp%3A%2F%2Fwww.w3.org%2F2002%2F07%2Fowl%23%3E%0APREFIX+igeo%3A%3Chttp%3A%2F%2Frdfrdf.insee.fr%2Fdef%2Fgeo%23%3E%0APREFIX+idemo%3A%3Chttp%3A%2F%2Frdfrdf.insee.fr%2Fdef%2Fdemo%23%3E%0A%0ASELECT+DISTINCT+%3Fname+%3Fcode+%3Fcountry+%3Fpopulation+%0AWHERE+%7B%0A++%3Fobs+rdfrdf:type+qb%3AObservation+%3B%0A++++++traces-qb%3AdimensionArea+%3Farea+.%0A++%3Farea+sett%3AstudyArea+traces-geo%3AGrandGeneve+%3B%0A++++++tsn%3AhasName+%3Fname+%3B%0A++++++tsn%3AhasIdentifier+%3Fcode+%3B%0A++++++sett%3Acountry+%3Fcountry+%3B%0A++++++owl%3AsameAs+%3FofficialOntology+.%0A++++%0A++FILTER+\(%3Fcountry+%3D+traces-geo%3AFrance\)%0A++FILTER+\(!STRSTARTS\(STR\(%3FofficialOntology\)%2C+%22http%3A%2F%2Fpurl.org%2Fsteamer%2Fadminexpress%2F%22\)\)%0A++SERVICE+%3Chttps%3A%2F%2Frdfrdf.insee.fr%2Fsparql%3E+%7B%0A++++%3FofficialOntology+idemo%3Apopulation+%3Fpop+.%0A++++%3Fpop+idemo%3ApopulationTotale+%3Fpopulation+%3B%0A++++++idemo%3Adate+%3Fdate+.%0A++++FILTER+\(year\(%3Fdate\)+%3D+2016\)%0A++%7D%0A%7D%0AORDER+BY+%3Fname%0A%0A](http://steamerlod.imag.fr/sparql?name=&infer=true&sameAs=true&query=PREFIX%3A%3Chttp%3A%2F%2Fwww.w3.org%2F1999%2F02%2F22-rdf-syntax-ns%23%3E%0APREFIX+qb%3A%3Chttp%3A%2F%2Fpurl.org%2Flinked-data%2Fcube%23%3E%0APREFIX+traces-qb%3A%3Chttp%3A%2F%2Fpurl.org%2Fnet%2Ftraces%2Fdataset%2Fqb%2F%3E%0APREFIX+traces-geo%3A%3Chttp%3A%2F%2Fpurl.org%2Fnet%2Ftraces%2Fdataset%2Fgeo%2F%3E%0APREFIX+sett%3A%3Chttp%3A%2F%2Fpurl.org%2Fnet%2Fsett%23%3E%0APREFIX+tsn%3A%3Chttp%3A%2F%2Fpurl.org%2Fnet%2Ftsn%23%3E%0APREFIX+owl%3A%3Chttp%3A%2F%2Fwww.w3.org%2F2002%2F07%2Fowl%23%3E%0APREFIX+igeo%3A%3Chttp%3A%2F%2Frdfrdf.insee.fr%2Fdef%2Fgeo%23%3E%0APREFIX+idemo%3A%3Chttp%3A%2F%2Frdfrdf.insee.fr%2Fdef%2Fdemo%23%3E%0A%0ASELECT+DISTINCT+%3Fname+%3Fcode+%3Fcountry+%3Fpopulation+%0AWHERE+%7B%0A++%3Fobs+rdfrdf:type+qb%3AObservation+%3B%0A++++++traces-qb%3AdimensionArea+%3Farea+.%0A++%3Farea+sett%3AstudyArea+traces-geo%3AGrandGeneve+%3B%0A++++++tsn%3AhasName+%3Fname+%3B%0A++++++tsn%3AhasIdentifier+%3Fcode+%3B%0A++++++sett%3Acountry+%3Fcountry+%3B%0A++++++owl%3AsameAs+%3FofficialOntology+.%0A++++%0A++FILTER+(%3Fcountry+%3D+traces-geo%3AFrance)%0A++FILTER+(!STRSTARTS(STR(%3FofficialOntology)%2C+%22http%3A%2F%2Fpurl.org%2Fsteamer%2Fadminexpress%2F%22))%0A++SERVICE+%3Chttps%3A%2F%2Frdfrdf.insee.fr%2Fsparql%3E+%7B%0A++++%3FofficialOntology+idemo%3Apopulation+%3Fpop+.%0A++++%3Fpop+idemo%3ApopulationTotale+%3Fpopulation+%3B%0A++++++idemo%3Adate+%3Fdate+.%0A++++FILTER+(year(%3Fdate)+%3D+2016)%0A++%7D%0A%7D%0AORDER+BY+%3Fname%0A%0A)

OUTPUT URL:

<http://steamerlod.imag.fr/repositories/TRACES?query=>

3. Query to obtain CLC dataset Information

INTERFACE URL:

[http://steamerlod.imag.fr/sparql?name=&infer=true&sameAs=true&query=PREFIX%3A%3Chttp%3A%2F%2Fwww.w3.org%2F1999%2F02%2F22-rdf-syntax-ns%23%3E%0APREFIX+qb%3A%3Chttp%3A%2F%2Fpurl.org%2Flinked-data%2Fcube%23%3E%0APREFIX+traces-qb%3A%3Chttp%3A%2F%2Fpurl.org%2Fnet%2Ftraces%2Fdataset%2Fqb%2F%3E%0A%0Aselect+%3Fproperty+%3Fmetadata+%7B%0A++++%3Fdataset+a+qb%3ADataset+.%0A++++%3Fdataset+%3Fproperty+%3Fmetadata+.%0A++++FILTER+\(%3Fdataset+%3D+traces-qb%3ACLCLC-dataset\)+%23+Replace+CLC+by+Seasonal-LIS+or+Seasonal-LST%0A%7D%0A%0A](http://steamerlod.imag.fr/sparql?name=&infer=true&sameAs=true&query=PREFIX%3A%3Chttp%3A%2F%2Fwww.w3.org%2F1999%2F02%2F22-rdf-syntax-ns%23%3E%0APREFIX+qb%3A%3Chttp%3A%2F%2Fpurl.org%2Flinked-data%2Fcube%23%3E%0APREFIX+traces-qb%3A%3Chttp%3A%2F%2Fpurl.org%2Fnet%2Ftraces%2Fdataset%2Fqb%2F%3E%0A%0Aselect+%3Fproperty+%3Fmetadata+%7B%0A++++%3Fdataset+a+qb%3ADataset+.%0A++++%3Fdataset+%3Fproperty+%3Fmetadata+.%0A++++FILTER+(%3Fdataset+%3D+traces-qb%3ACLCLC-dataset)+%23+Replace+CLC+by+Seasonal-LIS+or+Seasonal-LST%0A%7D%0A%0A)

OUTPUT URL:

<http://steamerlod.imag.fr/repositories/TRACES?query=>

http://steamerlod.imag.fr/sparql?name=&infer=true&sameAs=true&query=PREFIX+rdf%3A+%3Chttp%3A%2F%2Fwww.w3.org%2F1999%2F02%2F22-rdf-syntax-ns%23%3E%0APREFIX+qb%3A+%3Chttp%3A%2F%2Fpurl.org%2Flinked-data%2Fcube%23%3E%0APREFIX+traces-qb%3A+%3Chttp%3A%2F%2Fpurl.org%2Fnet%2Ftraces%2Fdataset%2Fqb%2F%3E%0APREFIX+traces-geo%3A+%3Chttp%3A%2F%2Fpurl.org%2Fnet%2Ftraces%2Fdataset%2Fgeo%2F%3E%0APREFIX+sett%3A+%3Chttp%3A%2F%2Fpurl.org%2Fnet%2Fsett%23%3E%0APREFIX+tsn%3A+%3Chttp%3A%2F%2Fpurl.org%2Fnet%2Ftsn%23%3E%0APREFIX+owl%3A+%3Chttp%3A%2F%2Fwww.w3.org%2F2002%2F07%2Fowl%23%3E%0APREFIX+igeo%3A+%3Chttp%3A%2F%2Frdfrdf.insee.fr%2Fdef%2Fgeo%23%3E%0APREFIX+idemo%3A+%3Chttp%3A%2F%2Frdfrdf.insee.fr%2Fdef%2Fdemo%23%3E%0A%0ASELECT+DISTINCT+%3Fname+%3Fcode+%3Fcountry+%3Fpopulation+%0AWHERE+%7B%0A++%3Fobs+rdf%3Atype+qb%3AObservation+%3B%0A++++++traces-qb%3AdimensionArea+%3Farea+. %0A++%3Farea+sett%3AstudyArea+traces-geo%3AGrandGeneve+%3B%0A++++++tsn%3AhasName+%3Fname+%3B%0A++++++tsn%3AhasIdentifier+%3Fcode+%3B%0A++++++sett%3Acountry+%3Fcountry+%3B%0A++++++owl%3AsameAs+%3FofficialOntology+. %0A++++%0A++FILTER+(%3Fcountry+%3D+traces-geo%3AFrance)%0A++FILTER+(!STRSTARTS(STR(%3FofficialOntology)%2C+%22http%3A%2F%2Fpurl.org%2Fsteamer%2Fadminexpress%2F%22))%0A++SERVICE+%3Chttps%3A%2F%2Frdfrdf.insee.fr%2Fsparql%3E+%7B%0A++++%3FofficialOntology+idemo%3Apopulation+%3Fpop+. %0A++++%3Fpop+idemo%3ApopulationTotale+%3Fpopulation+%3B%0A++++++idemo%3Adate+%3Fdate+. %0A++++FILTER+(year(%3Fdate)+%3D+2016)%0A++%7D%0A%7D%0AORDER+BY+%3Fname%0A

[http://steamerlod.imag.fr/sparql?name=&infer=true&sameAs=true&query=PREFIX+rdf%3A+%3Chttp%3A%2F%2Fwww.w3.org%2F1999%2F02%2F22-rdf-syntax-ns%23%3E%0APREFIX+qb%3A+%3Chttp%3A%2F%2Fpurl.org%2Flinked-data%2Fcube%23%3E%0APREFIX+traces-qb%3A+%3Chttp%3A%2F%2Fpurl.org%2Fnet%2Ftraces%2Fdataset%2Fqb%2F%3E%0APREFIX+traces-geo%3A+%3Chttp%3A%2F%2Fpurl.org%2Fnet%2Ftraces%2Fdataset%2Fgeo%2F%3E%0APREFIX+sett%3A+%3Chttp%3A%2F%2Fpurl.org%2Fnet%2Fsett%23%3E%0APREFIX+tsn%3A+%3Chttp%3A%2F%2Fpurl.org%2Fnet%2Ftsn%23%3E%0APREFIX+owl%3A+%3Chttp%3A%2F%2Fwww.w3.org%2F2002%2F07%2Fowl%23%3E%0APREFIX+igeo%3A+%3Chttp%3A%2F%2Frdfrdf.insee.fr%2Fdef%2Fgeo%23%3E%0APREFIX+idemo%3A+%3Chttp%3A%2F%2Frdfrdf.insee.fr%2Fdef%2Fdemo%23%3E%0A%0ASELECT+DISTINCT+%3Fname+%3Fcode+%3Fcountry+%3Fpopulation+%0AWHERE+%7B%0A+++%3Fobs+rdf%3Atype+qb%3Aobservation+%3B%0A++++++traces-qb%3AdimensionArea+%3Farea+. %0A+++%3Farea+sett%3AstudyArea+traces-geo%3AGrandGeneve+%3B%0A++++++tsn%3AhasName+%3Fname+%3B%0A++++++tsn%3AhasIdentifier+%3Fcode+%3B%0A++++++sett%3Acountry+%3Fcountry+%3B%0A++++++owl%3AsameAs+%3FofficialOntology+. %0A++++%0A++FILTER+\(%3Fcountry+%3D+traces-geo%3AFrance\)%0A++FILTER+\(!STRSTARTS\(STR\(%3FofficialOntology\)%2C+%22http%3A%2F%2Fpurl.org%2Fsteamerlod%2Fadminexpress%2F%22\)\)%0A++SERVICE+%3Chttps%3A%2F%2Frdfrdf.insee.fr%2Fsparql%3E+%7B%0A++++%3FofficialOntology+idemo%3Apopulation+%3Fpop+. %0A++++%3Fpop+idemo%3ApopulationTotale+%3Fpopulation+%3B%0A++++++idemo%3Adate+%3Fdate+. %0A++++FILTER+\(year\(%3Fdate\)+%3D+2016\)%0A++%7D%0A%7D%0AORDER+BY+%3Fname%0A](http://steamerlod.imag.fr/sparql?name=&infer=true&sameAs=true&query=PREFIX+rdf%3A+%3Chttp%3A%2F%2Fwww.w3.org%2F1999%2F02%2F22-rdf-syntax-ns%23%3E%0APREFIX+qb%3A+%3Chttp%3A%2F%2Fpurl.org%2Flinked-data%2Fcube%23%3E%0APREFIX+traces-qb%3A+%3Chttp%3A%2F%2Fpurl.org%2Fnet%2Ftraces%2Fdataset%2Fqb%2F%3E%0APREFIX+traces-geo%3A+%3Chttp%3A%2F%2Fpurl.org%2Fnet%2Ftraces%2Fdataset%2Fgeo%2F%3E%0APREFIX+sett%3A+%3Chttp%3A%2F%2Fpurl.org%2Fnet%2Fsett%23%3E%0APREFIX+tsn%3A+%3Chttp%3A%2F%2Fpurl.org%2Fnet%2Ftsn%23%3E%0APREFIX+owl%3A+%3Chttp%3A%2F%2Fwww.w3.org%2F2002%2F07%2Fowl%23%3E%0APREFIX+igeo%3A+%3Chttp%3A%2F%2Frdfrdf.insee.fr%2Fdef%2Fgeo%23%3E%0APREFIX+idemo%3A+%3Chttp%3A%2F%2Frdfrdf.insee.fr%2Fdef%2Fdemo%23%3E%0A%0ASELECT+DISTINCT+%3Fname+%3Fcode+%3Fcountry+%3Fpopulation+%0AWHERE+%7B%0A+++%3Fobs+rdf%3Atype+qb%3Aobservation+%3B%0A++++++traces-qb%3AdimensionArea+%3Farea+. %0A+++%3Farea+sett%3AstudyArea+traces-geo%3AGrandGeneve+%3B%0A++++++tsn%3AhasName+%3Fname+%3B%0A++++++tsn%3AhasIdentifier+%3Fcode+%3B%0A++++++sett%3Acountry+%3Fcountry+%3B%0A++++++owl%3AsameAs+%3FofficialOntology+. %0A++++%0A++FILTER+(%3Fcountry+%3D+traces-geo%3AFrance)%0A++FILTER+(!STRSTARTS(STR(%3FofficialOntology)%2C+%22http%3A%2F%2Fpurl.org%2Fsteamerlod%2Fadminexpress%2F%22))%0A++SERVICE+%3Chttps%3A%2F%2Frdfrdf.insee.fr%2Fsparql%3E+%7B%0A++++%3FofficialOntology+idemo%3Apopulation+%3Fpop+. %0A++++%3Fpop+idemo%3ApopulationTotale+%3Fpopulation+%3B%0A++++++idemo%3Adate+%3Fdate+. %0A++++FILTER+(year(%3Fdate)+%3D+2016)%0A++%7D%0A%7D%0AORDER+BY+%3Fname%0A)

OLAP-based queries:

1. Query to perform Dice operation

INTERFACE URL:

<http://steamerlod.imag.fr/sparql?name=&infer=true&sameAs=true&query=PREFIX+rdf%3A+%3Chttp%3A%2F%2Fwww.w3.org%2F1999%2F02%2F22-rdf-syntax-ns%23%3E%0APREFIX+qb%3A+%3Chttp%3A%2F%2Fpurl.org%2Flinked-data%2Fcube%23%3E%0APREFIX+traces-qb%3A+%3Chttp%3A%2F%2Fpurl.org%2Fnet%2Ftraces%2Fdataset%2Fqb%2F%3E%0APREFIX+traces-geo%3A+%3Chttp%3A%2F%2Fpurl.org%2Fnet%2Ftraces%2Fdataset%2Fgeo%2F%3E%0APREFIX+traces-codelist%3A+%3Chttp%3A%2F%2Fpurl.org%2Fnet%2Ftraces%2Fdataset%2Ftime%2F%3E%0A%0APREFIX+xsd%3A+%3Chttp%3A%2F%2Fwww.w3.org%2F2001%2FXMLSchema%23%3E%0APREFIX+time%3A+%3Chttp%3A%2F%2Fwww.w3.org%2F2006%2Ftime%23%3E%0APREFIX+sett%3A+%3Chttp%3A%2F%2Fpurl.org%2Fnet%2Fsett%23%3E%0ASELECT+%3Fobs+%3Fmean+%3Fyear+%3Fseason+%0AWHERE+%7B%0A+++%3Fobs+rdf%3Atype+qb%3Aobservation+%3B%0A++++++qb%3AdataSet+traces-qb%3ASeasonal-LIS-dataset+%3B%0A++++++traces-qb%3AdimensionArea+traces-geo%3AFR74013+%3B++%23+Specify+the+value+for+the+Area+dimension%0A++++++traces-qb%3AdimensionIndice+traces-codelist%3ANDGlal+%3B++%23+Specify+the+value+for+the+Indice+dimension%0A++++++traces-qb%3AdimensionTime+%3Ftime+%3B++%23+Specify+the+value+for+the+Time+dimension%0A++++++%0A++++++traces-qb%3AmeasureDataQualityPct+%3FdataQuality+%3B%0A++++++traces-qb%3AmeasureStdUnitless+%3Fstd+%3B%0A++++++traces-qb%3AmeasureMeanUnitless+%3Fmean+. %0A++++%0A+++%3Ftime+ti>

[http://steamerlod.imag.fr/sparql?name=&infer=true&sameAs=true&query=PREFIX+rdf%3A+%3Chttp%3A%2F%2Fwww.w3.org%2F1999%2F02%2F22-rdf-syntax-ns%23%3E%0APREFIX+qb%3A+%3Chttp%3A%2F%2Fpurl.org%2Flinked-data%2Fcube%23%3E%0APREFIX+traces-qb%3A+%3Chttp%3A%2F%2Fpurl.org%2Fnet%2Ftraces%2Fdataset%2Fqb%2F%3E%0APREFIX+traces-geo%3A+%3Chttp%3A%2F%2Fpurl.org%2Fnet%2Ftraces%2Fdataset%2Fgeo%2F%3E%0APREFIX+sett%3A+%3Chttp%3A%2F%2Fpurl.org%2Fnet%2Fsett%23%3E%0APREFIX+tsn%3A+%3Chttp%3A%2F%2Fpurl.org%2Fnet%2Ftsn%23%3E%0APREFIX+owl%3A+%3Chttp%3A%2F%2Fwww.w3.org%2F2002%2F07%2Fowl%23%3E%0APREFIX+igeo%3A+%3Chttp%3A%2F%2Frdfrdf.insee.fr%2Fdef%2Fgeo%23%3E%0APREFIX+idemo%3A+%3Chttp%3A%2F%2Frdfrdf.insee.fr%2Fdef%2Fdemo%23%3E%0A%0ASELECT+DISTINCT+%3Fname+%3Fcode+%3Fcountry+%3Fpopulation+%0AWHERE+%7B%0A++%3Fobs+rdf%3Atype+qb%3AObservation+%3B%0A++++++traces-qb%3AdimensionArea+%3Farea+.%0A++%3Farea+sett%3AstudyArea+traces-geo%3AGrandGeneve+%3B%0A++++++tsn%3AhasName+%3Fname+%3B%0A++++++tsn%3AhasIdentifier+%3Fcode+%3B%0A++++++sett%3Acountry+%3Fcountry+%3B%0A++++++owl%3AsameAs+%3FofficialOntology+.%0A++++%0A++FILTER+\(%3Fcountry+%3D+traces-geo%3AFrance\)%0A++FILTER+\(!STRSTARTS\(STR\(%3FofficialOntology\)%2C+%22http%3A%2F%2Fpurl.org%2Fsteamer%2Fadminexpress%2F%22\)\)%0A++SERVICE+%3Chttps%3A%2F%2Frdfrdf.insee.fr%2Fsparql%3E+%7B%0A++++%3FofficialOntology+idemo%3Apopulation+%3Fpop+.%0A++++%3Fpop+idemo%3ApopulationTotale+%3Fpopulation+%3B%0A++++++idemo%3Adate+%3Fdate+.%0A++++FILTER+\(year\(%3Fdate\)+%3D+2016\)%0A++%7D%0A%7D%0AORDER+BY+%3Fname%3Ayear+%3Fyear+.%0A+++%3Ftime+sett%3AseasonOfYear+%3Fseason++.%0A+++FILTER\(%3Fyear+%3E%3D+%221990%22%5E%5Exsd%3Ayear+%26%26+%3Fyear+%3C+%222000%22%5E%5Exsd%3Ayear\)%0A%7D%0A%0Aorder+by+%3Fyear](http://steamerlod.imag.fr/sparql?name=&infer=true&sameAs=true&query=PREFIX+rdf%3A+%3Chttp%3A%2F%2Fwww.w3.org%2F1999%2F02%2F22-rdf-syntax-ns%23%3E%0APREFIX+qb%3A+%3Chttp%3A%2F%2Fpurl.org%2Flinked-data%2Fcube%23%3E%0APREFIX+traces-qb%3A+%3Chttp%3A%2F%2Fpurl.org%2Fnet%2Ftraces%2Fdataset%2Fqb%2F%3E%0APREFIX+traces-geo%3A+%3Chttp%3A%2F%2Fpurl.org%2Fnet%2Ftraces%2Fdataset%2Fgeo%2F%3E%0APREFIX+sett%3A+%3Chttp%3A%2F%2Fpurl.org%2Fnet%2Fsett%23%3E%0APREFIX+tsn%3A+%3Chttp%3A%2F%2Fpurl.org%2Fnet%2Ftsn%23%3E%0APREFIX+owl%3A+%3Chttp%3A%2F%2Fwww.w3.org%2F2002%2F07%2Fowl%23%3E%0APREFIX+igeo%3A+%3Chttp%3A%2F%2Frdfrdf.insee.fr%2Fdef%2Fgeo%23%3E%0APREFIX+idemo%3A+%3Chttp%3A%2F%2Frdfrdf.insee.fr%2Fdef%2Fdemo%23%3E%0A%0ASELECT+DISTINCT+%3Fname+%3Fcode+%3Fcountry+%3Fpopulation+%0AWHERE+%7B%0A++%3Fobs+rdf%3Atype+qb%3AObservation+%3B%0A++++++traces-qb%3AdimensionArea+%3Farea+.%0A++%3Farea+sett%3AstudyArea+traces-geo%3AGrandGeneve+%3B%0A++++++tsn%3AhasName+%3Fname+%3B%0A++++++tsn%3AhasIdentifier+%3Fcode+%3B%0A++++++sett%3Acountry+%3Fcountry+%3B%0A++++++owl%3AsameAs+%3FofficialOntology+.%0A++++%0A++FILTER+(%3Fcountry+%3D+traces-geo%3AFrance)%0A++FILTER+(!STRSTARTS(STR(%3FofficialOntology)%2C+%22http%3A%2F%2Fpurl.org%2Fsteamer%2Fadminexpress%2F%22))%0A++SERVICE+%3Chttps%3A%2F%2Frdfrdf.insee.fr%2Fsparql%3E+%7B%0A++++%3FofficialOntology+idemo%3Apopulation+%3Fpop+.%0A++++%3Fpop+idemo%3ApopulationTotale+%3Fpopulation+%3B%0A++++++idemo%3Adate+%3Fdate+.%0A++++FILTER+(year(%3Fdate)+%3D+2016)%0A++%7D%0A%7D%0AORDER+BY+%3Fname%3Ayear+%3Fyear+.%0A+++%3Ftime+sett%3AseasonOfYear+%3Fseason++.%0A+++FILTER(%3Fyear+%3E%3D+%221990%22%5E%5Exsd%3Ayear+%26%26+%3Fyear+%3C+%222000%22%5E%5Exsd%3Ayear)%0A%7D%0A%0Aorder+by+%3Fyear)

OUTPUT URL:

<http://steamerlod.imag.fr/repositories/TRACES?query=>

2. Query to perform Roll-up operation on Indice dimension

INTERFACE URL:

[http://steamerlod.imag.fr/sparql?name=&infer=true&sameAs=true&query=PREFIX+rdf%3A+%3Chttp%3A%2F%2Fwww.w3.org%2F1999%2F02%2F22-rdf-syntax-ns%23%3E%0APREFIX+qb%3A+%3Chttp%3A%2F%2Fpurl.org%2Flinked-data%2Fcube%23%3E%0APREFIX+traces-qb%3A+%3Chttp%3A%2F%2Fpurl.org%2Fnet%2Ftraces%2Fdataset%2Fqb%2F%3E%0APREFIX+traces-geo%3A+%3Chttp%3A%2F%2Fpurl.org%2Fnet%2Ftraces%2Fdataset%2Fgeo%2F%3E%0APREFIX+sett%3A+%3Chttp%3A%2F%2Fpurl.org%2Fnet%2Fsett%23%3E%0APREFIX+tsn%3A+%3Chttp%3A%2F%2Fpurl.org%2Fnet%2Ftsn%23%3E%0APREFIX+owl%3A+%3Chttp%3A%2F%2Fwww.w3.org%2F2002%2F07%2Fowl%23%3E%0APREFIX+igeo%3A+%3Chttp%3A%2F%2Frdfrdf.insee.fr%2Fdef%2Fgeo%23%3E%0APREFIX+idemo%3A+%3Chttp%3A%2F%2Frdfrdf.insee.fr%2Fdef%2Fdemo%23%3E%0A%0ASELECT+DISTINCT+%3Fname+%3Fcode+%3Fcountry+%3Fpopulation+%0AWHERE+%7B%0A++%3Fobs+rdf%3Atype+qb%3Aobservation+%3B%0A++++++traces-qb%3AdimensionArea+%3Farea+.%0A++%3Farea+sett%3AstudyArea+traces-geo%3AGrandGeneve+%3B%0A++++++tsn%3AhasName+%3Fname+%3B%0A++++++tsn%3AhasIdentifier+%3Fcode+%3B%0A++++++sett%3Acountry+%3Fcountry+%3B%0A++++++owl%3AsameAs+%3FofficialOntology+.%0A++++%0A++FILTER+\(%3Fcountry+%3D+traces-geo%3AFrance\)%0A++FILTER+\(!STRSTARTS\(STR\(%3FofficialOntology\)%2C+%22http%3A%2F%2Fpurl.org%2Fsteamer%2Fadminexpress%2F%22\)\)%0A++SERVICE+%3Chttps%3A%2F%2Frdfrdf.insee.fr%2Fsparql%3E+%7B%0A++++%3FofficialOntology+idemo%3Apopulation+%3Fpop+.%0A++++%3Fpop+idemo%3ApopulationTotale+%3Fpopulation+%3B%0A++++++idemo%3Adate+%3Fdate+.%0A++++FILTER+\(year\(%3Fdate\)+%3D+2016\)%0A++%7D%0A%7D%0AORDER+BY+%3Fname%0A](http://steamerlod.imag.fr/sparql?name=&infer=true&sameAs=true&query=PREFIX+rdf%3A+%3Chttp%3A%2F%2Fwww.w3.org%2F1999%2F02%2F22-rdf-syntax-ns%23%3E%0APREFIX+qb%3A+%3Chttp%3A%2F%2Fpurl.org%2Flinked-data%2Fcube%23%3E%0APREFIX+traces-qb%3A+%3Chttp%3A%2F%2Fpurl.org%2Fnet%2Ftraces%2Fdataset%2Fqb%2F%3E%0APREFIX+traces-geo%3A+%3Chttp%3A%2F%2Fpurl.org%2Fnet%2Ftraces%2Fdataset%2Fgeo%2F%3E%0APREFIX+sett%3A+%3Chttp%3A%2F%2Fpurl.org%2Fnet%2Fsett%23%3E%0APREFIX+tsn%3A+%3Chttp%3A%2F%2Fpurl.org%2Fnet%2Ftsn%23%3E%0APREFIX+owl%3A+%3Chttp%3A%2F%2Fwww.w3.org%2F2002%2F07%2Fowl%23%3E%0APREFIX+igeo%3A+%3Chttp%3A%2F%2Frdfrdf.insee.fr%2Fdef%2Fgeo%23%3E%0APREFIX+idemo%3A+%3Chttp%3A%2F%2Frdfrdf.insee.fr%2Fdef%2Fdemo%23%3E%0A%0ASELECT+DISTINCT+%3Fname+%3Fcode+%3Fcountry+%3Fpopulation+%0AWHERE+%7B%0A++%3Fobs+rdf%3Atype+qb%3Aobservation+%3B%0A++++++traces-qb%3AdimensionArea+%3Farea+.%0A++%3Farea+sett%3AstudyArea+traces-geo%3AGrandGeneve+%3B%0A++++++tsn%3AhasName+%3Fname+%3B%0A++++++tsn%3AhasIdentifier+%3Fcode+%3B%0A++++++sett%3Acountry+%3Fcountry+%3B%0A++++++owl%3AsameAs+%3FofficialOntology+.%0A++++%0A++FILTER+(%3Fcountry+%3D+traces-geo%3AFrance)%0A++FILTER+(!STRSTARTS(STR(%3FofficialOntology)%2C+%22http%3A%2F%2Fpurl.org%2Fsteamer%2Fadminexpress%2F%22))%0A++SERVICE+%3Chttps%3A%2F%2Frdfrdf.insee.fr%2Fsparql%3E+%7B%0A++++%3FofficialOntology+idemo%3Apopulation+%3Fpop+.%0A++++%3Fpop+idemo%3ApopulationTotale+%3Fpopulation+%3B%0A++++++idemo%3Adate+%3Fdate+.%0A++++FILTER+(year(%3Fdate)+%3D+2016)%0A++%7D%0A%7D%0AORDER+BY+%3Fname%0A)

[http://steamerlod.imag.fr/sparql?name=&infer=true&sameAs=true&query=PREFIX+rdf%3A+%3Chttp%3A%2F%2Fwww.w3.org%2F1999%2F02%2F22-rdf-syntax-ns%23%3E%0APREFIX+qb%3A+%3Chttp%3A%2F%2Fpurl.org%2Flinked-data%2Fcube%23%3E%0APREFIX+traces-qb%3A+%3Chttp%3A%2F%2Fpurl.org%2Fnet%2Ftraces%2Fdataset%2Fqb%2F%3E%0APREFIX+traces-geo%3A+%3Chttp%3A%2F%2Fpurl.org%2Fnet%2Ftraces%2Fdataset%2Fgeo%2F%3E%0APREFIX+skos%3A+%3Chttp%3A%2F%2Fwww.w3.org%2F2004%2F02%2Fskos%2Fcore%23%3E%0APREFIX+traces-codelist%3A+%3Chttp%3A%2F%2Fpurl.org%2Fnet%2Ftraces%2Fcodelist%2F%3E%0ASELECT+%3FbroaderIndexConcept+\(AVG\(%3FdataQuality\)+AS+%3FavgDataQuality\)+%0AWHERE+%7B%0A++%3Fobs+rdf%3Atype+qb%3Aobservation+%3B%0A++++++qb%3AdataSet+traces-qb%3ASeasonal-LIS-dataset+%3B%0A++++++traces-qb%3AdimensionArea+%3Farea+%3B%0A++++++traces-qb%3AdimensionTime+%3Ftime+%3B%0A++++++traces-qb%3AdimensionIndice+%3Findex+%3B%0A++++++traces-qb%3AmeasureDataQualityPct+%3FdataQuality+.%0A%0A++%3Findex+skos%3Abroader+%3FbroaderIndexConcept++.%0A%7D%0A%7D%0AORDER+BY+%3FbroaderIndexConcept%0A](http://steamerlod.imag.fr/sparql?name=&infer=true&sameAs=true&query=PREFIX+rdf%3A+%3Chttp%3A%2F%2Fwww.w3.org%2F1999%2F02%2F22-rdf-syntax-ns%23%3E%0APREFIX+qb%3A+%3Chttp%3A%2F%2Fpurl.org%2Flinked-data%2Fcube%23%3E%0APREFIX+traces-qb%3A+%3Chttp%3A%2F%2Fpurl.org%2Fnet%2Ftraces%2Fdataset%2Fqb%2F%3E%0APREFIX+traces-geo%3A+%3Chttp%3A%2F%2Fpurl.org%2Fnet%2Ftraces%2Fdataset%2Fgeo%2F%3E%0APREFIX+skos%3A+%3Chttp%3A%2F%2Fwww.w3.org%2F2004%2F02%2Fskos%2Fcore%23%3E%0APREFIX+traces-codelist%3A+%3Chttp%3A%2F%2Fpurl.org%2Fnet%2Ftraces%2Fcodelist%2F%3E%0ASELECT+%3FbroaderIndexConcept+(AVG(%3FdataQuality)+AS+%3FavgDataQuality)+%0AWHERE+%7B%0A++%3Fobs+rdf%3Atype+qb%3Aobservation+%3B%0A++++++qb%3AdataSet+traces-qb%3ASeasonal-LIS-dataset+%3B%0A++++++traces-qb%3AdimensionArea+%3Farea+%3B%0A++++++traces-qb%3AdimensionTime+%3Ftime+%3B%0A++++++traces-qb%3AdimensionIndice+%3Findex+%3B%0A++++++traces-qb%3AmeasureDataQualityPct+%3FdataQuality+.%0A%0A++%3Findex+skos%3Abroader+%3FbroaderIndexConcept++.%0A%7D%0A%7D%0AORDER+BY+%3FbroaderIndexConcept%0A)

OUTPUT URL:

<http://steamerlod.imag.fr/repositories/TRACES?query=>

[http://steamerlod.imag.fr/sparql?name=&infer=true&sameAs=true&query=PREFIX+rdf%3A+%3Chttp%3A%2F%2Fwww.w3.org%2F1999%2F02%2F22-rdf-syntax-ns%23%3E%0APREFIX+qb%3A+%3Chttp%3A%2F%2Fpurl.org%2Flinked-data%2Fcube%23%3E%0APREFIX+traces-qb%3A+%3Chttp%3A%2F%2Fpurl.org%2Fnet%2Ftraces%2Fdataset%2Fqb%2F%3E%0APREFIX+traces-geo%3A+%3Chttp%3A%2F%2Fpurl.org%2Fnet%2Ftraces%2Fdataset%2Fgeo%2F%3E%0APREFIX+sett%3A+%3Chttp%3A%2F%2Fpurl.org%2Fnet%2Fsett%23%3E%0APREFIX+tsn%3A+%3Chttp%3A%2F%2Fpurl.org%2Fnet%2Ftsn%23%3E%0APREFIX+owl%3A+%3Chttp%3A%2F%2Fwww.w3.org%2F2002%2F07%2Fowl%23%3E%0APREFIX+igeo%3A+%3Chttp%3A%2F%2Frdfr.insee.fr%2Fdef%2Fgeo%23%3E%0APREFIX+idemo%3A+%3Chttp%3A%2F%2Frdfr.insee.fr%2Fdef%2Fdemo%23%3E%0A%0ASELECT+DISTINCT+%3Fname+%3Fcode+%3Fcountry+%3Fpopulation+%0AWHERE+%7B%0A++%3Fobs+rdf%3Atype+qb%3Aobservation+%3B%0A++++++traces-qb%3AdimensionArea+%3Farea+. %0A++%3Farea+sett%3AstudyArea+traces-geo%3AGrandGeneve+%3B%0A++++++tsn%3AhasName+%3Fname+%3B%0A++++++tsn%3AhasIdentifier+%3Fcode+%3B%0A++++++sett%3Acountry+%3Fcountry+%3B%0A++++++owl%3AsameAs+%3FofficialOntology+. %0A++++%0A++FILTER+\(%3Fcountry+%3D+traces-geo%3AFrance\)%0A++FILTER+\(!STRSTARTS\(STR\(%3FofficialOntology\)%2C+%22http%3A%2F%2Fpurl.org%2Fsteamer%2Fadminexpress%2F%22\)\)%0A++SERVICE+%3Chttps%3A%2F%2Frdfr.insee.fr%2Fsparql%3E+%7B%0A++++%3FofficialOntology+idemo%3Apopulation+%3Fpop+. %0A++++%3Fpop+idemo%3ApopulationTotale+%3Fpopulation+%3B%0A++++++idemo%3Adate+%3Fdate+. %0A++++FILTER+\(year\(%3Fdate\)+%3D+2016\)%0A++%7D%0A%7D%0AORDER+BY+%3Fname%0A%0A](http://steamerlod.imag.fr/sparql?name=&infer=true&sameAs=true&query=PREFIX+rdf%3A+%3Chttp%3A%2F%2Fwww.w3.org%2F1999%2F02%2F22-rdf-syntax-ns%23%3E%0APREFIX+qb%3A+%3Chttp%3A%2F%2Fpurl.org%2Flinked-data%2Fcube%23%3E%0APREFIX+traces-qb%3A+%3Chttp%3A%2F%2Fpurl.org%2Fnet%2Ftraces%2Fdataset%2Fqb%2F%3E%0APREFIX+traces-geo%3A+%3Chttp%3A%2F%2Fpurl.org%2Fnet%2Ftraces%2Fdataset%2Fgeo%2F%3E%0APREFIX+sett%3A+%3Chttp%3A%2F%2Fpurl.org%2Fnet%2Fsett%23%3E%0APREFIX+tsn%3A+%3Chttp%3A%2F%2Fpurl.org%2Fnet%2Ftsn%23%3E%0APREFIX+owl%3A+%3Chttp%3A%2F%2Fwww.w3.org%2F2002%2F07%2Fowl%23%3E%0APREFIX+igeo%3A+%3Chttp%3A%2F%2Frdfr.insee.fr%2Fdef%2Fgeo%23%3E%0APREFIX+idemo%3A+%3Chttp%3A%2F%2Frdfr.insee.fr%2Fdef%2Fdemo%23%3E%0A%0ASELECT+DISTINCT+%3Fname+%3Fcode+%3Fcountry+%3Fpopulation+%0AWHERE+%7B%0A++%3Fobs+rdf%3Atype+qb%3Aobservation+%3B%0A++++++traces-qb%3AdimensionArea+%3Farea+. %0A++%3Farea+sett%3AstudyArea+traces-geo%3AGrandGeneve+%3B%0A++++++tsn%3AhasName+%3Fname+%3B%0A++++++tsn%3AhasIdentifier+%3Fcode+%3B%0A++++++sett%3Acountry+%3Fcountry+%3B%0A++++++owl%3AsameAs+%3FofficialOntology+. %0A++++%0A++FILTER+(%3Fcountry+%3D+traces-geo%3AFrance)%0A++FILTER+(!STRSTARTS(STR(%3FofficialOntology)%2C+%22http%3A%2F%2Fpurl.org%2Fsteamer%2Fadminexpress%2F%22))%0A++SERVICE+%3Chttps%3A%2F%2Frdfr.insee.fr%2Fsparql%3E+%7B%0A++++%3FofficialOntology+idemo%3Apopulation+%3Fpop+. %0A++++%3Fpop+idemo%3ApopulationTotale+%3Fpopulation+%3B%0A++++++idemo%3Adate+%3Fdate+. %0A++++FILTER+(year(%3Fdate)+%3D+2016)%0A++%7D%0A%7D%0AORDER+BY+%3Fname%0A%0A)

3. Query to perform Roll up operation on the Time dimension

INTERFACE URL:

[http://steamerlod.imag.fr/sparql?name=&infer=true&sameAs=true&query=PREFIX+rdf%3A+%3Chttp%3A%2F%2Fwww.w3.org%2F1999%2F02%2F22-rdf-syntax-ns%23%3E%0APREFIX+qb%3A+%3Chttp%3A%2F%2Fpurl.org%2Flinked-data%2Fcube%23%3E%0APREFIX+traces-qb%3A+%3Chttp%3A%2F%2Fpurl.org%2Fnet%2Ftraces%2Fdataset%2Fqb%2F%3E%0APREFIX+traces-geo%3A+%3Chttp%3A%2F%2Fpurl.org%2Fnet%2Ftraces%2Fdataset%2Fgeo%2F%3E%0APREFIX+traces-codelist%3A+%3Chttp%3A%2F%2Fpurl.org%2Fnet%2Ftraces%2Fcodelist%2F%3E%0APREFIX+traces-time%3A+%3Chttp%3A%2F%2Fpurl.org%2Fnet%2Ftraces%2Fdataset%2Ftime%2F%3E%0APREFIX+time%3A+%3Chttp%3A%2F%2Fwww.w3.org%2F2006%2Ftime%23%3E%0APREFIX+xsd%3A+%3Chttp%3A%2F%2Fwww.w3.org%2F2001%2FXMLSchema%23%3E%0A%0ASELECT+%3Ftime+\(AVG\(%3FdataQuality\)\)+AS+%3FavgDataQuality\)%0AWHERE+%7B%0A++%3Fobs+rdf%3Atype+qb%3Aobservation+%3B%0A++++++qb%3AdataSet+traces-qb%3ASeasonal-LIS-dataset+%3B++%0A++++++traces-qb%3AdimensionArea+traces-geo%3AFR74013+%3B%0A++++++traces-qb%3AdimensionIndice+%3Chttp%3A%2F%2Fpurl.org%2Fnet%2Ftraces%2Fcodelist%2FNDGial%3E+%3B%0A++++++traces-qb%3AdimensionTime+%3Ftime+%3B%0A++++++traces-qb%3AmeasureDataQualityPct+%3FdataQuality+. %0A++++%3Ftime+time%3Amonth+%3Fmonth+%0A%09++%0A%0A+++%23FILTER\(%3Fmonth+%3E%3D+%22--03%22%5E%5Exsd%3AqYearMonth+%26%26+%3Fmonth+%3C%22--10%22](http://steamerlod.imag.fr/sparql?name=&infer=true&sameAs=true&query=PREFIX+rdf%3A+%3Chttp%3A%2F%2Fwww.w3.org%2F1999%2F02%2F22-rdf-syntax-ns%23%3E%0APREFIX+qb%3A+%3Chttp%3A%2F%2Fpurl.org%2Flinked-data%2Fcube%23%3E%0APREFIX+traces-qb%3A+%3Chttp%3A%2F%2Fpurl.org%2Fnet%2Ftraces%2Fdataset%2Fqb%2F%3E%0APREFIX+traces-geo%3A+%3Chttp%3A%2F%2Fpurl.org%2Fnet%2Ftraces%2Fdataset%2Fgeo%2F%3E%0APREFIX+traces-codelist%3A+%3Chttp%3A%2F%2Fpurl.org%2Fnet%2Ftraces%2Fcodelist%2F%3E%0APREFIX+traces-time%3A+%3Chttp%3A%2F%2Fpurl.org%2Fnet%2Ftraces%2Fdataset%2Ftime%2F%3E%0APREFIX+time%3A+%3Chttp%3A%2F%2Fwww.w3.org%2F2006%2Ftime%23%3E%0APREFIX+xsd%3A+%3Chttp%3A%2F%2Fwww.w3.org%2F2001%2FXMLSchema%23%3E%0A%0ASELECT+%3Ftime+(AVG(%3FdataQuality))+AS+%3FavgDataQuality)%0AWHERE+%7B%0A++%3Fobs+rdf%3Atype+qb%3Aobservation+%3B%0A++++++qb%3AdataSet+traces-qb%3ASeasonal-LIS-dataset+%3B++%0A++++++traces-qb%3AdimensionArea+traces-geo%3AFR74013+%3B%0A++++++traces-qb%3AdimensionIndice+%3Chttp%3A%2F%2Fpurl.org%2Fnet%2Ftraces%2Fcodelist%2FNDGial%3E+%3B%0A++++++traces-qb%3AdimensionTime+%3Ftime+%3B%0A++++++traces-qb%3AmeasureDataQualityPct+%3FdataQuality+. %0A++++%3Ftime+time%3Amonth+%3Fmonth+%0A%09++%0A%0A+++%23FILTER(%3Fmonth+%3E%3D+%22--03%22%5E%5Exsd%3AqYearMonth+%26%26+%3Fmonth+%3C%22--10%22)

[http://steamerlod.imag.fr/sparql?name=&infer=true&sameAs=true&query=PREFIX+rdf%3A+%3Chttp%3A%2F%2Fwww.w3.org%2F1999%2F02%2F22-rdf-syntax-ns%23%3E%0APREFIX+qb%3A+%3Chttp%3A%2F%2Fpurl.org%2Flinked-data%2Fcube%23%3E%0APREFIX+traces-qb%3A+%3Chttp%3A%2F%2Fpurl.org%2Fnet%2Ftraces%2Fdataset%2Fqb%2F%3E%0APREFIX+traces-geo%3A+%3Chttp%3A%2F%2Fpurl.org%2Fnet%2Ftraces%2Fdataset%2Fgeo%2F%3E%0APREFIX+sett%3A+%3Chttp%3A%2F%2Fpurl.org%2Fnet%2Fsett%23%3E%0APREFIX+tsn%3A+%3Chttp%3A%2F%2Fpurl.org%2Fnet%2Ftsn%23%3E%0APREFIX+owl%3A+%3Chttp%3A%2F%2Fwww.w3.org%2F2002%2F07%2Fowl%23%3E%0APREFIX+igeo%3A+%3Chttp%3A%2F%2Frdfrdf.insee.fr%2Fdef%2Fgeo%23%3E%0APREFIX+idemo%3A+%3Chttp%3A%2F%2Frdfrdf.insee.fr%2Fdef%2Fdemo%23%3E%0A%0ASELECT+DISTINCT+%3Fname+%3Fcode+%3Fcountry+%3Fpopulation+%0AWHERE+%7B%0A++%3Fobs+rdf%3Atype+qb%3AObservation+%3B%0A++++++traces-qb%3AdimensionArea+%3Farea+. %0A++%3Farea+sett%3AstudyArea+traces-geo%3AGrandGeneve+%3B%0A++++++tsn%3AhasName+%3Fname+%3B%0A++++++tsn%3AhasIdentifier+%3Fcode+%3B%0A++++++sett%3Acountry+%3Fcountry+%3B%0A++++++owl%3AsameAs+%3FofficialOntology+. %0A++++%0A++FILTER+\(%3Fcountry+%3D+traces-geo%3AFrance\)%0A++FILTER+\(!STRSTARTS\(STR\(%3FofficialOntology\)%2C+%22http%3A%2F%2Fpurl.org%2Fsteamer%2Fadminexpress%2F%22\)\)%0A++SERVICE+%3Chttps%3A%2F%2Frdfrdf.insee.fr%2Fsparql%3E+%7B%0A++++%3FofficialOntology+idemo%3Apopulation+%3Fpop+. %0A++++%3Fpop+idemo%3ApopulationTotale+%3Fpopulation+%3B%0A++++++idemo%3Adate+%3Fdate+. %0A++++FILTER+\(year\(%3Fdate\)+%3D+2016\)%0A++%7D%0A%7D%0AORDER+BY+%3Fname%5E%5Exsd%3AgYearMonth\)%0A+++FILTER\(%3Fmonth+%3E%3D+%22--03%22%5E%5Exsd%3AgMonth+%26%26+%3Fmonth+%3C%22--10%22%5E%5Exsd%3AgMonth\)%0A%7D%0AGROUP+BY+%3Ftime](http://steamerlod.imag.fr/sparql?name=&infer=true&sameAs=true&query=PREFIX+rdf%3A+%3Chttp%3A%2F%2Fwww.w3.org%2F1999%2F02%2F22-rdf-syntax-ns%23%3E%0APREFIX+qb%3A+%3Chttp%3A%2F%2Fpurl.org%2Flinked-data%2Fcube%23%3E%0APREFIX+traces-qb%3A+%3Chttp%3A%2F%2Fpurl.org%2Fnet%2Ftraces%2Fdataset%2Fqb%2F%3E%0APREFIX+traces-geo%3A+%3Chttp%3A%2F%2Fpurl.org%2Fnet%2Ftraces%2Fdataset%2Fgeo%2F%3E%0APREFIX+sett%3A+%3Chttp%3A%2F%2Fpurl.org%2Fnet%2Fsett%23%3E%0APREFIX+tsn%3A+%3Chttp%3A%2F%2Fpurl.org%2Fnet%2Ftsn%23%3E%0APREFIX+owl%3A+%3Chttp%3A%2F%2Fwww.w3.org%2F2002%2F07%2Fowl%23%3E%0APREFIX+igeo%3A+%3Chttp%3A%2F%2Frdfrdf.insee.fr%2Fdef%2Fgeo%23%3E%0APREFIX+idemo%3A+%3Chttp%3A%2F%2Frdfrdf.insee.fr%2Fdef%2Fdemo%23%3E%0A%0ASELECT+DISTINCT+%3Fname+%3Fcode+%3Fcountry+%3Fpopulation+%0AWHERE+%7B%0A++%3Fobs+rdf%3Atype+qb%3AObservation+%3B%0A++++++traces-qb%3AdimensionArea+%3Farea+. %0A++%3Farea+sett%3AstudyArea+traces-geo%3AGrandGeneve+%3B%0A++++++tsn%3AhasName+%3Fname+%3B%0A++++++tsn%3AhasIdentifier+%3Fcode+%3B%0A++++++sett%3Acountry+%3Fcountry+%3B%0A++++++owl%3AsameAs+%3FofficialOntology+. %0A++++%0A++FILTER+(%3Fcountry+%3D+traces-geo%3AFrance)%0A++FILTER+(!STRSTARTS(STR(%3FofficialOntology)%2C+%22http%3A%2F%2Fpurl.org%2Fsteamer%2Fadminexpress%2F%22))%0A++SERVICE+%3Chttps%3A%2F%2Frdfrdf.insee.fr%2Fsparql%3E+%7B%0A++++%3FofficialOntology+idemo%3Apopulation+%3Fpop+. %0A++++%3Fpop+idemo%3ApopulationTotale+%3Fpopulation+%3B%0A++++++idemo%3Adate+%3Fdate+. %0A++++FILTER+(year(%3Fdate)+%3D+2016)%0A++%7D%0A%7D%0AORDER+BY+%3Fname%5E%5Exsd%3AgYearMonth)%0A+++FILTER(%3Fmonth+%3E%3D+%22--03%22%5E%5Exsd%3AgMonth+%26%26+%3Fmonth+%3C%22--10%22%5E%5Exsd%3AgMonth)%0A%7D%0AGROUP+BY+%3Ftime)

OUTPUT URL:

<http://steamerlod.imag.fr/repositories/TRACES?query=>

Spatio-temporal queries:

1. Query to obtain average Surface Temperature mean value in Fribourg

http://steamerlod.imag.fr/sparql?name=&infer=true&sameAs=true&query=PREFIX+rdf%3A+%3Chttp%3A%2F%2Fwww.w3.org%2F1999%2F02%2F22-rdf-syntax-ns%23%3E%0APREFIX+qb%3A+%3Chttp%3A%2F%2Fpurl.org%2Flinked-data%2Fcube%23%3E%0APREFIX+traces-qb%3A+%3Chttp%3A%2F%2Fpurl.org%2Fnet%2Ftraces%2Fdataset%2Fqb%2F%3E%0APREFIX+traces-geo%3A+%3Chttp%3A%2F%2Fpurl.org%2Fnet%2Ftraces%2Fdataset%2Fgeo%2F%3E%0APREFIX+sett%3A+%3Chttp%3A%2F%2Fpurl.org%2Fnet%2Fsett%23%3E%0APREFIX+tsn%3A+%3Chttp%3A%2F%2Fpurl.org%2Fnet%2Ftsn%23%3E%0APREFIX+owl%3A+%3Chttp%3A%2F%2Fwww.w3.org%2F2002%2F07%2Fowl%23%3E%0APREFIX+igeo%3A+%3Chttp%3A%2F%2Frdfr.insee.fr%2Fdef%2Fgeo%23%3E%0APREFIX+idemo%3A+%3Chttp%3A%2F%2Frdfr.insee.fr%2Fdef%2Fdemo%23%3E%0A%0ASELECT+DISTINCT+%3Fname+%3Fcode+%3Fcountry+%3Fpopulation+%0AWHERE+%7B%0A++%3Fobs+rdf%3Atype+qb%3AObservation+%3B%0A++++++traces-qb%3AdimensionArea+%3Farea+. %0A++%3Farea+sett%3AstudyArea+traces-geo%3AGrandGeneve+%3B%0A++++++tsn%3AhasName+%3Fname+%3B%0A++++++tsn%3AhasIdentifier+%3Fcode+%3B%0A++++++sett%3Acountry+%3Fcountry+%3B%0A++++++owl%3AsameAs+%3FofficialOntology+. %0A++++%0A++FILTER+(%3Fcountry+%3D+traces-geo%3AFrance)%0A++FILTER+(ISTRSTARTS(STR(%3FofficialOntology)%2C+%22http%3A%2F%2Fpurl.org%2Fsteamer%2Fadminexpress%2F%22))%0A++SERVICE+%3Chttps%3A%2F%2Frdfr.insee.fr%2Fsparql%3E+%7B%0A++++%3FofficialOntology+idemo%3Apopulation+%3Fpop+. %0A++++%3Fpop+idemo%3ApopulationTotale+%3Fpopulation+%3B%0A++++++idemo%3Adate+%3Fdate+. %0A++++FILTER+(year(%3Fdate)+%3D+2016)%0A++%7D%0A%7D%0AORDER+BY+%3Fname%0A

INTERFACE URL:

[http://steamerlod.imag.fr/sparql?name=&infer=true&sameAs=true&query=PREFIX+rdf%3A+%3Chttp%3A%2F%2Fwww.w3.org%2F1999%2F02%2F22-rdf-syntax-ns%23%3E%0APREFIX+qb%3A+%3Chttp%3A%2F%2Fpurl.org%2Flinked-data%2Fcube%23%3E%0APREFIX+traces-qb%3A+%3Chttp%3A%2F%2Fpurl.org%2Fnet%2Ftraces%2Fdataset%2Fqb%2F%3E%0APREFIX+traces-geo%3A+%3Chttp%3A%2F%2Fpurl.org%2Fnet%2Ftraces%2Fdataset%2Fgeo%2F%3E%0APREFIX+skos%3A+%3Chttp%3A%2F%2Fwww.w3.org%2F2004%2F02%2Fskos%2Fcore%23%3E%0APREFIX+traces-codelist%3A+%3Chttp%3A%2F%2Fpurl.org%2Fnet%2Ftraces%2Fcodelist%3E%0APREFIX+sett%3A+%3Chttp%3A%2F%2Fpurl.org%2Fnet%2Fsett%23%3E%0APREFIX+tsn%3A+%3Chttp%3A%2F%2Fpurl.org%2Fnet%2Ftsn%23%3E%0APREFIX+owl%3A+%3Chttp%3A%2F%2Fwww.w3.org%2F2002%2F07%2Fowl%23%3E%0APREFIX+time%3A+%3Chttp%3A%2F%2Fwww.w3.org%2F2006%2Ftime%23%3E%0APREFIX+xsd%3A+%3Chttp%3A%2F%2Fwww.w3.org%2F2001%2FXMLSchema%23%3E%0ASELECT+%3Ftunit_code+\(AVG\(%3Fmean\)+AS+%3Favgmean\)+%0AWHERE+%7B%0A++%3Fobs+rdf%3Atype+qb%3AObservation+%3B%0A++++++qb%3AdataSet+traces-qb%3ASeasonal-LST-dataset+%3B%0A++++++traces-qb%3AdimensionArea+%3Farea+%3B%0A++++++traces-qb%3AdimensionTime+%3Ftime+%3B%0A++++++traces-qb%3AdimensionIndex+%3Findex+%3B%0A++++++traces-qb%3AmeasureMeanDegCel+%3Fmean+. %0A++++%0A+%0A+%3Farea+sett%3AstudyArea+traces-geo%3AFribourg+%3B%0A++%09%09tsn%3AhasName+%3Fname+%3B%0A++++%09tsn%3AhasIdentifier+%3Ftunit_code+%3B%0A++++++owl%3AsameAs+%3Fboundaries+. %23+boundaries+in+2022%0A++%3Ftime+time%3Ayear++%22010%22%5E%5Exsd%3Ayear+. %0A%0A%7D%0AAGROUP+BY+%3Ftunit_code%0A%0A%23+For+each+year+we+have+4+observations+\(season\)%2C+if+we+group+by+code%2C+we+have+the+average+Temperature+in+the+year+of+each+municipality.%0A%0A](http://steamerlod.imag.fr/sparql?name=&infer=true&sameAs=true&query=PREFIX+rdf%3A+%3Chttp%3A%2F%2Fwww.w3.org%2F1999%2F02%2F22-rdf-syntax-ns%23%3E%0APREFIX+qb%3A+%3Chttp%3A%2F%2Fpurl.org%2Flinked-data%2Fcube%23%3E%0APREFIX+traces-qb%3A+%3Chttp%3A%2F%2Fpurl.org%2Fnet%2Ftraces%2Fdataset%2Fqb%2F%3E%0APREFIX+traces-geo%3A+%3Chttp%3A%2F%2Fpurl.org%2Fnet%2Ftraces%2Fdataset%2Fgeo%2F%3E%0APREFIX+skos%3A+%3Chttp%3A%2F%2Fwww.w3.org%2F2004%2F02%2Fskos%2Fcore%23%3E%0APREFIX+traces-codelist%3A+%3Chttp%3A%2F%2Fpurl.org%2Fnet%2Ftraces%2Fcodelist%3E%0APREFIX+sett%3A+%3Chttp%3A%2F%2Fpurl.org%2Fnet%2Fsett%23%3E%0APREFIX+tsn%3A+%3Chttp%3A%2F%2Fpurl.org%2Fnet%2Ftsn%23%3E%0APREFIX+owl%3A+%3Chttp%3A%2F%2Fwww.w3.org%2F2002%2F07%2Fowl%23%3E%0APREFIX+time%3A+%3Chttp%3A%2F%2Fwww.w3.org%2F2006%2Ftime%23%3E%0APREFIX+xsd%3A+%3Chttp%3A%2F%2Fwww.w3.org%2F2001%2FXMLSchema%23%3E%0ASELECT+%3Ftunit_code+(AVG(%3Fmean)+AS+%3Favgmean)+%0AWHERE+%7B%0A++%3Fobs+rdf%3Atype+qb%3AObservation+%3B%0A++++++qb%3AdataSet+traces-qb%3ASeasonal-LST-dataset+%3B%0A++++++traces-qb%3AdimensionArea+%3Farea+%3B%0A++++++traces-qb%3AdimensionTime+%3Ftime+%3B%0A++++++traces-qb%3AdimensionIndex+%3Findex+%3B%0A++++++traces-qb%3AmeasureMeanDegCel+%3Fmean+. %0A++++%0A+%0A+%3Farea+sett%3AstudyArea+traces-geo%3AFribourg+%3B%0A++%09%09tsn%3AhasName+%3Fname+%3B%0A++++%09tsn%3AhasIdentifier+%3Ftunit_code+%3B%0A++++++owl%3AsameAs+%3Fboundaries+. %23+boundaries+in+2022%0A++%3Ftime+time%3Ayear++%22010%22%5E%5Exsd%3Ayear+. %0A%0A%7D%0AAGROUP+BY+%3Ftunit_code%0A%0A%23+For+each+year+we+have+4+observations+(season)%2C+if+we+group+by+code%2C+we+have+the+average+Temperature+in+the+year+of+each+municipality.%0A%0A)

[http://steamerlod.imag.fr/sparql?name=&infer=true&sameAs=true&query=PREFIX+rdf%3A+%3Chttp%3A%2F%2Fwww.w3.org%2F1999%2F02%2F22-rdf-syntax-ns%23%3E%0APREFIX+qb%3A+%3Chttp%3A%2F%2Fpurl.org%2Flinked-data%2Fcube%23%3E%0APREFIX+traces-qb%3A+%3Chttp%3A%2F%2Fpurl.org%2Fnet%2Ftraces%2Fdataset%2Fqb%2F%3E%0APREFIX+traces-geo%3A+%3Chttp%3A%2F%2Fpurl.org%2Fnet%2Ftraces%2Fdataset%2Fgeo%2F%3E%0APREFIX+sett%3A+%3Chttp%3A%2F%2Fpurl.org%2Fnet%2Fsett%23%3E%0APREFIX+tsn%3A+%3Chttp%3A%2F%2Fpurl.org%2Fnet%2Ftsn%23%3E%0APREFIX+owl%3A+%3Chttp%3A%2F%2Fwww.w3.org%2F2002%2F07%2Fowl%23%3E%0APREFIX+igeo%3A+%3Chttp%3A%2F%2Frdfr.insee.fr%2Fdef%2Fgeo%23%3E%0APREFIX+idemo%3A+%3Chttp%3A%2F%2Frdfr.insee.fr%2Fdef%2Fdemo%23%3E%0A%0ASELECT+DISTINCT+%3Fname+%3Fcode+%3Fcountry+%3Fpopulation+%0AWHERE+%7B%0A++%3Fobs+rdf%3Atype+qb%3AObservation+%3B%0A++++++traces-qb%3AdimensionArea+%3Farea+. %0A++%3Farea+sett%3AstudyArea+traces-geo%3AGrandGeneve+%3B%0A++++++tsn%3AhasName+%3Fname+%3B%0A++++++tsn%3AhasIdentifier+%3Fcode+%3B%0A++++++sett%3Acountry+%3Fcountry+%3B%0A++++++owl%3AsameAs+%3FofficialOntology+. %0A++++%0A++FILTER+\(%3Fcountry+%3D+traces-geo%3AFrance\)%0A++FILTER+\(!STRSTARTS\(STR\(%3FofficialOntology\)%2C+%22http%3A%2F%2Fpurl.org%2Fsteamer%2Fadminexpress%2F%22\)\)%0A++SERVICE+%3Chttps%3A%2F%2Frdfr.insee.fr%2Fsparql%3E+%7B%0A++++%3FofficialOntology+idemo%3Apopulation+%3Fpop+. %0A++++%3Fpop+idemo%3ApopulationTotale+%3Fpopulation+%3B%0A++++++idemo%3Adate+%3Fdate+. %0A++++FILTER+\(year\(%3Fdate\)+%3D+2016\)%0A++%7D%0A%7D%0AORDER+BY+%3Fname%0A%0A](http://steamerlod.imag.fr/sparql?name=&infer=true&sameAs=true&query=PREFIX+rdf%3A+%3Chttp%3A%2F%2Fwww.w3.org%2F1999%2F02%2F22-rdf-syntax-ns%23%3E%0APREFIX+qb%3A+%3Chttp%3A%2F%2Fpurl.org%2Flinked-data%2Fcube%23%3E%0APREFIX+traces-qb%3A+%3Chttp%3A%2F%2Fpurl.org%2Fnet%2Ftraces%2Fdataset%2Fqb%2F%3E%0APREFIX+traces-geo%3A+%3Chttp%3A%2F%2Fpurl.org%2Fnet%2Ftraces%2Fdataset%2Fgeo%2F%3E%0APREFIX+sett%3A+%3Chttp%3A%2F%2Fpurl.org%2Fnet%2Fsett%23%3E%0APREFIX+tsn%3A+%3Chttp%3A%2F%2Fpurl.org%2Fnet%2Ftsn%23%3E%0APREFIX+owl%3A+%3Chttp%3A%2F%2Fwww.w3.org%2F2002%2F07%2Fowl%23%3E%0APREFIX+igeo%3A+%3Chttp%3A%2F%2Frdfr.insee.fr%2Fdef%2Fgeo%23%3E%0APREFIX+idemo%3A+%3Chttp%3A%2F%2Frdfr.insee.fr%2Fdef%2Fdemo%23%3E%0A%0ASELECT+DISTINCT+%3Fname+%3Fcode+%3Fcountry+%3Fpopulation+%0AWHERE+%7B%0A++%3Fobs+rdf%3Atype+qb%3AObservation+%3B%0A++++++traces-qb%3AdimensionArea+%3Farea+. %0A++%3Farea+sett%3AstudyArea+traces-geo%3AGrandGeneve+%3B%0A++++++tsn%3AhasName+%3Fname+%3B%0A++++++tsn%3AhasIdentifier+%3Fcode+%3B%0A++++++sett%3Acountry+%3Fcountry+%3B%0A++++++owl%3AsameAs+%3FofficialOntology+. %0A++++%0A++FILTER+(%3Fcountry+%3D+traces-geo%3AFrance)%0A++FILTER+(!STRSTARTS(STR(%3FofficialOntology)%2C+%22http%3A%2F%2Fpurl.org%2Fsteamer%2Fadminexpress%2F%22))%0A++SERVICE+%3Chttps%3A%2F%2Frdfr.insee.fr%2Fsparql%3E+%7B%0A++++%3FofficialOntology+idemo%3Apopulation+%3Fpop+. %0A++++%3Fpop+idemo%3ApopulationTotale+%3Fpopulation+%3B%0A++++++idemo%3Adate+%3Fdate+. %0A++++FILTER+(year(%3Fdate)+%3D+2016)%0A++%7D%0A%7D%0AORDER+BY+%3Fname%0A%0A)

OUTPUT URL:

<http://steamerlod.imag.fr/repositories/TRACES?query=>

2. Query to obtain the top 3 municipalitie's boundaries with high NDVI values in Fribourg

INTERFACE URL:

<http://steamerlod.imag.fr/sparql?name=&infer=true&sameAs=true&query=PREFIX+rdf%3A+%3Chttp%3A%2F%2Fwww.w3.org%2F1999%2F02%2F22-rdf-syntax-ns%23%3E%0APREFIX+qb%3A+%3Chttp%3A%2F%2Fpurl.org%2Flinked-data%2Fcube%23%3E%0APREFIX+traces-qb%3A+%3Chttp%3A%2F%2Fpurl.org%2Fnet%2Ftraces%2Fdataset%2Fqb%2F%3E%0APREFIX+traces-geo%3A+%3Chttp%3A%2F%2Fpurl.org%2Fnet%2Ftraces%2Fdataset%2Fgeo%2F%3E%0APREFIX+traces-codelist%3A+%3Chttp%3A%2F%2Fpurl.org%2Fnet%2Ftraces%2Fcodelist%2F%3E%0APREFIX+traces-time%3A+%3Chttp%3A%2F%2Fpurl.org%2Fnet%2Ftraces%2Fdataset%2Ftime%2F%3E%0A%0APREFIX+xsd%3A+%3Chttp%3A%2F%2Fwww.w3.org%2F2001%2FXMLSchema%23%3E%0APREFIX+time%3A+%3Chttp%3A%2F%2Fwww.w3.org%2F2006%2Ftime%23%3E%0APREFIX+sett%3A+%3Chttp%3A%2F%2Fpurl.org%2Fnet%2Fsett%23%3E%0APREFIX+tsn%3A+%3Chttp%3A%2F%2Fpurl.org%2Fnet%2Ftsn%23%3E%0APREFIX+owl%3A+%3Chttp%3A%2F%2Fwww.w3.org%2F2002%2F07%2Fowl%23%3E%0A%0APREFIX+geo%3A+%3Chttp%3A%2F%2Fwww.opengis.>

[## OUTPUT URL:](http://steamerlod.imag.fr/sparql?name=&infer=true&sameAs=true&query=PREFIX+rdf%3A+%3Chttp%3A%2F%2Fwww.w3.org%2F1999%2F02%2F22-rdf-syntax-ns%23%3E%0APREFIX+qb%3A+%3Chttp%3A%2F%2Fpurl.org%2Flinked-data%2Fcube%23%3E%0APREFIX+traces-qb%3A+%3Chttp%3A%2F%2Fpurl.org%2Fnet%2Ftraces%2Fdataset%2Fqb%2F%3E%0APREFIX+traces-geo%3A+%3Chttp%3A%2F%2Fpurl.org%2Fnet%2Ftraces%2Fdataset%2Fgeo%2F%3E%0APREFIX+sett%3A+%3Chttp%3A%2F%2Fpurl.org%2Fnet%2Fsett%23%3E%0APREFIX+tsn%3A+%3Chttp%3A%2F%2Fpurl.org%2Fnet%2Ftsn%23%3E%0APREFIX+owl%3A+%3Chttp%3A%2F%2Fwww.w3.org%2F2002%2F07%2Fowl%23%3E%0APREFIX+igeo%3A+%3Chttp%3A%2F%2Frdfrdf.insee.fr%2Fdef%2Fgeo%23%3E%0APREFIX+idemo%3A+%3Chttp%3A%2F%2Frdfrdf.insee.fr%2Fdef%2Fdemo%23%3E%0A%0ASELECT+DISTINCT+%3Fname+%3Fcode+%3Fcountry+%3Fpopulation+%0AWHERE+%7B%0A++%3Fobs+rdf%3Atype+qb%3Aobservation+%3B%0A++++++traces-qb%3AdimensionArea+%3Farea+.%0A++%3Farea+sett%3AstudyArea+traces-geo%3AGrandGeneve+%3B%0A++++++tsn%3AhasName+%3Fname+%3B%0A++++++tsn%3AhasIdentifier+%3Fcode+%3B%0A++++++sett%3Acountry+%3Fcountry+%3B%0A++++++owl%3AsameAs+%3FofficialOntology+.%0A++++%0A++FILTER+(%3Fcountry+%3D+traces-geo%3AFrance)%0A++FILTER+(!STRSTARTS(STR(%3FofficialOntology)%2C+%22http%3A%2F%2Fpurl.org%2Fsteamer%2Fadminexpress%2F%22))%0A++SERVICE+%3Chttps%3A%2F%2Frdfrdf.insee.fr%2Fsparql%3E+%7B%0A++++%3FofficialOntology+idemo%3Apopulation+%3Fpop+.%0A++++%3Fpop+idemo%3ApopulationTotale+%3Fpopulation+%3B%0A++++++idemo%3Adate+%3Fdate+.%0A++++FILTER+(year(%3Fdate)+%3D+2016)%0A++%7D%0A%7D%0AORDER+BY+%3Fnet%2Font%2Fgeosparql%23%3E%0APREFIX+ch%3A+%3Chttps%3A%2F%2Fgeo.id.admin.ch%2Fdef%2F%3E%0ASELECT+%3Fname+%3Fcode+%3Fmean+%3Fgeometry+%3Fboundaries+%0AWHERE+%7B%0A++%3Fobs+rdf%3Atype+qb%3Aobservation+%3B%0A++++++traces-qb%3AdimensionArea++%3Farea+%3B%0A++++++traces-qb%3AdimensionTime++%3Ftime+%3B%0A++++++traces-qb%3AdimensionIndice+traces-codelist%3ANDVI+%3B%0A++++++traces-qb%3AmeasureMeanUnitless+%3Fmean+%3B%0A++++++traces-qb%3AmeasureDataQualityPct+%3Fquality+.%0A++%3Farea+sett%3AstudyArea+traces-geo%3AFribourg+%3B%0A++%09%09tsn%3AhasName+%3Fname+%3B%0A++++%09tsn%3AhasIdentifier+%3Fcode+%3B%0A++++++owl%3AsameAs+%3Fboundaries+.%23+boundaries+in+2022%0A++%3Ftime+time%3Ayear++%222008%22%5E%5Exsd%3AgYear+%3B%0A++++++sett%3AseasonOfYear+sett%3ASpring+.%0A%0AFILTER+(%3Fquality+%3E+0.7)%0A++++%0A++SERVICE+%3Chttps%3A%2F%2Fgeo.id.admin.ch%2Fquery%3E%0A++%7B+%0A++%09%23%3Fcode+ch%3AabfsNumber+2272+.%0A++++%3Fboundaries+geo%3AhasGeometry+%3Fcoordinates+.%0A++++%3Fcoordinates+geo%3AasWKT+%3Fgeometry+.%0A%0A++%7D+%0A++++%0A%7D%0AORDER+BY+DESC(%3Fmean)%0ALIMIT+3</p>
</div>
<div data-bbox=)

<http://steamerlod.imag.fr/repositories/TRACES?query=>

http://steamerlod.imag.fr/sparql?name=&infer=true&sameAs=true&query=PREFIX+rdf%3A+%3Chttp%3A%2F%2Fwww.w3.org%2F1999%2F02%2F22-rdf-syntax-ns%23%3E%0APREFIX+qb%3A+%3Chttp%3A%2F%2Fpurl.org%2Flinked-data%2Fcube%23%3E%0APREFIX+traces-qb%3A+%3Chttp%3A%2F%2Fpurl.org%2Fnet%2Ftraces%2Fdataset%2Fqb%2F%3E%0APREFIX+traces-geo%3A+%3Chttp%3A%2F%2Fpurl.org%2Fnet%2Ftraces%2Fdataset%2Fgeo%2F%3E%0APREFIX+sett%3A+%3Chttp%3A%2F%2Fpurl.org%2Fnet%2Fsett%23%3E%0APREFIX+tsn%3A+%3Chttp%3A%2F%2Fpurl.org%2Fnet%2Ftsn%23%3E%0APREFIX+owl%3A+%3Chttp%3A%2F%2Fwww.w3.org%2F2002%2F07%2Fowl%23%3E%0APREFIX+igeo%3A+%3Chttp%3A%2F%2Frdfrdf.insee.fr%2Fdef%2Fgeo%23%3E%0APREFIX+idemo%3A+%3Chttp%3A%2F%2Frdfrdf.insee.fr%2Fdef%2Fdemo%23%3E%0A%0ASELECT+DISTINCT+%3Fname+%3Fcode+%3Fcountry+%3Fpopulation+%0AWHERE+%7B%0A++%3Fobs+rdf%3Atype+qb%3AObservation+%3B%0A++++++traces-qb%3AdimensionArea+%3Farea+. %0A++%3Farea+sett%3AstudyArea+traces-geo%3AGrandGeneve+%3B%0A++++++tsn%3AhasName+%3Fname+%3B%0A++++++tsn%3AhasIdentifier+%3Fcode+%3B%0A++++++sett%3Acountry+%3Fcountry+%3B%0A++++++owl%3AsameAs+%3FofficialOntology+. %0A++++%0A++FILTER+(%3Fcountry+%3D+traces-geo%3AFrance)%0A++FILTER+(!STRSTARTS(STR(%3FofficialOntology)%2C+%22http%3A%2F%2Fpurl.org%2Fsteamer%2Fadminexpress%2F%22))%0A++SERVICE+%3Chttps%3A%2F%2Frdfrdf.insee.fr%2Fsparql%3E+%7B%0A++++%3FofficialOntology+idemo%3Apopulation+%3Fpop+. %0A++++%3Fpop+idemo%3ApopulationTotale+%3Fpopulation+%3B%0A++++++idemo%3Adate+%3Fdate+. %0A++++FILTER+(year(%3Fdate)+%3D+2016)%0A++%7D%0A%7D%0AORDER+BY+%3Fname%0A%0A

3. Query to obtain the boundaries of the Grand Genève municipality using the FSO repository in Switzerland and the GeoChange repository for France

INTERFACE URL:

[http://steamerlod.imag.fr/sparql?name=&infer=true&sameAs=true&query=PREFIX+rdf%3A+%3Chttp%3A%2F%2Fwww.w3.org%2F1999%2F02%2F22-rdf-syntax-ns%23%3E%0APREFIX+qb%3A+%3Chttp%3A%2F%2Fpurl.org%2Flinked-data%2Fcube%23%3E%0APREFIX+traces-qb%3A+%3Chttp%3A%2F%2Fpurl.org%2Fnet%2Ftraces%2Fdataset%2Fqb%2F%3E%0APREFIX+traces-geo%3A+%3Chttp%3A%2F%2Fpurl.org%2Fnet%2Ftraces%2Fdataset%2Fgeo%2F%3E%0APREFIX+sett%3A+%3Chttp%3A%2F%2Fpurl.org%2Fnet%2Fsett%23%3E%0APREFIX+tsn%3A+%3Chttp%3A%2F%2Fpurl.org%2Fnet%2Ftsn%23%3E%0APREFIX+owl%3A+%3Chttp%3A%2F%2Fwww.w3.org%2F2002%2F07%2Fowl%23%3E%0APREFIX+igeo%3A+%3Chttp%3A%2F%2Frdfrdf.insee.fr%2Fdef%2Fgeo%23%3E%0APREFIX+idemo%3A+%3Chttp%3A%2F%2Frdfrdf.insee.fr%2Fdef%2Fdemo%23%3E%0A%0ASELECT+DISTINCT+%3Fname+%3Fcode+%3Fcountry+%3Fpopulation+%0AWHERE+%7B%0A++%3Fobs+rdf%3Atype+qb%3AObservation+%3B%0A++++++traces-qb%3AdimensionArea+%3Farea+. %0A++%3Farea+sett%3AstudyArea+traces-geo%3AGrandGeneve+%3B%0A++++++tsn%3AhasName+%3Fname+%3B%0A++++++tsn%3AhasIdentifier+%3Fcode+%3B%0A++++++sett%3Acountry+%3Fcountry+%3B%0A++++++owl%3AsameAs+%3FofficialOntology+. %0A++++%0A++FILTER+\(%3Fcountry+%3D+traces-geo%3AFrance\)%0A++FILTER+\(!STRSTARTS\(STR\(%3FofficialOntology\)%2C+%22http%3A%2F%2Fpurl.org%2Fsteamerlod%2Fadminexpress%2F%22\)\)%0A++SERVICE+%3Chttps%3A%2F%2Frdfrdf.insee.fr%2Fsparql%3E+%7B%0A++++%3FofficialOntology+idemo%3Apopulation+%3Fpop+. %0A++++%3Fpop+idemo%3ApopulationTotale+%3Fpopulation+%3B%0A++++++idemo%3Adate+%3Fdate+. %0A++++FILTER+\(year\(%3Fdate\)+%3D+2016\)%0A++%7D%0A%7D%0AORDER+BY+%3Fname%3Chttp%3A%2F%2Fsteamerlod.imag.fr%2Frepositories%2Fgeochange%3F%3E+%7B%0A++++++%3Fboundaries+geo%3AhasGeometry+%3FgeometrytrFR+. %0A++++++%3FgeometryFR+geo%3AasWKT+%3FcoordinatesFR+. %0A++++++%7D%0A++++%7D%0A++++UNION%0A++++%7B%0A++++++SERVICE+%3Chttps%3A%2F%2Fgeo.id.admin.ch%2Fquery%3E+%7B%0A++++++%3Fboundaries+geo%3AhasGeometry+%3FgeometryCH+. %0A++++++%3FgeometryCH+geo%3AasWKT+%3FcoordinatesCH+. %0A++++++%7D%0A++++%7D%0A++%7D%0A%7D%0A](http://steamerlod.imag.fr/sparql?name=&infer=true&sameAs=true&query=PREFIX+rdf%3A+%3Chttp%3A%2F%2Fwww.w3.org%2F1999%2F02%2F22-rdf-syntax-ns%23%3E%0APREFIX+qb%3A+%3Chttp%3A%2F%2Fpurl.org%2Flinked-data%2Fcube%23%3E%0APREFIX+traces-qb%3A+%3Chttp%3A%2F%2Fpurl.org%2Fnet%2Ftraces%2Fdataset%2Fqb%2F%3E%0APREFIX+traces-geo%3A+%3Chttp%3A%2F%2Fpurl.org%2Fnet%2Ftraces%2Fdataset%2Fgeo%2F%3E%0APREFIX+sett%3A+%3Chttp%3A%2F%2Fpurl.org%2Fnet%2Fsett%23%3E%0APREFIX+tsn%3A+%3Chttp%3A%2F%2Fpurl.org%2Fnet%2Ftsn%23%3E%0APREFIX+owl%3A+%3Chttp%3A%2F%2Fwww.w3.org%2F2002%2F07%2Fowl%23%3E%0APREFIX+igeo%3A+%3Chttp%3A%2F%2Frdfrdf.insee.fr%2Fdef%2Fgeo%23%3E%0APREFIX+idemo%3A+%3Chttp%3A%2F%2Frdfrdf.insee.fr%2Fdef%2Fdemo%23%3E%0A%0ASELECT+DISTINCT+%3Fname+%3Fcode+%3Fcountry+%3Fpopulation+%0AWHERE+%7B%0A++%3Fobs+rdf%3Atype+qb%3AObservation+%3B%0A++++++traces-qb%3AdimensionArea+%3Farea+. %0A++%3Farea+sett%3AstudyArea+traces-geo%3AGrandGeneve+%3B%0A++++++tsn%3AhasName+%3Fname+%3B%0A++++++tsn%3AhasIdentifier+%3Fcode+%3B%0A++++++sett%3Acountry+%3Fcountry+%3B%0A++++++owl%3AsameAs+%3FofficialOntology+. %0A++++%0A++FILTER+(%3Fcountry+%3D+traces-geo%3AFrance)%0A++FILTER+(!STRSTARTS(STR(%3FofficialOntology)%2C+%22http%3A%2F%2Fpurl.org%2Fsteamerlod%2Fadminexpress%2F%22))%0A++SERVICE+%3Chttps%3A%2F%2Frdfrdf.insee.fr%2Fsparql%3E+%7B%0A++++%3FofficialOntology+idemo%3Apopulation+%3Fpop+. %0A++++%3Fpop+idemo%3ApopulationTotale+%3Fpopulation+%3B%0A++++++idemo%3Adate+%3Fdate+. %0A++++FILTER+(year(%3Fdate)+%3D+2016)%0A++%7D%0A%7D%0AORDER+BY+%3Fname%3Chttp%3A%2F%2Fsteamerlod.imag.fr%2Frepositories%2Fgeochange%3F%3E+%7B%0A++++++%3Fboundaries+geo%3AhasGeometry+%3FgeometrytrFR+. %0A++++++%3FgeometryFR+geo%3AasWKT+%3FcoordinatesFR+. %0A++++++%7D%0A++++%7D%0A++++UNION%0A++++%7B%0A++++++SERVICE+%3Chttps%3A%2F%2Fgeo.id.admin.ch%2Fquery%3E+%7B%0A++++++%3Fboundaries+geo%3AhasGeometry+%3FgeometryCH+. %0A++++++%3FgeometryCH+geo%3AasWKT+%3FcoordinatesCH+. %0A++++++%7D%0A++++%7D%0A++%7D%0A%7D%0A)

OUTPUT URL:

<http://steamerlod.imag.fr/repositories/TRACES?query=>

4. Query to retrieve the population of Swiss municipalities within Grand Genève from the FSO repository

INTERFACE URL:

[http://steamerlod.imag.fr/sparql?name=&infer=true&sameAs=true&query=PREFIX+rdf%3A+%3Chttp%3A%2F%2Fwww.w3.org%2F1999%2F02%2F22-rdf-syntax-ns%23%3E%0APREFIX+qb%3A+%3Chttp%3A%2F%2Fpurl.org%2Flinked-data%2Fcube%23%3E%0APREFIX+traces-qb%3A+%3Chttp%3A%2F%2Fpurl.org%2Fnet%2Ftraces%2Fdataset%2Fqb%2F%3E%0APREFIX+traces-geo%3A+%3Chttp%3A%2F%2Fpurl.org%2Fnet%2Ftraces%2Fdataset%2Fgeo%2F%3E%0APREFIX+sett%3A+%3Chttp%3A%2F%2Fpurl.org%2Fnet%2Fsett%23%3E%0APREFIX+tsn%3A+%3Chttp%3A%2F%2Fpurl.org%2Fnet%2Ftsn%23%3E%0APREFIX+owl%3A+%3Chttp%3A%2F%2Fwww.w3.org%2F2002%2F07%2Fowl%23%3E%0APREFIX+igeo%3A+%3Chttp%3A%2F%2Frdfrdf.insee.fr%2Fdef%2Fgeo%23%3E%0APREFIX+idemo%3A+%3Chttp%3A%2F%2Frdfrdf.insee.fr%2Fdef%2Fdemo%23%3E%0A%0ASELECT+DISTINCT+%3Fname+%3Fcode+%3Fcountry+%3Fpopulation+%0AWHERE+%7B%0A++%3Fobs+rdf%3Atype+qb%3AObservation+%3B%0A++++++traces-qb%3AdimensionArea+%3Farea+. %0A++%3Farea+sett%3AstudyArea+traces-geo%3AGrandGeneve+%3B%0A++++++tsn%3AhasName+%3Fname+%3B%0A++++++tsn%3AhasIdentifier+%3Fcode+%3B%0A++++++sett%3Acountry+%3Fcountry+%3B%0A++++++owl%3AsameAs+%3FofficialOntology+. %0A++++%0A++FILTER+\(%3Fcountry+%3D+traces-geo%3AFrance\)%0A++FILTER+\(!STRSTARTS\(STR\(%3FofficialOntology\)%2C+%22http%3A%2F%2Fpurl.org%2Fsteamerlod%2Fadminexpress%2F%22\)\)%0A++SERVICE+%3Chttps%3A%2F%2Frdfrdf.insee.fr%2Fsparql%3E+%7B%0A++++%3FofficialOntology+idemo%3Apopulation+%3Fpop+. %0A++++%3Fpop+idemo%3ApopulationTotale+%3Fpopulation+%3B%0A++++++idemo%3Adate+%3Fdate+. %0A++++FILTER+\(year\(%3Fdate\)+%3D+2016\)%0A++%7D%0A%7D%0AORDER+BY+%3Fname%3Chttp%3A%2F%2Fsteamerlod.imag.fr%2Frepositories%2Fgeochange%3F%3E+%7B%0A++++++%3Fboundaries+geo%3AhasGeometry+%3FgeometrytrFR+. %0A++++++%3FgeometryFR+geo%3AasWKT+%3FcoordinatesFR+. %0A++++++%7D%0A++++%7D%0A++++UNION%0A++++%7B%0A++++++SERVICE+%3Chttps%3A%2F%2Fgeo.id.admin.ch%2Fquery%3E+%7B%0A++++++%3Fboundaries+geo%3AhasGeometry+%3FgeometryCH+. %0A++++++%3FgeometryCH+geo%3AasWKT+%3FcoordinatesCH+. %0A++++++%7D%0A++++%7D%0A++%7D%0A%7D%0A](http://steamerlod.imag.fr/sparql?name=&infer=true&sameAs=true&query=PREFIX+rdf%3A+%3Chttp%3A%2F%2Fwww.w3.org%2F1999%2F02%2F22-rdf-syntax-ns%23%3E%0APREFIX+qb%3A+%3Chttp%3A%2F%2Fpurl.org%2Flinked-data%2Fcube%23%3E%0APREFIX+traces-qb%3A+%3Chttp%3A%2F%2Fpurl.org%2Fnet%2Ftraces%2Fdataset%2Fqb%2F%3E%0APREFIX+traces-geo%3A+%3Chttp%3A%2F%2Fpurl.org%2Fnet%2Ftraces%2Fdataset%2Fgeo%2F%3E%0APREFIX+sett%3A+%3Chttp%3A%2F%2Fpurl.org%2Fnet%2Fsett%23%3E%0APREFIX+tsn%3A+%3Chttp%3A%2F%2Fpurl.org%2Fnet%2Ftsn%23%3E%0APREFIX+owl%3A+%3Chttp%3A%2F%2Fwww.w3.org%2F2002%2F07%2Fowl%23%3E%0APREFIX+igeo%3A+%3Chttp%3A%2F%2Frdfrdf.insee.fr%2Fdef%2Fgeo%23%3E%0APREFIX+idemo%3A+%3Chttp%3A%2F%2Frdfrdf.insee.fr%2Fdef%2Fdemo%23%3E%0A%0ASELECT+DISTINCT+%3Fname+%3Fcode+%3Fcountry+%3Fpopulation+%0AWHERE+%7B%0A++%3Fobs+rdf%3Atype+qb%3AObservation+%3B%0A++++++traces-qb%3AdimensionArea+%3Farea+. %0A++%3Farea+sett%3AstudyArea+traces-geo%3AGrandGeneve+%3B%0A++++++tsn%3AhasName+%3Fname+%3B%0A++++++tsn%3AhasIdentifier+%3Fcode+%3B%0A++++++sett%3Acountry+%3Fcountry+%3B%0A++++++owl%3AsameAs+%3FofficialOntology+. %0A++++%0A++FILTER+(%3Fcountry+%3D+traces-geo%3AFrance)%0A++FILTER+(!STRSTARTS(STR(%3FofficialOntology)%2C+%22http%3A%2F%2Fpurl.org%2Fsteamerlod%2Fadminexpress%2F%22))%0A++SERVICE+%3Chttps%3A%2F%2Frdfrdf.insee.fr%2Fsparql%3E+%7B%0A++++%3FofficialOntology+idemo%3Apopulation+%3Fpop+. %0A++++%3Fpop+idemo%3ApopulationTotale+%3Fpopulation+%3B%0A++++++idemo%3Adate+%3Fdate+. %0A++++FILTER+(year(%3Fdate)+%3D+2016)%0A++%7D%0A%7D%0AORDER+BY+%3Fname%3Chttp%3A%2F%2Fsteamerlod.imag.fr%2Frepositories%2Fgeochange%3F%3E+%7B%0A++++++%3Fboundaries+geo%3AhasGeometry+%3FgeometrytrFR+. %0A++++++%3FgeometryFR+geo%3AasWKT+%3FcoordinatesFR+. %0A++++++%7D%0A++++%7D%0A++++UNION%0A++++%7B%0A++++++SERVICE+%3Chttps%3A%2F%2Fgeo.id.admin.ch%2Fquery%3E+%7B%0A++++++%3Fboundaries+geo%3AhasGeometry+%3FgeometryCH+. %0A++++++%3FgeometryCH+geo%3AasWKT+%3FcoordinatesCH+. %0A++++++%7D%0A++++%7D%0A++%7D%0A%7D%0A)

[illegible]

http://steamerlod.imag.fr/sparql?name=&infer=true&sameAs=true&query=PREFIX+rdf%3A+%3Chttp%3A%2F%2Fwww.w3.org%2F1999%2F02%2F22-rdf-syntax-ns%23%3E%0APREFIX+qb%3A+%3Chttp%3A%2F%2Fpurl.org%2Flinked-data%2Fcube%23%3E%0APREFIX+traces-qb%3A+%3Chttp%3A%2F%2Fpurl.org%2Fnet%2Ftraces%2Fdataset%2Fqb%2F%3E%0APREFIX+traces-geo%3A+%3Chttp%3A%2F%2Fpurl.org%2Fnet%2Ftraces%2Fdataset%2Fgeo%2F%3E%0APREFIX+sett%3A+%3Chttp%3A%2F%2Fpurl.org%2Fnet%2Fsett%23%3E%0APREFIX+tsn%3A+%3Chttp%3A%2F%2Fpurl.org%2Fnet%2Ftsn%23%3E%0APREFIX+owl%3A+%3Chttp%3A%2F%2Fwww.w3.org%2F2002%2F07%2Fowl%23%3E%0APREFIX+igeo%3A+%3Chttp%3A%2F%2Frdfrdf.insee.fr%2Fdef%2Fgeo%23%3E%0APREFIX+idemo%3A+%3Chttp%3A%2F%2Frdfrdf.insee.fr%2Fdef%2Fdemo%23%3E%0A%0ASELECT+DISTINCT+%3Fname+%3Fcode+%3Fcountry+%3Fpopulation+%0AWHERE+%7B%0A++%3Fobs+rdf%3Atype+qb%3AObservation+%3B%0A++++++traces-qb%3AdimensionArea+%3Farea+. %0A++%3Farea+sett%3AstudyArea+traces-geo%3AGrandGeneve+%3B%0A++++++tsn%3AhasName+%3Fname+%3B%0A++++++tsn%3AhasIdentifier+%3Fcode+%3B%0A++++++sett%3Acountry+%3Fcountry+%3B%0A++++++owl%3AsameAs+%3FofficialOntology+. %0A++++%0A++FILTER+(%3Fcountry+%3D+traces-geo%3AFrance)%0A++FILTER+(!STRSTARTS(STR(%3FofficialOntology)%2C+%22http%3A%2F%2Fpurl.org%2Fsteamer%2Fadminexpress%2F%22))%0A++SERVICE+%3Chttps%3A%2F%2Frdfrdf.insee.fr%2Fsparql%3E+%7B%0A++++%3FofficialOntology+idemo%3Apopulation+%3Fpop+. %0A++++%3Fpop+idemo%3ApopulationTotale+%3Fpopulation+%3B%0A++++++idemo%3Adate+%3Fdate+. %0A++++FILTER+(year(%3Fdate)+%3D+2016)%0A++%7D%0A%7D%0AORDER+BY+%3Fn

OUTPUT URL:

http://steamerlod.imag.fr/repositories/TRACES?query=