

Gouffre du Cavernicole

Echelle 1 : 200
























































0 5 10 15 20 25 m

N

Coordonnées : 725986 5029628 alt : 1528m (UTM 31T)

Topographie: Théophile Cailhol, Lara Dananai, Martin Kern, 2023

118. *Journal of the American Medical Association*, 1997; 277: 1027-1031.

| | | | | | | | |
|---|---|---|--------------------------------|---|-------------------|---|----------------------|
|  |  |  | station topographique vue topo |  | désobstruction |  | bordure |
|  |  |  | entrée |  | suite possible |  | eau |
|  |  |  | raccord de carte |  | méandre |  | argile |
|  |  |  | paroi non topographiée |  | puits |  | cailloutis |
|  |  |  | puits d'entrée |  | cheminée |  | écoulement permanent |
|  |  |  | altitude |  | pente |  | stalactite |
|  |  |  | altitude |  | courbe de niveau |  | stalagmite |
|  |  |  | altitude |  | bordure d'un bloc |  | stalagmites |
|  |  |  | altitude |  | arête d'un bloc |  | gypse |
|  |  |  | courant d'air |  | blocs |  | barrage de gou |
|  |  |  | courant d'air en hiver |  | cailloutis |  | gour |