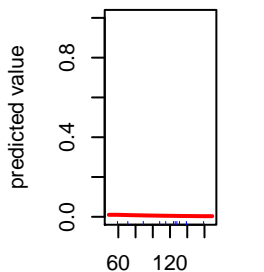
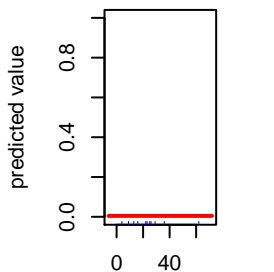


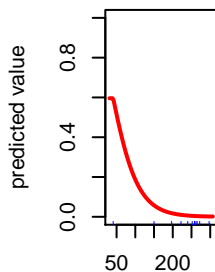
Aspect_10deg.tif



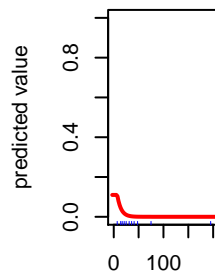
BulkDensity_10min.tif



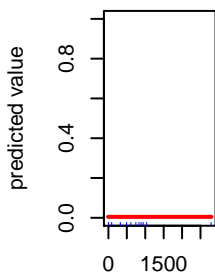
ClayPercentage_10min.t



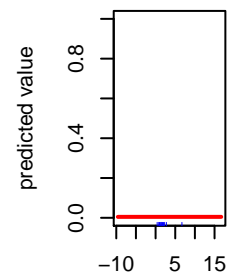
bio9



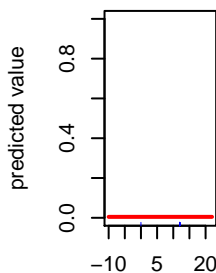
bio15



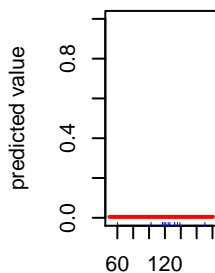
bio19



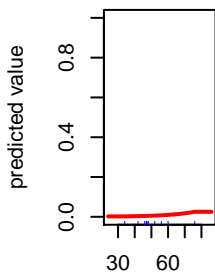
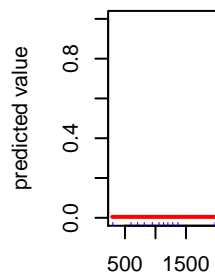
current_10arcmin_continentant_10arcmin_monthCountByent_10arcmin_PETWettestCrrrent_10arcmin_PETseason



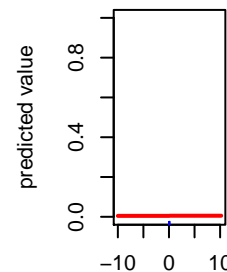
bio2



bio14



PhCaCL_10min.tif



slope_10deg.tif