

←

500

Total Notic ID

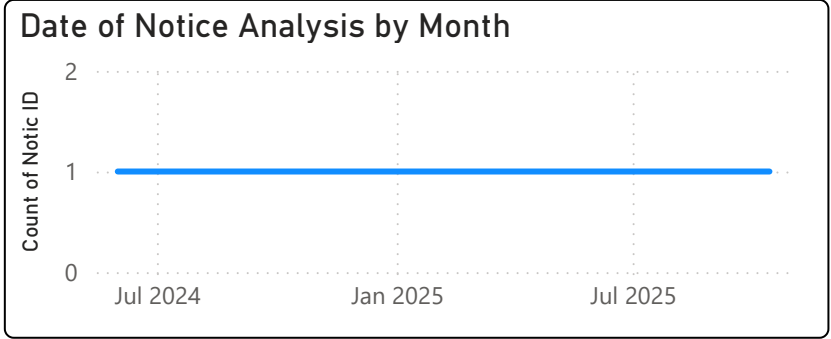
Land Type

☐ Agricultural

☐ Commercial

☐ Industrial

☐ Residential



Date of Notice

01-06-2024

14-10-2025

Land Area (sq.m)

150

8100

Newspaper Name

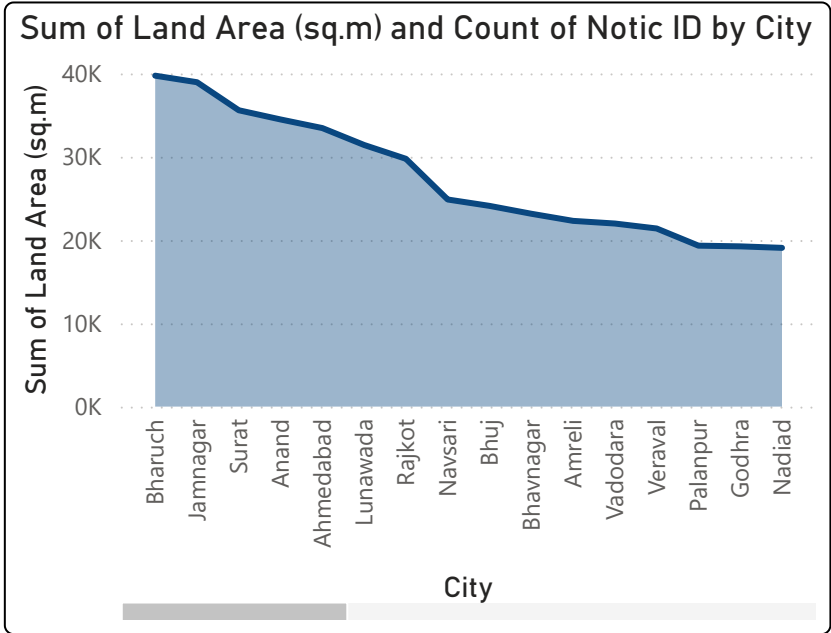
All

Property Owner Name

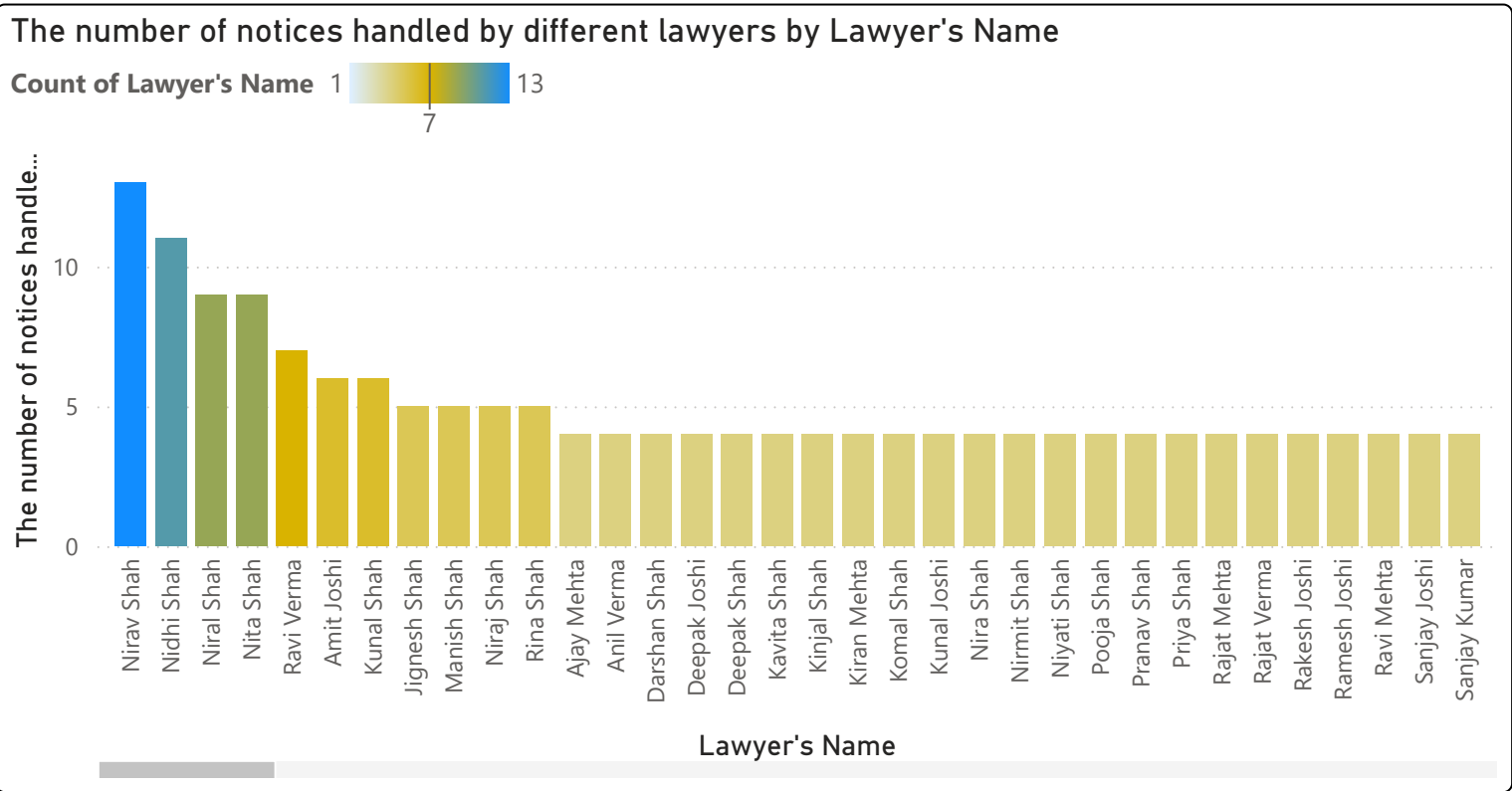
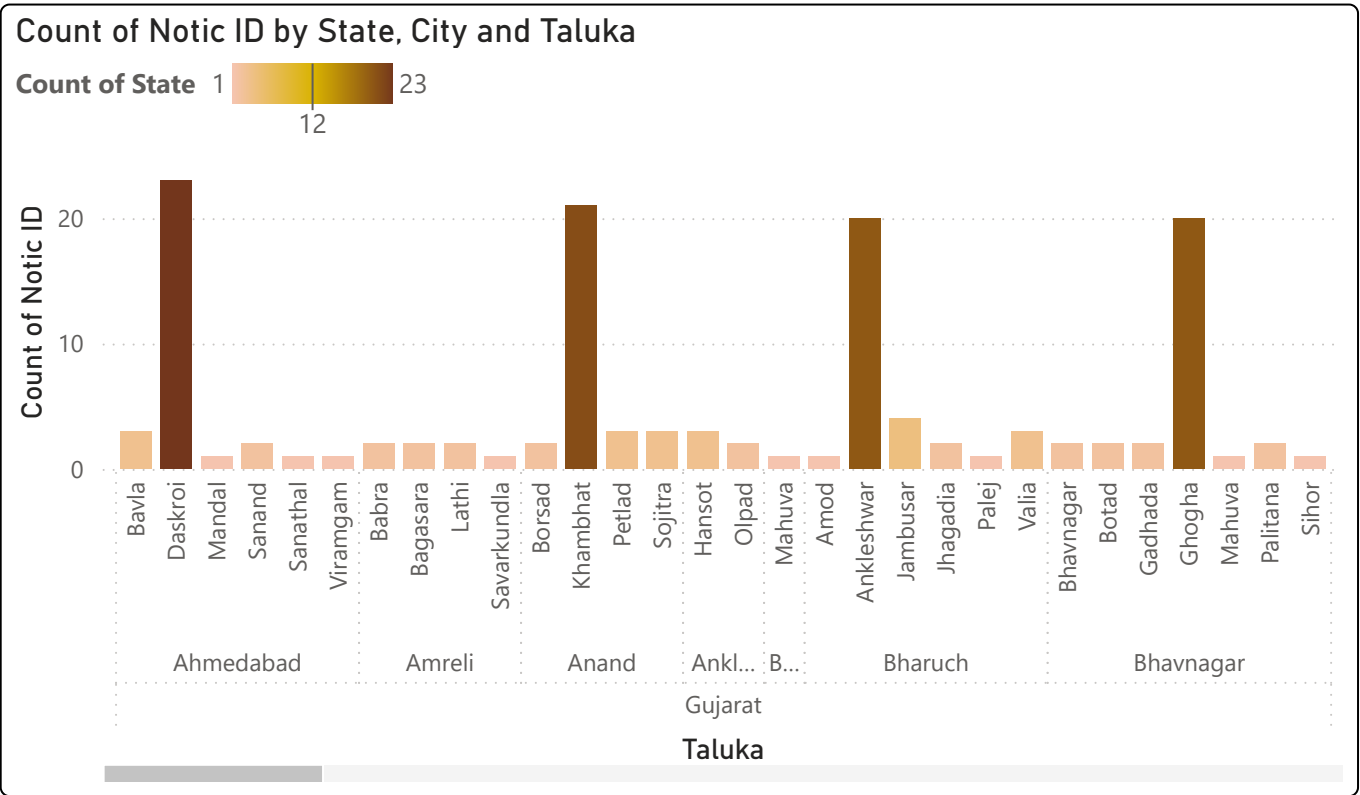
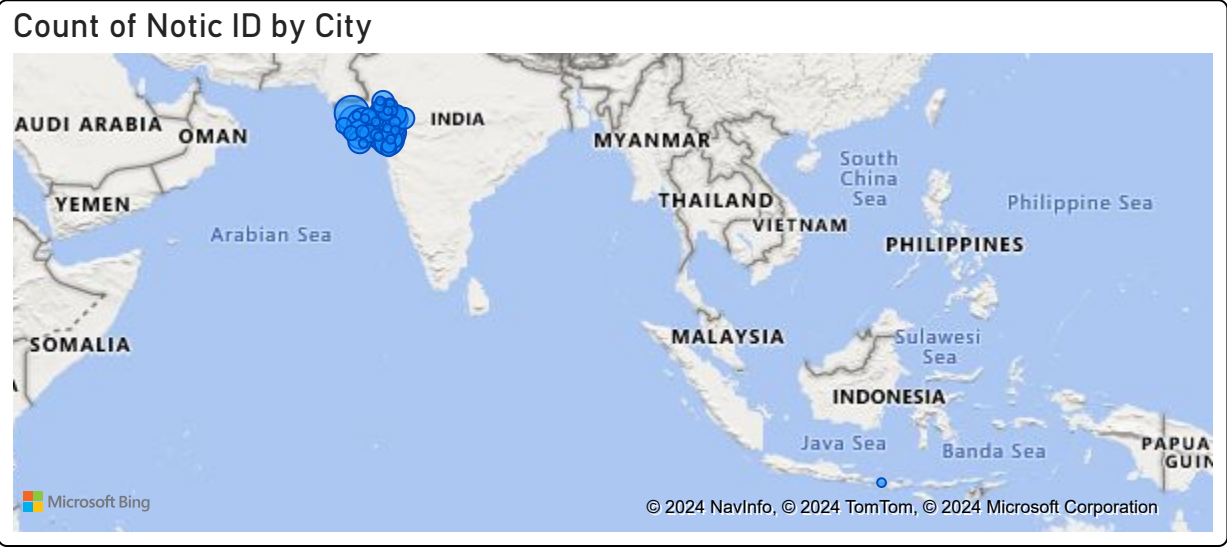
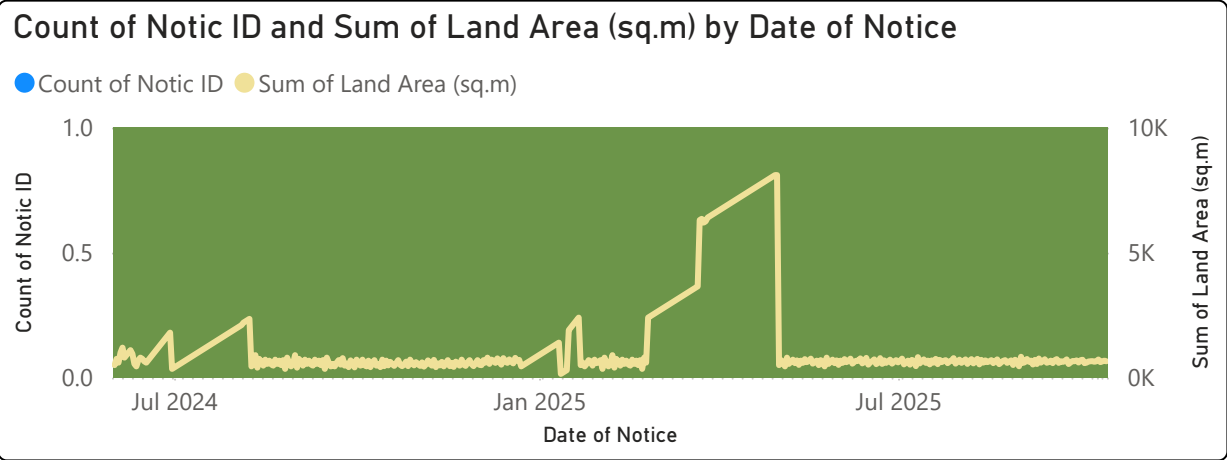
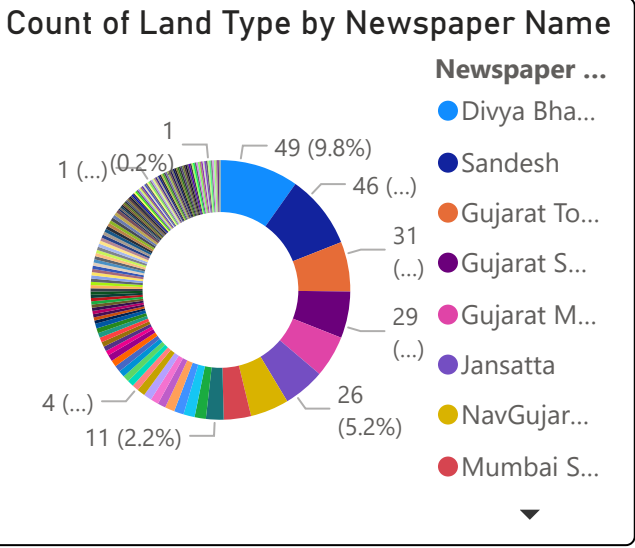
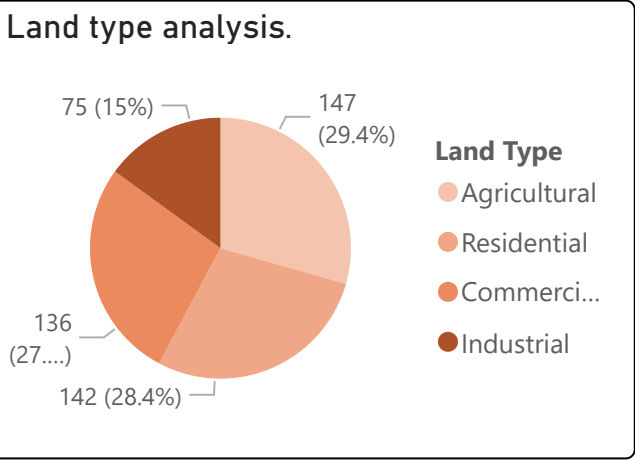
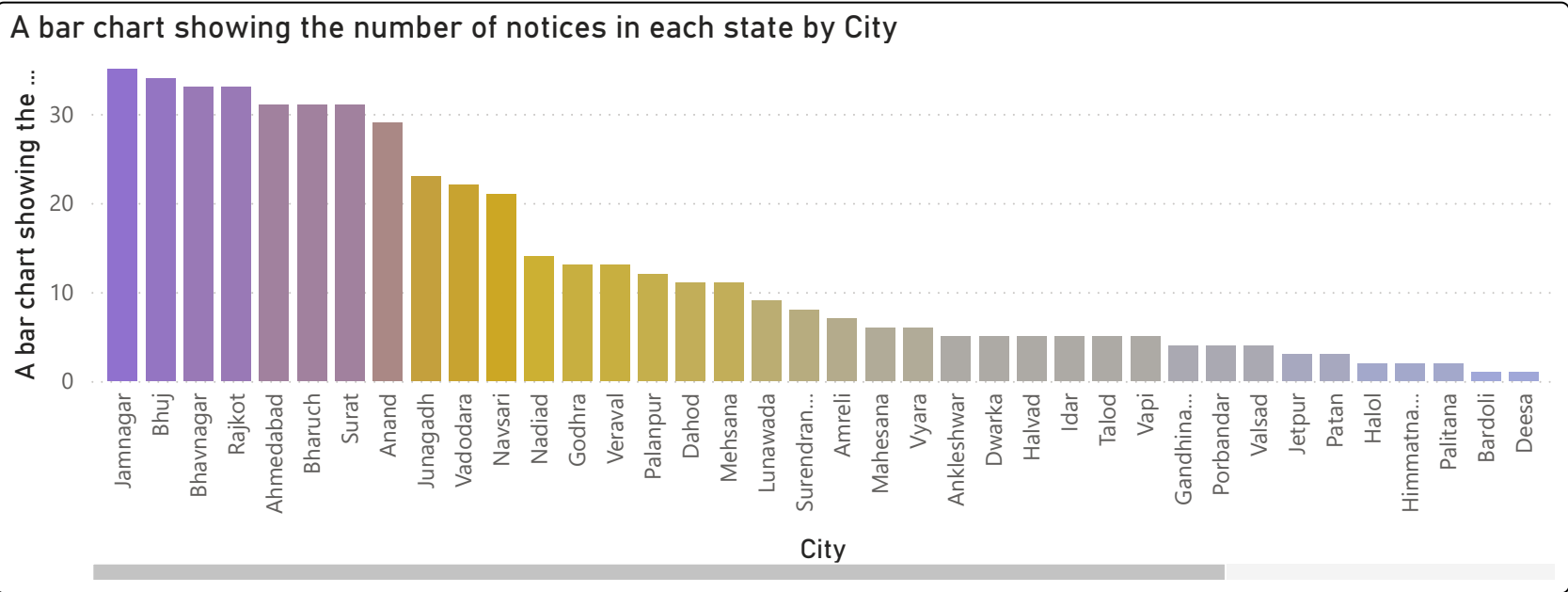
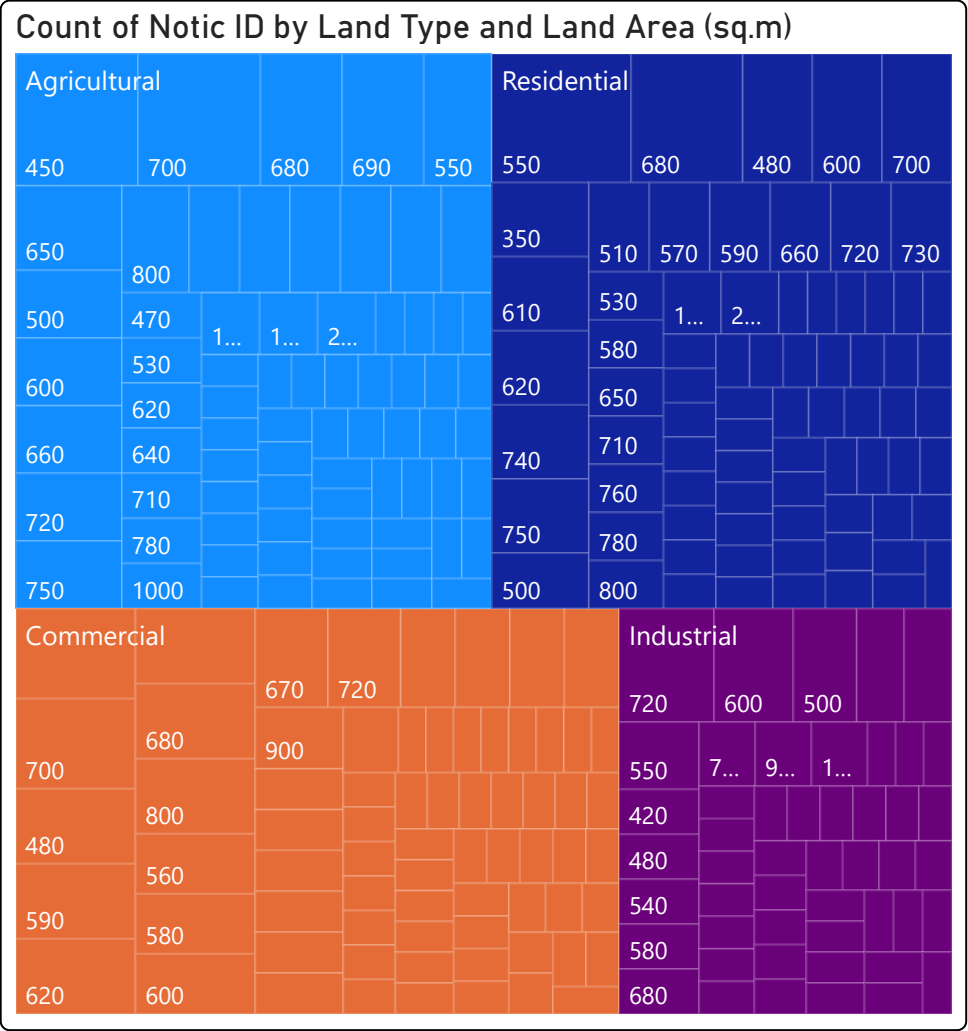
All

City

All



Property Address	Survey Number	Sum of Land Area (sq.m)	Property Owner Name
324, Oakwood Dr	144/VVV	740	Zoe Perez
344, Birch Dr	164/PPPP	740	Zoe Perez
411, Cedar Drive	181/KKKK	590	Zoe Cox
206, Daisy Boulevard	076/F	2950	Yash Patel
216, Lavender Avenue	086/P	3450	Yash Desai
234, Sunflower Avenue	104/HH	6850	Yash Desai
304, Oceanview Street	124/BBB	7850	Yash Desai
317, Forestview St	137/OOO	650	William Thompson
337, Pinecone Ln	157/IIII	650	William Thompson
15, Blue Street, Vadodara	567/12	480	William Lee
24, Garden Lane, Amran	654/22	450	William Lee
Total		685385	



500

Total Notices

152

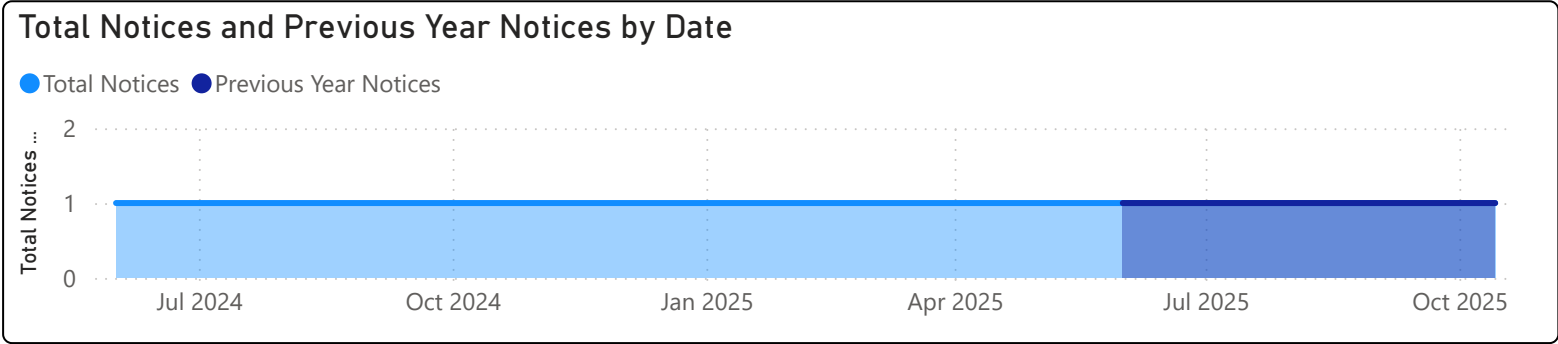
Previous Year Notices

348

YoY Change

2.29

YoY Percentage Change



Land Type

☐ Agricultural

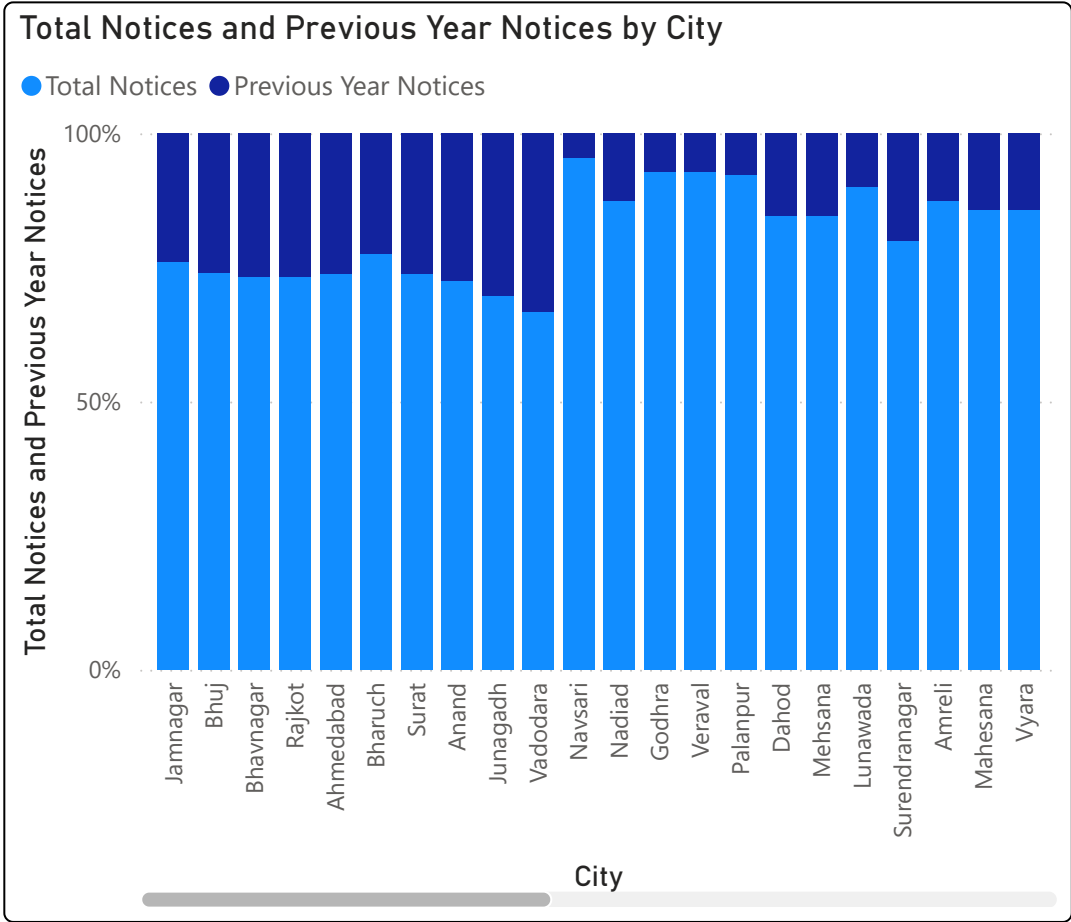
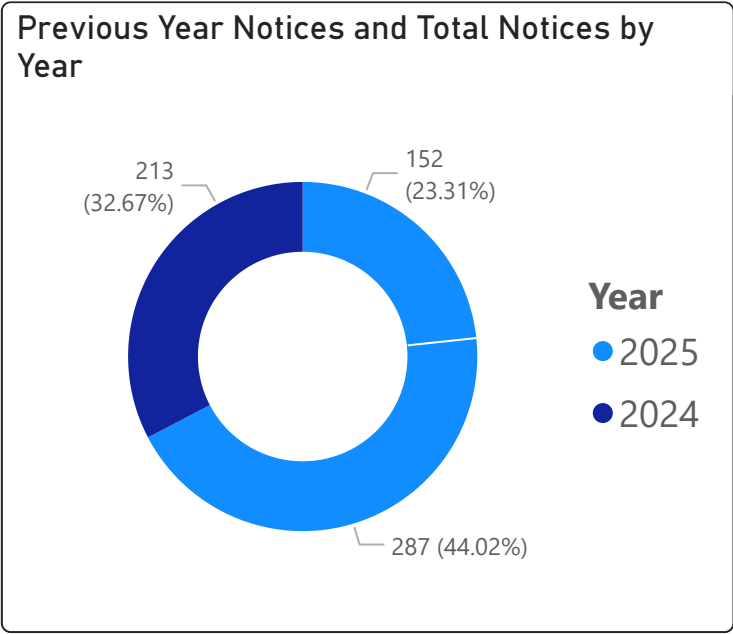
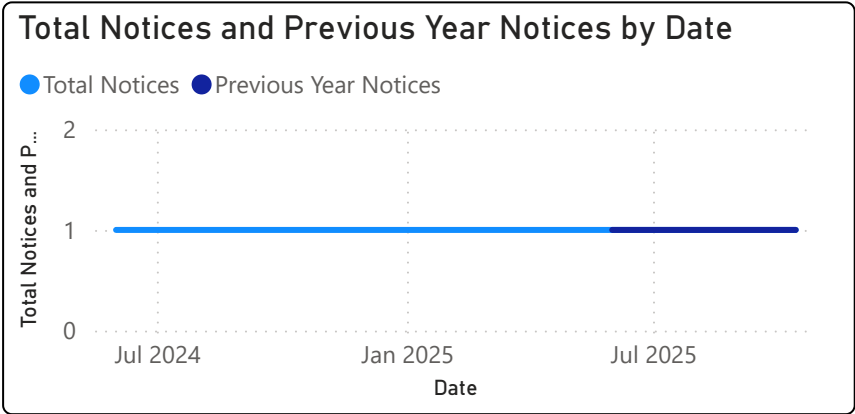
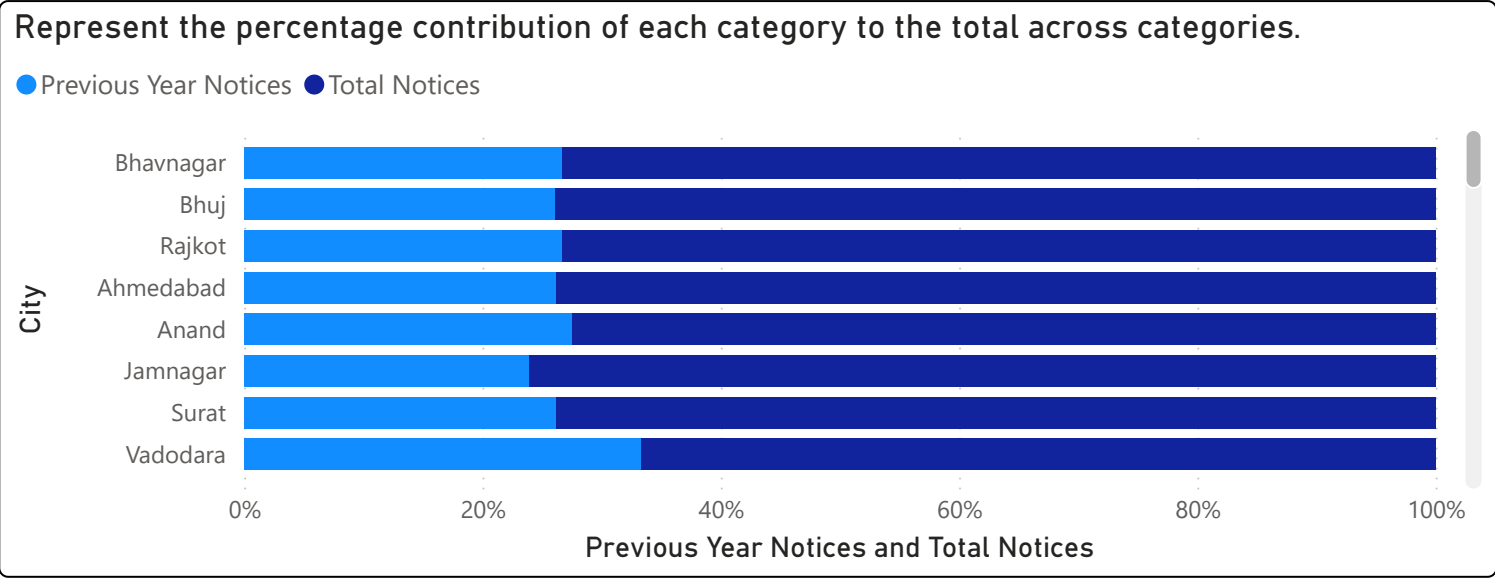
☐ Commercial

☐ Industrial

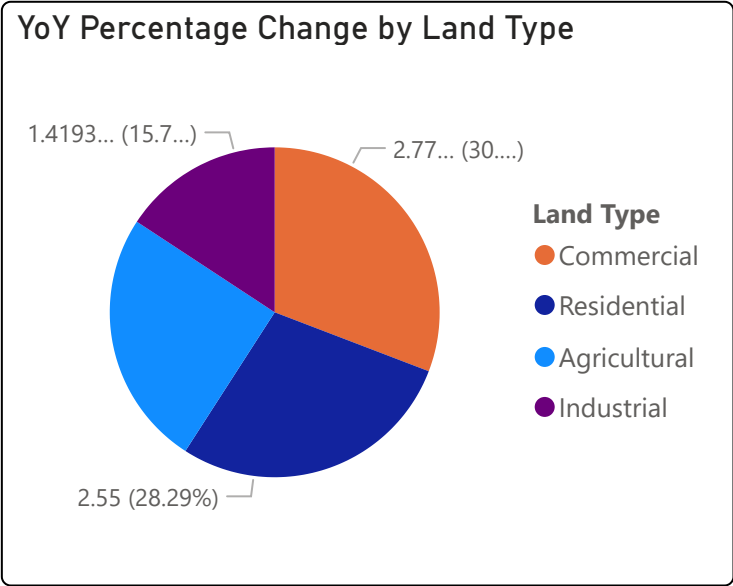
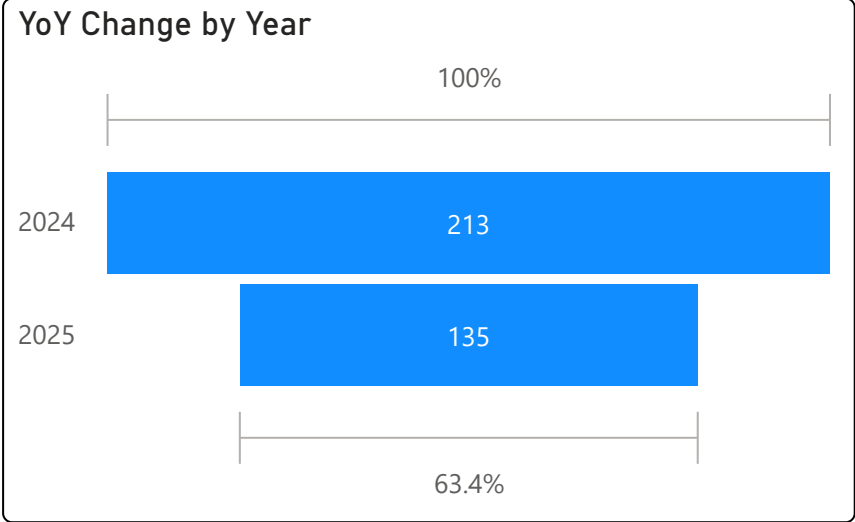
☐ Residential

City

All



Taluka	Nature of Notice	Year	Sum of Land Area (sq.m)
Zalod	Public notice	2025	660
Wankaner	Legal notice	2025	8100
Wankaner	Public notice	2025	2900
Visnagar	Auction notice	2025	1100
Visnagar	Legal notice	2025	750
Visavadar	Auction notice	2025	480
Visavadar	Legal notice	2024	6690
Visavadar	Legal notice	2025	1830
Viramgam	Public notice	2025	1050
Vijaynagar	Legal notice	2025	670
Vav	Court order	2025	635
Total			685385



Newspaper Name

All

Year	2024	2025	Total	Previous Year Notices
City	Total Notices	Previous Year Notices	Total Notices	Previous Year Notices
Gandhinagar	3	1	3	4
Dahod	2	9	2	11
Himmatnagar	2		2	2
Mehsana	2	9	2	11
Nadiad	2	12	2	14
Surendranagar	2	6	2	8
Amreli	1	6	1	7
Ankleshwar	1	4	1	5
Bardoli	1		1	1
Total	213	287	152	500

